OCD-ARTESIA

Form 3160-5 (April 2004)	UNITED STATE DEPARTMENT OF THE	INTERIOR		FORM APPROVED OM B No. 1004-0137 Expires: March 31, 2007			
	BUREAU OF LAND MAN			5. Lease Serial No. SL: LC 061616A			
	RY NOTICES AND RE	l		6. If Indian, Allottee or Tribe Name			
	this form for proposals well. Use Form 3160-3			o. It indian, Another of Tribe Name			
SUBMIT IN 1	TRIPLICATE- Other inst	ructions on reve	erse side.	7. If Unit or CA/Agreement, Name and/or No. Poker Lake Unit NMNM 71016X			
1. Type of Well Oil Well 🗆	Gas Well Other			8. Well Name and No.			
2. Name of Operator BOPCO, L.	. Р.			Pierce Canyon 3 Federal SWD 1 9. API Well No.			
3a Address P. O. Box 2760, Midland, TX	79702	3b. Phone No. (inclu 432-683-2277	de area code)	30-015-38669 10. Field and Pool, or Exploratory Area			
4. Location of Well (Footage, S	ec., T., R., M., or Survey Description)			Poker Lake (Devonian)			
Surface: SWSE, UL O, 817' Bottom Hole:	FSL, 1693' FEL, Sec 3,F34S, R	50 20E, Lat:32.154681, 1	Lng:103.865697	11. County or Parish, State Eddy County New Mexico			
12 CHECK	APPROPRIATE BOX(ES) TO	 INDICATE NATI	RE OF NOTICE 1	REPORT, OR OTHER DATA			
TYPE OF SUBMISSION	THIROTAINE BOX(EB) TO	1	YPE OF ACTION	CLIONI, ON OTHER DATA			
If the proposal is to deepen Attach the Bond under white following completion of the testing has been completed, determined that the site is re BOPCO, L.P. respectfull moved to spud the Pierce	pleted Operation (clearly state all pert directionally or recomplete horizontal ch the work will be performed or prove involved operations. If the operation Final Abandonment Notices shall be eady for final inspection.) The requests to extend the surface of Canyon 3 Federal SWD 1, after Lake Unit 348H, and will be re-	lly, give subsurface locativide the Bond No. on file results in a multiple confiled only after all requirely and an additional sier having to tempora entered to drill a hor	Temporarily A Water Disposa stimated starting date of a ions and measured and to with BLM/BIA. Requi appletion or recompletion rements, including reclar ixty feet to the west of rily abandon the ori rizontal well at a late	any proposed work and approximate duration thereof. The vertical depths of all pertinent markers and zones. The vertical depths of all pertine			
14 Thereby and Gath of the				11-5023			
14. I hereby certify that the f Name (Printed/Typed)	oregoing is true and correct	Title					
Signature Stephen Ordoy	ne	Date .	Drilling Engineer	·			
	(18)	RALOR	STATE OFFICE	USE			
Approved by	Q DA		Title FIELD MA	NAGER Date & MAR 1 1 2013			
Conditions o certify that th	C.O.C. W. Color	warrant or ject lease	'a au	\$			
which would entitle the applican	nt to conduct operations thereon.	ject lease	Office CARLSBAD F	FIELD OFFICE			
Title 18 U.S.C. Section 1001 and States any false, fictitious or frau	Title 43 U.S.C. Section 1212, make it adulent statements or representations	a crime for any person las to any matter within	knowingly and willfully	to make to any department or agency of the United			
(Instructions on page 2)	ega at est est	THE PRINCIPAL PR	iana:				

DISTRICT I 1625 N. French Dr., Hobbs, NM 88240 Phone: (575) 393-6161 Fax: (575) 393-0720 DISTRICT II 811 S. First St., Astrois, NM 88210 Phone: (575) 748-1283 Fax: (575) 748-9720 DISTRICT III
1000 Rio Brazos Rd., Aztec, NM 87410
Phone: (505) 334-6178 Fax: (505) 334-6170 DISTRICT IV 1220 S. St. Francis Dr., Santa Fe, NM 87505 Phone: (505) 476-3460 Fax: (505) 476-3462

State of New Mexico Energy, Minerals & Natural Resources Department OIL CONSERVATION DIVISION 1220 South St. Francis Dr. Santa Fe, New Mexico 87505

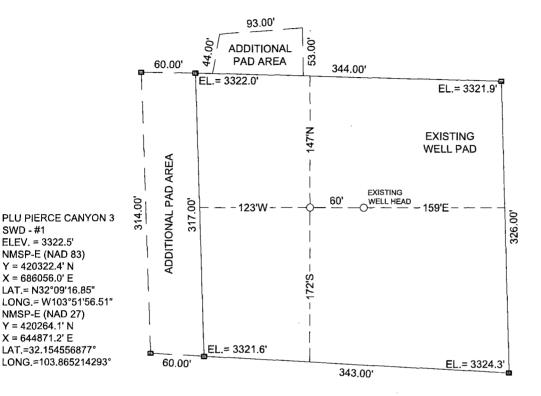
Form C-102 Revised August 1, 2011 Submit one copy to appropriate District Office

☐ AMENDED REPORT

WELL LOCATION AND ACREAGE DEDICATION PLAT

API Number		Pool Code			Pool Name						
Property Co	ode	Property Name PLU PIERCE CANYON 3 SWD					Well Number				
OGRID No	0,	<u> </u>				rator Name			Elevation		
26073			BOPCO, L.P.						3322.5'		
_		l				e Locat					
UL or lot no.	Section	Township					North/South line	Feet from the	Feet from the East/West line County		
O 3		24 S	20 E		81	817	SOUTH	1693	EAST	EDDY	
		36	Bottom Hole I								
UL or lot no.			Range Lot Idn			from the North/South line		Feet from the	East/West line	County	
CE of lot no.	Section	1011111111	Tunge	200.141	10011	in the Total South the	7 00 2011 110	Last West Inte	Country		
Dedicated Acres	Joint or	Infill	Consolidated Co	ode Order	No.		, , , , , , , , , , , , , , , , , , , ,		<u> </u>		
40											
No allowable wi	II be assig	ned to this c	ompletion t	intii ali inter	esis nave	; been co	onsolidated or a no	n-standard unit has			
								I hereby certify therein is true an knowledge and be either owns a wo mineral interest proposed bottom drill this well at contract with an working interest, agreement or a c	OPERATOR CERTIFICATION I hereby certify that the information contained herein is true and complete to the best of my knowledge and belief, and that this organization either owns a working interest or unleased mineral interest in the land including the proposed bottom hole location or has a right to drill this well at this location pursuant to a contract with an owner of such a mineral or working interest, or to voluntary pooling agreement or a compulsory pooling order heretofore entered by the division.		
							,	Signature Print Name E-mail Address	Da	ite	
								I hereby certify the plat was plotted from made by me or in same is true and a March 1, 2013	ORS CERTIFIC at the well location rom field notes of a dar my supervision, correct to the best of	shown on this tual surveys and that the f my belief.	
		ļ	N LAT.	ANYON 3 SWD MSP-E (NAD 83 Y = 420322.4' X = 686056.0' AT. = 32*09'16.85 B. = 103*51'56.51 MSP-E (NAD 27 Y = 420264.1' X = 644871.2' = 32.154556877 103.865214293	. m z C m z C		1693'	Job No.: WTC48 JAMES E. TOMPKIN Certificate Number	14729 111111111111111111111111111111111111	Janes Company	

SITE LOCATION





COUNTY: EDDY

SWD - #1

ELEV. = 3322.5' NMSP-E (NAD 83) Y = 420322.4' N X = 686056.0' E LAT.= N32°09'16.85"

NMSP-E (NAD 27) Y = 420264.1' N X = 644871.2' E LAT.=32.154556877°

STATE: NM

DESCRIPTION: 817' FSL & 1693' FEL

OPERATOR: BOPCO, L.P.

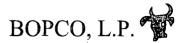
WELL NAME: PLU PIERCE CANYON 3 SWD-1

DRIVING DIRECTIONS:

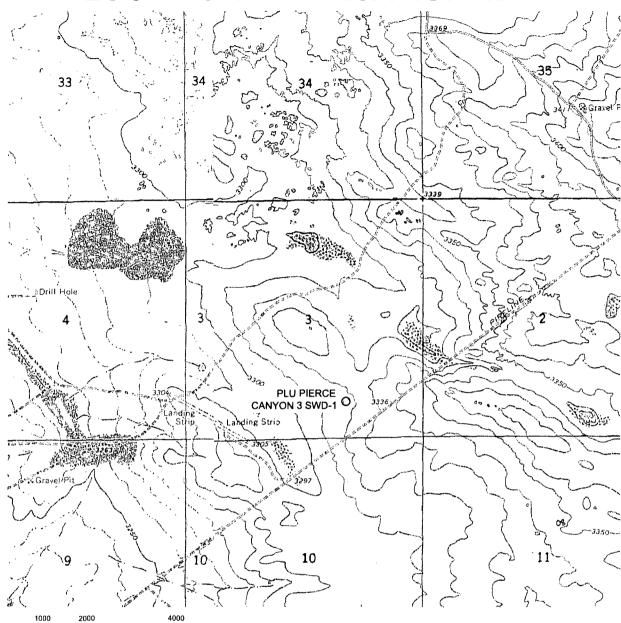
From the intersection of New Mexico State Highway 128 & Twin Wells Road. Go south 12.3 miles on Twin Wells Road to El Paso Right of Way. Go west 0.9 mile then north 200' then west to 3 SWD #1.



WEST TEXAS CONSULTANTS, INC.
ENGINEERS PLANNERS SURVEYORS
405 S.W. 1st. STREET
ANDREWS, TEXAS 79714
(432) 523-2181



LOCATION VERIFICATION MAP



GRAPHIC SCALE 1" = 2000'
20
SECTION 3, T 24 S, R 29 E, N.M.P.M.

COUNTY: EDDY

STATE: NM

DESCRIPTION: 817' FSL & 1693' FEL

OPERATOR: BOPCO, L.P.

WELL NAME: PLU PIERCE CANYON 3 SWD-1

DRIVING DIRECTIONS:

From the intersection of New Mexico State Highway 128 & Twin Wells Road. Go south 12.3 miles on Twin Wells Road to El Paso Right of Way. Go west 0.9 mile then north 200' then west to 3 SWD #1.



WEST TEXAS CONSULTANTS, INC.
ENGINEERS PLANNERS SURVEYORS
405 S.W. 1st. STREET
ANDREWS, TEXAS 79714
(432) 523-2181

BOPCO, L.P.

VICINITY MAP T-23-S T-23-S R-29-E R-30-E ∕**1-23-**S R-28-E **OR 720** T-24-S R-29-E R-28 CR 788/ T-24-S R-30-E 36/ 36 T-25-S T-25-S T-25-\$ R-28-E

R-29-E

GRAPHIC SCALE 1" = 2 MILE

SECTION 3, T 24 S, R 26 E, N.M.P.M.

COUNTY: EDDY

STATE: NM

DESCRIPTION: 817' FSL & 1693' FEL

OPERATOR: BOPCO, L.P.

WELL NAME: PLU PIERCE CANYON 3 SWD-1

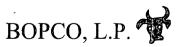
DRIVING DIRECTIONS:

From the intersection of New Mexico State Highway 128 & Twin Wells Road. Go south 12.3 miles on Twin Wells Road to El Paso Right of Way. Go west 0.9 mile then north 200' then west to 3 SWD #1.


R-30-E



WEST TEXAS CONSULTANTS, INC.
ENGINEERS PLANNERS SURVEYORS
405 S.W. 1st. STREET
ANDREWS, TEXAS 79714
(432) 523-2181



AERIAL MAP



GRAPHIC SCALE 1" = 2000'

SECTION 3, T 24 S, R 29 E, N.M.P.M.

COUNTY: EDDY

STATE: NM

DESCRIPTION: 817' FSL & 1693' FEL

OPERATOR: BOPCO, L.P.

WELL NAME: PLU PIERCE CANYON 3 SWD-1

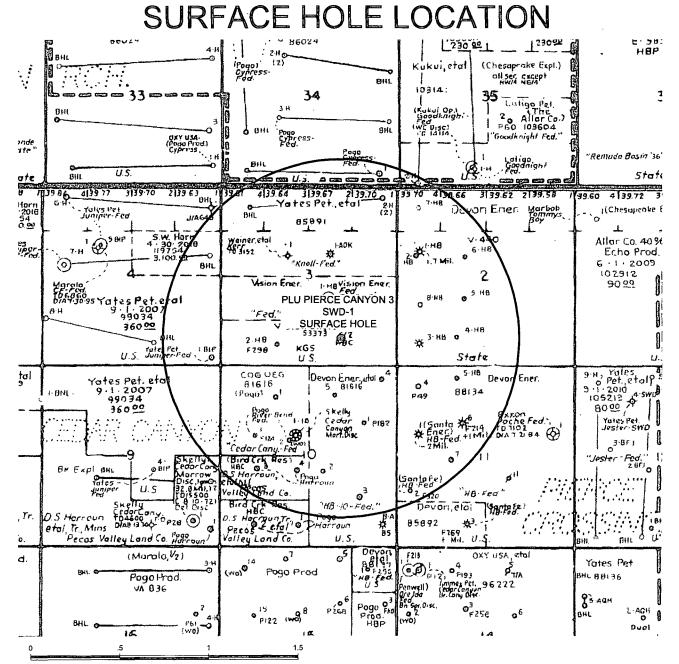
DRIVING DIRECTIONS:

From the intersection of New Mexico State Highway 128 & Twin Wells Road. Go south 12.3 miles on Twin Wells Road to El Paso Right of Way. Go west 0.9 mile then north 200' then west to 3 SWD #1.



WEST TEXAS CONSULTANTS, INC.
ENGINEERS PLANNERS SURVEYORS
405 S.W. 181. STREET
ANDREWS, TEXAS 79714
(432) 523-2181

BOPCO, L.P.



GRAPHIC SCALE 1" = 1/2 MILE

SECTION 3, T 24 S, R 24 E, N.M.P.M.

COUNTY: EDDY

STATE: NM

DESCRIPTION: 817' FSL & 1693' FEL

OPERATOR: BOPCO, L.P.

WELL NAME: PLU PIERCE CANYON 3 SWD-1

DRIVING DIRECTIONS:

From the intersection of New Mexico State Highway 128 & Twin Wells Road. Go south 12.3 miles on Twin Wells Road to El Paso Right of Way. Go west 0.9 mile then north 200' then west to 3 SWD #1.



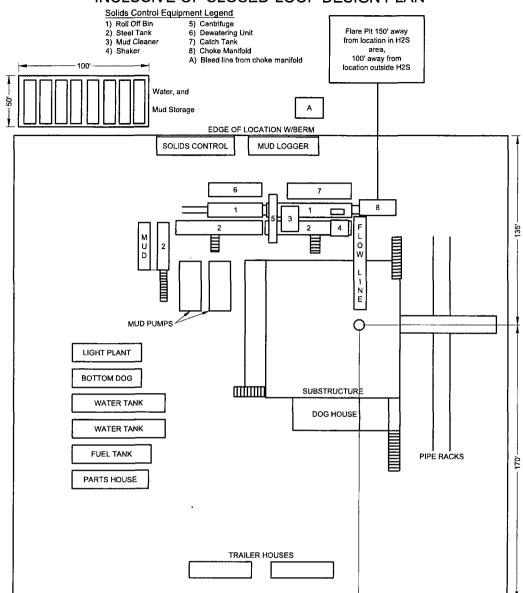
WEST TEXAS CONSULTANTS, INC. ENGINEERS PLANNERS SURVEYORS 405 S.W. 1st. STREET ANDREWS, TEXAS 79714 (432) 523-2181



Exhibit "D"

RIG LAYOUT SCHEMATIC

INCLUSIVE OF CLOSED-LOOP DESIGN PLAN



NOT TO SCALE

SECTION 3, T 2AS, R 3R E, N.M.P.M.

COUNTY: EDDY

STATE: NM

DESCRIPTION: 817' FSL & 1693' FEL

OPERATOR: BOPCO, L.P.

WELL NAME: PLU PIERCE CANYON 3

SWD-1

DRIVING DIRECTIONS:

From the intersection of New Mexico State Highway 128 & Twin Wells Road. Go south 12.3 miles on Twin Wells Road to El Paso Right of Way. Go west 0.9 mile then north 200' then west to 3 SWD #1.

165'



WEST TEXAS CONSULTANTS, INC. ENGINEERS PLANNERS SURVEYORS

405 S.W. 1st. STREET ANDREWS, TEXAS 79714 (432) 523-2181

