Form 3160-5: * (August 2007)

UNITED STATES DEPARTMENT OF THE INTERIOR

OCA CORY

13-253

BUREAU OF LAND MANAGEMENT

SUNDRY NOTICES AND REPORTS ON WELLS

FORM APPROVED OMB NO. 1004-0135

	Expires: July 31, 2010
5.	Lease Serial No.
	NMLC029395A
	If In diam Alleston and Chile Manage

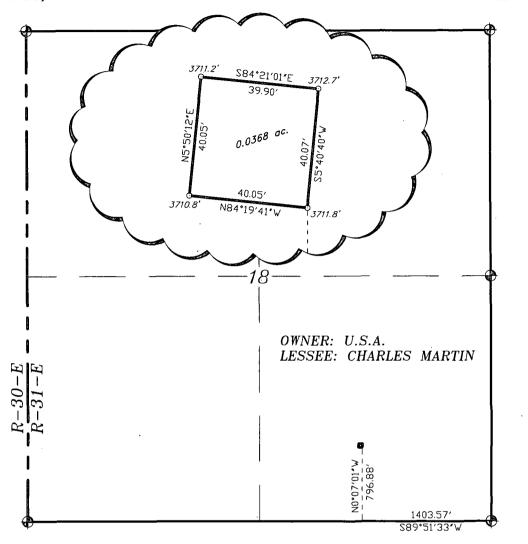
Do not use th abandoned we	6. If Indian, Allottee	6. If Indian, Allottee or Tribe Name		
SUBMIT IN TRI	7. If Unit or CA/Agr	reement, Name and/or No.		
Type of Well	her	-	8. Well Name and N TURNER A 024	
Name of Operator LINN OPERATING INC	Contact: TEF E-Mail: tcallahan@linne	RRY B CALLAHANenergy.com	9. API Well No. 30-010-50527	
3a. Address 600 TRAVIS, SUITE 5100 HOUSTON, TX 77002		Phone No. (include area code : 281-840-4272		or Exploratory JACKSON;SR-Q-G-S
4. Location of Well (Footage, Sec., 7	T., R., M., or Survey Description)		11. County or Parish	n, and State
Sec 19 T17S R31E Mer NMP 32.824544 N Lat, 103.911516			EDDY COUNT	ΓY, ŅM
12. CHECK APP	ROPRIATE BOX(ES) TO IN	DICATE NATURE OF	NOTICE, REPORT, OR OTH	ER DATA
TYPE OF SUBMISSION		ТҮРЕ О	F ACTION	·
Notice of Intent	☐ Acidize	□ Deepen	☐ Production (Start/Resume)	■ Water Shut-Off
	☐ Alter Casing	□ Fracture Treat	□ Reclamation	■ Well Integrity
☐ Subsequent Report	□ Casing Repair	■ New Construction	□ Recomplete	Other
☐ Final Abandonment Notice	☐ Change Plans	Plug and Abandon	☐ Temporarily Abandon	
	☐ Convert to Injection	Plug Back	■ Water Disposal	
COUNTY, NM. IN ADDITION TURNER A BATTERY. NOTE: SURVEYS AND PLAT API Well Name Well Number 30-015-05275 TURNER A #0: 30-015-05230 TURNER A #0: 30-015-05231 TURNER A #0: 30-015-28769 TURNER A #0:	STRUCT A FLARE STACKED I, LINN WOULD LIKE TO LAY S ATTACHED Type Lease 24 Oil Federal 32 Oil Federal 33 Oil Federal 38 Oil Federal 38 Oil Federal	RECEIV JUN 14 2	V4 OF SECTION18, T17S, R311 E FROM THE FLARE STACK T ED 013	E, EDDY O THE Pried for AMOCO TEMPOS 6/11
14. I hereby certify that the foregoing is	Electronic Submission #2076 For LINN OPER Committed to AFMSS for pr	IATING INC, sent to the Cocessing by KURT SIMMO	arlsbad DNS on 05/20/2013 ()	
Name(Printed/Typed) TERRY B	CALLAHAN	Title REG C	OMPLIANCE SPECIALIST III	
Signature (Electronic S	Submission)	Date 05/15/2	2013	
	THIS SPACE FOR F	EDERAL OR STATE	OFFICE USE	
Approved By/s/ Jam	nes Stovall	Title FIEL	MANAGER	JUN 1 1 2013
Conditions of approval, if any, are attache certify that the applicant holds legal or equivalent would entitle the applicant to conditions.	uitable title to those rights in the subject operations thereon.	OfficarlsBA	D FIELD OFFICE	
Title 18 U.S.C. Section 1001 and Title 43 States any false, fictitious or fraudulent	U.S.C. Section 1212, make it a crime statements or representations as to an	e for any person knowingly and y matter within its jurisdiction	I willfully to make to any department o	or agency of the United

Additional data for EC transaction #207616 that would not fit on the form

32. Additional remarks, continued

30-015-28792 TURNER A #040 Oil Federal 30-015-28836 TURNER A #041 Oil Federal 30-015-28916 TURNER A #042 Oil Federal 30-015-28793 TURNER A #043 Oil Federal 30-015-28771 TURNER A #044 Oil Federal 30-015-28890 TURNER A #045 Oil Federal 30-015-28891 TURNER A #046 Oil Federal 30-015-28917 TURNER A #047 Oil Federal 30-015-28869 TURNER A #048 Oil Federal 30-015-28772 TURNER A #049 Oil Federal 30-015-28772 TURNER A #050 Oil Federal 30-015-28778 TURNER A #051 Oil Federal 30-015-28758 TURNER A #051 Oil Federal
30-015-28916 TURNER A #042 Oil Federal 30-015-28793 TURNER A #043 Oil Federal 30-015-28771 TURNER A #044 Oil Federal 30-015-28890 TURNER A #045 Oil Federal 30-015-28891 TURNER A #046 Oil Federal 30-015-28817 TURNER A #047 Oil Federal 30-015-28869 TURNER A #048 Oil Federal 30-015-28837 TURNER A #049 Oil Federal 30-015-28772 TURNER A #050 Oil Federal
30-015-28793 TURNER A #043 Oil Federal 30-015-28771 TURNER A #044 Oil Federal 30-015-28890 TURNER A #045 Oil Federal 30-015-28891 TURNER A #046 Oil Federal 30-015-28891 TURNER A #047 Oil Federal 30-015-28869 TURNER A #048 Oil Federal 30-015-28837 TURNER A #049 Oil Federal 30-015-28772 TURNER A #050 Oil Federal 30-015-28772 TURNER A #050 Oil Federal
30-015-28771 TURNER A #044 Oil Federal #30-015-28890 TURNER A #045 Oil Federal #30-015-28891 TURNER A #046 Oil Federal #30-015-28891 TURNER A #047 Oil Federal #30-015-28869 TURNER A #048 Oil Federal #30-015-28877 TURNER A #049 Oil Federal #30-015-28772 TURNER A #050 Oil Federal #30-015-28772 TURNER A #30-015-28772 T
30-015-28890 TURNER A #045 Oil Federal #050-015-28891 TURNER A #046 Oil Federal #050-015-28917 TURNER A #047 Oil Federal #050-015-28869 TURNER A #048 Oil Federal #050-015-28837 TURNER A #049 Oil Federal #050-015-28772 TURNER A #050 Oil Federal #050-015-28772 TURNER A #050-015-2877
30-015-28891 TURNER A #046 Oil Federal 30-015-28917 TURNER A #047 Oil Federal 30-015-28869 TURNER A #048 Oil Federal 30-015-28837 TURNER A #049 Oil Federal 30-015-28772 TURNER A #050 Oil Federal 30-015-28772 TURNER A #050 Oil Federal 30-015-28772 TURNER A #050 Oil Federal 30-015-28772
30-015-28917 TURNER A #047 Oil Federal #30-015-28869 TURNER A #048 Oil Federal #30-015-28837 TURNER A #049 Oil Federal #30-015-28772 TURNER A #050 Oil Federal #
30-015-28869 TÜRNER A #048 Oil Federal - 30-015-28837 TURNER A #049 Oil Federal - 30-015-28772 TURNER A #050 Oil Federal - 30-015-28772 TURNER A #050 Oil Federal - 30-015-28772 TURNER A #050 Oil Federal - 30-015-28772 T
30-015-28837 TÜRNER A #049 Oil Federal - 30-015-28772 TÜRNER A #050 Oil Federal -
30-015-28772 TURNER A #050 Oil Federal -
20 01E 207E0 TUDNED A #0E1 Oil Fodoral
30-013-20736 TURNER A #031 Oil Federal
30-015-28795 TURNER A #052 Oil Federal -
30-015-28773 TURNER A #053 Oil Federal 🥕
30-015-28918 TURNER A #055 Oil Federal
30-015-29761.TURNER A #060 Oil Federal ~


SECTION 18, TOWNSHIP 17 SOUTH, RANGE 31 EAST, N.M.P.M., EDDY COUNTY, NEW MEXICO.



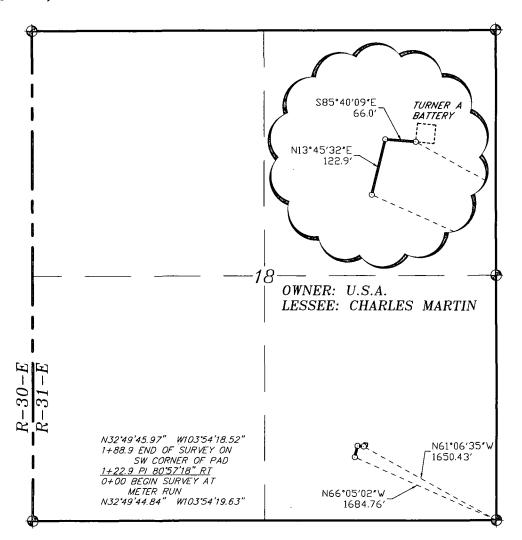
LEGAL DESCRIPTION

A TRACT OF LAND LOCATED IN SECTION 18, TOWNSHIP 17 SOUTH, RANGE 31 EAST, N.M.P.M., EDDY COUNTY, NEW MEXICO AND BEING MORE PARTICULARLY DESCRIBED AS FOLLOWS:

BEGINNING AT A POINT WHICH LIES S.89'51'33"W., 1403.57 FEET AND N.00'07'01"W., 796.88 FEET FROM THE SOUTHEAST CORNER OF SAID SECTION 18; THENCE N.84'19'41"W., 40.05 FEET; THENCE N.05'50'12"E., 40.05 FEET; THENCE S.84'21'01"E., 39.90 FEET; THENCE S.05'40'40"W., 40.07 FEET TO THE POINT OF BEGINNING. SAID TRACT OF LAND CONTAINING 0.0368 ACRES, MORE OR LESS.



SECTION 18, TOWNSHIP 17 SOUTH, RANGE 31 EAST, N.M.P.M., EDDY COUNTY.




LEGAL DESCRIPTION

A STRIP OF LAND 30.0 FEET WIDE, LOCATED IN SECTION 18, TOWNSHIP 17 SOUTH, RANGE 31 EAST, N.M.P.M., LEA COUNTY, NEW MEXICO AND BEING 15:0 FEET LEFT AND RIGHT OF THE ABOVE PLATTED CENTERLINE SURVEY.

SEC. 18 188.9 FEET = 0.04 MILES = 11.45 RODS = 0.13 ACRES

REF:



BASIN SURVEYS P.O. BOX 1786-HOBBS, NEW MEXICO

1000 0 1000 2000 FEET

LINN OPERATING, INC.


TURNER A BATTERY FLARE PIPELINE

A PIPELINE CROSSING USA LAND IN
SECTION 18, TOWNSHIP 17 SOUTH, RANGE 31 EAST,
N.M.P.M., EDDY COUNTY, NEW MEXICO.

Survey Date: 04-17-2013 | Sh

Sheet 1 c

Sheets



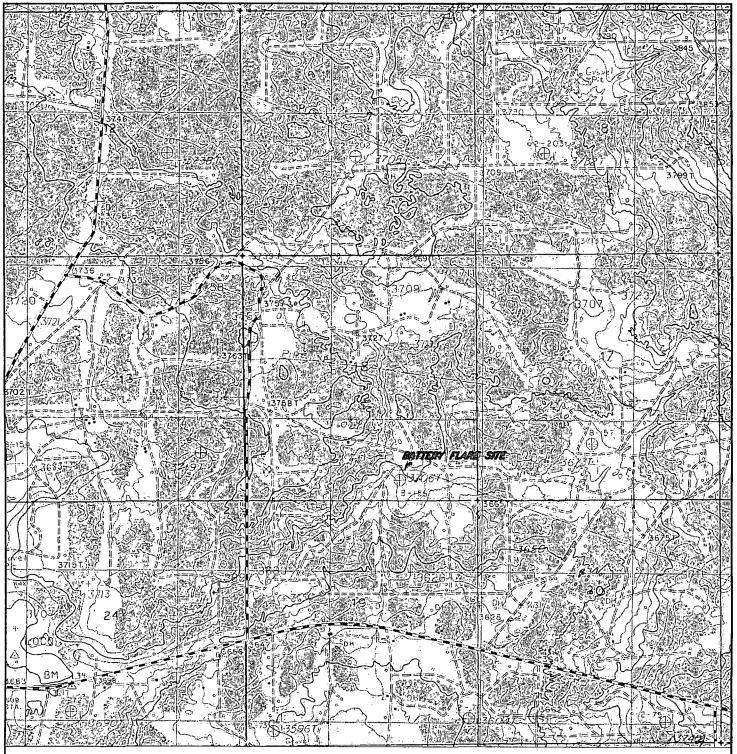
PROPOSED PIPELINE AND TURNER A BATTERY FLARE SITE Section 18, Township 17 South, Range 31 East, N.M.P.M., Eddy County, New Mexico.



P.O. Box 1786 1120 N. West County Rd. Hobbs, New Mexico 88241 (575) 393—7316 — Office (575) 392—2206 — Fax basinsurveys.com W.O. Number: KJG — 28309

Scale: 1" = 1000'

YELLOW TINT — USA LAND BLUE TINT — STATE LAND NATURAL COLOR — FEE LAND LINN OPERATING, INC.



PROPOSED PIPELINE AND TURNER A BATTERY FLARE SITE Section 18, Township 17 South, Range 31 East, N.M.P.M., Eddy County, New Mexico.



P.O. Box 1786 1120 N. West County Rd. Hobbs, New Mexico 88241 (575) 393-7316 - Office (575) 392-2206 - Fax basinsurveys.com

1	W.O. Number: KJG — 28309
	Survey Date: 04-17-2013
	Scale: 1" = 2000'
	Date: 04-22-2013

LINN OPERATING, INC. BLM LEASE NUMBER: NMLC 029395A COMPANY NAME: LINN Operating INC ASSOCIATED WELL NAME: Turner A 24A

STANDARD STIPULATIONS FOR SURFACE INSTALLED PIPELINES

A copy of the application (Grant, Sundry Notice, APD) and attachments, including stipulations, survey plat and/or map, will be on location during construction. BLM personnel may request to you a copy of your permit during construction to ensure compliance with all stipulations.

Holder agrees to comply with the following stipulations to the satisfaction of the Authorized Officer:

- 1. The holder shall indemnify the United States against any liability for damage to life or property arising from the occupancy or use of public lands under this grant.
- 2. The holder shall comply with all applicable Federal laws and regulations existing or hereafter enacted or promulgated. In any event, the holder shall comply with the Toxic Substances Control Act of 1976 as amended, 15 USC 2601 et seq. (1982) with regards to any toxic substances that are used, generated by or stored on the right-of-way or on facilities authorized under this right-of-way grant. (See 40 CFR, Part 702-799 and especially, provisions on polychlorinated biphenyls, 40 CFR 761.1-761.193.) Additionally, any release of toxic substances (leaks, spills, etc.) in excess of the reportable quantity established by 40 CFR, Part 117 shall be reported as required by the Comprehensive Environmental Response, Compensation, and Liability Act, section 102b. A copy of any report required or requested by any Federal agency or State government as a result of a reportable release or spill of any toxic substances shall be furnished to the authorized officer concurrent with the filing of the reports to the involved Federal agency or State government.
- 3. The holder agrees to indemnify the United States against any liability arising from the release of any hazardous substance or hazardous waste (as these terms are defined in the Comprehensive Environmental Response, Compensation and Liability Act of 1980, 42 U.S.C. 9601, et seq. or the Resource Conservation and Recovery Act, 42 U.S.C. 6901, et seq.) on the Right-of-Way (unless the release or threatened release is wholly unrelated to activity of the Right-of-Way holder's activity on the Right-of-Way), or resulting from the activity of the Right-of-Way holder on the Right-of-Way. This agreement applies without regard to whether a release is caused by the holder, its agent, or unrelated third parties.
- 4. The holder shall be liable for damage or injury to the United States to the extent provided by 43 CFR Sec. 2883.1-4. The holder shall be held to a standard of strict liability for damage or injury to the United States resulting from pipe rupture, fire, or spills caused or substantially aggravated by any of the following within the right-of-way or permit area:
 - a. Activities of the holder including, but not limited to construction, operation, maintenance,

and termination of the facility.

- b. Activities of other parties including, but not limited to:
 - (1) Land clearing.
 - (2) Earth-disturbing and earth-moving work.
 - (3) Blasting.
 - (4) Vandalism and sabotage.
- c. Acts of God.

The maximum limitation for such strict liability damages shall not exceed one million dollars (\$1,000,000) for any one event, and any liability in excess of such amount shall be determined by the ordinary rules of negligence of the jurisdiction in which the damage or injury occurred.

This section shall not impose strict liability for damage or injury resulting primarily from an act of war or from the negligent acts or omissions of the United States.

- 5. If, during any phase of the construction, operation, maintenance, or termination of the pipeline, any oil, salt water, or other pollutant should be discharged from the pipeline system, impacting Federal lands, the control and total removal, disposal, and cleaning up of such oil, salt water, or other pollutant, wherever found, shall be the responsibility of the holder, regardless of fault. Upon failure of the holder to control, dispose of, or clean up such discharge on or affecting Federal lands, or to repair all damages resulting therefrom, on the Federal lands, the Authorized Officer may take such measures as he deems necessary to control and clean up the discharge and restore the area, including, where appropriate, the aquatic environment and fish and wildlife habitats, at the full expense of the holder. Such action by the Authorized Officer shall not relieve the holder of any responsibility as provided herein.
- 6. All construction and maintenance activity will be confined to the authorized right-of-way width of _______ feet. If the pipeline route follows an existing road or buried pipeline right-of-way, the surface pipeline must be installed no farther than 10 feet from the edge of the road or buried pipeline right-of-way. If existing surface pipelines prevent this distance, the proposed surface pipeline must be installed immediately adjacent to the outer surface pipeline. All construction and maintenance activity will be confined to existing roads or right-of-ways.
- 7. No blading or clearing of any vegetation will be allowed unless approved in writing by the Authorized Officer.
- 8. The holder shall install the pipeline on the surface in such a manner that will minimize suspension of the pipeline across low areas in the terrain. In hummocky of duney areas, the pipeline will be "snaked" around hummocks and dunes rather then suspended across these features.
- 9. The pipeline shall be buried with a minimum of <u>24</u> inches under all roads, "two-tracks," and trails. Burial of the pipe will continue for 20 feet on each side of each crossing. The condition of the road, upon completion of construction, shall be returned to at least its former state with no bumps or dips remaining in the road surface.

- 10. The holder shall minimize disturbance to existing fences and other improvements on public lands. The holder is required to promptly repair improvements to at least their former state. Functional use of these improvements will be maintained at all times. The holder will contact the owner of any improvements prior to disturbing them. When necessary to pass through a fence line, the fence shall be braced on both sides of the passageway prior to cutting of the fence. No permanent gates will be allowed unless approved by the Authorized Officer.
- 11. In those areas where erosion control structures are required to stabilize soil conditions, the holder will install such structures as are suitable for the specific soil conditions being encountered and which are in accordance with sound resource management practices.
- 12. Excluding the pipe, all above-ground structures not subject to safety requirement shall be painted by the holder to blend with the natural color of the landscape. The paint used shall be a color which simulates "Standard Environmental Colors" **Shale Green**, Munsell Soil Color No. 5Y 4/2; designated by the Rocky Mountain Five State Interagency Committee.
- 13. The pipeline will be identified by signs at the point of origin and completion of the right-of-way and at all road crossings. At a minimum, signs will state the holder's name, BLM serial number, and the product being transported. Signs will be maintained in a legible condition for the life of the pipeline.
- 14. The holder shall not use the pipeline route as a road for purposes other than routine maintenance as determined necessary by the Authorized Officer in consultation with the holder. The holder will take whatever steps are necessary to ensure that the pipeline route is not used as a roadway.
- 15. Any cultural and/or paleontological resource (historic or prehistoric site or object) discovered by the holder, or any person working on his behalf, on public or Federal land shall be immediately reported to the authorized officer. Holder shall suspend all operations in the immediate area of such discovery until written authorization to proceed is issued by the authorized officer. An evaluation of the discovery will be made by the authorized officer to determine appropriate cultural or scientific values. The holder will be responsible for the cost of evaluation and any decision as to proper mitigation measures will be made by the authorized officer after consulting with the holder.
- 16. The operator shall be held responsible if noxious weeds become established within the areas of operations. Weed control shall be required on the disturbed land where noxious weeds exist, which includes the roads, powerline corridor, and adjacent land affected by the establishment of weeds due to this action. The operator shall consult with the Authorized Officer for acceptable weed control methods, which include following EPA and BLM requirements and policies.
- 17. Surface pipelines must be less than or equal to 4 inches and a working pressure below 125 psi.

18. Special Stipulations:

a. <u>Lesser Prairie-Chicken:</u> Oil and gas activities will not be allowed in lesser prairie-chicken habitat during the period from March 1st through June 15th annually. During that period, other activities that produce noise or involve human activity, such as the maintenance of oil and gas facilities and pipeline, road, and well pad construction, will be allowed except between 3:00 am and 9:00 am. The 3:00 am to 9:00 am restriction will not apply to normal, around-the-clock operations, such as venting, flaring, or pumping, which do not require a human presence during this period. Normal vehicle use on existing roads will not be restricted.