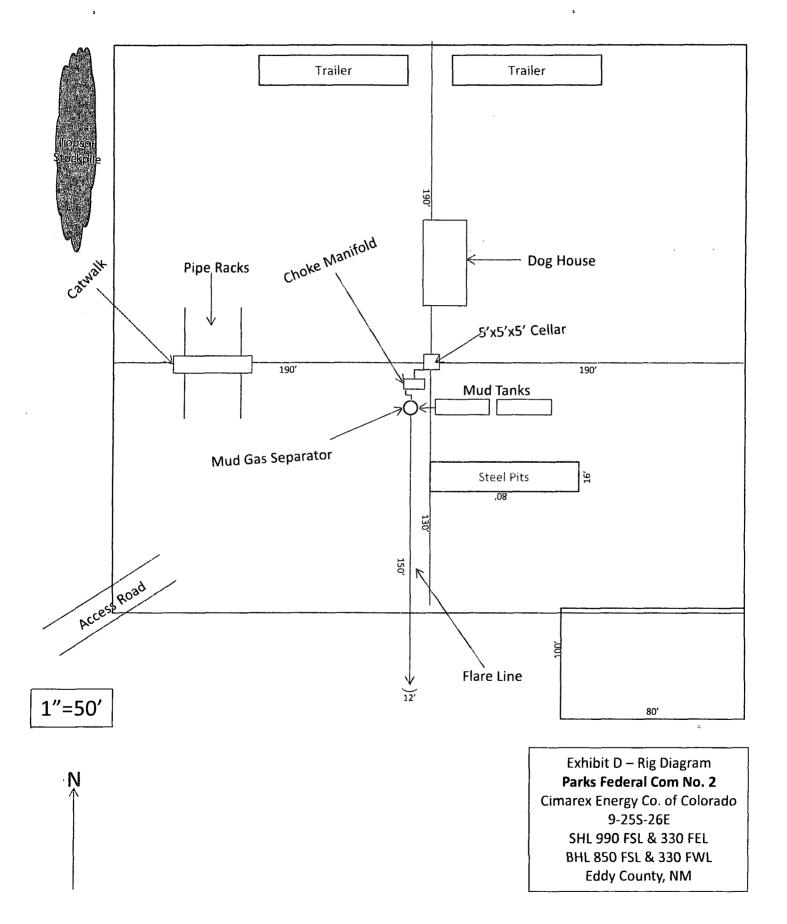
## UNITED STATES DEPARTMENT OF THE INTERIOR BUREAU OF LAND MANAGEMENT

OCD Artesia

FORM APPROVED OMB NO. 1004-0135

	Expires:		
ease Seri	al No		

SUNDRY NOTICES AND REPORTS ON WELLS  Do not use this form for proposals to drill or to re-enter an abandoned well. Use form 3160-3 (APD) for such proposals.					Lease Senal No.     NMNM19836      If Indian, Allottee or Tribe Name			
SUBMIT IN TRIPLICATE - Other instructions on reverse side.				7. If Unit or CA/Agreement, Name and/or No.				
1. Type of Well  2 Oil Well Gas Well Other					8. Well Name and No. PARKS FEDERAL COM 2H			
2. Name of Operator Contact: ARICKA EASTERLING CIMAREX ENERGY COMPANY E-Mail: aeasterling@cimarex.com					9. API Well No. 30-015-39186			
3a. Address	(include area code) 10. Field and Pool, or Exploratory							
202 S. CHEYENNE AVE, SUITE 1000 Ph: 918-56 TULSA, OK 74103			D-7060 BONE SPRING WILDCAT 46			DCAT 4964037		
4. Location of Well (Footage, Sec., T	., R., M., or Survey Description)	)			11. County or Pari	sh, and St	ate	
Sec 9 T25S R26E 990FSL 33	OFEL				EDDY COUN	ITY, NN	1	
12. CHECK APPI	ROPRIATE BOX(ES) TO	INDICATE	NATURE OF	NOTICE, RI	EPORT, OR OTI	IER DA	ATA	
TYPE OF SUBMISSION TYPE OF ACTION								
Notice of Intent	☐ Acidize ☐ Dec		epen Producti		ion (Start/Resume)		Water Shut-Off	
_	☐ Alter Casing	☐ Frac	ture Treat	Reclam:	ation		Well Integrity	
☐ Subsequent Report	□ Casing Repair	Nev	Construction	☐ Recomplete			Other	
☐ Final Abandonment Notice	Change Plans	Plug	and Abandon	□ Tempor	☐ Temporarily Abandon		ange to Original A	
	Convert to Injection	🗖 Plug	Back	■ Water D	☐ Water Disposal			
If the proposal is to deepen directions Attach the Bond under which the wor following completion of the involved testing has been completed. Final Attached that the site is ready for final Cimarex Energy Inc. respectfuattached diagram.  Cimarex is proposing a 380' X	k will be performed or provide operations. If the operation respondenment Notices shall be file inal inspection.)  Illy requests approval to compare the compared to compared the compared to compare the compared to compared to compared the compared to compare the compared to compared to compared the compared to compared to compared the compared the compared to compared the compared the compared to compared the compared to compared the compared the compared to compared the compared to compared the compared to	the Bond No. or ults in a multipled only after all hange the rig	n file with BLM/BI e completion or rec requirements, inclu	A. Required subcompletion in a redimer in a redimer ion a reclamation tated on the	osequent reports shall new interval, a Form n, have been complete	be filed v 3160-4 sh ed, and the	vithin 30 days all be filed once	
		Or	iginal cond	itions of A	pproval Apply		12/2928	
		Or:	ginal interi	m reclamo	from opplies.			
OK Surface Legion &	12-13-203					RE	CEIVED	
14. I hereby certify that the foregoing is true and correct.  Electronic Submission #227725 verified by the BLM Well Information System  For CIMAREX ENERGY COMPANY, sent to the Carlsbad  Committed to AFMSS for processing by KURT SIMMONS on 12/02/2013 ()				System	D	EC <b>3 0</b> 2013		
				MMOCD ARTESIA				
Name(Printed/Typed) ARICKA EASTERLING			-	LATORY AN	`* ii	"MARK	OCD ARTESIA	
Signature (Electronic S			Date 11/22/2					
	THIS SPACE FO	R FEDERA	L OR STATE	OFFICE US	SE		<del>,</del>	
Approved By Jomes C. Comes 2n_		FIELD MANAGER			/Z-Z0-/3 Date			
Conditions of approval, if any, are attached ertify that the applicant holds legal or equ which would entitle the applicant to condu	itable title to those rights in the	not warrant or subject lease	CARLSBAD Office	FIELD OFFI	CE			
Title 18 U.S.C. Section 1001 and Title 43 States any false, fictitious or fraudulent s	U.S.C. Section 1212, make it a catatements or representations as	crime for any pe to any matter w	rson knowingly an thin its jurisdiction	d willfully to ma	ke to any department	or agenc	y of the United	



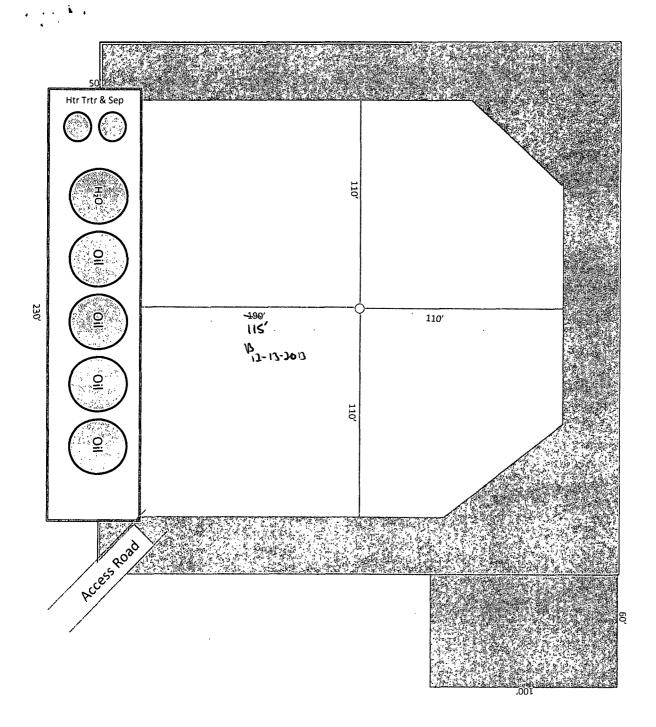
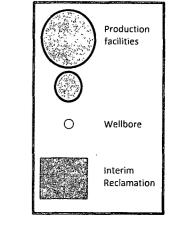


Exhibit D-1
Parks Federal Com No. 2
Cimarex Energy Co. of Colorado
9-25S-26E
SHL 990 FSL & 330 FEL
BHL 850 FSL & 330 FWL
Eddy County, NM



N