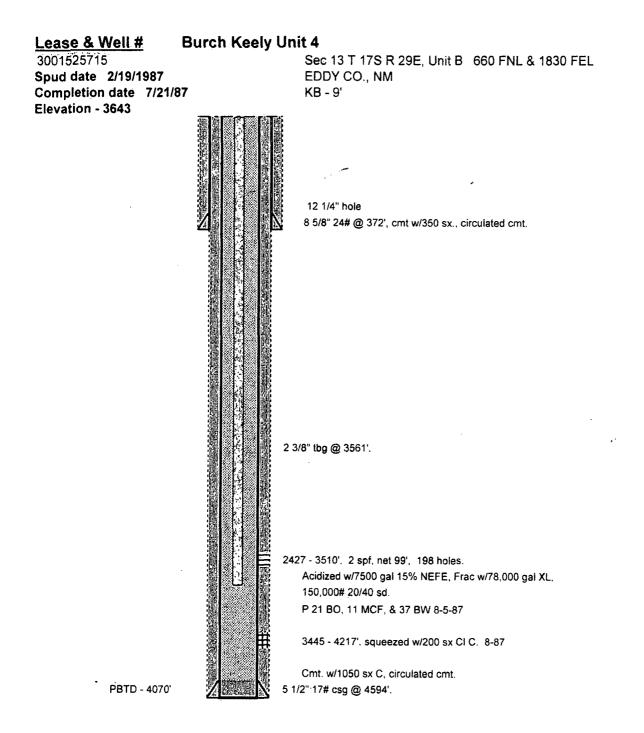
Prima 1463 Pringer 2003 LINITED STATES PERTIFY TO FIRST STATES Description SUPPARTNEENT OF THE INTERIOR BUREAU OF LAND MANAGEMENT RECEIPTED Do not use this form for proposals to difficient or provide to different intervention of the Part of the Automation of the Part of the Automatic of	• •	OCD Artesia					
SUBMIT IN TRIPLICATE - Other instructions on Tever995960 1. Type of Will 0.01 Will Gas Well Other 9. Well Name and No. 2. Olive of Darian 0.01 Will Gas Well Other 9. ARW KI Name and No. 2. Name of Operation Connect DAVID A EVLER 9. ARW KI Name and No. 2. October Of David In Case Well Other 0.015-25715-00-51 9. 2. Address Operation 10. Fedda and Policy 10. Fedda and Policy 3. Address One Concert Case Mell Concert David David Pill 10. Fedda and Policy 10. Fedda and Policy 3. Address One Concert Case Mell Concert David David Pill 10. Fedda and Policy 11. Concert of Well Advid David David Pill 3. Address One Concert David Pill Pill 11. Concert of Well Pill 11. Concert of Well Advid David Pill 3. Advect of Intext Activize Partue Treat Activize Partue Treat Activize David Pill Pill 3. Advect of Intext Activize Partue Treat Partue Tre	Form 3160-5 (August 2007)	DEPARTMENT OF THE INTERIOR BUREAU OF LAND MANAGEMENT SUNDRY NOTICES AND REPORTS ON WELLS Do not use this form for proposals to drill or to re-enternal 0 2014 abandoned well. Use form 3160-3 (APD) for such proposals.				OMB NO. 1004-0135 Expires: July 31, 2010 5. Lease Serial No. NMLC028784C	
Bound and a constraint of the second cons					 If Unit or CA/Agreement, Name and/or No. NMNM88525X 		
Twee of Opening Construction Construction							
ONE CONCHO CENTER 600 WILLINOIS AVENUE Ph: 432-687-3033 GRAYBURG 4. Leastinn of Well (Fourage, Sec. T. R. M., or Survey Description) 11. County or Parish, and State Sec 13 T17S P2BE NWNE 660FNL 1830FEL EDDY COUNTY, NM 12. CHECK APPROPRIATE BOX(ES) TO INDICATE NATURE OF NOTICE, REPORT, OR OTHER DATA TYPE OF SUBMISSION TYPE OF ACTION Subsequent Report Casing Repair Deepen Grade Plant Production (Start/Resume) Well Integrity Guing Repair Net: Cosing Repair Net: Cosing Repair Net: Cosing Procure Treat Reclamation Well Integrity Guing Repair Convert to Injection Plug and Abandon Temporarily Abandon Temporarily Abandon Temporarily Abandon 13. Describe Proposed or Completed Operation (Istary State all perintem studies in and the served and previous machine ad zone, toto insist and a partice instate and and messard and bandon in a new tree on approxime duration there of. If the proposed is to depend or instate instance instate in a multiple completion or tree completion or the instance ad zone, shall completion or the instand source ad zone, toto instance ad zone,	2. Name of Operator Contact: DAVID A EYLER COG OPERATING LLC E-Mail: DEYLER@MILAGRO-RES.COM						
Sec 13 T17S R29E NWNE 660FNL 1830FEL EDDY COUNTY, NM 12. CHECK APPROPRIATE BOX(ES) TO INDICATE NATURE OF NOTICE, REPORT, OR OTHER DATA TYPE OF SUBMISSION TYPE OF ACTION Water Shur-Off Additize Subsequent Report Charge Plans Charge Plans Plag and Abandon Torper of public Completed Complete Comple	ONE CONCHO CENTER 600 W ILLINOIS AVENUE Ph: 432-687-3033						
TYPE OF SUBMISSION TYPE OF ACTION Notice of Intent Acidize Despine Subsequent Report Casing Repair New Construction Reclamation Well Integrity Casing Repair New Construction Reclamation Well Integrity Casing Repair New Construction Reclamation Well Integrity Casing Repair New Construction Recomplete Other The proposal so to depend intervitionally give subscriptice locations and measured and rule vortex to negative the actions and measured and rule vortex of advector dependence of the proposal vortex to negative the negative measured and rule vortex of advector dependence of the proposal vortex on proposed work and approximate duration thereof. If the proposal vortex to negative in an unit proposed work and approximate duration thereof. If the proposal vortex to negative in an unit proposed work and approximate duration thereof. If the proposal vortex to negative in an unit proposed work and approximate duration thereof. If the proposal vortex to negative in an unit proposed work and approximate duration thereof. If the proposal vortex in a unit proposed work and approximate duration thereof. If the proposal vortex in an unit proposed work and approximate duration thereof. If the proposal vortex in a unit proposed work and approximate dur							
Notice of Intent Notice of Intent Alter Casing Practure Treat Reclamation Water Shut-Off Alter Casing Practure Treat Reclamation Water Shut-Off Casing Repair New Construction Recomplete Other	12. CHECK A	PPROPRIATE BOX(ES) TO IN	DICATE NATURE OF N	NOTICE, RI	EPORT, OR OTHE	R DATA	
A Notice of Intent Atter Casing Practure Treat Reclamation Well Integrity Casing Repair New Construction Recomplete Other Conserve Interview Casing Repair New Construction Recomplete Other Conserve Interview Conserve Interview Plug and Abandon Plug Back Water Disposal Second ander which work will be preformed rough the bank on an flew wing RuMMAR. Required subsequent report shall be field within Subsequent Report Conserve Interview Second ander which work will be preformed rough the bank on an flew wing RuMMAR. Required subsequent report shall be field within Second ander which work will be preformed rough the bank on an flew wing RuMMAR. Required subsequent report shall be field within Second ander which work will be preformed rough the bank on an flew wing RuMMAR. Required subsequent report shall be field within the shall be field within an anulpipe completion or recompleted, and the operations to dependence determined that the shall be field within the shall be field within the shall be field within Second ander which work will be preformed rough the preform	TYPE OF SUBMISSION	TYPE OF ACTION					
If the proposal is to deepen directionally or recomplete horizontally, give subsurface locations and measured and true' vertical depths of all pertinent markers and zones. Attach the Bond under Which the work will be performed or provide the Bond No. on file with BL/MBIA. Required subsequence tesports alls be filed only after all requirements, including reclamation, have been completed. Final Abandment Notices shall be filed only after all requirements, including reclamation, have been completed. 1) SET 5-1/2°CIBP @ 2,400; PUMP 25 SXS.CMT. @ 2,400-2,250°(T/GRBG); CIRC. WELL. RECLAMATION PROCEDURE ATTACHED 2) PUMP 40 SXS.CMT. @ 1,137-892′(T/YATES, B/SALT); WOC X TAG CMT. PLUG. RECLAMATION PROCEDURE ATTACHED 3) MIX X CIRC. TO SURF. 75 SXS.CMT. @ 530'-3′(T/SALT, 8-5/8°CSG, SHOE). A) DIG OUT X CUT OFF WELLHEAD 3' B.G.L.; WELD STEEL PLATE TO CSGS. X INSTALL GROUND LEVEL DRY HOLE 4) DIG OUT X CUT OFF WELLHEAD 3' B.G.L.; WELD STEEL PLATE TO CSGS. X INSTALL GROUND LEVEL DRY HOLE MARKER. DURING THIS PROCEDURE WE PLAN TO USE THE CLOSED-LOOP SYSTEM W/ A STEEL TANK AND HAUL CONTENTS TO THE REQUIRED DISPOSAL, PER OCD RULE 19.15.17. SEE ATTACHED FOR CONDITIONS OF APPROVAL. 14. 1 hereby certify that the foregoing is true and correct. Electronic Submission #232949 verified by the BLM Well Information System For COG OPERATING LC, sent to the Carlsbad 14. 1 hereby certify that the foregoing is true and correct. Electronic Submission #232949 verified by the BLM Well Information System For COG OPERATING LC, sent to the Carlsbad 15. Signature (Electronic Submission) Da	Subsequent Report	 Alter Casing Casing Repair Change Plans 	 Fracture Treat New Construction Plug and Abandon 	Reclamation Recomplete Temporarily Abandon		U Well Integrity	
CONDITIONS OF APPROVAL In the foregoing is true and correct. Electronic Submission #232949 verified by the BLM Well Information System For COG OPERATING LLC, sent to the Carlsbad Committed to AFMSS for processing by JENNIFER MASON on 02/06/2014 (14JAM0120SE) Name(Printed/Typed) DAVID A EYLER Title AGENT Signature (Electronic Submission) Date 01/23/2014 THIS SPACE FOR FEDERAL OR STATE OFFICE USE Approved By Title JEAS Z=-//I -1-4 Office USE Office does not warrant or certify that he applicant to conduct operations in the subject lease which would entitle/the applicant to conduct operations thereon. Office IGE Office IGE Title 18/U.S.C. Section 1001 and Title 43 U.S.C. Section 1212, make it a crime for any person knowingly and willfully to make to any department or agency of the United	If the proposal is to deepen directionally or recomplete horizontally, give subsurface locations and measured and true vertical depths of all pertinent markers and zones. Attach the Bond under which the work will be performed or provide the Bond No. on file with BLM/BIA. Required subsequent reports shall be filed within 30 days following completion of the involved operations. If the operation results in a multiple completion or recompletion in a new interval, a Form 3160-4 shall be filed once testing has been completed. Final Abandonment Notices shall be filed only after all requirements, including reclamation, have been completed, and the operator has determined that the site is ready for final inspection.) 1) SET 5-1/2"CIBP @ 2,400'; PUMP 25 SXS.CMT. @ 2,400'-2,250'(T/GRBG); CIRC. WELL. 2) PUMP 40 SXS.CMT. @ 1,137'-892'(T/YATES,B/SALT); WOC X TAG CMT. PLUG. 3) MIX X CIRC. TO SURF. 75 SXS.CMT. @ 530'-3'(T/SALT, 8-5/8"CSG.SHOE). 4) DIG OUT X CUT OFF WELLHEAD 3' B.G.L.; WELD STEEL PLATE TO CSGS. X INSTALL GROUND LEVEL DRY HOLE MARKER. DURING THIS PROCEDURE WE PLAN TO USE THE CLOSED-LOOP SYSTEM W/ A STEEL TANK AND HAUL CONTENTS TO						
Electronic Submission #232949 verified by the BLM Well Information System For COG OPERATING L.C., sent to the Carlsbad Committed to AFMSS for processing by JEN IFER MASON on 02/06/2014 (14JAM0120SE) Name(Printed/Typed) DAVID A EYLER Title AGENT Signature (Electronic Submission) Date 01/23/2014 THIS SPACE FOR FEDERAL OR STATE OFFICE USE Approved By James Title James Conditions of approval, if any, are attached. Approval of this notice does not warrant or certify that the applicant to conduct operations thereon. Title James Office Office Office Office Title 18[U.S.C. Section 1001 and Title 43 U.S.C. Section 1212, make it a crime for any person knowingly and willfully to make to any department or agency of the United		AD 3/11/14 Oceaned to treased NUISCE					
THIS SPACE FOR FEDERAL OR STATE OFFICE USE Approved By Ames Z - // - / 7 Conditions of approval, if any, are attached. Approval of this notice does not warrant or certify that the applicant holds legal or equitable title to those rights in the subject lease which would entitle the applicant to conduct operations thereon. Office Office Title 18 U.S.C. Section 1001 and Title 43 U.S.C. Section 1212, make it a crime for any person knowingly and willfully to make to any department or agency of the United	c	Electronic Submission #2329 For COG OPER ommitted to AFMSS for processing	ATING LLC, sent to the Ca g by JENNIFER MASON on	arlsbad 02/06/2014 (2		
Approved By Ames Approval Title Conditions of approval, if any, are attached. Approval of this notice does not warrant or certify that the applicant holds legal or equitable title to those rights in the subject lease which would entitle the applicant to conduct operations thereon. Title Conditions Conditand Conditand C	Signature (Electron	nic Submission)	Date 01/23/20	014			
Approved By Image:		THIS SPACE FOR F	FEDERAL OR STATE	OFFICE U	SE		
certify that the applicant holds legal or equitable title to those rights in the subject lease which would entitle the applicant to conduct operations thereon. Title 18 U.S.C. Section 1001 and Title 43 U.S.C. Section 1212, make it a crime for any person knowingly and willfully to make to any department or agency of the United	Approved By fame	a. amos	Title	EPS	······		
	certify that the applicant holds legal or which would entitle the applicant to co Title 18 U.S.C. Section 1001 and Title	r equitable title to those rights in the subj onduct operations thereon. e 43 U.S.C. Section 1212, make it a crime	e for any person knowingly and	willfully to ma	ke to any department or	agency of the United	

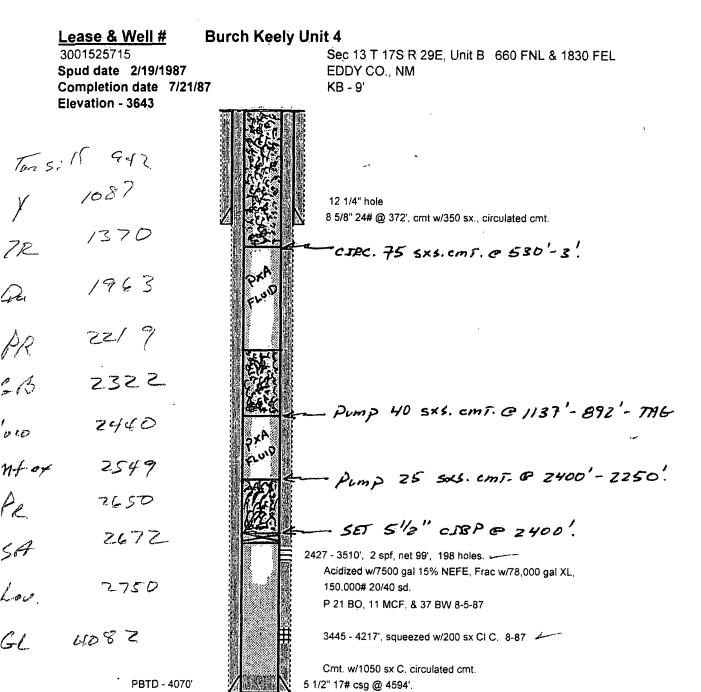
** BLM REVISED **

COG Operating, LLC

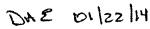
,

Υ.





C:\Users\david\AppData\Local\Microsoft\Windows\Temporary Internet Files\Content.Outlook\EYXHIDAE\Burch Keely Unit 4 WBS.xls 12/16/2013



COG Operating, LLC

:

ŝ

BUREAU OF LAND MANAGEMENT Carlsbad Field Office 620 East Greene Street Carlsbad, New Mexico 88220 575-234-5972

Permanent Abandonment of Federal Wells Conditions of Approval

Failure to comply with the following Conditions of Approval may result in a Notice of Incidents of Noncompliance (INC) in accordance with 43 CFR 3163.1.

١,

1. Plugging operations shall commence within <u>ninety (90)</u> days from the approval date of this Notice of Intent to Abandon.

If you are unable to plug the well by the 90th day provide this office, prior to the 90th day, with the reason for not meeting the deadline and a date when we can expect the well to be plugged. Failure to do so will result in enforcement action.

2. <u>Notification:</u> Contact the appropriate BLM office at least 24 hours prior to the commencing of any plugging operations. For wells in Chaves and Roosevelt County, call 575-627-0272; Eddy County, call 575-361-2822; Lea County, call 575-393-3612.

3. <u>Blowout Preventers</u>: A blowout preventer (BOP), as appropriate, shall be installed before commencing any plugging operation. The minimum BOP requirement is a 2M system for a well not deeper than 9,090 feet; a 3M system for a well not deeper than 13,636 feet; and a 5M system for a well not deeper than 22,727 feet.

4. <u>Mud Requirement:</u> Mud shall be placed between all plugs. Minimum consistency of plugging mud shall be obtained by mixing at the rate of 25 sacks (50 pounds each) of gel per 100 barrels of water. Minimum nine (9) pounds per gallon.

5. <u>Cement Requirement</u>: Sufficient cement shall be used to bring any required plug to the specified depth and length. Any given cement volumes on the proposed plugging procedure are merely estimates and are not final. Unless specific approval is received, no plug except the surface plug shall be less than 25 sacks of cement. In lieu of a cement plug in a cased hole, a bridge plug set within 50 feet to 100 feet above the perforations shall be capped with 25 sacks of cement. If a bailer is used to cap this plug, 35 feet of cement shall be sufficient.

Unless otherwise specified in the approved procedure, the cement plug shall consist of either Neat Class "C", for up to 7,500 feet of depth or Neat Class "H", for deeper than 7,500 feet plugs.

6. <u>Dry Hole Marker</u>: All casing shall be cut-off at the base of the cellar or 3 feet below final restored ground level (whichever is deeper). The well bore shall then be capped with a 4-inch pipe, 10-feet in length, 4 feet above ground and embedded in cement. The following information shall be permanently inscribed on the dry hole marker: well name and number, name of the operator, lease serial number, surveyed location (quarter-quarter section, section, township and range or other authorized survey designation acceptable to the authorized officer such as metes and bounds).

7. <u>Subsequent Plugging Reporting</u>: Within 30 days after plugging work is completed, file one original and five copies of the Subsequent Report of Abandonment, Form 3160-5 to BLM. The report should give in detail the manner in which the plugging work was carried out, the extent (by depths) of cement plugs placed, and the size and location (by depths) of casing left in the well. **Show date well was plugged.**

8. <u>Trash:</u> All trash, junk and other waste material shall be contained in trash cages or bins to prevent scattering and will be removed and deposited in an approved sanitary landfill. Burial on site is not permitted.

Following the submission and approval of the Subsequent Report of Abandonment, surface restoration conditions of approval will be developed and furnished to you.

Requirements for ground level dry hole markers <u>Well Identification Markers</u> Conditions of Approval (COA)

3

The BLM Carlsbad Field Office (CFO) Conditions of Approval (COA) Requires that ground level dry hole markers be placed on well within the Lesser Prairie Chicken habitat area. The dry hole markers will be to the following specifications. The operator will construct the markers as follows:

- 1. An 8 inch X 8 inch steel plate 1/8 to 3/16 of an inch thick is to be placed on the old dry hole marker stand pipe 2 inches from ground level, in the Lesser Prairie Chicken habitat area.
- 2. Steel plate may be welded or bolted approximately 2 inches from ground level on the stand pipes. If plates are bolted to the stand pipe, the person installing the plate will be required to weld a pipe collar on the plate and place a minimum of two set screws/bolt on each collar. Aluminum data plates may be bolted with minimum ¼ inch bolt and locking nuts or self tapping fine threaded screws. A minimum of one in each corner is to be installed on each plate.
- 3. An 8 inch x 8 inch aluminum plate, which is 12 gauge or .080 sign material (1/8 inch aluminum plate may be used in place of the .080 plate) with the required information for that well stamped or engraved in a minimum 3/8 inch tall letter or number.
- 4. The following information will be stamped or engraved on the 8 inch X 8 inch aluminum plate in the following order.
 - a. First row: Operators name
 - b. Second row: Well name and number
 - c. Third row: Legal location to include ¹/₄ ¹/₄, Section, Township, and range. If the legal location cannot be placed on one row it can be split into two rows with the ¹/₄ ¹/₄ (example: 1980 FNL 1980 FWL) being on the top row.
 - d. Fourth row: Lease Number and API number.
 - i. Example marker plate: (attached)

NMOCD Order No. R-12965 also required the operator to notify NMOCD when this type of dry hole marker is used. This can be done on the subsequent report of abandonment which is submitted to the BLM after the well is plugged. State that a ground level dry hole marker was installed as required in the COA's from the BLM.



United States Department of the Interior

BUREAU OF LAND MANAGEMENT Carlsbad Field Office 620 E. Greene St. Carlsbad, New Mexico 88220-6292 www.blm.gov/nm



In Reply Refer To: 1310

Reclamation Objectives and Procedures

Reclamation Objective: Oil and gas development is one of many uses of the public lands and resources. While development may have a short- or long-term effect on the land, successful reclamation can ensure the effect is not permanent. During the life of the development, all disturbed areas not needed for active support of production operations should undergo "interim" reclamation in order to minimize the environmental impacts of development on other resources and uses. At final abandonment, well locations, production facilities, and access roads must undergo "final" reclamation so that the character and productivity of the land and water are restored.

The long-term objective of final reclamation is to set the course for eventual ecosystem restoration, including the restoration of the natural vegetation community, hydrology, and wildlife habitats. In most cases this means returning the land to a condition approximating or equal to that which existed prior to the disturbance. The final goal of reclamation is to restore the character of the land and water to its predisturbance condition. The operator is generally not responsible for achieving full ecological restoration of the site. Instead, the operator must achieve the short-term stability, visual, hydrological, and productivity objectives of the surface management agency and take steps necessary to ensure that long-term objectives will be reached through natural processes.

To achieve these objectives, remove any and all contaminants, scrap/trash, equipment, pipelines and powerlines. Strip and remove caliche, contour the location to blend with the surrounding landscape, redistribute the native soils, provide erosion control as needed, rip and seed as specified in the original APD COA. This will apply to well pads, facilities, and access roads. Barricade access road at the starting point. If reserve pits have not reclaimed due to salts or other contaminants, submit a plan for approval, as to how you propose to provide adequate restoration of the pit area.

- 1. The Application for Permit to Drill or Reenter (APD, Form 3160-3), Surface Use Plan of Operations must include adequate measures for stabilization and reclamation of disturbed lands. Oil and Gas operators must plan for reclamation, both interim and final, up front in the APD process as per Onshore Oil and Gas Order No. 1.
- 2. For wells and/or access roads not having an approved plan, or an inadequate plan for surface reclamation (either interim or final reclamation), the operator must submit a proposal describing the procedures for reclamation. For interim reclamation, the appropriate time for submittal would be when filing the Well Completion or Recompletion Report and Log (Form 3160-4). For final reclamation, the appropriate time for submittal would be when filing the Appropriate time for submittal would be when filing the Vell Completion or Recompletion Report and Log (Form 3160-4). For final reclamation, the appropriate time for submittal would be when filing the Notice of Intent, or the Subsequent Report of Abandonment, Sundry Notices and Reports on Wells (Form 3160-5). Interim reclamation is to be completed within 6 months of well completion, and final reclamation is to be completed within 6 months.
- 3. The operator must file a Subsequent Report Plug and Abandonment (Form 3160-5) following the plugging of a well.
- 4. Previous instruction had you waiting for a BLM specialist to inspect the location and provide you with reclamation requirements. If you have an approved Surface Use Plan of Operation and/or an approved Sundry Notice, you are free to proceed with reclamation as per approved APD. If you have issues or concerns, contact a BLM specialist to assist you. It would be in your interest to have a BLM specialist look at the location and access road prior to the removal of reclamation

equipment to ensure that it meets BLM objectives. Upon conclusion submit a Form 3160-5, Subsequent Report of Reclamation. This will prompt a specialist to inspect the location to verify work was completed as per approved plans.

- 5. The approved Subsequent Report of Reclamation will be your notice that the native soils, contour and seedbed have been reestablished. If the BLM objectives have not been met the operator will be notified and corrective actions may be required.
- 6. It is the responsibility of the operator to monitor these locations and/or access roads until such time as the operator feels that the BLM objective has been met. If after two growing seasons the location and/or access roads are not showing the potential for successful revegetation, additional actions may be needed. When you feel the BLM objectives have been met submit a Final Abandonment Notice (FAN), Form 3160-5, stating that all reclamation requirements have been achieved and the location and/or access road is ready for a final abandonment inspection.
- 7. At this time the BLM specialist will inspect the location and/or access road. If the native soils and contour have been restored, and the revegetation is successful, the FAN will be approved, releasing the operator of any further liability of the location and/or access road. If the location and/or access road have not achieved the objective, you will be notified as to additional work needed or additional time being needed to achieve the objective.

If there are any questions, please feel free to contact any of the following specialists:

Jim Amos Supervisory Petroleum Engineering Tech 575-234-5909, 575-361-2648 (Cell)

Solomon Hughes Natural Resource Specialist 575-234-5951

÷.,

Jeffery Robertson Natural Resource Specialist 575-234-2230

Mike Burton Environmental Protection Specialist 575-234-2226

Jennifer Van Curen Environmental Protection Specialist 575-234-5905

Linda Denniston Environmental Protection Specialist 575-234-5974

Jesse Rice Natural Resource Specialist 575-234-5913 Cody Layton Natural Resource Specialist 575-234-5959

Trishia Bad Bear Natural Resource Specialist 575-393-3612

Amanda Lynch Natural Resource Specialist 575-234-5922

Duncan Whitlock Environmental Protection Specialist 575-234-5926

Tanner Nygren Natural Resource Specialist 575-234-5975

Indra Dahal Natural Resource Specialist 575-234-5996