; Form 3160-5		OCD-ARTE	SIA	•	Ĺ
August 2007)	UNITED STATES EPARTMENT OF THE INTERIOR			FORM APPF OMB NO. 10 Expires: July	04-0135
SUNDRY	BUREAU OF LAND MANAGEMENT			se Serial No. " INM0557142	· · ·
Do not use th abandoned we	his form for proposals to drill or to 1 ell. Use form 3160-3 (APD) for such	re-enter an proposals.	6. If I	ndian, Allottee or Trib	be Name.
SUBMIT IN TR	PIPLICATE - Other instructions on re	everse side.	7. If l	Inition CA/Agreement	t, Name and/or No.
1. Type of Well 🔲 Gas Well 🔲 O	ther			I Name and No. ItipleSee Attached	V 200
2. Name of Operator YATES PETROLEUM CORP	Contact: MIRIAM M PORATIONE-Mail: mmorales@yatespetrol	ORALES eum.com		Well No. ItipleSee Attach	ed
3a. Address 105 SOUTH FOURTH STRE ARTESIA, NM 88210		No. (include area code) 748-4200 48-4664		eld and Pool, or Explo SEVEN RIVERS-( VEN RIVERS	oratory GLOR-YESO
4. Location of Well (Footage, Sec.,	T., R., M., or Survey Description)	· · ·		ounty or Parish, and S	n', *
MultipleSee Attached			EC	DY COUNTY, NI	Л ,
12. СНЕСК АРР	PROPRIATE BOX(ES) TO INDICAT	E NATURE OF N	OTICE, REPORT	, OR OTHER DA	ATA
TYPE OF SUBMISSION		TYPE OF	ACTION		1 1 1 1 1 1 1 1 1 1 1 1 1 1 1 1 1 1 1
🛛 Notice of Intent		eepen acture Treat	Production (Sta		Water Shut-Off
🗖 Subsequent Report		ew Construction	Recomplete		Well Integrity Other
Tinal Abandonment Notice	🗖 Change Plans 🗖 Pl	ug and Abandon " ug Back	Temporarily Al	Dandon	Irface Comminglin
determined that the site is ready for	rsified ownership (WI/OR), under OCE			Accep	nted for rec
Yates Petroleum respectfully the Ross EG Fed. #8 and the	requests approval to surface lease co Ross EG Fed. #3.	ommingle oil produc	tion only for	REC	· · · · · · · · · · · · · · · · · · ·
The commingled production v at NWNW, Sec. 20-T19S-R2	will be measured and sold at the Ross 5E.	EG tank battery fa	cilities located	APR (	3 2014
Please see site security diagr	ram and other documentation attach.	All owners will be r	notified.	NMOCD	ARTEBIA
BOTH WENS ARE	ON THE SAME LEASE	NO APPROU	al Required	1- Accepte	ed For Rea
	is true and correct. Electronic Submission #234533 verif For YATES PETROLEUM COR nmitted to AFMSS for processing by JEI MORALES	PORATION, sent to NNIFER MASON on (	the Carlsbad	)336SE)	турна та <u>н</u> м.
	Submission)	Date 02/04/20		3	
	THIS SPACE FOR FEDER				
Approved By ACCEPT	ED	DUNCAN W TitleEPS	VHITLOCK		Date 04/01/2014
	ed. Approval of this notice does not warrant or quitable title to those rights in the subject lease luct operations thereon.		· ·		÷
				. <u> </u>	
Title 18 U.S.C. Section 1001 and Title 43	3 U.S.C. Section 1212, make it a crime for any statements or representations as to any matter	within its jurisdiction.	villfully to make to an	y department or agenc	y of the United

# Additional data for EC transaction #234533 that would not fit on the form

Wells/Facilities, continued

Well/Fac Name, Number ROSS EG FEDERAL 3 ROSS EG FED 7 ROSS EG FEDERAL 4 ROSS EG FEDERAL 8 
 API Number
 Lc

 30-015-25903-00-S2
 Se

 30-015-26945-00-S3
 Se

 30-015-26770-00-S2
 Se

 30-015-26948-00-S2
 Se

Location Sec 20 T19S R25E NWNW 660FNL 660FWL Sec 20 T19S R25E SENW 1980FNL 1980FWL Sec 20 T19S R25E SWNW 1980FNL 660FWL Sec 20 T19S R25E NWSW 1980FSL 660FWL

## Continuation of Ross EG #3 & 8 surface/lease Commingle oil only

Federal Lease #NM-0557142 <u>Well name</u> Ross EG Federal #3 Sec. 20-T19S-R25E, NWNW API #30-015-25903 Eddy County, NM	<u>Pool #97565</u> Glorieta-Yeso	<u>BOPD</u> 27	Gravity 38
Ross EG Federal #8 Sec. 20-T19S-R25E, NWSW API #30-015-26948. Eddy County, NM	Glorieta-Yeso	. 4	36.2

## **Oil Measurement**

Each of the wells will be equipped with continuous metering separators for oil production prior to oil being commingled for sales at the Ross EG Federal #3. Total sales/production will be allocated back to each individual well using the metered (daily well tests) volumes. Metered volumes will be compared to total battery volumes daily and monthly for accuracy. Any vapor recovery gas shall be included in this application.

## Gas Measurement

Each of the wells will have its own meter.

The purpose of the Surface/lease Commingle of production is in the interest of conservation, the reduction of environmental impact area, and overall emissions. It will not result in reduced royalty or improper measurement of production. Without approval for utilizing existing batteries on adjacent leases, it will become necessary to build separate facilities for each well.

DATE IN	SUSPE	NSE	ENGINEER	LOGGED IN	ТҮРЕ	APP NO.	
			ABOV	E THIS LINE FOR DIVISION USE ONLY	······································		······································
	r	NEW MJ		NSERVATION D	IVISION	KQ 1	·. ·.
	ι. V	1220	-	ing Bureau - Prive, Santa Fe, NM 8	37505		
		ADMIN	ISTRATIVE		ON CHECK	LIST	· · · · · · · · · · · · · · · · · · ·
тніз	S CHECKLIST IS I	MANDATORY I	FOR ALL ADMINISTRATI	VE APPLICATIONS FOR EX	KCEPTIONS TO DIVIS		ATIONS
	tion Acronyn	ns:		ESSING AT THE DIVISION I		· · ·	•
	[DHC-Dow	vnhole Con ool Commi [WFX-Wat	ngling] [CTB ngling] [OLS - O erflood Expansion	] [PMX-Pressure N	] [PLC-Pool/Le [OLM-Off-Lease   /aintenance Exp	ase Commingling] Measurement] ansion]	· · ·
	[EOR-Qua			sal] [IPI-Injection   / Certification] [PI			
[1] .	TYPE OF A [A]		n - Spacing Unit - S	Which Apply for [A imultaneous Dedicati SD	4	• • •	· · ·
•	Chec. [B]	Commir	y for [B] or [C] ngling - Storage - M .C X CTB		-] OLS [] C	DLM	• • •
	[C]		n - Disposal - Press X	ure Increase - Enhanc ] SWD [] IPI [		PPR	· ·
	[D]	Other: S	pecify				
[2]	NOTIFICAT [A]			eck Those Which App Overriding Royalty Int		ot Apply	
	[B]	🗋 Ôff	set Operators, Leas	eholders or Surface C	Jwner		
	[C]	🗌 Apj	plication is One Wl	nich Requires Publish	ed Legal Notice		
	[D]		tification and/or Co Bureau of Land Management	ncurrent Approval by - Commissioner of Public Lands,	BLM or SLO		
	[E]	🛛 For	all of the above, Pr	coof of Notification o	r Publication is A	ttached, and/or,	
	[F]	Wa	ivers are Attached				
			AND COMPLET	E INFORMATION /E.	REQUIRED TO	O PROCESS THE	TYPE
approval	l is <b>accurate</b> a	and comple	te to the best of my	ne information submi v knowledge. I also u cations are submitted	nderstand that no		

Note: Statement must be completed by an individual with managerial and/or supervisory capacity.

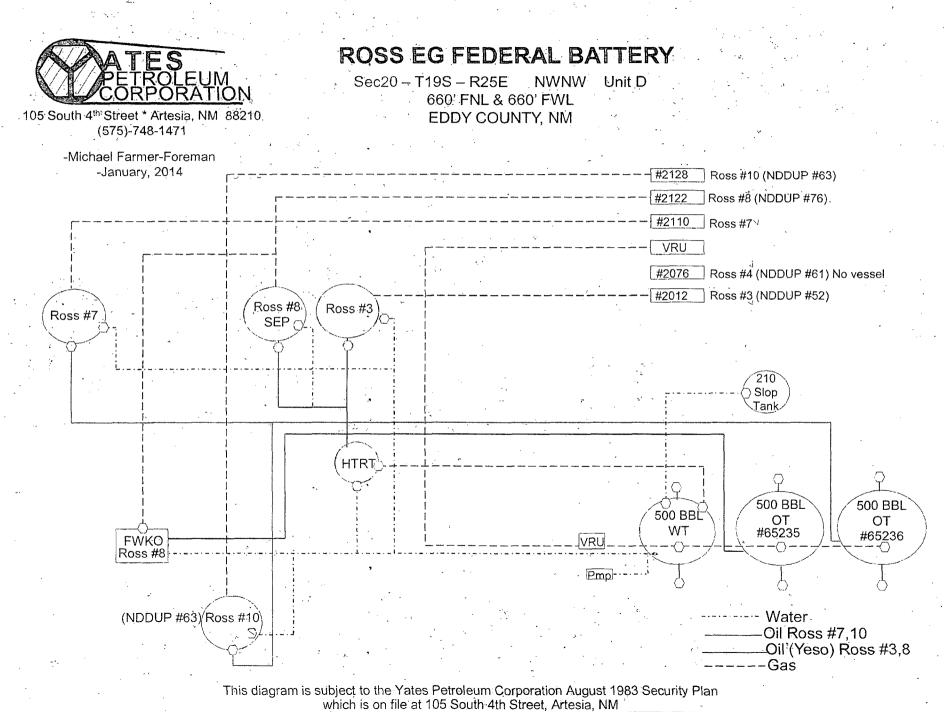
Miriam Morales Print or Type Name

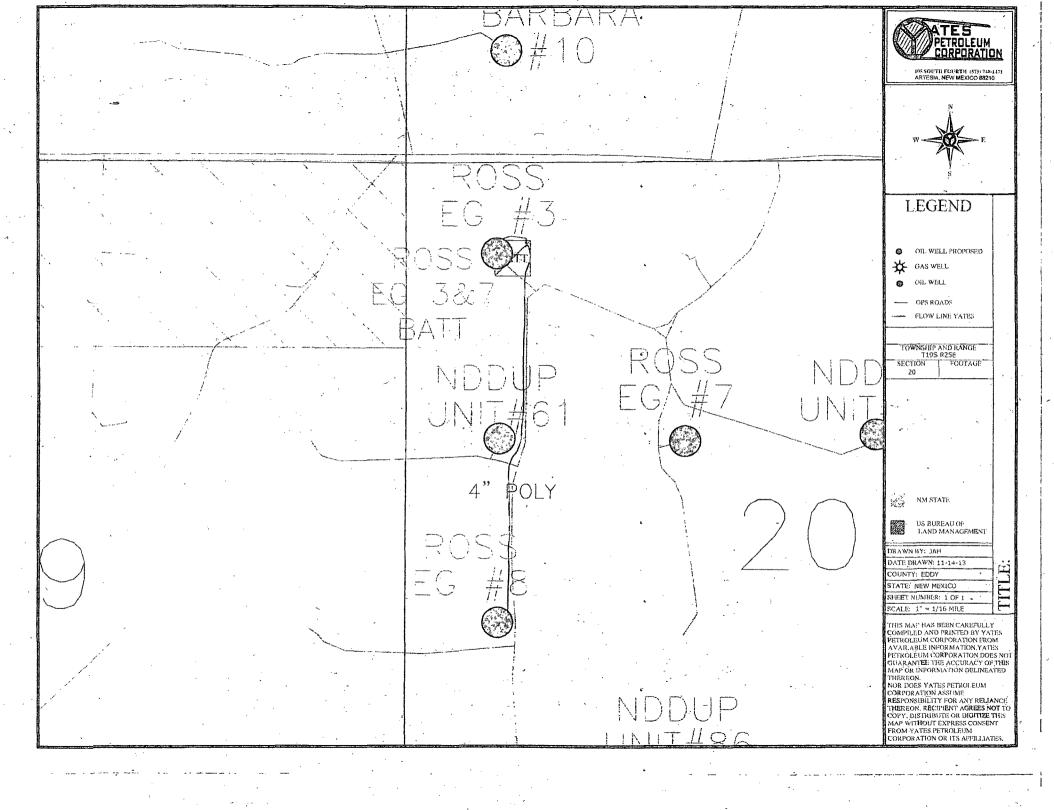
<u>2/4/14</u> Date

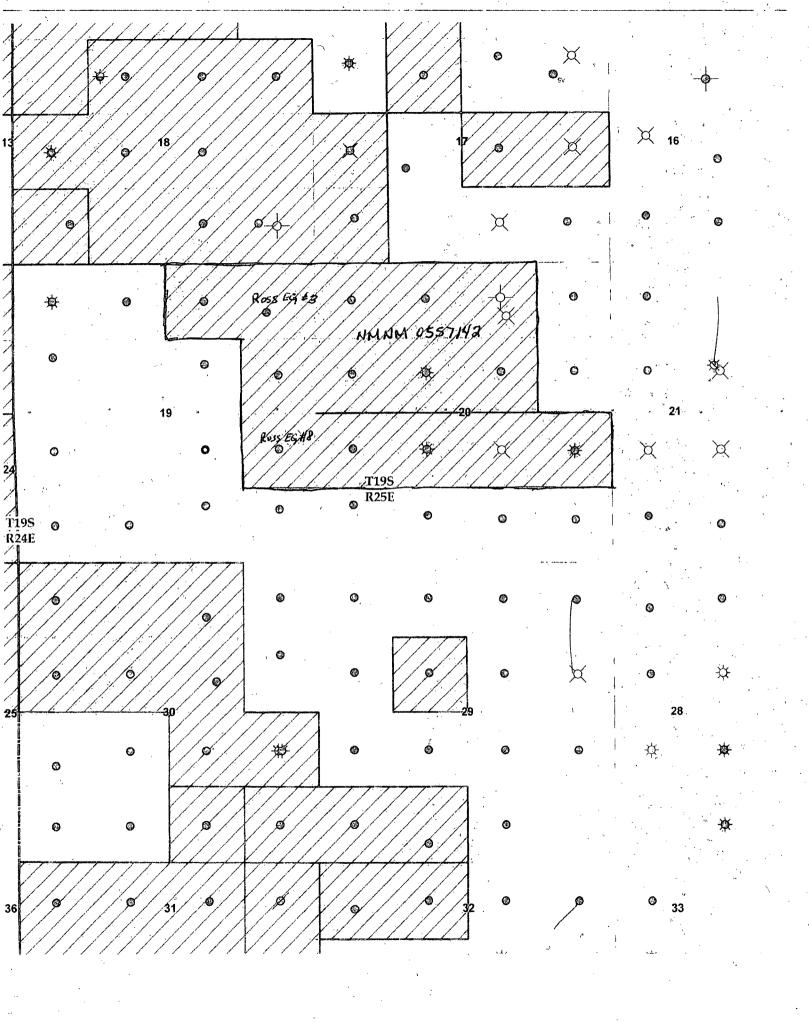
mmorales@yatespetroleum.com e-mail Address

		•			
<u>District I</u> 1625 N. French Drive. Hobbs. NM 88 District II		e of New Mexico d Natural Resources Dep	partment		Form C-107-B June 10, 2003
1301 W. Grand Ave. Artesia, NM 88210       District III       OIL CONSERVATION DIVISION       Submit the original					
1000 Rio Brazos Road, Aztec, NM 87	110	St Francis Drive		application to t	
District IV 1220 S. St Francis Dr. Santa Fe, NM		New Mexico 87505		office with one	copy to the
87505				appropriate Dis	trict Office.
APPLICA	TION FOR SURFACE	COMMINGLING	(DIVERSE	OWNERSHIP)	
	Yates Petroleum Corporation	· · ·	<u></u>	· · · · · · · · · · · · · · · · · · ·	
OPERATOR ADDRESS:	105 South Fourth St. Artesia, 1	NM 88210		· · ·	· · · · · · · · · · · · · · · · · · ·
APPLICATION TYPE:					
<u></u>	Commingling □Pool and Lease Co	· · · · ·	lorage and Measur	ement (Only if not Surface	Commingled)
	ing Order? Yes No If		e appropriate O	rder No.	
Have the Bureau of Land Mar	agement (BLM) and State Lan				ngling
Yes No	(1) DO(		, ,		
,	Please attach shee	DL COMMINGLING			
(1) Pool Names and Codes	Gravities / BTU of Non-Commingled Production	Calculated Gravities / BTU of Commingled Production		Calculated Value of Commingled Production	Volumes
	*		 Li		· ·
· · · · · · · · · · · · · · · · · · ·				··· ,	
		-			*: -:
(0) 1	top allowables? Yes No				L
<ul><li>(2) Are any wells producing at</li><li>(3) Has all interest owners beer</li></ul>	notified by certified mail of the pr	oposed commingling?	□Yes □No.		
(4) Measurement type:	etering Other (Specify) the value of production? Yes			na chould be principled	
(5) Will comminging accrease			e wny containiga	ng should be approved	
		SE COMMINGLING ts with the following inf		*	
(1) Pool Name and Code. N.	Seven Rivers; Glorieta-Yeso #975			· · · · · ·	
(2) Is all production from same	source of supply? 🛛 Yes 🔲 N	lo			
	notified by certified mail of the pro- ering [] Other (Specify)	posed commingling?	⊠Yes □No	) •	
				,	·
	(C) POOL and	LEASE COMMING			
		s with the following inf		20 	
(1) Complete Sections A and E		······································		······································	· · · ·
	(D) OFF-LEASE ST	ORACE and MEAS	HREMENT		· · · · ·
· · · · · · · · · · · · · · · · · · ·		ets with the following in			
(1) Is all production from same	source of supply? Yes N				<u> </u>
	interest owners.				
(2) Include proof of notice to al		· · · ·			<u> </u>
	(E) ADDITIONAL INFO Please attach sheet		· · ·	pes)	
	Please attach sheet	RMATION (for all a swith the following inf	· · ·	pes)	
<ul> <li>(2) Include proof of notice to al</li> <li>(1) A schematic diagram of fact</li> <li>(2) A plat with lease boundaries</li> </ul>	Please attach sheet	s with the following inf	ormation	• 	
<ol> <li>Include proof of notice to al</li> <li>A schematic diagram of fac</li> <li>A plat with lease boundaries</li> <li>Lease Names, Lease and W</li> </ol>	Please attach sheet lity, including legal location showing all well and facility locat	s with the following inf	ormation s if Federal or Sta	• 	
<ol> <li>Include proof of notice to al</li> <li>A schematic diagram of fac</li> <li>A plat with lease boundaries</li> <li>Lease Names, Lease and W</li> </ol>	Please attach sheet lity, including legal location. showing all well and facility locat ell Numbers, and API Numbers.	s with the following inf	ormation s if Federal or Sta	• 	1,4
<ol> <li>Include proof of notice to al</li> <li>A schematic diagram of fac</li> <li>A plat with lease boundaries</li> <li>Lease Names, Lease and W</li> <li>Thereby certify that the informatic</li> </ol>	Please attach sheet lity, including legal location. showing all well and facility locat cll Numbers, and API Numbers. In above is true and complete to the <i>Locales</i> T	s with the following inf	ormation s if Federal or Sta belief.	te lands are involved.	
<ul> <li>(2) Include proof of notice to al</li> <li>(1) A schematic diagram of fact</li> <li>(2) A plat with lease boundaries</li> <li>(3) Lease Names, Lease and W</li> <li>I hereby certify that the information</li> <li>SIGNATURE: Communication</li> </ul>	Please attach sheed         lity, including legal location.         showing all well and facility locat         ell Numbers, and API Numbers.         on above is true and complete to the         Localca       T         m Morales	s with the following inf	ormation s if Federal or Sta belief.	te lands are involved. DATE:/y	
<ul> <li>(2) Include proof of notice to al</li> <li>(1) A schematic diagram of fac</li> <li>(2) A plat with lease boundaries</li> <li>(3) Lease Names, Lease and W</li> <li>1 hereby certify that the informatic</li> <li>SIGNATURE:</li></ul>	Please attach sheed         lity, including legal location.         showing all well and facility locat         ell Numbers, and API Numbers.         on above is true and complete to the         Localca       T         m Morales	s with the following inf	ormation s if Federal or Sta belief.	te lands are involved. DATE:/y	<u>/</u> 8-1471
<ol> <li>Include proof of notice to al</li> <li>A schematic diagram of fac</li> <li>A plat with lease boundaries</li> <li>Lease Names, Lease and W</li> </ol>	Please attach sheet lity, including legal location. showing all well and facility locat cll Numbers, and API Numbers.	s with the following inf	ormation s if Federal or Sta	• 	

Ç







MARTIN YATES, III 1912-1985 FRANK W. YATES 1936-1986 S.P YATES 1914-2008



JOHN A. YATES CHAIRMAN EMERITUS

JOHN A. YATES JR. CHAIRMAN OF THE BOARD PRESIDENT

JOHN D. PERINI EXECUTIVE VICE PRESIDENT CHIEF FINANCIAL OFFICER

JAMES S. BROWN CHIEF OPERATING OFFICER

105 SOUTH FOURTH STREET ARTESIA, NEW MEXICO 88210-2118

TELEPHONE (575) 748-1471

www.yatespetroleum.com

RE: Surface lease commingle oil only Ross EG Fed #3 & #8 Eddy County, New Mexico

Dear Interest Owner,

Yates Petroleum is notifying you of an application to Surface Lease commingle oil only for the Ross EG Federal #3 and Ross EG Federal #8.

The commingle production will be measured and sold at the Ross EG tank battery facilities located at NWNW, Sec. 20-T19S-R25E.

Federal Lease #NM-0557142 <u>Well name</u> Ross EG Federal #3 Sec. 20-T19S-R25E, NWNW API #30-015-25903 Eddy County, NM	<u>Pool #97565</u> Glorieta-Yeso	<u>BOPD</u> 27	<u>Gravity</u> 38
Ross EG Federal #8 Sec. 20-T19S-R25E, NWSW API # 30-015-26948 Eddy County, NM	Glorieta-Yeso	4	36

#### Oil Measurement

Each of the wells will be equipped with continuous metering separators for oil production prior to oil being commingled for sales at the Ross EG Fed #3. Total sales/production will be allocated back to each individual well using the metered (daily well tests) volumes. Metered volumes will be compared to total battery volumes daily and monthly for accuracy. Any vapor recovery gas shall be included in for this application.

#### **Gas Measurement**

Each well will have its own meter.

The purpose of the Surface Lease Commingle of production is in the interest of conservation, the reduction of environmental impact area, and overall emissions. It will not result in reduced royalty or improper measurement of production. Without approval for utilizing existing batteries on adjacent leases, it will become necessary to build separate facilities for each well.

If you have any questions, please call me at (575) 748-4200 (direct line)

I hereby-approve this application

Company: Abo Petroleum Corporation

KATHY H. PORTER SECRETARY DENNIS G. KINSEY TREASURER MARTIN YATES, III 1912-1985 FRANK W. YATES

1936-1986 S.P YATES 1914-2008



JOHN A. YATES

JOHN A. YATES JR. CHAIRMAN OF THE BOARD PRESIDENT

JOHN D. PERINI EXECUTIVE VICE PRESIDENT CHIEF FINANCIAL OFFICER

JAMES 5. BROWN CHIEF OPERATING OFFICER

105 SOUTH FOURTH STREET

ARTESIA, NEW MEXICO 88210-211

TELEPHONE (575) 748-1471

www.yatespetroleum.com

RE: Surface lease commingle oil only Ross EG Fed #3 & #8 Eddy County, New Mexico

Dear Interest Owner,

Yates Petroleum is notifying you of an application to Surface Lease commingle oil only for the Ross EG Federal #3 and Ross EG Federal #8.

The commingle production will be measured and sold at the Ross EG tank battery facilities located at NWNW, Sec. 20-T19S-R25E.

Federal Lease #NM-0557142	, · ·		
Well name	<u>Pool #97565</u>	<u>BOPD</u>	<u>Gravity</u>
Ross EG Federal #3	Glorieta-Yeso	27	38
Sec. 20-T19S-R25E, NWNW			
API #30-015-25903			
Eddy County, NM			
			<b>A</b> <i>c</i>
Ross EG Federal #8	Glorieta-Yeso	4	36 .
Sec. 20-T19S-R25E, NWSW			
API # 30-015-26948		,	
Eddy County, NM		:	
•			

## Oil Measurement

Each of the wells will be equipped with continuous metering separators for oil production prior to oil being commingled for sales at the Ross EG Fed #3. Total sales/production will be allocated back to each individual well using the metered (daily well tests) volumes. Metered volumes will be compared to total battery volumes daily and monthly for accuracy. Any vapor recovery gas shall be included in for this application.

### **Gas Measurement**

Each well will have its own meter.

The purpose of the Surface Lease Commingle of production is in the interest of conservation, the reduction of environmental impact area, and overall emissions. It will not result in reduced royalty or improper measurement of production. Without approval for utilizing existing batteries on adjacent leases, it will become necessary to build separate facilities for each well.

If you have any questions, please call me at (575) 748-4200 (direct line)

I hereby approve this application

Company: Myco Industries Inc.

KATHY H. PORTER SECRETARY

DENNIS G. KINSEY TREASURER MARTIN YATES, 111

FRANK W. YATES

S.P YATES 1914-2008



JOHN A. YATES CHAIRMAN EMERITUS

JOHN A. YATES JR. CHAIRMAN OF THE BOARD PRESIDENT

JOHN D. PERINI EXECUTIVE VICE PRESIDENT CHIEF FINANCIAL OFFICER

JAMES S. BROWN

105 SOUTH FOURTH STREET

TELEPHONE (575) 748-1471

www.yatespetroleum.com

RE: Surface lease commingle oil only Ross EG Fed #3 & #8 Eddy County, New Mexico

Dear Interest Owner,

Yates Petroleum is notifying you of an application to Surface Lease commingle oil only for the Ross EG Federal #3 and Ross EG Federal #8.

The commingle production will be measured and sold at the Ross EG tank battery facilities located at NWNW, Sec. 20-T19S-R25E.

Federal Lease #NM-0557142 <u>Well name</u> Ross EG Federal #3 Sec. 20-T19S-R25E, NWNW API #30-015-25903 Eddy County, NM	<u>Pool #97565</u> Glorieta-Yeso	<u>BOPD</u> 27	Gravity 38	: 
Ross EG Federal #8 Sec. 20-T19S-R25E, NWSW API # 30-015-26948 Eddy County, NM	Glorieta-Yeso	4	. 36	

## **Oil Measurement**

Each of the wells will be equipped with continuous metering separators for oil production prior to oil being commingled for sales at the Ross EG Fed #3. Total sales/production will be allocated back to each individual well using the metered (daily well tests) volumes. Metered volumes will be compared to total battery volumes daily and monthly for accuracy. Any vapor recovery gas shall be included in for this application.

#### Gas Measurement

Each well will have its own meter.

The purpose of the Surface Lease Commingle of production is in the interest of conservation, the reduction of environmental impact area, and overall emissions. It will not result in reduced royalty or improper measurement of production. Without approval for utilizing existing batteries on adjacent leases, it will become necessary to build separate facilities for each well.

If you have any questions, please call me at (575) 748-4200 (direct line)

I hereby approve this application

Company: Sharbro Energy .C

KATHY H. PORTER SECRETARY DENNIS G. KINSEY TREASURER PET

JOHN A. YATES CHAIRMAN EMERITUS JOHN A. YATES JR. CHAIRMAN OF THE BOARD PRESIDENT

JOHN D. PERINI EXECUTIVE VICE PRESIDENT CHIEF FINANCIAL OFFICER

JÂMES S. BROWN CHIEF DPERATING OFFICER

105 SOUTH FOURTH STREET ARTESIA, NEW MEXICO 88210-2118

> TELEPHONE (575) 748-1471 www.valespetroleum.com

RE: Surface lease commingle oil only Ross EG Fed #3 & #8 Eddy County, New Mexico

Dear Interest Owner,

MARTIN YATES, III

1912-1985

1936-1986

S.P YATES

914-2008

RANK W. YATES

Yates Petroleum is notifying you of an application to Surface Lease commingle oil only for the Ross EG Federal #3 and Ross EG Federal #8.

The commingle production will be measured and sold at the Ross EG tank battery facilities located at NWNW, Sec. 20-T19S-R25E.

Federal Lease #NM-0557142			٠,	
Well name	<u>Pool #97565</u>	BOPD	Gravity	
Ross EG Federal #3	Glorieta-Yeso	27	38	
Sec. 20-T19S-R25E, NWNW	•			
API,#30-015-25903				
Eddy County, NM				
Ross EG Federal #8	Glorieta-Yeso	4	36	
Sec. 20-T19S-R25E, NWSW				
API # 30-015-26948				
Eddy County, NM				

### **Oil Measurement**

Each of the wells will be equipped with continuous metering separators for oil production prior to oil being commingled for sales at the Ross EG Fed #3. Total sales/production will be allocated back to each individual well using the metered (daily well tests) volumes. Metered volumes will be compared to total battery volumes daily and monthly for accuracy. Any vapor recovery gas shall be included in for this application.

#### **Gas Measurement**

Each well will have its own meter.

The purpose of the Surface Lease Commingle of production is in the interest of conservation, the reduction of environmental impact area, and overall emissions. It will not result in reduced royalty or improper measurement of production. Without approval for utilizing existing batteries on adjacent leases, it will become necessary to build separate facilities for each well.

If you have any questions, please call me at (575) 748-4200 (direct line)

KATHY H. POKTER

SECRETARY

I hereby approve this application

Company:/Trust Q U

DENNIS G. KINSEY

MARTIN YATES, III 1912-1985 FRANK W. YATES 1936-1986

5.P YATES



JOHN A. YATES

JOHN A. YATES JR. CHAIRMAN OF THE BOARD PRESIDENT

JOHN D. PERINI EXECUTIVE VICE PRESIDENT CHIEF FINANCIAL OFFICER

JAMES S. BROWN CHIEF OPERATING OFFICER

105 SOUTH FOURTH STREET ARTESIA, NEW MEXICO 88210-2118

TELEPHONE (575) 748-1471

www.yatespetroleum.com

<sup>+</sup> RE: Surface lease commingle oil only Ross EG Fed #3 & #8 Eddy County, New Mexico

Dear Interest Owner,

Yates Petroleum is notifying you of an application to Surface Lease commingle oil only for the Ross EG Federal #3 and Ross EG Federal #8.

The commingle production will be measured and sold at the Ross EG tank battery facilities located at NWNW, Sec. 20-T19S-R25E.

Federal Lease #NM-0557142 <u>Well name</u> Ross EG Federal #3	<u>Pool #97565</u> Glorieta-Yeso	<b><u>BOPD</u></b> 27	Gravity 38	5
Sec. 20-T19S-R25E, NWNW API #30-015-25903 Eddy County, NM			2	3
Ross EG Federal #8 Sec. 20-T19S-R25E, NWSW API # 30-015-26948	Glorieta-Yeso	4	36	•

Oil Measurement.

Eddy County, NM

Each of the wells will be equipped with continuous metering separators for oil production prior to oil being commingled for sales at the Ross EG Fed #3. Total sales/production will be allocated back to each individual well using the metered (daily well tests) volumes. Metered volumes will be compared to total battery volumes daily and monthly for accuracy. Any vapor recovery gas shall be included in for this application.

### **Gas Measurement**

Each well will have its own meter.

The purpose of the Surface Lease Commingle of production is in the interest of conservation, the reduction of environmental impact area, and overall emissions. It will not result in reduced royalty or improper measurement of production. Without approval for utilizing existing batteries on adjacent leases, it will become necessary to build separate facilities for each well.

If you have any questions, please call me at (575) 748-4200 (direct line)

I hereby approve this application

Company: /John A Yates

KATHY H. PORTER SECRETARY

DENNIS G. KINSEY

MARTIN YATES, III 1912-1985

FRANK W. YATES

5.P YATES



JOHN A. YATES CHAIRMAN EMERITUS

JOHN A. YATES JR. CHAIRMAN OF THE BOARD PRESIDENT

JOHN D. PERINI EXECUTIVE VICE PRESIDENT CHIEF FINANCIAL OFFICER

JAMES S. BROWN CHIEF OPERATING OFFICER

105 SOUTH FOURTH STREET

TELEPHONE (575) 748 1471

www.yatespetroleum.com

RE: Surface lease commingle oil only Ross EG Fed #3 & #8 Eddy County, New Mexico

Dear Interest Owner,

Yates Petroleum is notifying you of an application to Surface Lease commingle oil only for the Ross EG Federal #3 and Ross EG Federal #3.

The commingle production will be measured and sold at the Ross EG tank battery facilities located at NWNW, Sec. 20-T19S-R25E.

Federal Lease #NM-0557142			
Well name	<u>Pool #97565</u>	<u>BOPD</u>	<u>Gravity</u>
Ross EG Federal #3	Glorieta-Yeso	27	38
Sec. 20-T19S-R25E, NWNW		· · ·	
API #30-015-25903			
Eddy County, NM			
Ross EG Federal #8	Glorieta-Yeso	. 4	36
Sec. 20-T19S-R25E, NWSW			
API # 30-015-26948			
Eddy County, NM		•	

## **Oil Measurement**

Each of the wells will be equipped with continuous metering separators for oil production prior to oil being commingled for sales at the Ross EG Fed #3. Total sales/production will be allocated back to each individual well using the metered (daily well tests) volumes. Metered volumes will be compared to total battery volumes daily and monthly for accuracy. Any vapor recovery gas shall be included in for this application.

#### Gas Measurement

Each well will have its own meter.

The purpose of the Surface Lease Commingle of production is in the interest of conservation, the reduction of environmental impact area, and overall emissions. It will not result in reduced royalty or improper measurement of production. Without approval for utilizing existing batteries on adjacent leases, it will become necessary to build separate facilities for each well.

If you have any questions, please call me at (575) 748-4200 (direct line)

I hereby approve this application

Company: <u>Yates Petroleum Corporation</u>

KATHY H. PORTER SECRETARY

# LIST OF OWNERS WITH CERTIFIED LETTER NUMBERS

ROBERT B BUNN REV. LIVING TRUST 2493 MAKIKI HEIGHTS DR HONOLULU HI 96822-2547

MELANIE COLL DETEMPE 5653 TOBIAS AVE VAN NUYS CA 91411

FRANCES B BUNN REV. LIVING TRUST 2493 MAKIKI HEIGHTS DR HONOLULU HI 96822-2547

JUDSON PROPERTIES, LTD P O BOX 3340 MIDLAND TX 79702

" · · ·

CLARKE C COLL P O BOX 1818 ROSWELL NM 88202-1818

KOCHERGEN ÈNTERPRISES 8163 W MCKINLEY AVE FRESNO CA 93722

ERIĆ J COLL P O BOX 1818 ROSWELL NM 88202-1818

LAJ CORPORATION P O BOX 10626 MIDLAND TX 79702-7626

CHARLES H COLL P O BOX 1818 ROSWELL NM 88202-1818 7012 3460 0001 7460 0450

7012 3460 0001 7460 0467

7012 3460 0001 7460 0474

7012 3460 0001 7460 0481

7012 3460 0001 7460 0498

7012 3460 0001 7460 0504 7012 3460 0001 7460 0511

7012 3460 0001 7460 0528

7012 3460 0001 7460 0535

# LIST OF OWNERS WITH CERTIFIED LETTER NUMBERS

STEPHEN E LAUCK P Ó BOX 2638 DANVILLE CA 94526

SALLY RODGERS COLL 152 B ARROYO HONDO RD SANTA FE NM 87508

MARSHALL & WINSTON INC P O BOX 50880 MIDLAND TX 79710-0880

JON F COLL P O BOX 1818 ROSWELL NM 88202-1818

KAREN V & WILLIAM H MARTIN ENERGY, LTD 400 N MARIENFELD SUITE 100 MIDLAND TX 79701-4310

JON F COLL II 7335 WALLA WALLA DR SAN ANTONIO TX 78250-5242

PANHANDLE OIL & GAS INC 5400 N GRAND BLVD SUITE 300 OKLAHOMA CITY OK 73112-5672

MAX W COLL II 83 LA BARBARIA TRAIL SANTA FE NM 87505-9008

MAX W COLL III 7625 EL CENTRO BLVD #2 LAS CRUCES NM 88012-9323 7012 3460 0001 7460 0542

7012 3460 0001 7460 0559

7012 3460 0001 7460 0566

7012 3460 0001 7460 0573

7012 3460 0001 7460 0580

7012 3460 0001 7460 0597

7012 3460 0001 7460 0603

7012 3460 0001 7460 0610

7012 3460 001 7460 0627

27

# LIST OF OWNERS WITH CERTIFIED LETTER NUMBERS

YATES INDUSTRIES LLC P O'BOX 1091 ARTESIA NM 88211-1091

OXY Y-1 COMPANY P O BOX 841803 DALLAS TX 75284-1803

OIL CONSERVATION DIVISION 1220 S ST. FRANCIS DRIVE

SANTA FE NM 87505

7012 3460 0001 7460 0634

# 7012 3460 0001 7460 0641

# 7012 3460 0001 7460 0658