District I

1625 N. French Dr., Hobbs, NM 88240
Phone: (575) 393-6161 Fax: (575) 393-0720
District II

Bill S. First St., Artesia, NM 88210 Phone: (575) 748-1283 Fax: (575) 748-9720 District III

1000 Rio Brazos Road, Aztec, NM 87410 Phone: (505) 334-6178 Fax: (505) 334-6170 District IV.

1220 S. St. Francis Dr., Santa Fé, NM 87505 Phone: (505) 476-3460 Fax: (505) 476-3462

Date: 09/30/2014

Phone: 432-684-9696

State of New Mexico

NM OIL CONSERVATION

Minerals and Natural Resources

ARTESIA DISTRICT

OCT 0 6 2014

1220 C i

☐AMENDED REPORT

Form C-101

Revised July 18, 2013

1220 South St. Francis Dr.

1220 Santa Fe, NM 87505

	60 Fax: (505) 476-3462		KEOL		DI VICE I CIV	00 400	. A GOVE	
APPLIC	ATION FOR	Operator Name		TER, DEEPEN, PLUGBACK, OR ADD A ZONE OGRID Number				
		BC Operati P.O. Box Midland, Tex	50820	160825 30-005-API Number 229				
		Midiand, 1ex	as 79710					
3/3 Proper	y Code 2.4		^{3.} Property Na Airport 36 S	me state	S/S Well No. 2H			
			7. Surface Loc	ation	/			
UL - Lot O	Section Township 36 22S	Range 26E	Lot Idn Feet from 215	n N/S Line South	Feet From 1680	E/W Line East	County Eddy	
			* Proposed Bottom	Hole Location				
UL - Lot B	Section Township 36 22S	· Range 26E	Lot Idn Feet from 240			E/W Line East	County Eddy	
			9. Pool Inform	ation				
			Pool Name Irlsbad; Wolfcamp, Soutl	ı (Gas)	(Gas)			
			Additional Well In	oformation .				
	Vell	12. Well Type Gas	13. Cable/Rot Rotary	tary	14. Lease Type 15. Great State		nd Level Elevation 3218	
16. Mul	iple: 14.1		TVD Wolfcan	Wolfcamp TBD			20 Spud Date 12/01/2014	
Depth to Groun	d water		nce from nearest fresh water w	rell	Distance to	nearest surface v	vater	
		21.	Proposed Casing and C					
Type	Hole Size	Casing Size	Casing Weight/ft	Setting Depth	Sacks of Cer	ment		
Surface	16"	13 3/8"	54.5#	920'	800		0'	
Intermediate		9 5/8"	40#	2650'	900		0'	
Production	8 ½"	5 ½"	17#	14,155'	1700		2150'	
	· · · · · · · · · · · · · · · · · · ·	Casii	ng/Cement Program: A	dditional Comment	S			
	<u>,</u>	22.	Proposed Blowout Pre	······································				
g . Januari	Туре	··· · - 1 ··· · · · · · · · · · · · · · · · · 	Working Pressure	Test Pressure		Manufacturer		
Doubl	Ram Annular		3000#	2000#		Hydrill/Shaeffer		
			·	1				
best of my kno	wledge and belief.		rue and complete to the	OIL CONSERVATION DIVISION				
	fy that I have compl NMAC ⊠, if appli 1 1	cable.		Approved By:	P. Cherry			
	Pam Stevens		man Bulin a sky set tim francis i i i Dan Bulin a sky set tim francis i i i	Title		Monie		
	atory Analyst		The second secon	Approved Date: //	15-2011V	iration Date:	11-15-911	
	nstevens@bcc	maratina dam		Approved Date: //	exp exp	nation Date:	U IS WILL	

Conditions of Approval Attached

District I
1625 N. French Dr., Hobbs, NM 88240
Phone: (575) 393-6161 Fax: (575) 393-0720
District II
811 S. First St., Artesia, NM 88210
Phone: (575) 748-1283 Fax: (575) 748-9720
District III
1000 Rio Brazos Road, Aztec, NM 87410
Phone: (505) 334-6178 Fax: (505) 334-6170
District IV
1220 S. St. Francis Dr., Santa Fe, NM 87505


State of New Mexico Energy, Minerals & Natural Resources Department OIL CONSERVATION DIVISION 1220 South St. Francis Dr. Santa Fe, NM 87505

Form C-102 Revised August 1, 2011 Submit one copy to appropriate District Office

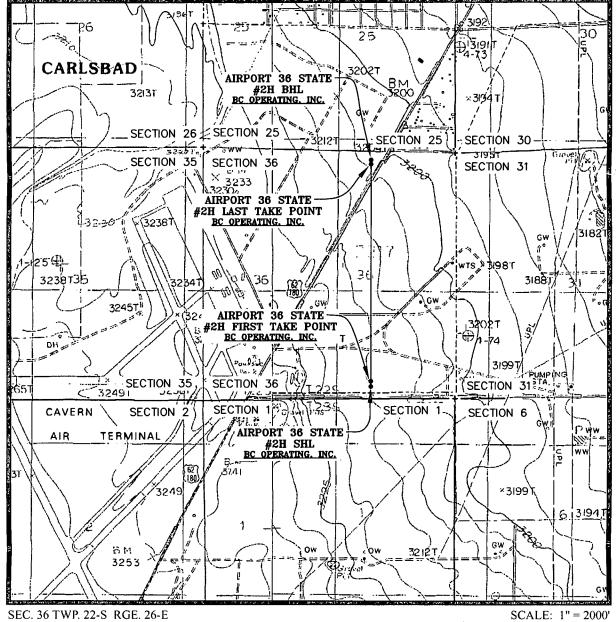
☐ AMENDED REPORT

Phone: (303) 470-3400	FAX. (303) 470	3-3402											
			WELL LO	CATI	ON AND ACR	EAGE DEDIC	ATION PLA	T					
? \-\(1/5 - 4/2 \) 77 9				² Pool C 742	· 1 .	Pool Name Pool Name ARLSBAD; WOLFCAMP, SOUTH (GAS)							
2/Propyrty Code		*Property Name AIRPORT 36 STATE							⁶ Well Number				
0/0 12				2H .									
² ogrid n 16082		Operator Name B.C. OPERATING, INC.							'Elevation 3218				
					[™] Surface I	Location							
UL or lot no.	Section	Townshi	Range	Lot I	in Feet from the	North/South line	Feet from the	East/West line	County				
0	36	T22	S R26E		215'	SOUTH	1680'	EAST	EDDY				
" Bottom Hole Location If Different From Surface													
UL or lot no.	Section	Township	Range	Lot I	In Feet from the	North/South line	Feet from the	East/West line	County				
В	36	T22	S R26E		240'	NORTH	1680'	EAST	EDDY				
12 Dedicated Acres	13 Joint of	r Infill	14 Consolidation	Code 15	Order No.								
160.00													

No allowable will be assigned to this completion until all interests have been consolidated or a non-standard unit has been approved by the division.



LOCATION VERIFICATION MAP



SEC. 36 TWP. 22-S RGE. 26-E

SURVEY: N.M.P.M. COUNTY: EDDY

DESCRIPTION: 215' FSL & 1680' FEL

ELEVATION: 3218'

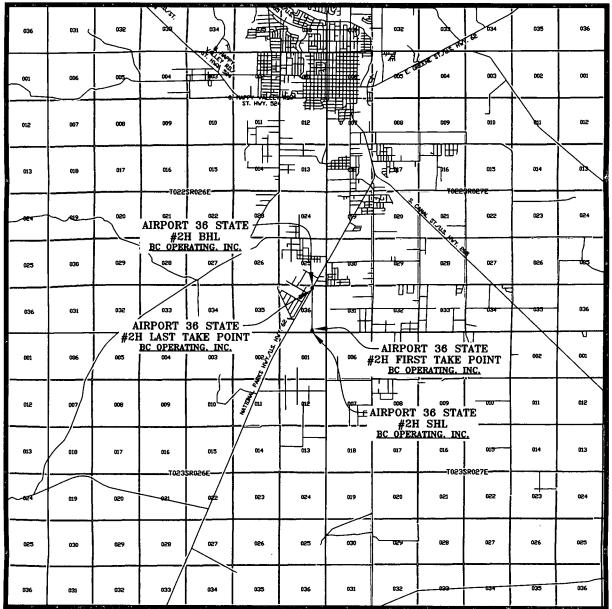
OPERATOR: B.C. OPERATING, INC.

LEASE: AIRPORT 36 STATE

U.S.G.S. TOPOGRAPHIC MAP: OTIS, N.M.

CONTOUR INTERVAL = 5'

VICINITY MAP



SEC. 36 TWP. 22-S RGE. 26-E

SURVEY: N.M.P.M. COUNTY: EDDY

. . .

DESCRIPTION: 215' FSL & 1680' FEL

ELEVATION: 3218'

OPERATOR: B.C. OPERATING, INC.

LEASE: AIRPORT 36 STATE

U.S.G.S. TOPOGRAPHIC MAP: OTIS, N.M.

SCALE: 1" = 2 MILES

BC Operating, Inc. Closed Loop System

Design Plan

Equipment List

- 2 414 MI Swaco Centrifuges
- 2 MI Swaco 4 screen Moongoose *Shale Shakers*
- 2 double screen *Shakers* with rig inventory
- 2 CRI *Haul off bins* with track system
- 2 additional 500bbl *Frac tanks* for fresh and brine water
- 2 500bbl water tanks with rig inventory

Operation and Maintenance

The system along with equipment will be inspected numerous times a day by each tour to make sure all equipment is operating correctly. Routine maintenance will be done to keep system running properly. Any leak in system will be repaired and/or contained immediately and the OCD notified within 48 hours of the remediation process start.

Closure Plan

While drilling, all cuttings and fluids associated with drilling will be hauled off and disposed of via Controlled Recovery Incorporated Facilities Permit NM01-0006.

^{*}Equipment manufactures may vary due to availability but components will not.

