Form 3160-5 (March 2012)

UNITED STATES DEPARTMENT OF THE INTERIOR **BUREAU OF LAND MANAGEMENT**

OCD Artesia

FORM APPROVED OMB No. 1004-0137 Expires: October 31, 2014

SUNDRY NOTICES AND REPORTS ON WELLS

Do not use this form for proposals to drill or to re-enter an

5. Lease Serial No. NMNM-0557371 6. If Indian, Allottee or Tribe Name

abandoned well. Use Form 3160-3 (APD) for such proposals.						·	
SUBMIT IN TRIPLICATE – Other instructions on page 2.					7. If Unit of CA/Agree	ement, Name and/or No.	
1. Type of Well							
Oil Well Gas Well Other			8. Well Name and No. AAO Federal #14				
2. Name of Operator Apache Corporation			9. API Well No. 30-015-42024				
303 Veterans Airpark Ln #3000 Midland, TX 79705		3b. Phone No. (include area code)			10. Field and Pool or Exploratory Area		
		432-818-1167	7		Red Lake; Glorieta-Yeso, NE		
4. Location of Well (Footage, Sec., T., R., M., or Survey Description) Sec. 1, T18S, R27E, 126 FNL & 141 FEL					11. County or Parish, State Eddy, NM		
12. CHE	CK THE APPROPRIATE BO	X(ES) TO IND	ICATE NAT	URE OF NOTIC	E, REPORT OR OTH	ER DATA	
TYPE OF SUBMISSION			TYPE OF ACTION				
Notice of Intent	Acidize Deep				duction (Start/Resume) Water Shut-Off		
_	Alter Casing	=	ure Treat				
Subsequent Report	Casing Repair		Construction	=	Recomplete Other		
Final Abandonment Notice	Change Plans Convert to Injection	— 1		— `	emporarily Abandon Vater Disposal		
NM OIL CONSERV ARTESIA DISTRIC NOV 1 6 201 RECEIVED			Approval Subject to Onsite Inspection.				
14. I hereby certify that the foregoing is	true and correct. Name (Printe	d/Typed)				•	
Jennifer Van Curen			Title Project Environmental Scientist - Apache Rep.				
Signature Juny	ricur won Date 03/23			3/2015			
	THIS SPACE	FOR FEDE	RAL OR	STATE OF	ICE USE		
Approved by							
			Title		[₁	Date	
Conditions of approval, if any, are attache that the applicant holds legal or equitable entitle the applicant to conduct operations	title to those rights in the subje		ertify	:			
Title 18 U.S.C. Section 1001 and Title 4	RIISC Section 1212 make it	a crime for any n	ercan knowin	dy and willfully t	o make to any denortmen	nt or egency of the United States any folce	

fictitious or fraudulent statements or representations as to any matter within its jurisdiction.

APACHE CORPORATION INTERIM RECLAMATION

AAO FEDERAL #14; Sec.1, T18S, R27E; 126' FNL & 141' FEL; 30-015-42024; NMNM-0557371



Overview of well pad at entrance on SE corner




East side of well pad showing new caliche delivered for construction of berm.

APACHE CORPORATION INTERIM RECLAMATION




South end of well pad showing fresh material delivered for construction of berms.




North side of well pad showing IR area and berm between well pad and IR.

APACHE CORPORATION INTERIM RECLAMATION



West side of well pad showing IR and berming between IR and well pad.



Corners rounded off to gain more in reclamation since these areas are not used for daily operations.

Remaining surface needed for daily operations is 201' x 175' or 0.81 acres.

Other information: well pad clean of spills, pump jack shale green, and secondary containment netted.

