DI	UNITED STATES			RM APPROVED B NO. 1004-0135	
DEPARTMENT OF THE INTERIOR BUREAU OF LAND MANAGEMINT OIL CONSERVATION SUNDRY NOTICES AND REPORTS ON WELLS Do not use this form for proposals to drill or to re-entersing abandoned well. Use form 3160-3 (APD) for such proposals.			TION Exp 5. Lease Serial No	Expires: July 31, 2010 5. Lease Serial No.	
			NMNM1282		
			6. If Indian, Allot	tee or Tribe Name	
	PLICATE - Other instruc	tions on reverse cidiveD			
I. Type of Well Oil Well  Gas Well  Ot			8. Well Name and No. MCKITTRICK 11 FEDERAL 8		
2. Name of Operator OXY USA WTP LIMITED PTN	Contact: NRSHIP E-Mail: david_stew	DAVID STEWART vart@oxy.com	9. API Well No. 30-015-3399	9. API Well No. 30-015-33990-00-S1	
3a. Address		3b. Phone No. (include area code) Ph: 432-685-5717		10. Field and Pool, or Exploratory INDIAN BASIN-UPPER PENN ASS	
MIDLAND, TX 79710-0250 4. Location of Well (Footage, Sec., T., R., M., or Survey Description		Fx: 432-685-5742	11 County or Par	11. County or Parish, and State	
Sec 11 T22S R24E NESE 1956FSL 936FEL		,	EDDY COUNTY, NM		
<u>.</u>			· ·		
12. CHECK APP	ROPRIATE BOX(ES) TO	) INDICATE NATURE OF N	VOTICE, REPORT, OR OT	HER DATA	
TYPE OF SUBMISSION	TYPE OF ACTION				
Notice of Intent	Acidize	Deepen	Production (Start/Resume	Water Shut-Off	
Subsequent Report	Alter Casing	Fracture Treat	Reclamation	🗂 Well Integrity	
	Casing Repair	New Construction	Recomplete	□ Other	
☐ Final Abandonment Notice	Change Plans	Plug and Abandon Plug Back	Temporarily Abandon Water Disposal		
	etermined that the site is ready for final inspection.) D-8430' PBTD-8384' Perfs-8046-8131'		SEE ATTACHI		
TD-8430' PBTD-8384' Perfs-8046-8131' 9-5/8" 36# csg @ 1500' w/ 1380sx, 14-3/4" hole, TOC-Surf-Circ			SEE ATTACHED FOR CONDITIONS OF APPROVAL		
7" 26# csg @ 8414', DVT @ 7434' w/ 1120sx, 8-3/4" hole, TOC-5		e, TOC-Surf-Circ	-circ CUNDITIONS OF A		
<ol> <li>RIH &amp; set CIBP @ 7996', 1</li> <li>M&amp;P 65sx cmt @ 7485-72</li> </ol>	AP WOC-Tan 7684-7	384	(2) NMOCD 1/29		
<ol> <li>3. M&amp;P 35sx cmt @ 5250-51</li> <li>4. M&amp;P 30sx cmt @ 2150-28</li> </ol>	00' WOC-Tag	310		) NMOCD 1/29/10	
5. M&P 30sx cmt @ 1550-14 6. M&P 100sx cmt @ 4 <del>50' t</del> o	mt from 1550' to surt.	50° to surt. RECLAMATION PROCEDURE			
10# MLF between plugs			ATTACH	IED	
ton mer botwoor plugs					
14. I hereby certify that the foregoing is	s true and correct.	323785 verified by the RI M Wal	Information System		
14. I hereby certify that the foregoing is	# Electronic Submission For OXY USA WI	323785 verified by the BLM Wel P LIMITED PTNRSHIP, sent to essing by JAMIE RHOADES on	the Carlsbad		
14. I hereby certify that the foregoing is	# Electronic Submission For OXY USA Wi nmitted to AFMSS for proc	P LIMITED PTNRSHIP, sent to essing by JAMIE RHOADES on	the Carlsbad		
14. I hereby certify that the foregoing is Con Name (Printed/Typed) DAVID ST	Electronic Submission # For OXY USA WI nmitted to AFMSS for proc FEWART	P LIMITED PTNRSHIP, sent to essing by JAMIE RHOADES on Title SR. RE	the Carlsbad 12/09/2015 (16JLR0080SE) GULATORY ADVISOR		
14. I hereby certify that the foregoing is	Electronic Submission # For OXY USA WI nmitted to AFMSS for proc FEWART Submission)	P LIMITED PTNRSHIP, sent to essing by JAMIE RHOADES on	the Carlsbad 12/09/2015 (16JLR0080SE) GULATORY ADVISOR		
14. I hereby certify that the foregoing is Con Name (Printed/Typed) DAVID ST	Electronic Submission # For OXY USA WI nmitted to AFMSS for proc FEWART Submission)	P LIMITED PTNRSHIP, sent to essing by JAMIE RHOADES on Title SR. RE Date 11/17/2	the Carlsbad 12/09/2015 (16JLR0080SE) GULATORY ADVISOR		
14. I hereby certify that the foregoing is Con Name (Printed/Typed) DAVID ST Signature (Electronic S Approved By M. W. S. Sonditions of approval, if any, are attached	Electronic Submission # For OXY USA WI nmitted to AFMSS for proce rEWART Submission) THIS SPACE FC	P LIMITED PTNRSHIP, sent to essing by JAMIE RHOADES on Title SR. RE Date 11/17/2 DR FEDERAL OR STATE	the Carlsbad 12/09/2015 (16JLR0080SE) GULATORY ADVISOR	Date 1/20/	
14. I hereby certify that the foregoing is         Con         Name (Printed/Typed)       DAVID ST         Signature       (Electronic States)         Approved By       M         onditions of approval, if any, are attache entify that the applicant holds legal or equivic houdd entitle the applicant to conduct	Electronic Submission # For OXY USA WI nmitted to AFMSS for proce rEWART Submission) THIS SPACE FC	P LIMITED PTNRSHIP, sent to essing by JAMIE RHOADES on Title SR. RE Date 11/17/2 DR FEDERAL OR STATE 	the Carlsbad 12/09/2015 (16JLR0080SE) GULATORY ADVISOR 015 OFFICE USE	······	
14. I hereby certify that the foregoing is Con Name(Printed/Typed) DAVID ST Signature (Electronic 1 A) (	Electronic Submission # For OXY USA WI nmitted to AFMSS for proce TEWART Submission) THIS SPACE FO ed. Approval of this notice does uitable title to those rights in the act operations thereon. U.S.C. Section 1212, make it a	P LIMITED PTNRSHIP, sent to essing by JAMIE RHOADES on Title SR. RE Date 11/17/2 DR FEDERAL OR STATE 	the Carlsbad 12/09/2015 (16JLR0080SE) GULATORY ADVISOR 015 OFFICE USE	······································	

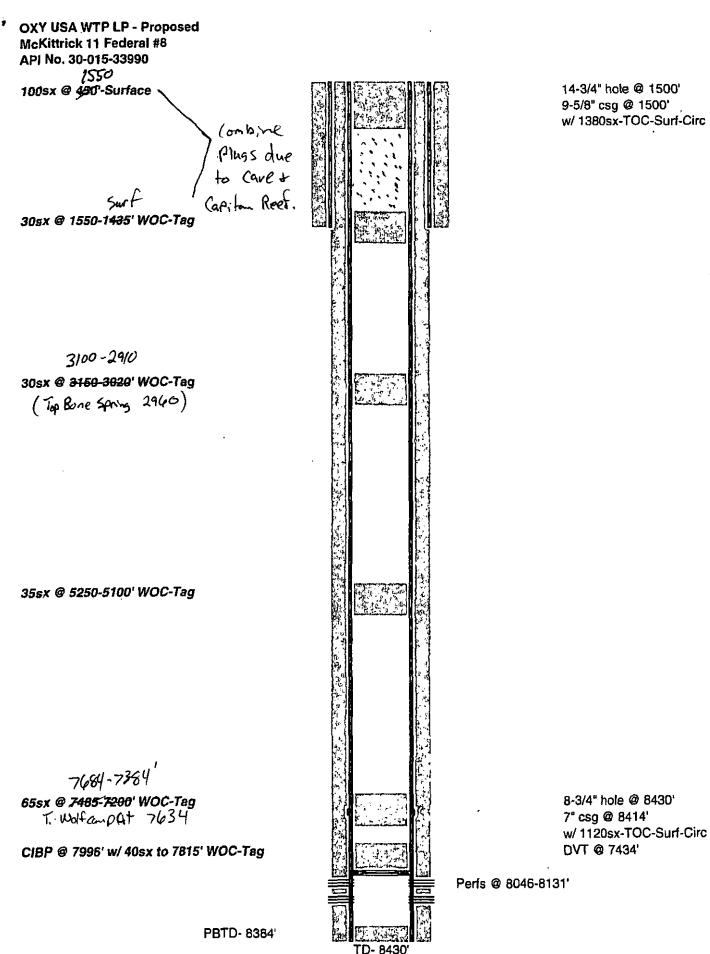
Ŷ

### Additional data for EC transaction #323785 that would not fit on the form

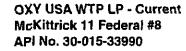
### 32. Additional remarks, continued

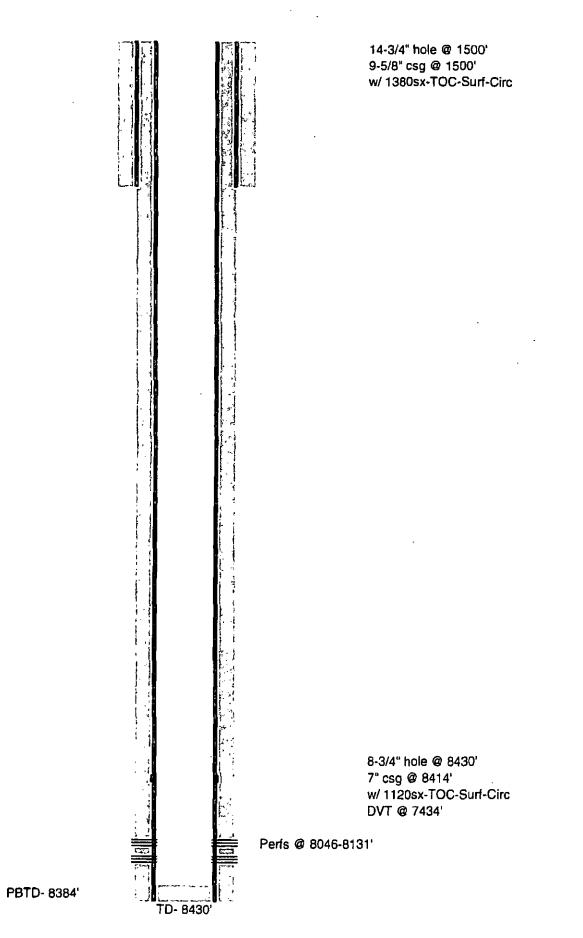
ţ

Above ground steel tanks will be utilized



14-3/4" hole @ 1500' 9-5/8" csg @ 1500' w/ 1380sx-TOC-Surf-Circ





## BUREAU OF LAND MANAGEMENT Carlsbad Field Office 620 East Greene Street Carlsbad, New Mexico 88220 575-234-5972

## Permanent Abandonment of Federal Wells Conditions of Approval

Failure to comply with the following Conditions of Approval may result in a Notice of Incidents of Noncompliance (INC) in accordance with 43 CFR 3163.1.

1. Plugging operations shall commence within <u>ninety (90)</u> days from the approval date of this Notice of Intent to Abandon.

If you are unable to plug the well by the 90<sup>th</sup> day provide this office, prior to the 90<sup>th</sup> day, with the reason for not meeting the deadline and a date when we can expect the well to be plugged. Failure to do so will result in enforcement action.

The rig used for the plugging procedure cannot be released and moved off without the prior approval of the authorized officer. Failure to do so may result in enforcement action.

2. <u>Notification:</u> Contact the appropriate BLM office at least 24 hours prior to the commencing of any plugging operations. For wells in Chaves and Roosevelt County, call 575-627-0272; Eddy County, call 575-361-2822; Lea County, call 575-393-3612.

3. <u>Blowout Preventers</u>: A blowout preventer (BOP), as appropriate, shall be installed before commencing any plugging operation. The BOP must be installed and maintained as per API and manufacturer recommendations. The minimum BOP requirement is a 2M system for a well not deeper than 9,090 feet; a 3M system for a well not deeper than 13,636 feet; and a 5M system for a well not deeper than 22,727 feet.

4. <u>Mud Requirement:</u> Mud shall be placed between all plugs. Minimum consistency of plugging mud shall be obtained by mixing at the rate of 25 sacks (50 pounds each) of gel per 100 barrels of **brine** water. Minimum nine (9) pounds per gallon.

5. <u>Cement Requirement</u>: Sufficient cement shall be used to bring any required plug to the specified depth and length. Any given cement volumes on the proposed plugging procedure are merely estimates and are not final. Unless specific approval is received, no plug except the surface plug shall be less than 25 sacks of cement. Any plug that requires a tag will have a minimum WOC time of 4 hours.

In lieu of a cement plug across perforations in a cased hole (not for any other plugs), a bridge plug set within 50 feet to 100 feet above the perforations shall be capped with 25 sacks of cement. If a bailer is used to cap this plug, 35 feet of cement shall be sufficient. Before pumping or bailing cement on top of CIBP, tag will be required to verify depth. Based on depth, a tag of the cement may be deemed necessary.

Unless otherwise specified in the approved procedure, the cement plug shall consist of either Neat Class "C", for up to 7,500 feet of depth or Neat Class "H", for deeper than 7,500 feet plugs.

6. <u>Dry Hole Marker</u>: All casing shall be cut-off at the base of the cellar or 3 feet below final restored ground level (whichever is deeper). The BLM is to be notified a minimum of 4 hours prior to the wellhead being cut off to verify that cement is to surface in the casing and all annuluses. Wellhead cut off shall commence within ten (10) calendar days of the well being plugged. If the cut off cannot be done by the 10<sup>th</sup> day, the BLM is to be contacted with justification to receive an extension for completing the cut off.

The well bore shall then be capped with a 4-inch pipe, 10-feet in length, 4 feet above ground and embedded in cement, unless otherwise noted in COA (requirements will be attached). The following information shall be permanently inscribed on the dry hole marker: well name and number, name of the operator, lease serial number, surveyed location (quarter-quarter section, section, township and range or other authorized survey designation acceptable to the authorized officer such as metes and bounds).

7. <u>Subsequent Plugging Reporting:</u> Within 30 days after plugging work is completed, file one original and three copies of the Subsequent Report of Abandonment, Form 3160-5 to BLM. The report should give in detail the manner in which the plugging work was carried out, the extent (by depths) of cement plugs placed, and the size and location (by depths) of casing left in the well. <u>Show date well was plugged.</u>

8. <u>Trash:</u> All trash, junk and other waste material shall be contained in trash cages or bins to prevent scattering and will be removed and deposited in an approved sanitary landfill. Burial on site is not permitted.

Following the submission and approval of the Subsequent Report of Abandonment, surface restoration will be required. See attached reclamation objectives.



# **United States Department of the Interior**

BUREAU OF LAND MANAGEMENT Carlsbad Field Office 620 E. Greene St. Carlsbad, New Mexico 88220-6292 www.blm.gov/nm



In Reply Refer To: 1310

#### **Reclamation Objectives and Procedures**

**Reclamation Objective:** Oil and gas development is one of many uses of the public lands and resources. While development may have a short- or long-term effect on the land, successful reclamation can ensure the effect is not permanent. During the life of the development, all disturbed areas not needed for active support of production operations should undergo "interim" reclamation in order to minimize the environmental impacts of development on other resources and uses. At final abandonment, well locations, production facilities, and access roads must undergo "final" reclamation so that the character and productivity of the land and water are restored.

The long-term objective of final reclamation is to set the course for eventual ecosystem restoration, including the restoration of the natural vegetation community, hydrology, and wildlife habitats. In most cases this means returning the land to a condition approximating or equal to that which existed prior to the disturbance. The final goal of reclamation is to restore the character of the land and water to its predisturbance condition. The operator is generally not responsible for achieving full ecological restoration of the site. Instead, the operator must achieve the short-term stability, visual, hydrological, and productivity objectives of the surface management agency and take steps necessary to ensure that long-term objectives will be reached through natural processes.

To achieve these objectives, remove any and all contaminants, scrap/trash, equipment, pipelines and powerlines. Strip and remove caliche, contour the location to blend with the surrounding landscape, redistribute the native soils, provide erosion control as needed, rip and seed as specified in the original APD COA. This will apply to well pads, facilities, and access roads. Barricade access road at the starting point. If reserve pits have not reclaimed due to salts or other contaminants, submit a plan for approval, as to how you propose to provide adequate restoration of the pit area.

- The Application for Permit to Drill or Reenter (APD, Form 3160-3), Surface Use Plan of Operations must include adequate measures for stabilization and reclamation of disturbed lands. Oil and Gas operators must plan for reclamation, both interim and final, up front in the APD process as per Onshore Oil and Gas Order No. 1.
- 2. For wells and/or access roads not having an approved plan, or an inadequate plan for surface reclamation (either interim or final reclamation), the operator must submit a proposal describing the procedures for reclamation. For interim reclamation, the appropriate time for submittal would be when filing the Well Completion or Recompletion Report and Log (Form 3160-4). For final reclamation, the appropriate time for submittal would be when filing the Appropriate time for submittal would be when filing the Well Completion or Recompletion Report and Log (Form 3160-4). For final reclamation, the appropriate time for submittal would be when filing the Notice of Intent, or the Subsequent Report of Abandonment, Sundry Notices and Reports on Wells (Form 3160-5). Interim reclamation is to be completed within 6 months of well completion, and final reclamation is to be completed within 6 months.
- 3. The operator must file a Subsequent Report Plug and Abandonment (Form 3160-5) following the plugging of a well.

- 4. Previous instruction had you waiting for a BLM specialist to inspect the location and provide you with reclamation requirements. If you have an approved Surface Use Plan of Operation and/or an approved Sundry Notice, you are free to proceed with reclamation as per approved APD. If you have issues or concerns, contact a BLM specialist to assist you. It would be in your interest to have a BLM specialist look at the location and access road prior to the removal of reclamation equipment to ensure that it meets BLM objectives. Upon conclusion submit a Form 3160-5, Subsequent Report of Reclamation. This will prompt a specialist to inspect the location to verify work was completed as per approved plans.
- 5. The approved Subsequent Report of Reclamation will be your notice that the native soils, contour and seedbed have been reestablished. If the BLM objectives have not been met the operator will be notified and corrective actions may be required.
- 6. It is the responsibility of the operator to monitor these locations and/or access roads until such time as the operator feels that the BLM objective has been met. If after two growing seasons the location and/or access roads are not showing the potential for successful revegetation, additional actions may be needed. When you feel the BLM objectives have been met submit a Final Abandonment Notice (FAN), Form 3160-5, stating that all reclamation requirements have been achieved and the location and/or access road is ready for a final abandonment inspection.
- 7. At this time the BLM specialist will inspect the location and/or access road. If the native soils and contour have been restored, and the revegetation is successful, the FAN will be approved, releasing the operator of any further liability of the location and/or access road. If the location and/or access road have not achieved the objective, you will be notified as to additional work needed or additional time being needed to achieve the objective.

If there are any questions, please feel free to contact any of the following specialists:

Jim Amos Supervisory Petroleum Engineering Tech 575-234-5909, 575-361-2648 (Cell)

Arthur Arias Environmental Protection Specialist 575-234-6230

Linda Denniston Environmental Protection Specialist 575-234-5974

Henryetta Price Environmental Protection Specialist 575-234-5951

Dara Glass Environmental Protection Specialist 575-234-5924

Shelly Tucker Environmental Protection Specialist 575-234-5979