Submit I Copy To Appropriate District Office	State of New Mexico		Form C-103	
District 1 – (575) 393-6161	Energy, Minerals and Natt	ıral Resources		ed July 18, 2013
1625 N. French Dr., Hobbs, NM 88240			WELL API NO. 30-015-42728	
<u>District II</u> – (575) 748-1283 811 S. First St., Artesia, NM 88210	OIL CONSERVATION DIVISION		5. Indicate Type of Lease	
District III - (505) 334-6178	1220 South St. Fra	ncis Dr.	STATE X FE	е П
1000 Río Brazos Rd., Aztec, NM 87410 <u>District IV</u> - (505) 476-3460	Santa Fe, NM 8'	7505	6. State Oil & Gas Lease No	lanes)
1220 S. St. Francis Dr., Santa Fe, NM				
87505 SUNIDAY NOTE	OFC AND DEDODTE ON WITH	,	7. Lease Name or Unit Agree	oment Name
(DO NOT USE THIS FORM FOR PROPO	ICES AND REPORTS ON WELLS SALS TO DRILL OR TO DEEPEN OR PL		-	1
DIFFERENT RESERVOIR. USE "APPLIC			BLACK RIVER 10 ST	ATE COM
PROPOSALS.) 1. Type of Well: Oil Well	Gas Well Oth MM OIL CO	NCEDVATION	8. Well Number 2H	
2 Name of Operator	· ARTESIA	DISTRICT	9. OGRID Number	
BC OPER	ATING, INC.		160825	
3. Address of Operator P.O BOX 5	50820 ULI	7 2016	10. Pool name or Wildcat	
MIDLAND			BLACK RIVER; WOI	LFCAMP (GAS
4. Well Location		EIVED		
Unit Letter B :	240 feet from the NOR	TH Tine and	1680 feet from the E/	AST line
Section 15	Township 24S Ra	inge 27E	NMPM EDDY County	
The feature of the second	11. Elevation (Show whether DR.			200
A Committee of the	3192' GL		*************************************	14.55
12. Check A	Appropriate Box to Indicate N	ature of Notice,	Report or Other Data	
	•	·	-	
NOTICE OF IN			SEQUENT REPORT OF	
PERFORM REMEDIAL WORK	PLUG AND ABANDON REMEDIAL WORK ALTERING CASING			
TEMPORARILY ABANDON	CHANGE PLANS	COMMENCE DRI		
PULL OR ALTER CASING	MULTIPLE COMPL	CASING/CEMENT	JOB U	
DOWNHOLE COMMINGLE CLOSED-LOOP SYSTEM				
OTHER:	\S 0	OTHER:		П
	eted operations. (Clearly state all p		give pertinent dates, including	estimated date
of starting any proposed wo	rk). SEE RULE 19.15.7.14 NMAC			
proposed completion or reco	ompletion.			
	·			
BC OPERATING, IN	C. RESPECTFULLY REQU	JESTS TO EXT	TEND THE CURRENT I	DRILLING
·	R. THE CEMENT AND CA			
		SING WILL DE	. THE SAME AS LISTE	DONTIL
ORIGINAL DRILLING	S PERMIT.			
CURRENT EXPIRAT	ION DATE: OCTOBER 14	, 2016	المحافظة الم	
		•		* V est-
		•	Additional requests for ex	
			Must be accompanied by cur and current C-102	rent work plan
			and current C-102	
				and the second of the second
		<u></u>		•
Spud Date:	Rig Release Da	te:		
I hereby certify that the information a	bove is true and complete to the be	st of my knowledge	and belief.	
SIGNATURE (available)	OTITLE REG	ULATORY ANA	ALYST DATE 10/14	1/2016
SIGNATURE XXXXX	THE RES	OLATOICI AUA	DATE 10/14	72010
Type or print name SARAH PRE	ESLEY E-mail address	: SPRESLEY@BCOP	ERATING.COM PHONE: 432	2-684-9696
For State Use Only		6		
	ΔI Δ	Λ	6.11	,
APPROVED BY () Alex	Charp TITLE /Ju	super &	Sec-addoate 10-1	7-16
Conditions of Approval (if any):		1 //		·

District.1
1625 N. French Dr., Hobbs, NM 88240
Phone: (575) 393-6161 Fax: (575) 393-0720
District.11
811 S. First St., Artesia, NM 88210
Phone: (575) 748-1283 Fax: (575) 748-9720
District.11
1000 Rio Brazos Road, Aztec, NM 87410
Phone: (505) 334-6178 Fax: (505) 334-6170
District.1V
1220 S. St. Francis Dr., Santa Fe, NM 87505

Phone: (505) 476-3460 Fax: (505) 476-3462

State of New Mexico Energy, Minerals & Natural Resources Department OIL CONSERVATION DIVISION 1220 South St. Francis Dr. Santa Fe, NM 87505

Form C-102 Revised August 1, 2011 Submit one copy to appropriate District Office


☐ AMENDED REPORT

WELL LOCATION AND ACREAGE DEDICATION PLAT

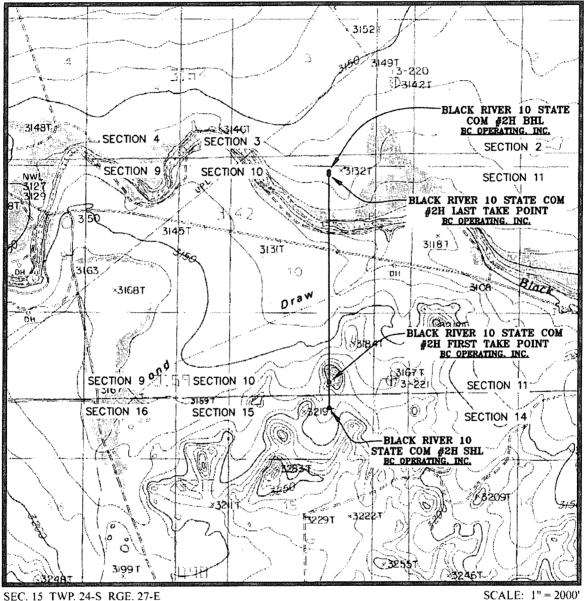
30-015-42728		¹ Pool Code	Pool Name BLACK RIVER; WOLFCAMP (GAS)	
		97442		
⁴ Property Code		4 Well Number		
313739		BLACK RIVE	R 10 STATE COM	2H
⁷ OGRID №.	^a Operator Name			⁹ Elevation
160825	B.C. OPERATING, INC.			3192'

Surface Location UL or lot no. Section Township Range Lot Idn Feet from the North/South line Feet from the East/West line County 240' 1680' **EAST** В 15 T24S R₂7E **NORTH EDDY** "Bottom Hole Location If Different From Surface UL or lot no. Range Section Township Lot Ida Feet from the North/South line Feet from the East/West line County 10 T24S **R27E** 240' **NORTH** 1680' **EAST EDDY** Dedicated Acres Joint or Infill Consolidation Code ¹⁵ Order No. 320.00

No allowable will be assigned to this completion until all interests have been consolidated or a non-standard unit has been approved by the division.



LOCATION VERIFICATION MAP



SEC. 15 TWP. 24-S RGE. 27-E

SURVEY: N.M.P.M.

COUNTY: EDDY

DESCRIPTION: 240' FNL & 1680' FEL

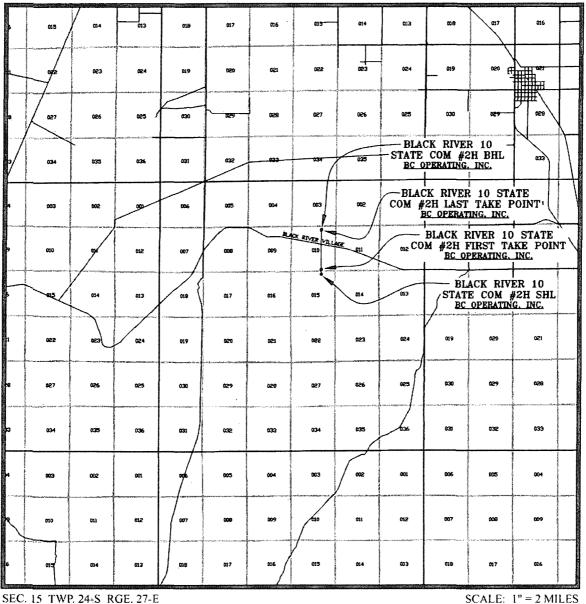
ELEVATION: 3192'

OPERATOR: B.C. OPERATING, INC. **EDDYSE: BLACK RIVER 10 STATE COM**

U.S.G.S. TOPOGRAPHIC MAP: BOND DRAW, N.M.

CONTOUR INTERVAL = 10'

VICINITY MAP



SEC. 15 TWP. 24-S RGE. 27-E

SURVEY: N.M.P.M. COUNTY: EDDY

DESCRIPTION: 240' FNL & 1680' FEL

ELEVATION: 3192'

OPERATOR: B.C. OPERATING, INC. EDDYSE: BLACK RIVER 10 STATE COM

U.S.G.S. TOPOGRAPHIC MAP: BOND DRAW, N.M.