### Form 3160-5 (June 2015)

# **UNITED STATES** DEPARTMENT OF THE INTERIOR BUREAU OF LAND MANAGEMENT

**NMOCD** ARTESIA DISTRICT

FORM APPROVED OMB NO. 1004-0137 Expires: January 31, 2018

SUNDRY NOTICES AND REPORTS ON WELLS MAR 2.0. 2017

5. Lease Serial No.

\*\* OPERATOR-SUBMITTED \*\*

	NMNM114348	
_	If Indian Allottee or Tribe Name	 

Do not use th	ia farm far araaaala ta dril	[ 4   L _   L   L   L   L   L		
abandoned we	is form for proposals to drill II.  Use form 3160-3 (APD) fo	or such proposals.	6. If Indian, Allottee	or Tribe Name
SUBMIT IN	TRIPLICATE - Other instruc	tions on page 2	7. If Unit or CA/Agree	eement, Name and/or No.
Type of Well     ☐ Gas Well ☐ Oth	ner		8. Well Name and No POPULUS FEDE	
2. Name of Operator COG OPERATING LLC	Contact: DEE E-Mail: dwilbourn@con	BORA WILBOURN cho.com	9. API Well No. 30-015-43256	777.
3a. Address 2208 W MAIN ST ARTESIA, NM 88210	3b. Ph	Phone No. (include area code) 1: 575-748-6958		Exploratory Area 2636M; BONE SP
4. Location of Well (Footage, Sec., 7	C., R., M., or Survey Description)		11. County or Parish,	, State
Sec 20 T25S R27E Mer NMP	SESW 100FSL 1980FWL		EDDY COUNT	Y, NM
12. CHECK THE A	PPROPRIATE BOX(ES) TO	INDICATE NATURE O	F NOTICE, REPORT, OR OT	HER DATA
TYPE OF SUBMISSION		TYPE OF	ACTION	
Notice of Intent     ■     Notice of Intent     Notice of	☐ Acidize	□ Deepen	☐ Production (Start/Resume)	■ Water Shut-Off
_	☐ Alter Casing	☐ Hydraulic Fracturing	□ Reclamation	■ Well Integrity
☐ Subsequent Report	☐ Casing Repair	■ New Construction	☐ Recomplete	☑ Other Off-Lease Measureme
☐ Final Abandonment Notice	☐ Change Plans	Plug and Abandon	☐ Temporarily Abandon	t t
	☐ Convert to Injection	☐ Plug Back	■ Water Disposal	
ALL INTEREST OWNERS HA NO FEDERAL OR INDIAN RO GAS METER AND OIL STOR AS FEDERAL LEASE NMNM	EPECTFULLY REQUESTS PI JCTION FROM THIS WELL. AVE BEEN NOTIFIED OF THI DYALTIES WILL BE REDUCE TAGE TANKS ARE LOCATED 130854. PRODUCING WELL T FEDERAL LEASE NMNM1	IS PROPOSAL.  ED BY THE APPROVAL OF NEAR THE SHL IN SECTION TO THE SHEAR THE SHL IN THE SHL IN THE SHARE IS LOCATED IN THE SHARE WELL PAD AND FROM THE SHARE	. 20-T25S-R27E, WHICH IS DI HE E/2W/2 OF SEC. 29-T25S- RODUCTION FACILITIES AR	APPKOVAL ESIGNATED R27E.
		/30		/)1
14. I hereby certify that the foregoing is  Name (Printed/Typed) DEBORA	Electronic Submission #3593	ATING LLC, sent to the Ca essing by DEBORAH MCKI	ndsbad / X /	
Signature (Electronic		Date 11/30/2	/APPROYED	XVI
	THIS SPACE FOR I	EDERAL OR STATE		
			WAR ZOII	AMANA
Approved By		Title	A market	TEAT Date
Conditions of approval, if any, are attache certify that the applicant holds legal or eq which would entitle the applicant to cond	uitable title to those rights in the subj		BUREAU OF LAND VILLE OFFER	歪
Title 18 U.S.C. Section 1001 and Title 43 States any false, fictitious or fraudulent			villfully to make to any department o	r agency of the United
(Instructions on page 2)				17

\*\* OPERATOR-SUBMITTED \*\* OPERATOR-SUBMITTED

# Additional data for EC transaction #359333 that would not fit on the form

## 32. Additional remarks, continued

DOCUMENTS ATTACHED ARE AS FOLLOWS:

- 1) COPY OF LETTER TO NMOCD FOR CONCURRENT APPROVAL
  2) PLAT OF LOCATION
  3) MAP SHOWING LEASE BOUNDARIES, LEASE NUMBERS, BATTERY LOCATION AND WELLBORE/PROJECT AREA
  4) IMAGERY MAP
  5) FACILITY SITE DIAGRAM
  6) LIST OF INTEREST OWNERS NOTIFIED

DISTRICT I DISTRICT II 811 S. FIRST ST., ARTESIA, NM 88210 Phone: (575) 748-1283 Fax: (575) 748-9720

State of New Mexico Phone: (675) 393-6161 Fax: (675) 393-0720 Energy, Minerals & Natural Resources Department OIL CONSERVATION DIVISION

1220 SOUTH ST. FRANCIS DR.

DISTRICT III 1000 RIO BRAZOS RD., AZTEC, NM 87410 Phone: (505) 334-6178 Fax: (505) 334-6170

DISTRICT IV 1220 S. ST. FRANCIS DR., SANTA FE, NM 87505 Phone: (505) 476-3460 Fax: (505) 476-3462

Revised August 1, 2011 Submit one copy to appropriate District Office Santa Fe, New Mexico 87505

☐ AMENDED REPORT

Form C-102

WELL LOCATION AND ACREAGE DEDICATION PLAT

API Number	Pool Code	Pool Name	
30-015-43256	97818	Wildcat G-03 S252636M; Bon	e Spring
Property Code	Property	Name	Well Number
315065	Propulas f	EDERAL	3H
OGRID No.	Operator :	Name	Elevation
229137	COG OPERAT	ING, LLC	3134.7

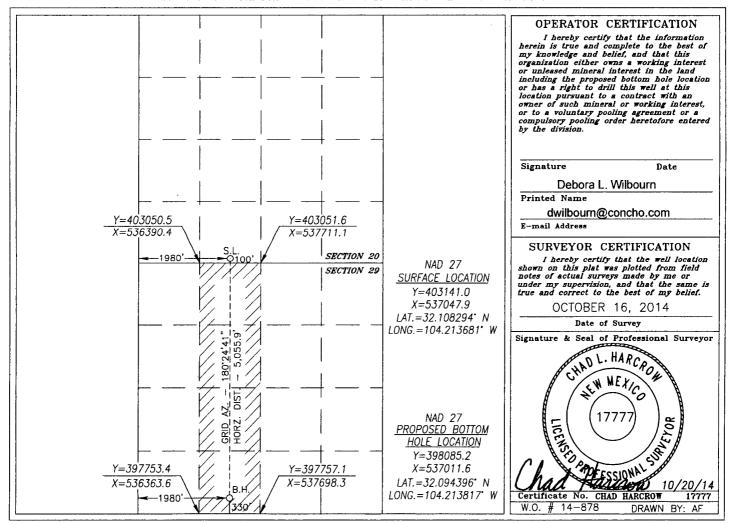
### Surface Location

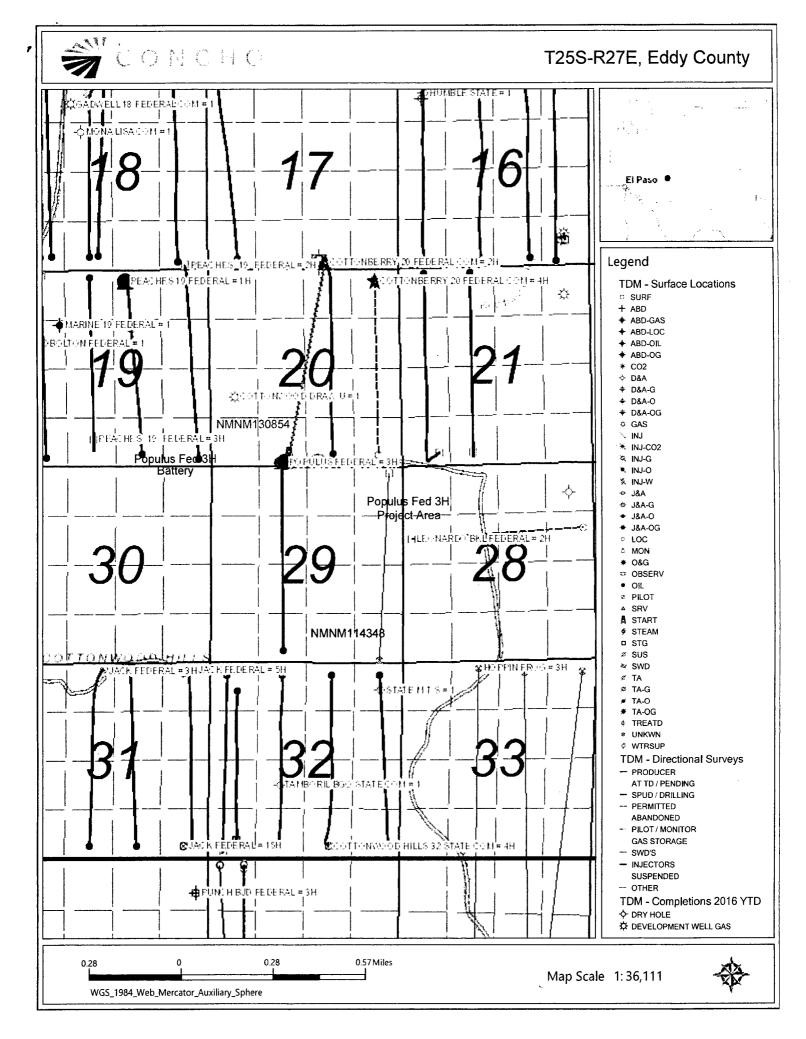
UL or lot No.	Section	Township	Range	Lot Idn	Feet from the	North/South line	Feet from the	East/West line	County
N	20	25-S	27-E		100	SOUTH	1980	WEST	EDDY

### Bottom Hole Location If Different From Surface

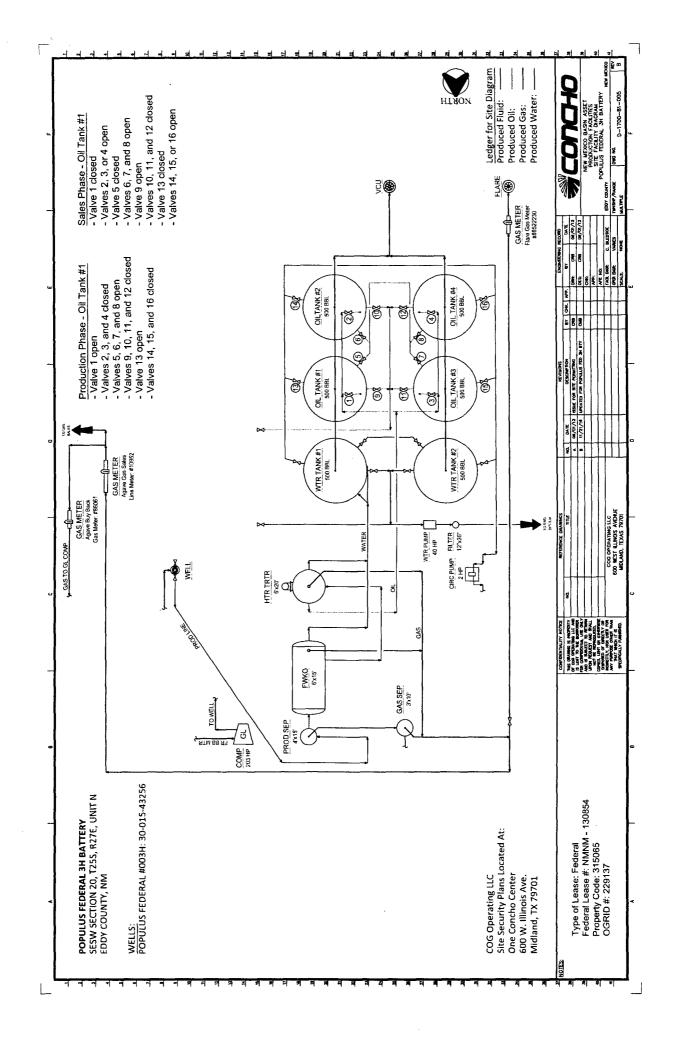
UL or lot No.	Section	Township	Range	Lot Idn	Feet from the	North/South line	Feet from the	East/West line	County
N	29	25-S	27-E		330	SOUTH	1980	WEST	EDDY
Dedicated Acre	s Joint o	r Infill Cor	nsolidation (	Code Ore	der No.				

NO ALLOWABLE WILL BE ASSIGNED TO THIS COMPLETION UNTIL ALL INTERESTS HAVE BEEN CONSOLIDATED OR A NON-STANDARD UNIT HAS BEEN APPROVED BY THE DIVISION









# Populus Federal #3H API #30-015-43256 Application for Off-Lease Measurement and Storage Notification List

Date Sent Initials	Initials	Sent Certified Return Receipt to:	Receipt No.	Rec'd
11/29/16	DLW	DLW Abo Petroleum Corporation, 105 S. Fourth St., Artesia, NM 88210	9590 9402 2182 6193 5580 88	
11/29/16	DLW	DLW EOG Resources, Inc., 1111 Bagby, Sky Lobby 2, Houston, TX 77002	9590 9402 2182 6193 5580 95	
11/29/16	DLW	MYCO Industries, Inc., P. O. Box 840, Artesia, NM, 88211-0840	9590 9402 2182 6193 5581 01	
11/29/16	DLW	DLW OXY Y-1 Company, P. O. Box 4294, Houston, TX 77210-4294	9590 9402 2182 6193 5581 18	
11/29/16	DLW	DLW Bureau of Land Management, 320 E. Greene St., Carlsbad, NM 8822-	9590 9402 2182 6193 5581 25	

Mailed 11/29/16 Debora L. Wilbourn



November 29, 2016

Attn: Scott Dawson NM Oil Conservation Division 1220 South Saint Francis Drive Santa Fe. New Mexico 87505

Re:

Application for Administrative Approval Off-lease Measurement and Storage

Dear Mr. Dawson,

COG Operating, LLC, respectfully requests approval for Off-lease Measurement and Storage of oil and gas produced from the following well:

The SHL, battery and gas meter for said well is located in the SE/4SW/4 of Sec. 20-T25S-R27E, which is designated as federal lease NMNM-130854. The producing wellbore for this well is located in the E/2W/2 of Sec. 29-T25S-R27E, which is designated as federal lease NMNM-114348. Well pad and production facilities are located off-lease due to surface constraints in Sec. 29.

Also, please see the attached Administrative Application Checklist, C-102 plat, imagery map, lease boundaries map showing well and facility location, facility site diagram and proof of notice to all interest owners.

Thank you for your attention to this matter.

Deligra J. Elelbourn

Sincerely.

Debora L. Wilbourn

Regulatory Analyst

**Enclosures** 

**CORPORATE ADDRESS** 

ARTESIA WEST OFFICE

Production of Francisco

Bureau of Land Management Carlsbad Field Office 620 East Greene Street Carlsbad, New Mexico 88220 575-234-5972

> COG Operating, LLC Populus Federal 3H 30-015-43256 NMNM-114348

# Off-Lease Measurement and Sales Conditions of Approval

Approval of off-lease measurement is subject to the following conditions of approval:

- 1. This agency shall be notified of any change in sales method or location of the Sales point.
- 2. This agency shall be notified of any spill or discharge as required by NTL-3A. No gas may be vented/flared without proper measurement and prior approval. Any gas vented must be flared.
- 3. This agency reserves the right to modify or rescind approval whenever it determines continued use of the approved method may adversely affect the surface or subsurface environments and/or product accountability.
- 4. This approval is subject to like approval by the New Mexico Oil Conservation Division.
- 5. Additional wells and/or leases require additional approvals.
- 6. This approval does not constitute right-of-way approval for any off-lease activities. Within 30 days, an application for right-of-way approval must be submitted to the Realty Section if not already done.
- 7. Approval for off-lease from various sources is a privilege which is granted to lessees/operators for the purpose of aiding conservation and extending the economic life of leases. Applicants should be cognizant that failure to operate in accordance with the provisions outlined in the Authorized Officer's conditions of approval and/or subsequent stipulations or modifications will subject such approval to revocation.
- 8. Production measurement must comply with all Federal Regulations, API, and AGA standards.