Office District I = (575) 393-6161 Energy, Minerals and Natural Resources 1625 N. French Dr., Hobbs, NM 88240 District II = (575) 748-1283 811 S. First St., Artesia, NM 88210 District III = (505) 334-6178 1000 Rio Brazos Rd., Aztec, NM 87410 District IV = (505) 476-3460 1220 S. St. Francis Dr., Santa Fe, NM 87505 SUNDRY NOTICES AND REPORTS ON WELLS (DO NOT USE THIS FORM FOR PROPOSALS TO DRILL OR TO DEEPEN OR PLUG BACK TO A DIFFERENT RESERVOIR. USE "APPLICATION FOR PERMIT" (FORM C-101) FOR SUCH PROPOSALS.) 1. Type of Well: Oil Well Gas Well Other 2. Name of Operator Marathon Oil Permian LLC. 3. Address of Operator Marathon Oil Permian LLC. 4. Well Location Description of the proposal of the
District II - (575) 748-1283 811 S. First St., Artesia, NM 88210 District III - (505) 334-6178 1000 Rio Brazos Rd., Aztec, NM 87410 District IV - (505) 476-3460 1220 S. St. Francis Dr., Santa Fe, NM 87505 SUNDRY NOTICES AND REPORTS ON WELLS (DO NOT USE THIS FORM FOR PROPOSALS TO DRILL OR TO DEEPEN OR PLUG BACK TO A DIFFERENT RESERVOIR. USE "APPLICATION FOR PERMIT" (FORM C-101) FOR SUCH PROPOSALS.) Type of Well: Oil Well Gas Well Other Name of Operator Marathon Oil Permian LLC. Address of Operator Sundry Notices And Reports on Wells of Permian LLC. Address of Operator Marathon Oil Permian LLC. Address of Operator Sundry Notices And Reports on Wells of Permian LLC. DIFFERENT RESERVOIR. USE "APPLICATION FOR PERMIT" (FORM C-101) FOR SUCH PROPOSALS.) Proposals of Operator Marathon Oil Permian LLC. Address of Operator Marathon Oil Permian LLC. Mell Location — Well Location — Well Location — DIL CONSERVATION DIVISION 1220 South St. Francis Dr. Santa Fe, NM 87505 State Oil & Gas Lease No. The Lease Name or Unit Agreement Name Fiddle Fee 24 28 23 WXY 8. Well Number 9H 9. OGRID Number 372098 10. Pool name or Wildcat Purple Sage; Wolfcamp
District III – (505) 334-6178 1000 Rio Brazos Rd., Aztec, NM 87410 District IV – (505) 476-3460 Santa Fe, NM 87505 SUNDRY NOTICES AND REPORTS ON WELLS (DO NOT USE THIS FORM FOR PROPOSALS TO DRILL OR TO DEEPEN OR PLUG BACK TO A DIFFERENT RESERVOIR. USE "APPLICATION FOR PERMIT" (FORM C-101) FOR SUCH PROPOSALS.) Type of Well: Oil Well Gas Well Other Name of Operator Marathon Oil Permian LLC. Address of Operator 5555 San Felipe Street, Houston, TX 77056 Sunda Fe, NM 87505 1220 South St. Francis Dr. Santa Fe, NM 87505 6. State Oil & Gas Lease No. 7. Lease Name or Unit Agreement Name Fiddle Fee 24 28 23 WXY 8. Well Number 9H 9. OGRID Number 372098 10. Pool name or Wildcat Purple Sage; Wolfcamp
1000 Rio Brazos Rd., Aztec, NM 87410 District IV – (505) 476-3460 Santa Fe, NM 87505 SUNDRY NOTICES AND REPORTS ON WELLS (DO NOT USE THIS FORM FOR PROPOSALS TO DRILL OR TO DEEPEN OR PLUG BACK TO A DIFFERENT RESERVOIR. USE "APPLICATION FOR PERMIT" (FORM C-101) FOR SUCH PROPOSALS.) 1. Type of Well: Oil Well Gas Well Other 2. Name of Operator Marathon Oil Permian LLC. 3. Address of Operator 9. OGRID Number 372098 3. Address of Operator 10. Pool name or Wildcat Purple Sage; Wolfcamp
1220 S. St. Francis Dr., Santa Fe, NM 87505 SUNDRY NOTICES AND REPORTS ON WELLS (DO NOT USE THIS FORM FOR PROPOSALS TO DRILL OR TO DEEPEN OR PLUG BACK TO A DIFFERENT RESERVOIR. USE "APPLICATION FOR PERMIT" (FORM C-101) FOR SUCH PROPOSALS.) 1. Type of Well: Oil Well
SUNDRY NOTICES AND REPORTS ON WELLS (DO NOT USE THIS FORM FOR PROPOSALS TO DRILL OR TO DEEPEN OR PLUG BACK TO A DIFFERENT RESERVOIR. USE "APPLICATION FOR PERMIT" (FORM C-101) FOR SUCH PROPOSALS.) 1. Type of Well: Oil Well
CDO NOT USE THIS FORM FOR PROPOSALS TO DRILL OR TO DEEPEN OR PLUG BACK TO A DIFFERENT RESERVOIR. USE "APPLICATION FOR PERMIT" (FORM C-101) FOR SUCH PROPOSALS.) 1. Type of Well: Oil Well
1. Type of Well: Oil Well Gas Well Other 2. Name of Operator Marathon Oil Permian LLC. 3. Address of Operator 5555 San Felipe Street, Houston, TX 77056 4. Well Location Purple Sage; Wolfcamp
Marathon Oil Permian LLC. 372098 3. Address of Operator 10. Pool name or Wildcat Purple Sage; Wolfcamp 4. Well Location
5555 San Felipe Street, Houston, TX 77056 Purple Sage; Wolfcamp
4 Well Location
1 11 557 N 3/16 W
Onit Letter : feet from the fine and feet from the fine
Section 23 Township 24S Range 28E NMPM County Eddy 11. Elevation (Show whether DR, RKB, RT, GR, etc.)
2997
12. Check Appropriate Box to Indicate Nature of Notice, Report or Other Data
NOTICE OF INTENTION TO: SUBSEQUENT REPORT OF:
PERFORM REMEDIAL WORK PLUG AND ABANDON REMEDIAL WORK ALTERING CASING
TEMPORARILY ABANDON ☐ CHANGE PLANS ☑ │ COMMENCE DRILLING OPNS.☐ P AND A ☐ ☐ PULL OR ALTER CASING ☐ MULTIPLE COMPL ☐ │ CASING/CEMENT JOB ☐ ☐
DOWNHOLE COMMINGLE
CLOSED-LOOP SYSTEM
OTHER: OTHER:
13. Describe proposed or completed operations. (Clearly state all pertinent details, and give pertinent dates, including estimated date of starting any proposed work). SEE RULE 19.15.7.14 NMAC. For Multiple Completions: Attach wellbore diagram of
proposed completion or recompletion.
Marathon Oil Permian LLC respectfully requests to change the BHL on the above listed well.
See attachments for updated C-102 and drill plan.
THE CONSERVATION OF T
APTESIA DISTRICT
+aC 1 4 20/ 1
RECEIVED
Spud Date: Rig Release Date:
I hereby certify that the information above is true and complete to the best of my knowledge and belief.
10 P
SIGNATURE TITLE Regulatory Compliance Representative DATE 12/13/2017
Type or print name Melissä Szudera E-mail address: mszudera@marathonoil.com PHONE: 713-296-3179
For State Use Only
APPROVED BY: Saymond's Suday TITLE Greologist DATE 12-14-17 Conditions of Approval (if any):

District I
1625 N. French Dr., Hobbs, NM 88240
Phone: (575) 393-6161 Fax: (575) 393-0720
District II
811 S. First St., Artesia, NM 88210
Phone: (575) 748-1283 Fax: (575) 748-9720
District III
1000 Rio Brazos Road, Aztec, NM 87410
Phone: (505) 334-6178 Fax: (505) 334-6170

1220 S. St. Francis Dr., Santa Fe, NM 87505 Phone: (505) 476-3460 Fax: (505) 476-3462 State of New Mexico NM OIL CONSERVATION

Energy, Minerals & Natural Resources Department

OIL CONSERVATION DIVISION

DEC 1 4 2017 Submit one copy to appropriate

1220 South St. Francis Dr. Santa Fe, NM 87505

RECEIVED

☐ AMENDED REPORT

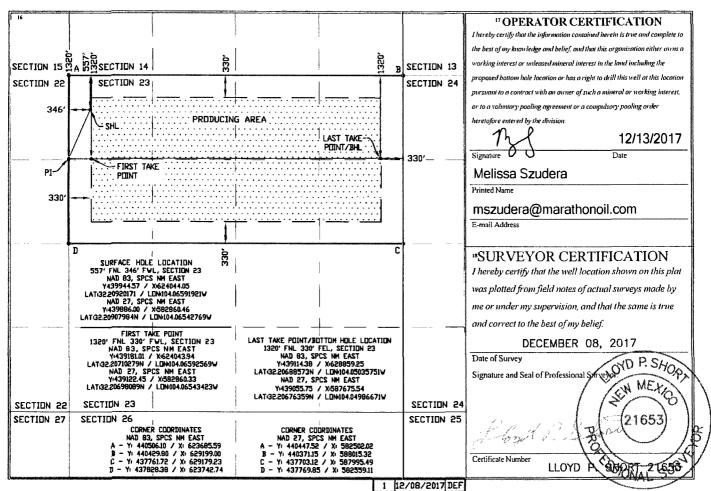
Form C-102

WELL LOCATION AND ACREAGE DEDICATION PLAT

1 API Number				¹ Pool Code 98220							
1 D											
⁴ Property Code		⁵ Property Name							6 Well Number		
		FIDDLE FEE 24-28-23 WXY							9H		
OGRID No.		^B Operator Name							⁹ Elevation		
372098		MARATHON OIL PERMIAN, LLC							2997		
					¹⁰ Surface L	ocation					
UL or lot no.	Section	Township	Range	Lot Idn	Feet from the	North/South line	Feet from the	East/Wes	t line	County	
D	23	T24S	R28E		557	NORTH	346	WEST		EDDY	
	·	•	" Bot	tom Hole	Location If	Different From	Surface				

UL or lot no. Township Range East/West line County Section Lot Idn Feet from the North/South line Feet from the 23 T24S **R28E** 1320 **NORTH** 330 **EAST EDDY** 12 Dedicated Acres ³ Joint or Infill ⁵ Order No. Consolidation Code 320

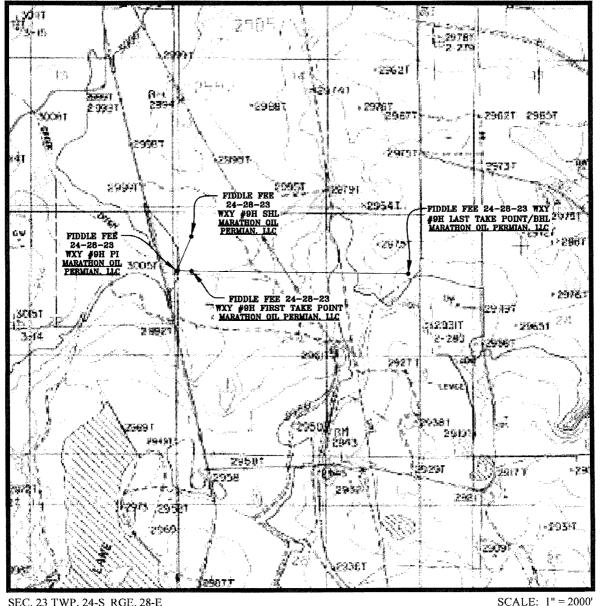
No allowable will be assigned to this completion until all interests have been consolidated or a non-standard unit has been approved by the division.



DATE

BY

LOCATION VERIFICATION MAP



SEC. 23 TWP. 24-S RGE. 28-E

SURVEY: N.M.P.M. COUNTY: EDDY

DESCRIPTION: 557' FNL & 346' FWL

ELEVATION: 2997'

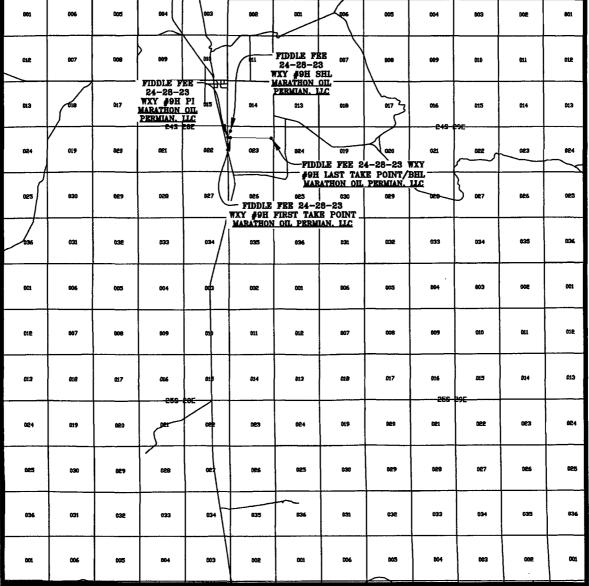
OPERATOR: MARATHON OIL PERMIAN, LLC

LEASE: FIDDLE FEE 24-28-23

U.S.G.S. TOPOGRAPHIC MAP: MALAGA, N.M.

CONTOUR INTERVAL = 5'

VICINITY MAP



SCALE: 1" = 2 MILES

SEC. 23 TWP. 24-S RGE. 28-E

SURVEY: N.M.P.M. COUNTY: EDDY

DESCRIPTION: 557' FNL & 346' FWL

ELEVATION: 2997'

OPERATOR: MARATHON OIL PERMIAN, LLC

LEASE: FIDDLE FEE 24-28-23

U.S.G.S. TOPOGRAPHIC MAP: MALAGA, N.M.

Corporation MarathonOil

EDDY COUNTY, NM (NAD27)
FIDDLE FEE 24-28-23
WXY #9H
OH PLAN #1 H&P 498

Ground Level: 2997.00 19 Easting Latitude Longitude 10 562860.46 32° 12' 32.687 N 104' 3' 55.540 W SECTION DETAILS WELL DETAILS: Northing 439886.00 +E/-W 0.00 5-N-5 0.00

D_E6 TFACE VSECT 6.00 0.00 6.00 +E/-W 0.00 0.00 -7.94 -7.94 -7.95 -14.7.85 -14.7.85 -14.7.85

BHL[=F#9H]

DRILLING TARGET: 9541' TVD @ 0VS // 90.0° INC.

+E/-W 4815.48 -0,13

+N/-S -830,32 -763,61

9541.00 9541.00

Name BHL[FF#9H] FTP[FF#9H]

DESIGN TARGET DETAILS

15 UP // 15 DOWN

WINDOW:

GL ELEV.: 2997.00 DEPTH REF.XB = 26.5' @ 3023.50USFT (H8P 498)

Azimuths to Grid North True North: -0.14* Magnetic North: 7,07* Magnetic Field Strength: 48056,9snT Dip Angle: 60,03* Date: 12/13/2017 Model: HDGM To convert Magnetic North to Grid, Add 7.07° To convert True North to Grid, Subtract 0.14°

No casmg data is available CASING DETAILS

SITE DETAILS: Fiddle Fee 24-28-23 Site Centre Northing: 439935.99 Easting: 582860.46

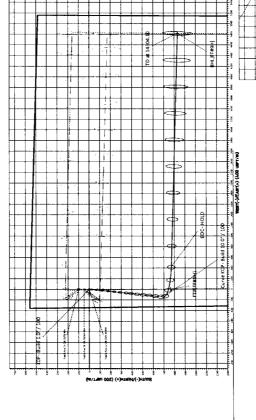
Map System: US State Plane 1927 (Exact solution)
Datum: NAD 1957 (NADCON CONUS)
Elipsoid: Clarke 1866
Zone Name: New Mexico East 3001

Local Origin: Well WXY #9H, Grid North

Latitude: 32° 12' 32,687 N Longitude: 104° 3' 55,540 W

Grid East. 582860.46 Grid North: 439886.00 Scale Factor: 1.000

0.00 0.14 Grid Positional Uncertainity: C Convergence: C Local North: C



EOB - HOLD

Build 1 0" / 100

KOP.

Curve KOP - Build 10 0" / 100

Geomagnetic Model: HDGM Sample Date: 13-Dec-17 Magnetic Declination; 7:22* Dip Angel from Horizontal: 60,03* Magnetic Field Strength. 48057 WA #6H TODUE FEE 24-28-23

EOC- HOLD

Waltenno Y Sand Waltenno A

Build 10.0" / 100

Curve KOP

To convert Magnetic North to Grid, Add 7,07°
To convert Magnetic North to True, Add 7,22° East
To convert True North to Grid, Subtract 0.14°

Scientific Drilling

70 ot 14304.10

ЕТРІРРЖЭНІ

PROJECT DETAILS: Eddy County, NM (NAD27)
Geodetic System: US State Plane 1827 (Exact solution)
Datum: NAD 1927 (NADCON CONUS)
Elipsoid: Clarke 1896
Zone: New Mexico East 3001

System Datum: Mean Sea Level