District I 1625 N. French Dr., Hobbs, NM 88240 Phone: (575) 393-6161 Fax: (575) 393-0720 District II 811 S. First St., Artesia, NM 88210 Phone: (575) 748-1283 Fax: (575) 748-9720 District III 1000 Rio Brazos Road, Aztec, NM 87410 Phone: (505) 334-6178 Fax: (505) 334-6170 District IV 1220 S. St. Francis Dr., Santa Fe, NM 87505

Phone: (505) 476-3460 Fax: (505) 476-3462

State of New Mexico

Form C-102 Revised August 1, 2011

Energy, Minerals & Natural Resources Department OIL CONSERVATION DIVISION OF CONSERVATION

1220 South St. Francis Dr.

AFTESIA DISTRICT

District Office

Santa Fe, NM 87505

FER 62 2018

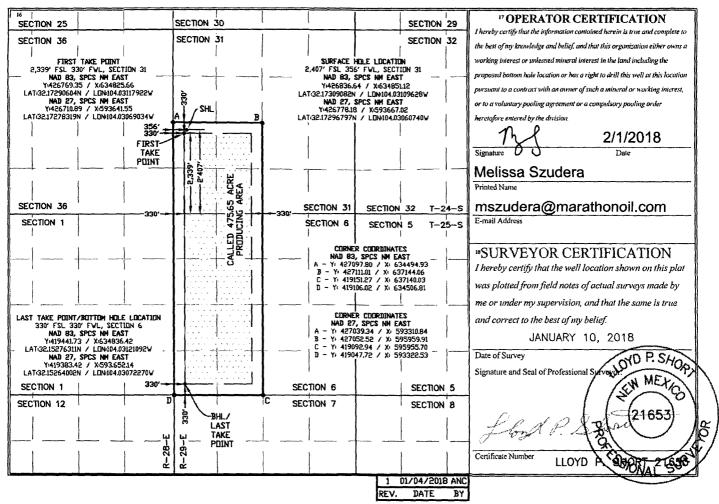
AMENDED REPORT

WELL LOCATION AND ACREAGE DEDICATION PEATED

30-015-44662				98220		PURPLE SAGE; WOLFCAMP					
⁴ Property Code			⁵ Property Name						⁶ Well Number		
320694		SWEET TEA STATE 24-29-31 WA							5H		
OGRID No.		⁸ Operator Name							⁹ Elevation		
372098		MARATHON OIL PERMIAN LLC							2,921'		
[™] Surface Location											
UL or lot no.	Section	Township	Range	Lot Idn	Feet from the	North/South line	Feet from the	East/W	est line		County
L (LOT 3)	31	T24S	R29E		2,407	SOUTH	356	WEST	E	DDY	
			_				~ 4				

"Bottom Hole Location If Different From Surface Range UL or lot no. Section Township Lot Ida Feet from the North/South line Feet from the East/West line County M (LOT 7) 6 T25S **R29E** 330 SOUTH 330 WEST **EDDY** 12 Dedicated Acres 3 Joint or Infill Consolidation Code 15 Order No. 475,65

No allowable will be assigned to this completion until all interests have been consolidated or a non-standard unit has been approved by the division.



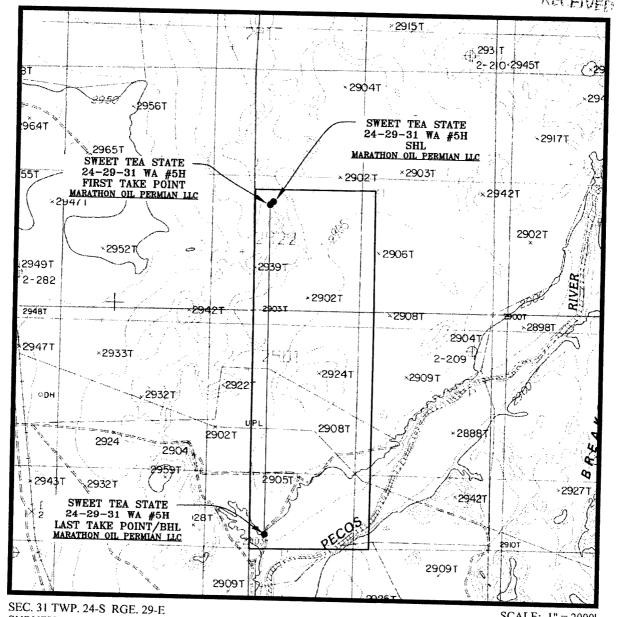
Required

CA 2-2-2018

LOCATION VERIFICATION MAP

FER 62 2018

KECEIVED



SURVEY: N.M.P.M. COUNTY: EDDY

DESCRIPTION: 2,407' FSL & 356' FWL

ELEVATION: 2921'

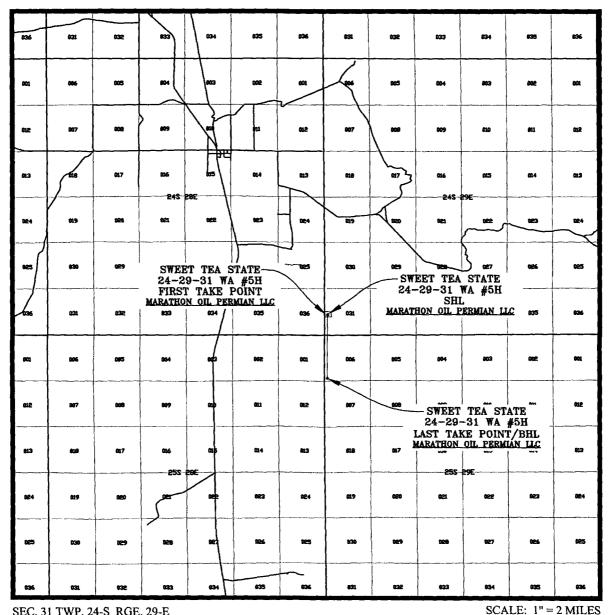
OPERATOR: MARATHON OIL PERMIAN LLC LEASE: SWEET TEA STATE 24-29-31 U.S.G.S. TOPOGRAPHIC MAP: MALAGA, N.M.

SCALE: 1" = 2000' CONTOUR INTERVAL = 10'

VICINITY MAP

FEP 0 2 2018

RECEIVED



SEC. 31 TWP. 24-S RGE. 29-E

SURVEY: N.M.P.M.

COUNTY: EDDY

DESCRIPTION: 2,407' FSL & 356' FWL

ELEVATION: 2921'

OPERATOR: MARATHON OIL PERMIAN LLC

LEASE: SWEET TEA STATE 24-29-31

U.S.G.S. TOPOGRAPHIC MAP: MALAGA, N.M.

