District I
1625 N. French Dr., Hobbs, NM 88240
Phone: (575) 393-6161 Fax: (575) 393-0720
District II
8f1 S. First St., Artesia, NM 88210
Phone: (575) 748-1283 Fax: (575) 748-9720
District III
1000 Rio Brazos Road, Aztec, NM 87410
Phone: (505) 334-6178 Fax: (505) 334-6170
District IV

1220 S. St. Francis Dr., Santa Fe, NM 87505 Phone: (505) 476-3460 Fax: (505) 476-3462 State of New Mexico

Energy, Minerals & Natural Resources Department OIL CONSERVATION DIVISION

1220 South St. Francis Dr. Santa Fe, NM 87505

NM OIL CONSERVATION

ARTESIA DISTRICT
FORM C-102

FEB 1 5 Revised August 1, 2011

Revised August 1, 2011

District Office


RECEIVED AMENDED REPORT

WELL LOCATION AND ACREAGE DEDICATION PLAT

| 30 - 015-44 | | 3 Pool Name CARLBAD; BONESPRIN | G SOUTH |
|--------------------------------------|----------|------------------------------------|------------------|
| ⁴ Property Code 320793 | CATAPULT | ⁶ Well Number 6H | |
| ⁷ ogrid n₀. 372098 | | Operator Name I OIL PERMIAN LLC | SElevation 3219' |

| □ Surface Location | | | | | | | | | | |
|--|--------------|------------------|-----------------|------------|-------------------|---------------------------|--------------------|------------------------|----------------|--|
| UL or lot no. | Section 1 | Township T23S | Range R26E | Lot Idn | Feet from the 463 | North/South line SOUTH | Feet from the 1467 | East/West line EAST | County EDDY | |
| " Bottom Hole Location If Different From Surface | | | | | | | | | | |
| UL or lot no. | Section | Township | Range | Lot ldn | Feet from the | North/South line | Feet from the | East/West line | County | |
| A (LOT1) | 1 | T23S | R26E | | 330 | NORTH | 998 | EAST | EDDY | |
| 12 Dedicated Acres | 13 Joint of | r Infill 14 C | Consolidation (| Code 15 Or | der No. | | | | | |
| 160.09 | | | | | | | | | | |

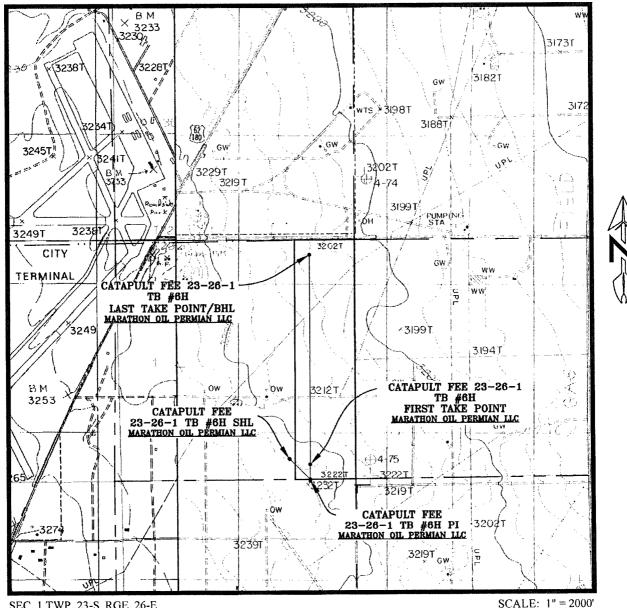
No allowable will be assigned to this completion until all interests have been consolidated or a non-standard unit has been approved by the division.



LOCATION VERIFICATION MAP

FEB 1 5 2018

RECEIVED



SEC. 1 TWP. 23-S RGE. 26-E

SURVEY: N.M.P.M. COUNTY: EDDY

DESCRIPTION: 463' FSL & 1467' FEL

ELEVATION: 3219'

OPERATOR: MARATHON OIL PERMIAN LLC

LEASE: CATAPULT FEE 23-26-1

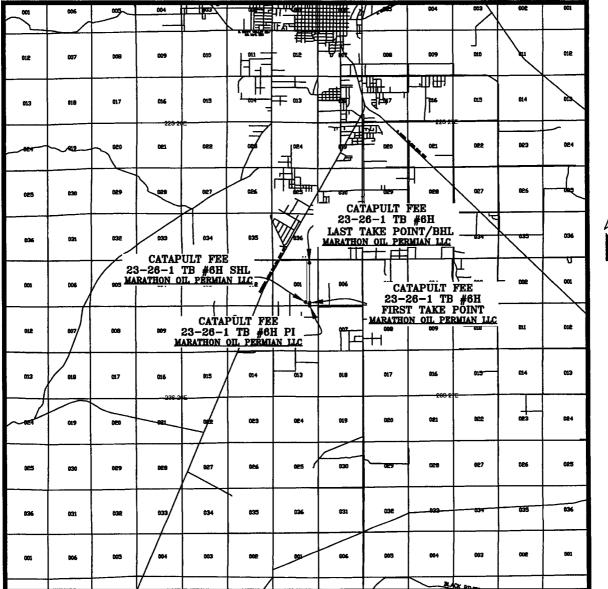
U.S.G.S. TOPOGRAPHIC MAP: OTIS, N.M.

CONTOUR INTERVAL = 5'

VICINITY MAP

FEB 1 5 2018

RECEIVED



SEC. 1 TWP. 23-S RGE. 26-E

SURVEY: N.M.P.M. COUNTY: EDDY

DESCRIPTION: 463' FSL & 1,467' FEL

ELEVATION: 3219

OPERATOR: MARATHON OIL PERMIAN LLC

LEASE: CATAPULT FEE 23-26-1

U.S.G.S. TOPOGRAPHIC MAP: OTIS, N.M.

SCALE: 1" = 2 MILES