1220 S. St. Francis Dr., Santa Fe, NM 87505 Phone: (505) 476-3460 Fax: (505) 476-3462

State of New Mexico

Form C-102

Energy, Minerals & Natural Resources Department

Revised August 1, 2011

OIL CONSERVATION DIVISIONA OIL CONSERVATION DIVISIONAL CONSERVATIONAL CO ARTESIA DISTRIC 1220 South St. Francis Dr.

District Office

Santa Fe, NM 87505


FFR 15 ?(1)? AMENDED REPORT

WELL LOCATION AND ACREAGE DEDICATION PLATERS

- 1	API Number			1	² Pool Code ³ Pool Name						- 1	
30-015-441			44691	98220 PURPLE SAGE; WOLFCAN						AS)		
Γ	⁴ Property Code				5 Property Name						⁶ Well Number	
	320	196			CATAPULT FEE 23-26-1 WA						5H	
	⁷ ogrid n₀. 372098		* Operator Name MARATHON OIL PERMIAN LLC								'Elevation 3219'	
¹⁰ Surface Location												
Ī	L or lot no.	Section	Township	Rauge	Lot Idn	Feet from the	North/South line	Feet from the	East/West line		County	

0	1	T23S	R26E		463	SOUTH	1497	EAST	EDDY		
" Bottom Hole Location If Different From Surface											
UL or lot no.	Section	Township	Range	Lot Idn	Feet from the	North/South line	Feet from the	East/West line	County		
B (LOT2)	1 T23S		R26E		330	NORTH	1328	EAST	EDDY		
¹² Dedicated Acres 320.36	13 Joint or	Infill 14 (Consolidation	Code 15 Or	der No.						

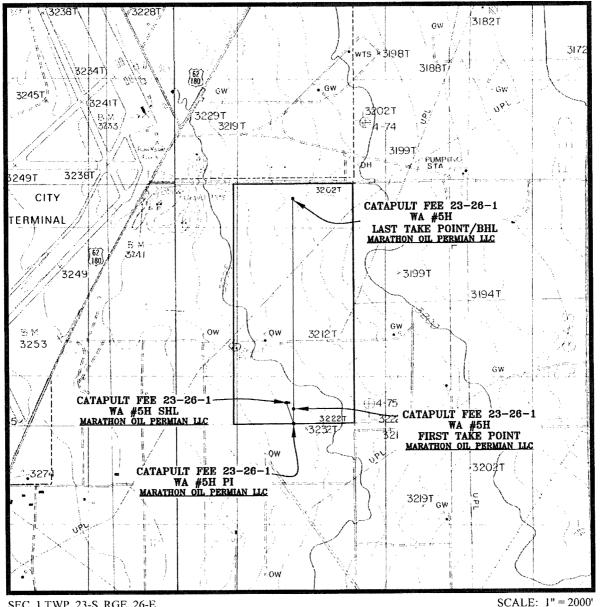
No allowable will be assigned to this completion until all interests have been consolidated or a non-standard unit has been approved by the division.



LOCATION VERIFICATION MAP

FEB 1 5 2018

RECEIVED



SEC. 1 TWP. 23-S RGE. 26-E

SURVEY: N.M.P.M. COUNTY: EDDY

DESCRIPTION: 463' FSL & 1497' FEL

ELEVATION: 3219'

OPERATOR: MARATHON OIL PERMIAN LLC

LEASE: CATAPULT FEE 23-26-1

U.S.G.S. TOPOGRAPHIC MAP: OTIS, N.M.

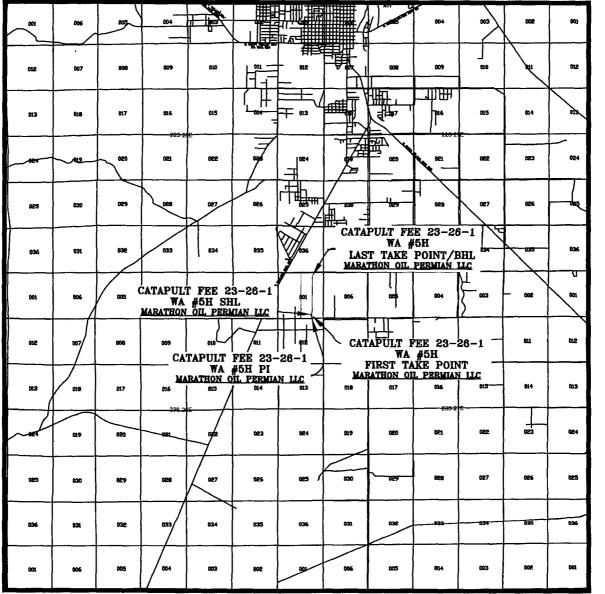


CONTOUR INTERVAL = 5'

VICINITY MAP

FEB 1 5 2018

- HCF(47)



SEC. 1 TWP. 23-S RGE. 26-E

SURVEY: N.M.P.M. COUNTY: EDDY

DESCRIPTION: 463' FSL & 1497' FEL

ELEVATION: 3219'

OPERATOR: MARATHON OIL PERMIAN LLC

LEASE: CATAPULT FEE 23-26-1

U.S.G.S. TOPOGRAPHIC MAP: OTIS, N.M.

₹7

SCALE: 1" = 2 MILES