Form 3160-5 (June 2015)

UNITED STATES DEPARTMENT OF THE INTERIOR **BUREAU OF LAND MANAGEMENT**

FORM APPROVED OMB NO. 1004-0137 Expires: January 31, 2018

Lease Serial No.

SUNDRY NOTICES AND REPORTS ON WELLS Do not use this form for proposals to drill or to re-ent abandoned well. Use form 3160-3 (APD) for such prop

| o not use this | form for proposals to drill or to re-enter an Use form 3160-3 (APD) for such proposals. | 6. If Indian, Allottee or Tribe Name | | | |
|----------------------|--|---|--|--|--|
| SUBMIT IN TR | RIPLICATE - Other instructions on page 2 | 7. If Unit or CA/Agreement, Name and/or No. | | | |
| as Well Other | | 8. Well Name and No. MCINTYRE A WEST 13 | | | |
| IG LLC | Contact: KANICIA CASTILLO E-Mail: kcastillo@concho.com | 9. API Well No. 30-015-30293 | | | |
| AVE 9701 | 3b. Phone No. (include area code) Ph: 432-685-4332 | 10. Field and Pool or Exploratory Area LOCO HILLS; GLORIETA YESO Grayburg JACKSON OGSA, | | | |
| Footage, Sec., T., I | R., M., or Survey Description) | 11. County or Parish, State | | | |

NIMI COST624

Type of Well Oil Well Gas Well Other Name of Operator Contact: KANICIA CASTIL COG OPERATING LLC E-Mail: kcastillo@concho.com 3a. Address 600 W ILLINOIS AVE 3b. Phone No. (inc Ph: 432-685-43 MIDLAND, TX 79701 4. Location of Well (Footage, Sec., T., R., M., or Survey Description) 28907 Sec 20 T17S R30E Mer NMP 1650FSL 2310FEL EDDY COUNTY, NM 12. CHECK THE APPROPRIATE BOX(ES) TO INDICATE NATURE OF NOTICE, REPORT, OR OTHER DATA TYPE OF SUBMISSION TYPE OF ACTION □ Acidize □ Deepen ☐ Production (Start/Resume) ■ Water Shut-Off Notice of Intent ☐ Alter Casing ☐ Hydraulic Fracturing □ Reclamation ■ Well Integrity ☐ Subsequent Report □ Casing Repair ■ New Construction Recomplete □ Other ☐ Final Abandonment Notice ☐ Change Plans □ Plug and Abandon ☐ Temporarily Abandon Convert to Injection ☐ Plug Back ■ Water Disposal 13. Describe Proposed or Completed Operation: Clearly state all pertinent details, including estimated starting date of any proposed work and approximate duration thereof. If the proposal is to deepen directionally or recomplete horizontally, give subsurface locations and measured and true vertical depths of all pertinent markers and zones Attach the Bond under which the work will be performed or provide the Bond No. on file with BLM/BIA. Required subsequent reports must be filed within 30 days following completion of the involved operations. If the operation results in a multiple completion or recompletion in a new interval, a Form 3160-4 must be filed once testing has been completed. Final Abandonment Notices must be filed only after all requirements, including reclamation, have been completed and the operator has determined that the site is ready for final inspection. COG Operating LLC, respectfully requests to recomplete to the San Andres as follows: MCINTYRE A West #13 RECEIVED We are going to set a CIBP at 4,372? (50? above the YESO perfs) w/ 40? of CMT on top of the plug to have our PBTD @ 4,332?. We plan to have our top perfs from 3,230? ? 3,633? and bottom perfs from 3,673?-4,030?. Ideally, we like to have 200?-300? of rathole below our bottom perfs to give our bottom hole assembly room and prevent tubing from getting stuck with sand. In addition to having 'APR 1 9 2018 desired rathole space, this gives COG the option to re-enter the Glorietta/Yeso formation at a Accepted for record NMOCD SEE ATTACHED FOR **Equipment Pull Procedure** CONDITIONS OF ? MIRU WSU, NU BOP ? Unset pump and POOH with rod and tog 14. I hereby certify that the foregoing is true and correct Electronic Submission #411713 verified by the BLM Well Information System
For COG OPERATING LLC, sent to the Carlsbad
Committed to AFMSS for processing by JENNIFER SANCHEZ on #4/16/2018 () Name (Printed/Typed) KANICIA CASTILLO PREPARER (Electronic Submission) Signature 04/16/2018 THIS SPACE FOR FEDERAL OR STATE OFFICE USE Approved By Title BUREAU OF Conditions of approval, if any, are attached. Approval of this notice does not warrant or certify that the applicant holds legal or equitable title to those rights in the subject lease which would entitle the applicant to conduct operations thereon

Title 18 U.S.C. Section 1001 and Title 43 U.S.C. Section 1212, make it a crime for any person knowingly and willfully to make to any department or agency of the United States any false, fictitious or fraudulent statements or representations as to any matter within/its jurisdiction.

(Instructions on page 2)

** OPERATOR-SUBMITTED ** OPERATOR-SUBMITTED ** OPERATOR-SUBMITTED

Office

Additional data for EC transaction #411713 that would not fit on the form

32. Additional remarks, continued

? PU scraper and scrape down to 4,423? ? RU Wireline

? No Williams
? Make gauge ring/ junk basket run
? Set CIBP @ 4,372?
? Wireline truck dump 40? Class C cement of top of CIBP
? Tag cement plug to verify depth of 4,332?
? Pull up 4? to circulate hole clean with fresh water, and displace w/ 2% KCL and 1% packer corrosion inhibitor.

? Test Casing to 4,300 psi and report back to engineering if the pressure holds. ? Dump bail acid in the perf interval

? RIH w/ perforating guns and perforate San Andres Zone from 3,673?-4,030?, w/ 3 spf, 120? phasing,

54 holes

? NU 5K frac valve

? Secure wellbore ? RDMO WSU

Tentative Recompletion Procedure

? RU Elite Well Services Frac Crew ? Acidize w/ 3,000 gals of 15% HCl. ? SW Frac zone w/ 375,000 # of sand ? Record ISIP and FG, Get 5, 10, 15 min SIP

? Record ISIP and FG, Get 5, 10, 15 min SIP
? Rig up Wireline
? RiH w/ WL and set Composite Plug @ 3,653?
? Perforate San Andres Zone from 3,230?-3,633?, w/ 3 spf, 120? phasing, 54 holes
? Acidize w/ 3,000 gals of 15% HCI
? SW Frac zone w/ 375,000 # of sand
? Record ISIP and FG, Get 5, 10, 15 min SIP
? RDMO Elite

Please see attachment for full procedure.

MCINTYRE A West #13

We are going to set a CIBP at 4,372' (50' above the YESO perfs) w/ 40' of CMT on top of the plug to have our PBTD @ 4,332'. We plan to have our top perfs from 3,230' – 3,633' and bottom perfs from 3,673'-4,030'. Ideally, we like to have 200'-300' of rathole below our bottom perfs to give our bottom hole assembly room and prevent tubing from getting stuck with sand. In addition to having desired rathole space, this gives COG the option to re-enter the Glorietta/Yeso formation at a later time.

Equipment Pull Procedure

- MIRU WSU, NU BOP
- Unset pump and POOH with rod and tbg
- PU scraper and scrape down to 4,423'
- RU Wireline
- Make gauge ring/junk basket run
- Wireline truck dump 40' Class C cement of top of CIBP
- Pull up 4' to circulate hole clean with fresh water, and displace w/ 2% KCL and 1% packer corrosion inhibitor.
- Test Casing to 4,300 psi and report back to engineering if the pressure holds.
- Dump bail acid in the perf interval
- RIH w/ perforating guns and perforate San Andres Zone from phasing, 54 holes
- NU 5K frac valve
- Secure wellbore
- RDMO WSU

Tentative Recompletion Procedure

- RU Elite Well Services Frac Crew
- Acidize w/ 3,000 gals of 15% HCl.
- SW Frac zone w/ 375,000 # of sand
- Record ISIP and FG, Get 5, 10, 15 min SIP
- Rig up Wireline

Perforate San Andres Zone from

, w/ 3 spf, 120° phasing, 54 holes

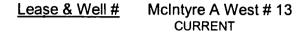
- Acidize w/ 3,000 gals of 15% HCI
- SW Frac zone w/ 375,000 # of sand
- Record ISIP and FG, Get 5, 10, 15 min SIP
- RDMO Elite

Return to Production Procedure

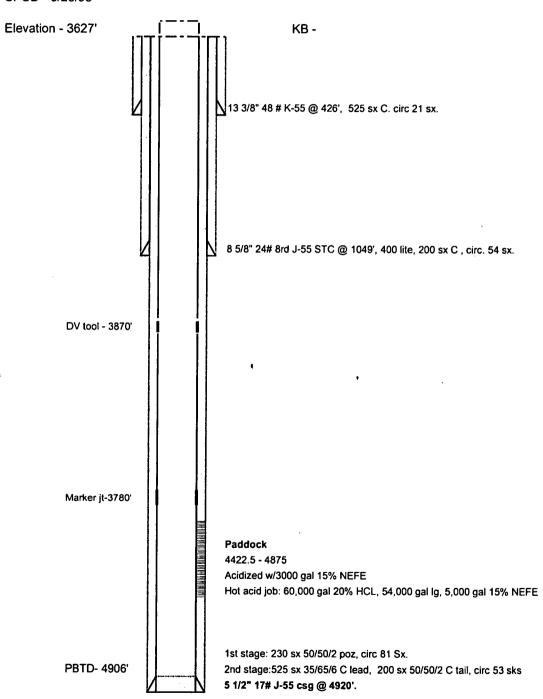
- MIRU WSU
- RIH with bit and bailer to drill out composite plug
- Clean out fill to new
- RIH with production tubing as follows:
 - o (96) jts 2-7/8" J55 6.5# tbg
 - o (1) 2' marker joint

- o (2) jts 2-7/8" J55 6.5# tbg
- o TAC @3,217'
- o (26) jts 2-7/8" J55 6.5# tbg
- o SN @ 4,032'
- o (1) 20' MSMA
- o EOT @ 4,052'
- ND BOP, set TAC, flange up WH
- RIH w/ rod design as follows:
 - o (1) 26' x 1-1/2" SMPR
 - o (154) 3/4" D rods
 - o (7) 1-5/8" K bars
 - o (1) 25-150 RHBC-20' Pump
- Messas recoses seconomy reals as passable and pull the next from fave many
- MERSE /ACCOMPT WINDS TO WAS SAW
- - o If crank rotation is not CCW, please make sure it is CCW
- Hang on, load tubing and note pump action and alignment
- Clean location
- Update rod and tubing detail in Well View
- All charges will hit recompletion AFE (800/500) code
- PWOP and contact Robby Miller before turning on
- RDMO, TOTP

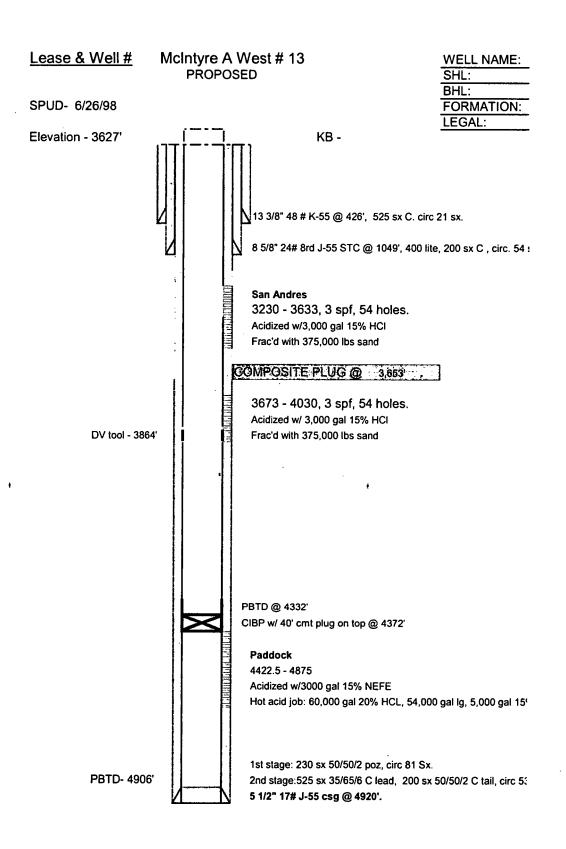
COG Operating LLC



SPUD- 6/26/98



COG Operating LLC



<u>District I</u>
1625 N. French Dr., Hobbs, NM 88240
<u>District II</u>
1301 W. Grand Avenue, Artesia, NM 88210

1000 Rio Brazos Rd., Aztec, NM 87410

⁴ Property Code

District III

State of New Mexico
Energy, Minerals & Natural Resources Department
OIL CONSERVATION DIVISION
1220 South St. Francis Dr.

Form C-102 Revised June 10, 2003 Submit to Appropriate District Office State Lease - 4 Copies

Fee Lease - 3 Copies

⁶ Well Number

<u>District IV</u> 1220 S. St. Francis Dr., Santa Fe, NM 87505

> ¹ API Number 30-015-30293

Santa Fe, NM 87505

⁵ Property Name

² Pool Code

28509

WELL LOCATION AND ACREAGE DEDICATION PLAT

³ Pool Name

Grayburg Jackson; SR-Q-G-SA

| 302522 | j | McIntyre A West | | | | | | | | 13 | |
|-----------------|------------|-----------------|-----------------------------|---|----------------|---------------|------------------|--------------------------------|--|----------------------------------|--|
| OGRID N | · | | | | | | | ⁹ Elevation 3627 | | | |
| 229137 | | | | COG OPERATING LLC | | | | | | <u> </u> | |
| 1 | | | | | | 10 Surface | Location | <u> </u> | ···· | | |
| L or lot no. | Section | Townsh | . 1 | Lot | t Idn | Feet from the | North/South line | Feet from the | East/West line | County | |
| J | 20 | 17S | 30E | | | 1650 | South | 2310 | East | Eddy | |
| | | | 11 Bo | ottom | Hole | Location I | f Different Fron | n Surface | | | |
| L or lot no. | Section | Township | | Lot | t Idn | Feet from the | North/South line | Feet from the | East/West line | County | |
| Dedicated Acres | 13 Joint o | r Infill | ¹⁴ Consolidation | Code | 15 Order | r No. | | | | | |
| 40 | 1 | | | | | | | | | | |
| | | | | | | , | APPROVED BY | ¹⁷ OPI | ERATOR CER | TIFICATION tion contained herein | |
| | | 1 | | | | | | I hereby ce | ertify that the information | tion contained herein | |
| | | 1 | | | | | | is true and | complete to the best | of my knowledge and | |
| | | | | | | | | belief. | | | |
| | | | | | | | | K | سے نیـ | | |
| | | | • | - | | • | <u> </u> | Signature | - | • | |
| | | | | _ | | · · | | | Kanicia Castillo | | |
| | | | | 1 | | | | Printed Name | : | | |
| | | | | | | | | Title and E-m | Regulatory Ana | lyst | |
| | | | | | | | | This and L-II | | • | |
| | | | | . | | | | Date | 04/16/1 | 8 | |
| | | | | | | | | | | | |
| | | - | | | | | | 11 | VEYOR CERT | | |
| | | | | E | | 1 | | - 11 | rtify that the well loca otted from field notes | | |
| | | | | | | | · | H | ottea from fteta notes e or under my supervi | | |
| • | | | | | | | 2310' | li . | e and correct to the b | | |
| • | | 1 | | E | 0 ◀ | | | → | | | |
| | | | | | - | | | Date of Surv | ey | | |

Ruf 5-4-18-

Signature and Seal of Professional Surveyor:

Certificate Number

<u>District I</u> 1625 N. French Dr., Hobbs, NM 88240 <u>District II</u>

1301 W. Grand Avenue, Artesia, NM 88210

<u>District III</u>

1000 Rio Brazos Rd., Aztec, NM 87410 <u>District IV</u>

1220 S. St. Francis Dr., Santa Fe, NM 87505

State of New Mexico

Energy, Minerals & Natural Resources Department OIL CONSERVATION DIVISION

1220 South St. Francis Dr. Santa Fe, NM 87505

Form C-102 Revised June 10, 2003

Submit to Appropriate District Office

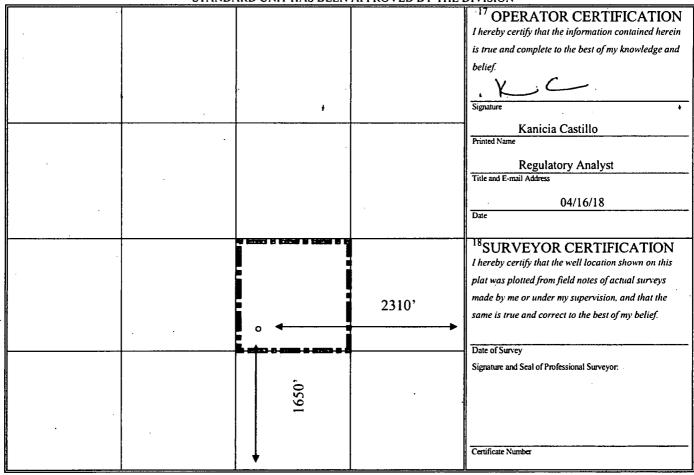
State Lease - 4 Copies

Fee Lease - 3 Copies

☐ AMENDED REPORT

| API Number | | | | ² Pool Code | | ³ Pool Name | | | | |
|-----------------------------------|------------|-----------------|---|---------------------------------|---------------------------|------------------------|---------------|---------------------------------------|--------------------------------|--|
| 30- | 93 | | 96718 | 1 | Loco Hills; Glorieta Yeso | | | | | |
| ⁴ Property (302522 | | | ⁵ Property Name McIntyre A West | | | | | Well Number | | |
| OGRID : 229137 | | | | Operator Name COG OPERATING LLC | | | | | ⁹ Elevation 3627 | |
| | | | | | 10 Surface | Location | | · · · · · · · · · · · · · · · · · · · | | |
| UL or lot no. | Section | Township | Range | Lot Idn | Feet from the | North/South line | Feet from the | East/West line | County | |
| J | 2.0 | 17S | 17S 30E | | 1650 | South | 2310 E | East | Eddy | |
| | | | ¹¹ Bo | ttom Hol | e Location I | Different From | n Surface | • | | |
| UL or lot no. | Section | Township | Range | Lot Idn | Feet from the | North/South line | Feet from the | East/West line | County | |
| 12 Dedicated Acres 40 | 13 Joint o | r Infill 14 C | onsolidation | Code 15 Ore | der No. | <u> </u> | | | | |

NO ALLOWABLE WILL BE ASSIGNED TO THIS COMPLETION UNTIL ALL INTERESTS HAVE BEEN CONSOLIDATED OR A NON-STANDARD UNIT HAS BEEN APPROVED BY THE DIVISION



Mcintyre A West 13 30-015-30293 COG Operating LLC April 17, 2018 Conditions of Approval

Work to be completed by July 17, 2018.

1. Operator shall place a CIBP at 4,372' and place 40' Class C Cement on top of the CIBP. WOC and TAG.

Note: At a later date, operator will need to add 110' of cement to the CIBP to properly seal the Glorietta Formation.

- 2. Must conduct a casing integrity test before perforating and fracturing. Submit results to BLM. The CIT is to be performed on the production casing to max treating pressure. Notify BLM if test fails.
- 3. Before casing or a liner is added or replaced, prior BLM approval of the design is required. Use notice of intent Form 3160-5.
- 4. Surface disturbance beyond the originally approved pad must have prior approval.
- •5. Closed loop system required.
- 6. All waste (i.e. drilling fluids, trash, salts, chemicals, sewage, gray water, etc.) created as a result of work over operations shall be safely contained and disposed of properly at a waste disposal facility. No waste material or fluid shall be disposed of on the well location or surrounding area. Porto-johns and trash containers will be on-location during fracturing operations or any other crew-intensive operations.
- 7. Operator to have H2S monitoring equipment on location.
- 8. A minimum of a 2000 (2M) BOP to be used. All blowout preventer (BOP) and related equipment (BOPE) shall comply with reasonable well control requirements. A two ram system with a blind ram and a pipe ram designed for the size of the work string shall be adequate. Tapered work strings will require an additional pipe ram. The manifold shall comply with Onshore Oil and Gas Order #2 Attachment I (2M Diagrams of Choke Manifold Equipment). The accumulator system shall have an immediately available power source to close the rams and retain 200 psi above pre-charge. The pre-charge test shall follow requirements in Onshore Order #2.

- 9. Subsequent sundry required detailing work done and completion report for the formation. Operator to include new well plat and well bore schematic of current well condition when work is complete.
- 10. See attached for general requirements.

JAM 041718

BUREAU OF LAND MANAGEMENT Carlsbad Field Office 620 East Greene Street Carlsbad, New Mexico 88220 575-234-5972

General Requirements for Plug Backs

Failure to comply with the following Conditions of Approval may result in a Notice of Incidents of Noncompliance (INC) in accordance with 43 CFR 3163.1.

1. Plugging operations shall commence within **ninety (90)** days from this approval.

If you are unable to plug back the well by the 90th day provide this office, prior to the 90th day, with the reason for not meeting the deadline and a date when we can expect the well to be plugged back. Failure to do so will result in enforcement action.

- 2. <u>Notification:</u> Contact the appropriate BLM office at least 24 hours prior to the commencing of any plug back operations. For wells in Eddy County, call 575-361-2822.
- 3. <u>Blowout Preventers</u>: A blowout preventer (BOP), as appropriate, shall be installed before commencing any plugging operation. The BOP must be installed and maintained as per API and manufacturer recommendations. The minimum BOP requirement is a 2M system for a well not deeper than 9,090 feet; a 3M system for a well not deeper than 13,636 feet; and a 5M system for a well not deeper than 22,727 feet.
- 4. <u>Mud Requirement:</u> Mud shall be placed between all plugs. Minimum consistency of plugging mud shall be obtained by mixing at the rate of 25 sacks (50 pounds each) of gel per 100 barrels of **brine** water. Minimum nine (9) pounds per gallon.
- 5. <u>Cement Requirement</u>: Sufficient cement shall be used to bring any required plug to the specified depth and length. Any given cement voluntes on the proposed plugging procedure are merely estimates and are not final. Unless specific approval is received, no plug except the surface plug shall be less than 25 sacks of cement. Any plug that requires a tag will have a minimum WOC time of 4 hours.

In lieu of a cement plug across perforations in a cased hole (not for any other plugs), a bridge plug set within 50 feet to 100 feet above the perforations shall be capped with 25 sacks of cement. Before pumping cement on top of CIBP, tag will be required to verify depth. Based on depth, a tag of the cement may be deemed necessary.

Unless otherwise specified in the approved procedure, the cement plug shall consist of either Neat Class "C", for up to 7,500 feet of depth or Neat Class "H", for deeper than 7,500 feet plugs.

- 6. <u>Subsequent Plug back Reporting:</u> Within 30 days after plug back work is completed, file one original and three copies of the Subsequent Report, Form 3160-5 to BLM. The report should give in detail the manner in which the plug back work was carried out, the extent (by depths) of cement plugs placed, and the size and location (by depths) of casing left in the well. <u>Show date work was completed.</u>
- 7. <u>Trash:</u> All trash, junk and other waste material shall be contained in trash cages or bins to prevent scattering and will be removed and deposited in an approved sanitary landfill. Burial on site is not permitted.