Form 3160-5 (June 2015)

UNITED STATES DEPARTMENT OF THE INTER

FORM APPROVED OMB NO. 1004-0137 Expires: January 31, 2018

	LApires, Ja
5.	Lease Serial No.
	NMNM22080

SUNDRY	5. Lease Serial No. NMNM22080					
Do not use thi abandoned wel	6. If Indian, Allottee or Tribe Name					
SUBMIT IN 1	7. If Unit or CA/Agreement, Name and/or No.					
1. Type of Well	<u></u>	8. Well Name and No. TOMB RAIDER 1-12 FED 234H				
② Oil Well ☐ Gas Well ☐ Oth 2. Name of Operator	9. API Well No.					
DEVON ÉNERGY PRODUCT		30-015-44593-00-X1				
3a. Address 333 WEST SHERIDAN AVEN OKLAHOMA, OK 73102	3b. Phone No. (include area code) Ph: 575-748-1819			10. Field and Pool or Exploratory Area LIVINGSTON RIDGE		
4. Location of Well (Footage, Sec., T	1)	11. Count			unty or Parish, State	
Sec 1 T23S R31E 360FNL 10 32.340717 N Lat, 103.731506			EDDY COUNTY, NM			
12. CHECK THE AI	PPROPRIATE BOX(ES)	TO INDICA	ΓE NATURE O	F NOTICE,	REPORT, OR OT	HER DATA
TYPE OF SUBMISSION	TYPE OF SUBMISSION TYPE OF ACTIO					
☑ Notice of Intent	☐ Acidize	Deep	pen	☐ Product	ion (Start/Resume)	■ Water Shut-Off
_	☐ Alter Casing	☐ Hydi	raulic Fracturing	☐ Reclam	ation	■ Well Integrity
☐ Subsequent Report	□ Casing Repair	_	Construction	☐ Recomp	plete	
☐ Final Abandonment Notice	- •		and Abandon		lemporarily Abandon	
13. Describe Proposed or Completed Op	☐ Convert to Injection			☐ Water I		
If the proposal is to deepen direction: Attach the Bond under which the wo following completion of the involved testing has been completed. Final Al determined that the site is ready for f Devon is requesting approval permitted to 8" (eight inch). Route will not change, route w	rk will be performed or provid l operations. If the operation ro bandonment Notices must be fi inal inspection. to change the flowline ar	e the Bond No. on esults in a multiple led only after all rand gas lift line f	file with BLM/BIA completion or reco requirements, includ	Required submpletion in a ing reclamation chipself.	bsequent reports must b new interval, a Form 31 n. have been completed	e filed within 30 days 60-4 must be filed once
718H and remains in approve	d flow line corridor for To	dd Apache Mi	OP1.	20411, 00411	, 02017 0110	RECEIVED
					•	AUG 1 7 2018
						CT II-ARTESIA O.C.D.
VRS 18 8-6-2	POIR USF F	xisting	COA'S			
14. I hereby certify that the foregoing is	true and correct. Electronic Submission a For DEVON ENERG	428821 verifie	d by the BLM Wel	II Information	n System	
Con	nmitted to AFMSS for pro	essing by PRI	SCILLA PEREZ of	n 07/27/2018	(18PP2363SE)	
Name (Printed/Typed) ROGER L		Title FIELD LANDMAN				
Signature (Electronic	Date 07/26/2	018				
· · · · · · · · · · · · · · · · · · ·	THIŞ SPACE F	OR FEDERA	L OR STATE	OFFICE U	SE	
Approved By	late	Title 1-6/	V - 1	LEN	08/14/21 Date	
Conditions of approval, if any face attached entify that the applicant holds legal or equivilent would entitle the applicant to conditions.	Office G	A C				

Title 18 U.S.C. Section 1001 and Title 43 U.S.C. Section 1212, make it a crime for any person knowingly and willfully to make to any department or agency of the United States any false, fictitious or fraudulent statements or representations as to any matter within its jurisdiction.

FLOWLINE PLAT

FOUR-8" POLY FLOWLINES AND ONE-8" GAS LIFT LINE BURIED IN THE SAME TRENCH FROM TOMB RAIDER 1-12 FEDERAL COM 718H, 528H, 334H, & 234H TO TODD-APACHE 1-1 CTB 3

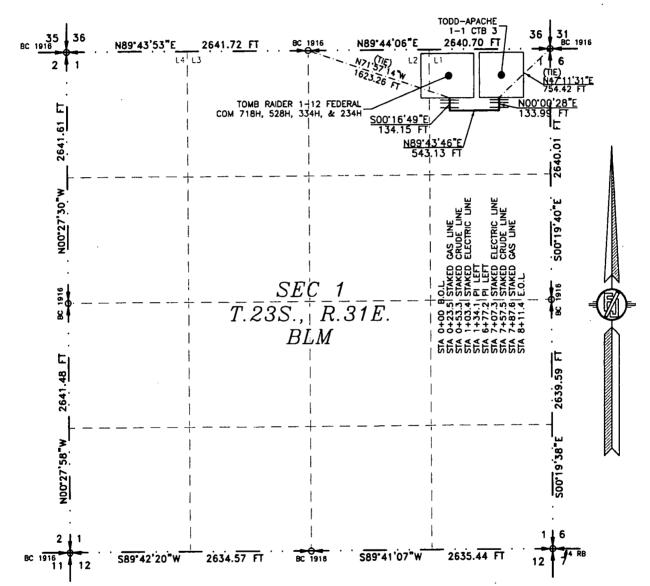
DEVON ENERGY PRODUCTION COMPANY, L.P.

CENTERLINE SURVEY OF A PIPELINE CROSSING

SECTION 1, TOWNSHIP 23 SOUTH, RANGE 31 EAST, N.M.P.M.

EDDY COUNTY, STATE OF NEW MEXICO

JANUARY 23, 2018



SEE NEXT SHEET (2-4) FOR DESCRIPTION



GENERAL NOTES

1.) THE INTENT OF THIS ROUTE SURVEY IS TO ACQUIRE AN EASEMENT.

2.) BASIS OF BEARING AND DISTANCE IS NMSP EAST (NAD83) MODIFIED TO SURFACE COORDINATES. NAD 83 (FEET) AND NAVD 88 (FEET) COORDINATE SYSTEMS USED IN THE SURVEY.

SHEET: 1-4

SURVEYOR CERTIFICATE

I, FILMON F. JARAMILLO, A NEW MEXICO PROFESSIONAL SURVEYOR NO. 12797, HEREBY CERTIFY THAT I HAVE CONDUCTED AND AM RESPONSIBLE FOR THIS SURVEY, THAT THIS SURVEY IS TRUE AND CORRECT TO THE BEST OF MY KNOWLEDGE AND BELIEF, AND THAT THIS SURVEY AND PLAT MEET THE MINIMUM STANDARDS FOR LAND SURVEYING IN THE STATE OF NEW MEXICO.

IN WITNESS WHEREOF, THIS CERTIFICATE IS EXECUTED AT CARLSBAD,

NEW MEXICO, THIS DAY OF JANUARY 20

MADRON SURVEYING, INC. 301 SOUTH CANAL CARLSBAD, NEW MEXICO 88220 Phone (575) 234-3341

SURVEY NO. 5363A

MADRON SURVEYING, INCO (575) 234-3341 CARLSBAD, NEW MEXICO

FLOWLINE PLAT

FOUR-4" POLY FLOWLINES AND ONE-6" CAS LIFT LINE BURIED IN THE SAME TRENCH FROM TOMB RAIDER 1-12 FEDERAL COM 718H, 528H, 334H, & 234H TO TODD-APACHE 1-1 CTB 3

DEVON ENERGY PRODUCTION COMPANY, L.P. CENTERLINE SURVEY OF A PIPELINE CROSSING SECTION 1, TOWNSHIP 23 SOUTH, RANGE 31 EAST, N.M.P.M. EDDY COUNTY, STATE OF NEW MEXICO JANUARY 23, 2018

DESCRIPTION

A STRIP OF LAND 30 FEET WIDE CROSSING BUREAU OF LAND MANAGEMENT LAND IN SECTION 1, TOWNSHIP 23 SOUTH, RANGE 31 EAST, N.M.P.M., EDDY COUNTY, STATE OF NEW MEXICO AND BEING 15 FEET EACH SIDE OF THE FOLLOWING DESCRIBED CENTERLINE SURVEY:

BEGINNING AT A POINT WITHIN LOT 1 OF SAID SECTION 1, TOWNSHIP 23 SOUTH, RANGE 31 EAST, N.M.P.M., WHENCE THE NORTH QUARTER CORNER OF SAID SECTION 1, TOWNSHIP 23 SOUTH, RANGE 31 EAST, N.M.P.M. BEARS N71" 57'14"W, A DISTANCE OF 1623.26 FEET;

THENCE S00'16'49"E A DISTANCE OF 134.15 FEET TO AN ANGLE POINT OF THE LINE HEREIN DESCRIBED; THENCE N89'43'46"E A DISTANCE OF 543.13 FEET TO AN ANGLE POINT OF THE LINE HEREIN DESCRIBED; THENCE NOO'00'28"E A DISTANCE OF 133.99 FEET THE TERMINUS OF THIS CENTERLINE SURVEY, WHENCE THE NORTHEAST CORNER OF SAID SECTION 1, TOWNSHIP 23 SOUTH, RANGE 31 EAST, N.M.P.M. BEARS N47"11"31"E, A DISTANCE OF 754.42 FEET;

SAID STRIP OF LAND BEING 811.27 FEET OR 49.17 RODS IN LENGTH, CONTAINING 0.559 ACRES MORE OR LESS AND BEING ALLOCATED BY FORTIES AS FOLLOWS:

811.27 L.F. 49.17 RODS 0.559 ACRES

SURVEYOR CERTIFICATE

GENERAL NOTES 1.) THE INTENT OF THIS ROUTE SURVEY IS TO ACQUIRE AN EASEMENT.

2.) BASIS OF BEARING AND DISTANCE IS NMSP EAST (NAD83) MODIFIED TO SURFACE COORDINATES. NAD 83 (FEET) AND NAVD 88 (FEET) COORDINATE SYSTEMS USED IN THE SURVEY.

SHEET: 2-4

I, FILIMON F. JARAMILLO, A NEW MEXICO PROFESSIONAL SURVEYOR NO. 12797, HEREBY CERTIFY THAT I HAVE CONDUCTED AND AM RESPONSIBLE FOR THIS SURVEY, THAT THIS SURVEY IS TRUE AND CORRECT TO THE BEST OF MY KNOWLEDGE AND BELIEF, AND THAT THIS SURVEY AND PLAT MEET THE MINIMUM STANDARDS FOR LAND SURVEYING IN THE STATE OF NEW MEXICO.

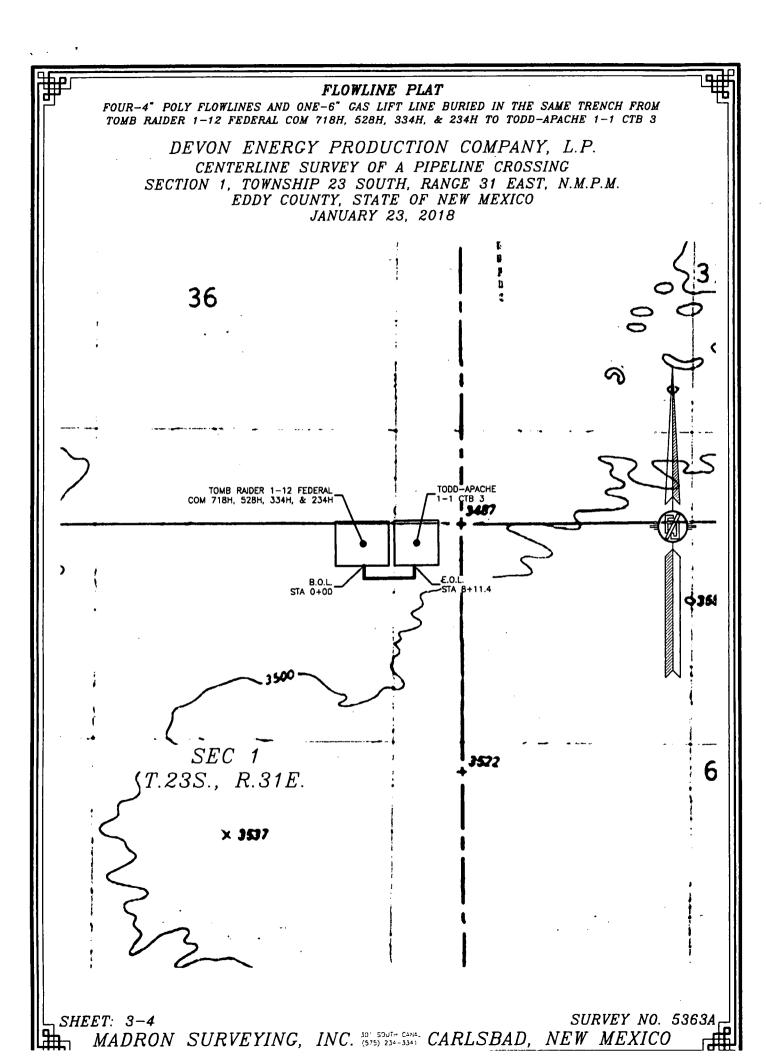
IN WITNESS WHEREOF, THIS CERTIFICATE IS PRECUTED AT CARLSBAD,

NEW MEXICO, THIS

ADRON SURVEYING, INC. 301 SOUTH CANAL CARLSBAD, NEW MEXICO 88220

Phone (575) 234-3341

JARAMILO PELS SURVEY NO. 5363A MADRON SURVEYING, INC. (575) 234-334; CARLSBAD, NEW MEXICO



FLOWLINE PLAT


FOUR-4" POLY FLOWLINES AND ONE-6" GAS LIFT LINE BURIED IN THE SAME TRENCH FROM TOMB RAIDER 1-12 FEDERAL COM 718H, 528H, 334H, & 234H TO TODD-APACHE 1-1 CTB 3

DEVON ENERGY PRODUCTION COMPANY, L.P.

CENTERLINE SURVEY OF A PIPELINE CROSSING
SECTION 1, TOWNSHIP 23 SOUTH, RANGE 31 EAST, N.M.P.M.

EDDY COUNTY, STATE OF NEW MEXICO

JANUARY 23, 2018



SHEET: 4-4
SURVEY NO. 5363A
MADRON SURVEYING, INC. 501 SOUTH CANAL CARLSBAD, NEW MEXICO