<u>District I</u> 1625 N. French Dr., Hobbs, NM 88240 Phone: (575) 393-6161 Fax: (575) 393-0720 District II

811 S. First St., Artesia, NM 88210 Phone: (575) 748-1283 Fax: (575) 748-9720

District III 1000 Rio Brazos Road, Aztec, NM 87410 Phone: (505) 334-6178 Fax: (505) 334-6170

District IV 1220 S. St. Francis Dr., Santa Fe, NM 87505 DISTRICTII-ARTESIAO.C.D. Phone: (505) 476-3460 Fax: (505) 476-3462

State of New Mexico

Energy, Minerals & Natural Resources Department

9 2019 OIL CONSERVATION DIVISION 1220 South St. Francis Dr. Santa Fe, NM 87505

FORM C-102 Revised August 1, 2011

Submit one copy to appropriate **District Office** 

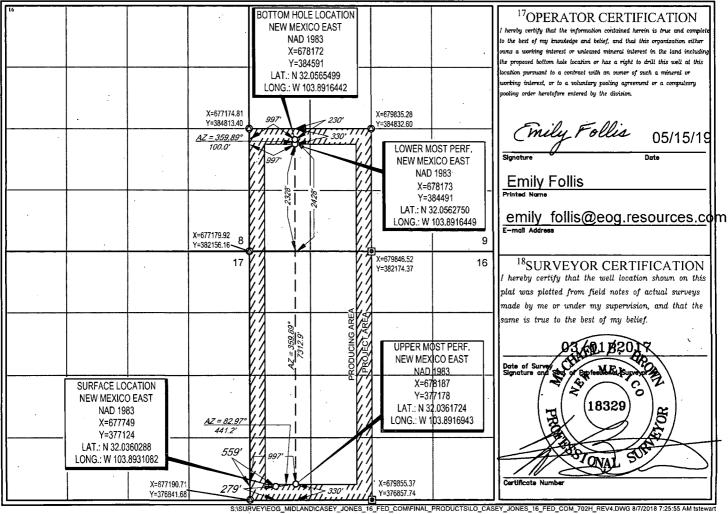
AMENDED REPORT

WELL LOCATION AND ACREAGE DEDICATION PLAT

30-015-44699			<sup>3</sup> Pool Code 98220				PURPLE SAGE; WOLFCAMP (GAS)							
	<sup>4</sup> Property Code 320798				Well Number #702H									
	70GRID No. 7377				<sup>9</sup> Elevation <b>3033</b>									
	<sup>10</sup> Surface Location													
	UL or lot no.	Section	Township	Range	Lot Idn	Feet from	the North/South li	ne Feet from the	East/West	line County				
	M	16	26-S	30-E	_	279'	SOUTH	559'	WEST	EDDY				

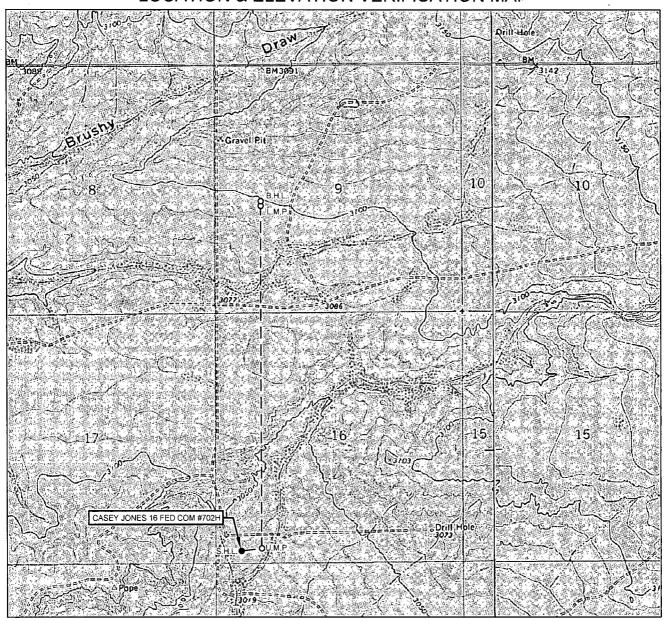
UL or lot no.	Section 9	Township 26-S	30-E	Lot Idn	Feet from the 2428'	North/South line	Feet from the 997'	East/West line	County EDDY .
12Dedicated Acres 480.00	<sup>13</sup> Joint or l	nfill <sup>14</sup> Co	ensolidation Cod	de <sup>15</sup> Ord	er No.				

No allowable will be assigned to this completion until all interests have been consolidated or a non-standard unit has been approved by the division.



Rul 8-23-19

### LOCATION & ELEVATION VERIFICATION MAP



## Seog resources, inc.

LEASE NAME & WELL NO.: CASEY JONES 16 FED COM #702H

 SECTION
 16
 TWP
 26-S
 RGE
 30-E
 SURVEY
 N.M.P.M.

 COUNTY
 EDDY
 STATE
 NM
 ELEVATION
 3033'

 DESCRIPTION
 279' FSL & 559' FWL

LATITUDE N 32.0360288 LONGITUDE W 103.8931082

SCALE: 1" = 2000'
0' 1000' 2000'

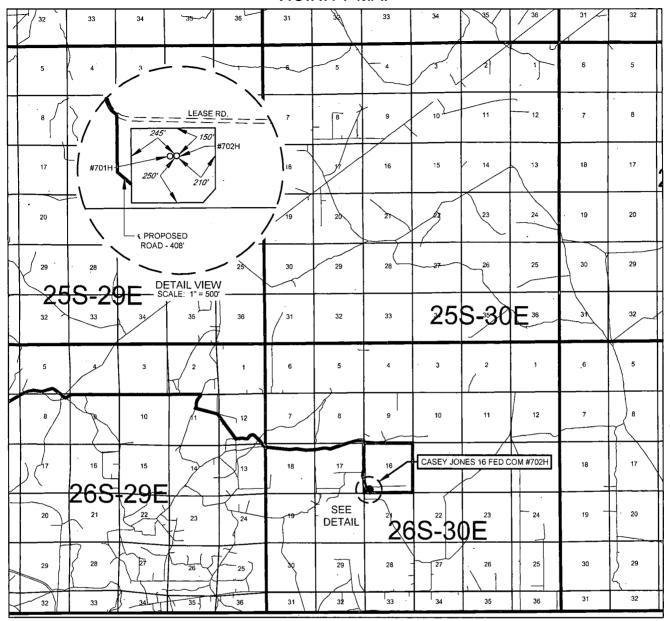
THIS EASEMENT/SERVITUDE LOCATION SHOWN HEREON HAS BEEN SURVEYED ON THE GROUND UNDER MY SUPERVISION AND PREPARED ACCORDING TO THE EVIDENCE FOUND AT THE TIME OF SURVEY, AND DATA PROVIDED BY EOG RESOURCES, INC. THIS CERTIFICATION IS MADE AND LIMITED TO THOSE PERSONS OR ENTITIES SHOWN ON THE FACE OF THIS PLAT AND IS NON-TRANSFERABLE. THIS SURVEY IS CERTIFIED FOR THIS TRANSACTION ONLY.

ALL BEARINGS, DISTANCES, AND COORDINATE VALUES CONTAINED HEREON ARE GRID BASED UPON THE NEW MEXICO COORDINATE SYSTEM OF 1983, EAST ZONE, U.S. SURVEY FEET.



1400 EVERMAN PARKWAY, Ste. 146 • FT. WORTH, TEXAS 76140
TELEPHONE: (817) 744-7512 • FAX (817) 744-7554
2903 NORTH BIG SPRING • MIDLAND, TEXAS 79705
TELEPHONE: (432) 682-1653 OR (800) 767-1653 • FAX (432) 682-1743
WWW.TOPOGRAPHIC.COM

### EXHIBIT 2 VICINITY MAP



# Seog resources, inc.

LEASE NAME & WELL NO.: CASEY JONES 16 FED COM #702H

 SECTION
 16
 TWP
 26-S
 RGE
 30-E
 SURVEY
 N.M.P.M.

 COUNTY
 EDDY
 STATE
 NM

 DESCRIPTION
 279 FSL & 559 FWL

#### **DISTANCE & DIRECTION**

FROM INT. OF US-285 & CR. 720, GO SOUTH ON US-285 ±12.6 MILES.

THENCE NORTHEAST (LEFT) ON WHITEHORN RD. ±4.1 MILES, THENCE

EAST (LEFT) ON PIPELINE RD. ±2.8 MILES, THENCE SOUTH (RIGHT) ON

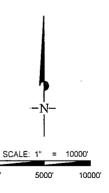
TARBRUSH RD. ±4.2 MILES, THENCE SOUTH (RIGHT) ON LEASE RD. ±1.0

MILES, THENCE CONTINUING ON A PROPOSED ACCESS ROAD ±408

FEET, TO A POINT ±250 FEET SOUTHWEST OF THE LOCATION.

THIS EASEMENT/SERVITUDE LOCATION SHOWN HEREON HAS BEEN SURVEYED ON THE GROUND UNDER MY SUPERVISION AND PREPARED ACCORDING TO THE EVIDENCE FOUND AT THE TIME OF SURVEY, AND DATA PROVIDED BY EGG RESOURCES, INC. THIS CERTIFICATION IS MADE AND LIMITED TO THOSE PERSONS OR ENTITIES SHOWN ON THE FACE OF THIS PLAT AND IS NON-TRANSFERABLE. THIS SURVEY IS CERTIFIED FOR THIS TRANSACTION ONLY.

ALL BEARINGS, DISTANCES, AND COORDINATE VALUES CONTAINED HEREON ARE GRID BASED UPON THE NEW MEXICO COORDINATE SYSTEM OF 1983, EAST ZONE, U.S. SURVEY FEET.






1400 EVERMAN PARKWAY, Ste. 146 · FT. WORTH, TEXAS 76140

TELEPHONE: (817) 744-7512 · FAX (817) 744-7554

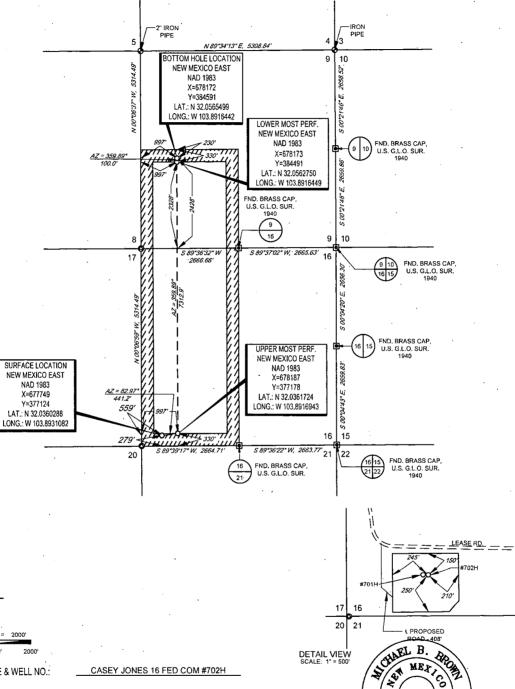
2903 NORTH BIG SPRING · MIDLAND, TEXAS 76705

TELEPHONE: (432) 682-1653 OR (800) 767-1653 · FAX (432) 682-1743

WWW.TOPOGRAPHIC.COM



SECTION 16, TOWNSHIP 26-S, RANGE 30-E, N.M.P.M. EDDY COUNTY, NEW MEXICO



LEASE NAME & WELL NO.:


SECTION 16 TWP 26-S 30-E \_\_ SURVEY \_\_\_N.M.P.M. EDDY STATE COUNTY. NM 279' FSL & 559' FWL DESCRIPTION

#### **DISTANCE & DIRECTION**

SCALE: 1" 1000'

FROM INT. OF US-285 & CR. 720. GO SOUTH ON US-285 ±12.6 MILES THENCE NORTHEAST (LEFT) ON WHITEHORN RD. ±4.1 MILES. THENCE EAST (LEFT) ON PIPELINE RD. ±2.8 MILES, THENCE SOUTH (RIGHT) ON TARBRUSH RD. ±4.2 MILES, THENCE SOUTH (RIGHT) ON LEASE RD. ±1.0 MILES, THENCE CONTINUING ON A PROPOSED ACCESS ROAD ±408 FEET, TO A POINT ±250 FEET SOUTHWEST OF THE LOCATION.

THIS EASEMENT/SERVITUDE LOCATION SHOWN HEREON HAS BEEN SURVEYED ON THE GROUND UNDER MY SUPERVISION AND PREPARED ACCORDING TO THE EVIDENCE FOUND AT THE TIME OF SURVEY, AND DATA PROVIDED BY EGG RESOURCES, INC. THIS CERTIFICATION IS MADE AND LIMITE TO THOSE PERSONS OR ENTITIES SHOWN ON THE FACE OF THIS PLAT AND IS NON-TRANSFERABLE THIS SURVEY IS CERTIFIED FOR THIS TRANSACTION ONLY.



18329



LOYALTY INNOVATION LEGACY

1400 EVERMAN PARKWAY, Stc. 146 - FT. WORTH, TEXAS 76140

TELEPHONE: (1817) 744-7512 - FAX (817) 744-755

2030 NORTH BIG SPRING: MIDIAND, TEXAS 78705

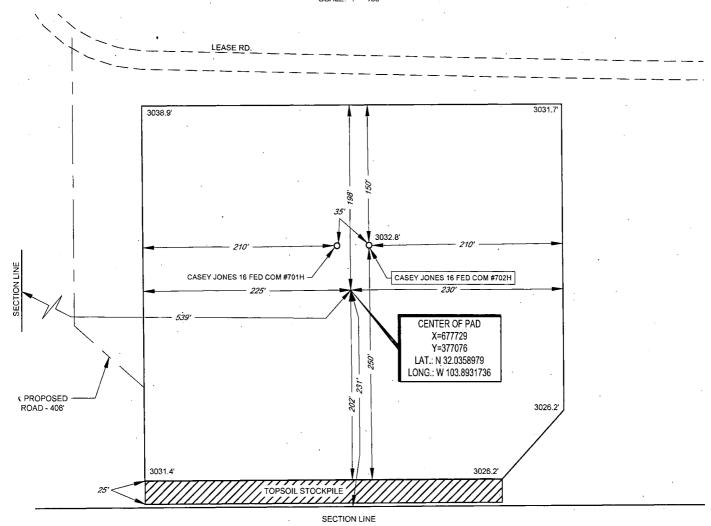
TELEPHONE: (432) 682-1653 OR (800) 757-1653 - FAX (432) 682-1743

WWW.TOPOGRAPHIC.COM



SECTION 16, TOWNSHIP 26-S, RANGE 30-E, N.M.P.M. EDDY COUNTY, NEW MEXICO

DETAIL VIEW SCALE: 1" = 100'



LEASE NAME & WELL NO.: \_\_\_\_\_CASEY JONES 16 FED COM #702H #702H LATITUDE \_\_\_\_ N 32.0360288 \_\_\_\_\_ #702H LONGITUDE \_\_\_\_ W 103.8931082

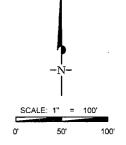
CENTER OF PAD IS 231' FSL & 539' FWL

LEGEND

= = = EXISTING ROAD

SECTION LINE

PROPOSED ROAD



ALL BEARINGS, DISTANCES, AND COORDINATE VALUES CONTAINED HEREON ARE GRID BASED UPON THE NEW MEXICO COORDINATE SYSTEM OF 1983, EAST ZONE, U.S. SURVEY FEET.

THIS PROPOSED PAD SITE LOCATION SHOWN HEREON HAS BEEN SURVEYED ON THE GROUND UNDER MY SUPERVISION AND PREPARED ACCORDING TO THE EVIDENCE FOUND AT THE TIME OF SURVEY, AND DATA PROVIDED BY EOG RESOURCES, INC. THIS CERTIFICATION IS MADE AND LIMITED TO THOSE PERSONS OR ENTITIES SHOWN ON THE FACE OF THIS PLAT AND IS NON-TRANSFERABLE. THIS SURVEY IS CERTIFIED FOR THIS TRANSACTION ONLY.

ORIGINAL DOCUMENT SIZE: 8.5" X 11"



1400 EVERMAN PARKWAY, Ste. 146 • FT. WORTH, TEXAS 76140

TELEPHONE: (817) 744-7512 • FAX (817) 744-7554

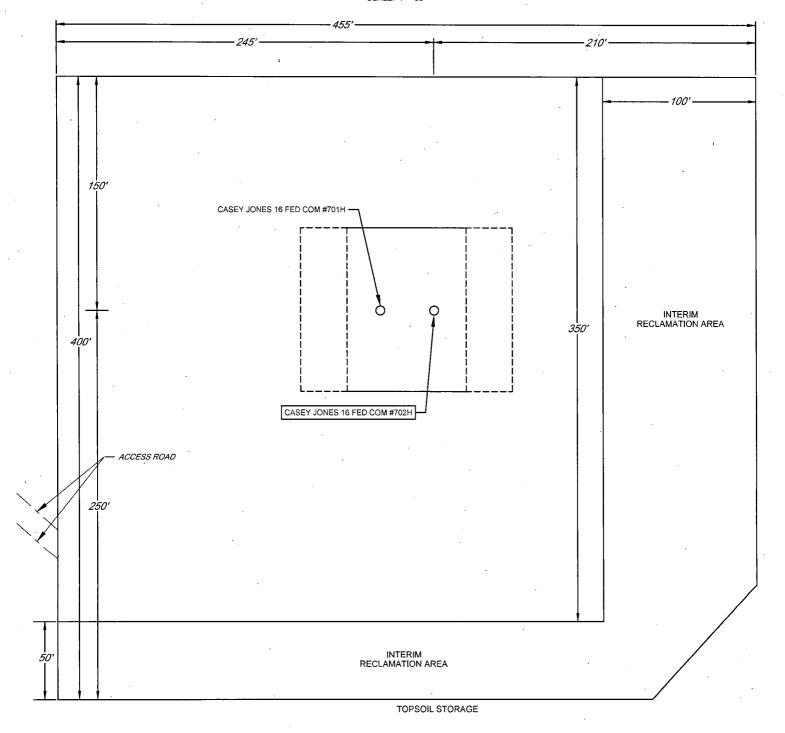
2803 NORTH BIG SPRING • MIDLAND, TEXAS 78705

TELEPHONE: (432) 682-1653 OR (800) 787-1653 • FAX (432) 682-1743

WWW.TOPOGRAPHIC.COM

## EXHIBIT 2C RECLAMATION AND FACILITY DIAGRAM - PRODUCTION FACILITIES DIAGRAM

SECTION 16, TOWNSHIP 26-S, RANGE 30-E, N.M.P.M. EDDY COUNTY, NEW MEXICO DETAIL VIEW SCALE: 1" = 60"

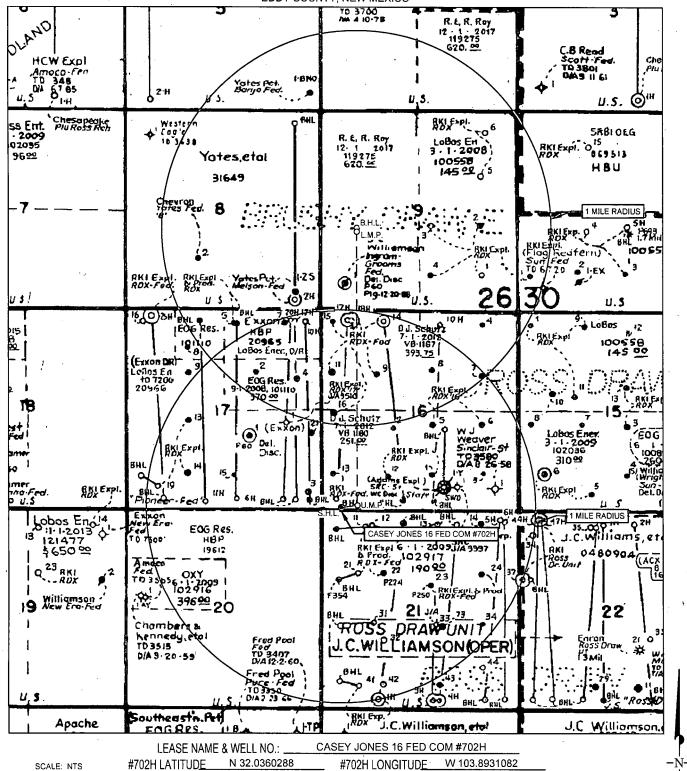


LEASE NAME & WELL NO.: \_\_CASEY JONES 16 FED COM #702H #702H LATITUDE N 32.0360288 #702H LONGITUDE W 103.8931082

#### **EXHIBIT 3**

Seog resources, inc.

SECTION 16, TOWNSHIP 26-S, RANGE 30-E, N.M.P.M. EDDY COUNTY, NEW MEXICO



ALL BEARINGS, DISTANCES, AND COORDINATE VALUES CONTAINED HEREON ARE GRID BASED UPON THE NEW MEXICO COORDINATE SYSTEM OF 1983, EAST ZONE, U.S. SURVEY FEET.

THIS EASEMENT/SERVITUDE LOCATION SHOWN HEREON HAS BEEN SURVEYED ON THE GROUND UNDER MY SUPERVISION AND PREPARED ACCORDING TO THE EVIDENCE FOUND AT THE TIME OF SURVEY, AND DATA PROVIDED BY EOG RESOURCES, INC. THIS CERTIFICATION IS MADE AND LIMITED TO THOSE PERSONS OR ENTITIES SHOWN ON THE FACE OF THIS PLAT AND IS NON-TRANSFERABLE. THIS SURVEY IS CERTIFIED FOR THIS TRANSACTION ONLY.



1400 EVERMAN PARKWAY, Ste. 146 • FT. WORTH, TEXAS 76140

TELEPHONE: (817) 744-7512 • FAX (817) 744-7554

2903 NORTH BIG SPRING • MIDLAND, TEXAS 79705

TELEPHONE: (432) 682-1653 OR (800) 767-1653 • FAX (432) 682-1743

WWW.TOPOGRAPHIC.COM