## UNITED STATES DEPARTMENT OF THE INTERIOR

ECE	WED	FORM APPROV OMB No. 1004-0

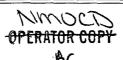
Form 3160-5 (August 2007) 137 2010 BUREAU OF LAND MANAGEMENT Çeasê Şerial No. SUNDRY NOTICES AND REPORTS ON WELLS mingfon! Do not use this form for proposals to drill or to re vlanageme... abandoned well. Use Form 3160-3 (APD) for such proposals SUBMIT IN TRIPLICATE - Other instructions on page 2 7. If Unit of CA/Agreement, Name and/or No. 1. Type of Well Oil Well Other 8. Well Name and No. X Gas Well Houck Com #2N 2. Name of Operator 9. API Well No. Burlington Resources Oil & Gas Company LP 30-045-35416 3a. Address 3b. Phone No. (include area code) 10. Field and Pool or Exploratory Area (505) 326-9700 Blanco MV/Basin DK PO Box 4289, Farmington, NM 87499 11. Country or Parish, State 4. Location of Well (Footage, Sec., T., R., M., or Survey Description) Unit E (SW/NW), 1518' FNL & 1115' FWL, Sec. 7, T29N, R10W Rio Arriba Surface **New Mexico Bottomhole** Unit D (NWNW), 710' FNL & 710' FWL, Sec. 7, T29N, R10W 12. CHECK THE APPROPRIATE BOX(ES) TO INDICATE NATURE OF NOTICE, REPORT OR OTHER DATA TYPE OF SUBMISSION TYPE OF ACTION X Notice of Intent Acidize Deepen Production (Start/Resume) Water Shut-Off Alter Casing Fracture Treat Reclamation Well Integrity New Construction Subsequent Report Casing Repair Recomplete Move location Change Plans Plug and Abandon Temporarily Abandon due to arch Final Abandonment Notice Convert to Injection Plug Back Water Disposal 13. Describe Proposed or Completed Operation: Clearly state all pertinent details, including estimated starting date of any proposed work and approximate duration thereof. If the proposal is to deepen directionally or recomplete horizontally, give subsurface locations and measured and true vertical depths of all pertinent markers and zones. Attach the bond under which the work will be performed or provide the Bond No. on file with BLM/BIA. Required subsequent reports must be filed within 30 days following completion of the involved operations. If the operation results in a multiple completion or recompletion in a new interval, a Form 3160-4 must be filed once Testing has been completed. Final Abandonment Notices must be filed only after all requirements, including reclamation, have been completed and the operator has determined that the site is ready for final inspection.) The subject well had to be repositioned to avoid arch found while constucting the well pad. As a result, this well's footages are slightly different. Please make note of the following changes: RCVD FEB 12'13 Surface: UL E (SWNW), 1505' FNL & 1090' FWL, Sec. 7, T29N, R10W, OIL CONS. DIV. Bottomhole: UL D (NWNW) - 710' FNL, & 710' FWL, Sec. 7, T29N, R10W

DIST. 3

The construction continued with Mike Flaniken's (BLM) approval since NEPA documents didn't need revised.

	•			
14. I hereby certify that the foregoing is true and correct. Name (Printed/Typed)  Patsy Clugston	Sr. Regulatory Specialist			
Signature Patry (lux)	1/31/2013 Date			
THIS SPACE FOR FEDE	RAL OR STATE OFFICE USE			
Approved by flaming	ENVIRONMENTAL PROTECTION TEAM LEAD Date 2/5/13			
Conditions of approval, if they, are attached. Approval of this notice does not warrant or cer that the applicant holds legal or equitable title to those rights in the subject lease which woul entitle the applicant to conduct operations thereon.				
Title 18 U.S.C. Section 1001 and Title 43 U.S.C. Section 1212, make it a crime for any pers false. fictitious or fraudulent statements or representations as to any matter within its jurisdic				

(Instruction on page 2)



DISTRICT I 1825 H. French Dr., Hobbs, M.H. 88240 Phone: (576) 393-5161 Fax (575) 393-0720

DISTRICT II
611 S. First St., Artesia, H.M. 98210
Phone: (575) 748-1283 Far: (575) 748-9720
DISTRICT III
1000 Rio Brazos Rd., Artec, H.M. 87410
Phone: (506) 534-6178 Far: (505) 534-6170
DISTRICT IV
1220 S. St. Francis Dr., Santa Fe, HM 87505
Phone: (506) 476-3480 Far: (506) 476-3483

State of New Mexico Energy, Minerals & Natural Resources Department Form C-102 Revised August 1, 2011

Submit one copy to appropriate District Office

# OIL CONSERVATION DIVISION 1220 South St. Francis Dr. Santa Fe. NM 87505

### WELL LOCATION AND ACREAGE DEDICATION PLAT

<sup>1</sup> API Number	<sup>8</sup> Pool Code	Pool Name	Name		
30-045-35416 72319/71599		BLANCO MESAVERDE / BASIN	DAKOTA		
Property Code	<sup>6</sup> Pro	Well Number			
37577	Houc	2N			
OGRID No.	<sup>8</sup> Ope	<sup>9</sup> Elevation			
14538	BURLINGTON RESOUR	5790'			

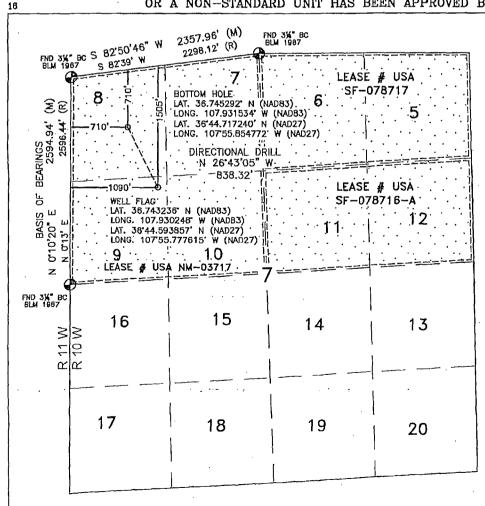
<sup>10</sup> Surface Location

UL or lot no.	Section	Township	Range	Lot Idn	Feet from the	North/South line	Feet from the	East/West line	County
E	7	29N	10W	, 9	1505'	NORTH	1090'	WEST	SAN JUAN

11 Bottom Hole Location If Different From Surface

UL or lot no.	Section	Township	Range	Lot Idn	Feet from the	North/South line	Feet from the	East/West line	County
D	7	29N	10W	8	710	NORTH	710'	WEST	SAN JUAN
Dedicated Acres	9		15 Joint or	Infill	24 Consolidation C	ode	16 Order No.	RCVD FEB	12'13
308.28 ACRES N/2						OIL CONS. DIV.			

NO ALLOWABLE WILL BE ASSIGNED TO THIS COMPLETION UNTIL ALL INTERESTS HAVE BEEN CONSOLIDATED OR A NON-STANDARD UNIT HAS BEEN APPROVED BY THE DIVISION



#### 17 OPERATOR CERTIFICATION

I hereby certify that the information contained herein is true and complete to the best of my knowledge and belief, and that this organization either owns a working interest or unlessed mineral interest in the land including the proposed bottom hole location or has a right to drill this well at this location pursuant to a contract with an owner of such a mineral or working interest, or to a voluntary pooling agreement or a compulsory pooling order heretofore entered by the division.

Osley While 1/31/13
Signature

Arleen White


Printed Name

arleen.r.white@conocophillips.com

K-mail Address

#### 18 SURVEYOR CERTIFICATION

I hereby certify that the well location shown on this plat was plotted from field notes of actual surveys made by me or under my supervision, and that the same is true and correct to the best of my belief.



Certificate Number

10201