Form 3160-5 (August 2007)

UNITED STATES DEPARTMENT OF THE INTERIOR BUREAU OF LAND MANAGEMENT

FORM APPROVED OMB No. 1004-0137 Expires: July 31, 2010

TEMPLE	_		11000
	Famination	71	5. Lèase Seria
	·	.a.r.∣	WALL CONTRACTOR

	Ferminaton Fi Bureau of Lund N	5. Lèase Sérial No.	
SUNDRY NOTICES AND REPO		6. If Indian, Allottee or Tribe Na	1-03998
Do not use this form for proposals		o. If Indian, Anottee of Thoe Nat	ne
abandoned well. Use Form 3160-3 (A			
SUBMIT IN TRIPLICATE - Other ins		7. If Unit of CA/Agreement, Nam	ne and/or No.
1. Type of Well		, , , , , , , , , , , , , , , , , , ,	
Oil Well X Gas Well Other		8. Well Name and No.	
			deral Com 2
2. Name of Operator		9. API Well No.	E 00047
ConocoPhillips Compa	3b. Phone No. (include area code)	10. Field and Pool or Exploratory	5-08947
PO Box 4289, Farmington, NM 87499	(505) 326-9700	' '	//Basin Dakota
4. Location of Well (Footage, Sec., T.,R.,M., or Survey Description)	(666) 623 61 66	11. Country or Parish, State	7 Daoin Danota
Surface Unit O (SWSE), 1190' FSL & 1650' F	EL. Sec. 33, T30N, R10W	San Juan .	New Mexico
(,	
12. CHECK THE APPROPRIATE BOX(ES)	TO INDICATE NATURE OF NOT	TICE, REPORT OR OTHER	R DATA
TYPE OF SUBMISSION	TYPE OF AC	TION	
X Notice of Intent Acidize	Deepen Pr	roduction (Start/Resume)	Water Shut-Off
Alter Casing	Fracture Treat R	eclamation	Well Integrity
Subsequent Report Casing Repair	New Construction R	ecomplete	X Other Name Change
Change Plans	Plug and Abandon To	emporarily Abandon	
Final Abandonment Notice Convert to Injection	Plug Back W	/ater Disposal	
13. Describe Proposed or Completed Operation: Clearly state all pertinent deta If the proposal is to deepen directionally or recomplete horizontally, give Attach the bond under which the work will be performed or provide the E following completion of the involved operations. If the operation results Testing has been completed. Final Abandonment Notices must be filed of determined that the site is ready for final inspection.) ConocoPhillips Company requests that the subject Federal Com #2. This well in part of a COM Agree form MV is NMNM 76146 with an effective date as property code will need to be changed also from 3.	subsurface locations and measured and tro Bond No. on file with BLM/BIA. Required in a multiple completion or recompletion in only after all requirements, including reclain of well have its name changed beement for both the MV and Dis- is 5/1/80; DK is NMNM73727 we	ue vertical depths of all pertinent of all subsequent reports must be filed in a new interval, a Form 3160-4 mation, have been completed and from the Trieb Federal 2 K formations. The Compitth an effective date as 6	narkers and zones. I within 30 days must be filed once the operator has I to the Trieb agreement number 6/8/62. The State's
correct PUN number assiged to this well for repor			-
			CVD MAR 1'13 IL CONS. DIV. DIST. 3
11 0110000 11100 M	Car Derisi	1. 6~~0°	~ 2175×

14. I hereby certify that the foregoing is true and correct. Name (Printed/Typed) Patsy Clugston Title Sr. Regualaatory Specialist Signature THIS SPACE FOR FEDERAL OR STATE OFFICE USE Approved by Title Conditions of approval, if any, are attached. Approval of this notice does not warrant or certify that the applicant holds legal or equitable title to those rights in the subject lease which would Office entitle the applicant to conduct operations thereon.

Title 18 U.S.C. Section 1001 and Title 43 U.S.C. Section 1212, make it a crime for any person knowingly and willfully to make to any department or agency of the United States any

District IV

District I 1625 N. French Dr., Hobbs, NM 88240 Phone: (575) 393-6161 Fax: (575) 393-0720 District II 811 S. First St., Artesia, NM 88210 Phone: (575) 748-1283 Fax: (575) 748-9720 **District III** 1000 Rio Brazos Rd., Aztec, NM 87410 Phone:(505) 334-6178 Fax:(505) 334-6170

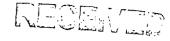
1220 S. St Francis Dr., Santa Fe, NM 87505 Phone: (505) 476-3470 Fax: (505) 476-3462

State of New Mexico **Energy, Minerals and Natural Resources Oil Conservation Division** 1220 S. St Francis Dr.

Santa Fe, NM 87505

Form C-102 August 1, 2011

Permit 162995



FEB 25 2813

1. API Number 30-045-08947			3. Pool Name KOTA (PRORATED GAS)	
4. Property Code 31758	5. Propert TRIEB FEDI	•	6. Well No. 002	
7. OGRID No. 217817	8. Operate CONOCOPHILL		9. Elevation 6019	

10. Surface Location


UL - Lot	Section	Township	Range	Lot Idn	Feet From	N/S Line	Feet From	E/W Line	County
0	33	30N	10W		1190	S	1650.	E	SAN JUAN

11. Bottom Hole Location If Different From Surface

UL - Lot	Section	Township	Range	Lot Idn	Feet From	N/S Line	Feet From	E/W Line	County
	cated Acres	13.	Joint or Infill	1	4. Consolidation (Code		15. Order No.	RCVRWAR 1:15

DIST. 3

NO ALLOWABLE WILL BE ASSIGNED TO THIS COMPLETION UNTIL ALL INTERESTS HAVE BEEN CONSOLIDATED OR A NON-STANDARD UNIT HAS BEEN APPROVED BY THE DIVISION



OPERATOR CERTIFICATION

I hereby certify that the information contained herein is true and complete to the best of my knowledge and belief, and that this organization either owns a working interest or unleased mineral interest in the land including the proposed bottom hole location(s) or has a right to drill this well at this location pursuant to a contract with an owner of such a mineral or working interest, or to a voluntary pooling agreement or a compulsory pooling order heretofore entered by the division.

Patsy Clagston E-Signed By:

Sr. Regulatory Specialist Title: 2/25/13

Date:

SURVEYOR CERTIFICATION

I hereby certify that the well location shown on this plat was plotted from field notes of actual surveys made by me or under my supervision, and that the same is true and correct to the best of my belief.

Surveyed By: Steven Date of Survey: 6/22/1962 Certificate Number: 803

District IV

District I
1625 N. French Dr., Hobbs, NM 88240
Phone: (575) 393-6161 Fax: (575) 393-0720
District II
811 S. First St., Artesia, NM 88210
Phone: (575) 748-1283 Fax: (575) 748-9720
District III
1000 Rio Brazos Rd., Aztec, NM 87410
Phone: (505) 334-6178 Fax: (505) 334-6170

1220 S. St Francis Dr., Santa Fe, NM 87505 Phone:(505) 476-3470 Fax:(505) 476-3462

7. OGRID No.

217817

State of New Mexico
Energy, Minerals and Natural Resources
Oil Conservation Division
1220 S. St Francis Dr.

Santa Fe, NM 87505

August 1, 2011

Permit 162995

Tomic Tosses

Form C-102

FEB 25 2013

WI		REAGE DEDICATION PL	AT Purpel of Suit	
1. API Number 30-045-08947	2. Pool Code 72319	3. Pool BLANCO-MESAVERI		
4. Property Code 31758	· ·	ty Name ERAL COM	6. Well No. 002	

10. Surface Location N/S Line UL - Lot Range Lot Idn Feet From Feet From E/W Line County Section Township SAN JUAN 0 33 30N 10W 1190 1650 E

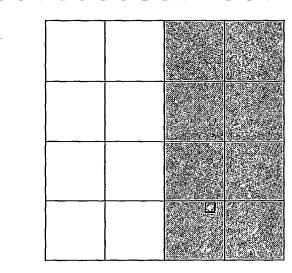
8. Operator Name

CONOCOPHILLIPS COMPANY

11. Bottom Hole Location If Different From Surface Lot Idn Feet From N/S Line Feet From E/W Line UL - Lot Section Township Range County 14. Consolidation Code 12. Dedicated Acres 13. Joint or Infill 15. Order No. 317.04

DIST. 3

NO ALLOWABLE WILL BE ASSIGNED TO THIS COMPLETION UNTIL ALL INTERESTS HAVE BEEN CONSOLIDATED OR A NON-STANDARD UNIT HAS BEEN APPROVED BY THE DIVISION



OPERATOR CERTIFICATION

9. Elevation

6019

I hereby certify that the information contained herein is true and complete to the best of my knowledge and belief, and that this organization either owns a working interest or unleased mineral interest in the land including the proposed bottom hole location(s) or has a right to drill this well at this location pursuant to a contract with an owner of such a mineral or working interest, or to a voluntary pooling agreement or a compulsory pooling order heretofore entered by the division.

E-Signed By: Patsy Glugston
Title: Sr. Regulatory Specialist
Date: 2/25/13

SURVEYOR CERTIFICATION

I hereby certify that the well location shown on this plat was plotted from field notes of actual surveys made by me or under my supervision, and that the same is true and correct to the best of my belief.

Surveyed By: Steven
Date of Survey: 6/22/1962
Certificate Number: 803