Form 3160-5 (August 2007)

UNITED STATES DEPARTMENT OF THE INTERIOR BUREAU OF LAND MANAGEMENT

FEB 25 2113

FORM APPROVED

OMB N	0.	10	04	013
Evniros:	Ť	1137	21	201

Farmington Fig. S. Rease Serial No.

		Bureau of L	בוטו טווג	rie.gomen S	F-078205
SUN	IDRY NOTICES AND REP	6. If Indian, Allottee or Tribe N	Name		
Do not us	e this form for proposals	to drill or to re-enter a	an		
abandoned	well. Use Form 3160-3 (A	APD) for such proposi	als.		······
SL	JBMIT IN TRIPLICATE - Other ins	structions on page 2.		7. If Unit of CA/Agreement, N	ame and/or No.
1. Type of Well					
Oil Well	X Gas Well Other			8. Well Name and No.	
					A Com A LS #2F
2. Name of Operator				9. API Well No.	
	ConocoPhillips Compa)45-33934
3a. Address		3b. Phone No. (include area co		10. Field and Pool or Explorate	•
PO Box 4289, Farmingto	·	(505) 326-970	0	Blanco N	/IV/Basin Dakota
4. Location of Well (Footage, Sec., T., F.				11. Country or Parish, State	
Surface Unit L (N)	NSW), 2100' FSL & 805' F	WL, Sec. 32, T30N, R1	l0W	San Juan	, New Mexico
12. CHECK	THE APPROPRIATE BOX(ES)) TO INDICATE NATURE	OF NO	L TICE, REPORT OR OTH	ER DATA
TYPE OF SUBMISSION		TYPE	OF AC	TION	
X Notice of Intent	Acidize	Deepen	P	roduction (Start/Resume)	Water Shut-Off
	Alter Casing	Fracture Treat	=======================================	eclamation	Well Integrity
Subsequent Report	Casing Repair	New Construction		ecomplete	X Other Name Change
Subsequent Report	 	<u></u>	\equiv	•	A Other Hame Change
	Change Plans	Plug and Abandon	===	emporarily Abandon	
Final Abandonment Notice	Convert to Injection	Plug Back		Vater Disposal	
13. Describe Proposed or Completed Op	• •				
	onally or recomplete horizontally, give			•	
	ork will be performed or provide the led operations. If the operation results		-		• • • • • • • • • • • • • • • • • • •
= -	Abandonment Notices must be filed	• •	-	<u>-</u>	
determined that the site is ready for		only unto an requirement, mere			in the operator mas
•	•				
	any requests that the subjec		_		
	#2F. This well in part of a (•			
	//NM-73448 (NEW) , with ar				
	perty code will need to be o				
-	rect PUN number assiged t	o this well for reporting	purpos	es. Attached is the ne	w plat showing these
changes				P	CVD FEB 28 '13
					M COMS. DIV.
				Ę	nt vuo. eiv. NGT 3
					efinite a fit

MOChances hunde b	4 OCD - PLOD	esty Code 15	1000
14. I hereby certify that the foregoing is true and correct. Name (Pri	ntedAyped)	\mathcal{J}	
	Title	Sr. Regulatory Specialist	
Signature Fallsy Clin	Date	2/25/2013	
THIS SPA	CE FOR FEDERAL OR STATE	OFFICE USE	
Approved by Boller	Title	•	Date 2/26/[=
Conditions of approval, if any, are attached. Approval of this notice of that the applicant holds legal or equitable title to those rights in the suentitle the applicant to conduct operations thereon.		ce BLM-F-D	0
Title 18 U.S.C. Section 1001 and Title 43 U.S.C. Section 1212, make	it a crime for any person knowingly and w	illfully to make to any department or agen	icy of the United States any

false, fictitious or fraudulent statements or representations as to any matter within its jurisdiction.

District I 1625 N. French Dr., Hobbs, NM 88240 Phone: (575) 393-6161 Fax: (575) 393-0720 District II 811 S. First St., Artesia, NM 88210

Phone: (575) 748-1283 Fax: (575) 748-9720 District III 1000 Rio Brazos Rd., Aztec, NM 87410 Phone: (505) 334-6178 Fax: (505) 334-6170 District IV

1220 S. St Francis Dr., Santa Fe, NM 87505 Phone: (505) 476-3470 Fax: (505) 476-3462

State of New Mexico

Energy, Minerals and Natural Resources

Oil Conservation Division 1220 S. St Francis Dr. Santa Fe, NM 87505

Form C-102 August 1, 2011

Permit 162986

CENTED

FEB 25 2013

WE	LL LOCATION AND AC	REAGE DEDICATION PLAT	7 Ource
1, API Number 30–045–33934	2. Pool Code 72319	3. Pool Name Bureau of Lund Mis BLANCO-MESAVERDE (PRORATED GAS)	alagemen
4. Property Code 31859	•	erty Name 6. Well No. A COM A LS 002F	
7. OGRID No. 217817	•	ator Name 9. Elevation LIPS COMPANY 5947	


10. Surface Location

UL - Lot	Section	Township	Range	Lot Idn	Feet From	N/S Line	Feet From	E/W Line	County	
L	32	30N	10W		2100	S	805	W	SAN JUAN	

11. Bottom Hole Location If Different From Surface

UL - Lot Section To	ownship Range	Lot Idn	Feet From	N/S Line	Feet From	E/W Line	County
12. Dedicated Acres 318.19	13. Joint or Infill	14	. Consolidation (Code			CVD FEB 28 '13

NO ALLOWABLE WILL BE ASSIGNED TO THIS COMPLETION UNTIL ALL INTERESTS HAVE BEEN CONSOLIDATED OR A NON-STANDARD UNIT HAS BEEN APPROVED BY THE DIVISION



OPERATOR CERTIFICATION

I hereby certify that the information contained herein is true and complete to the best of my knowledge and belief, and that this organization either owns a working interest or unleased mineral interest in the land including the proposed bottom hole location(s) or has a right to drill this well at this location pursuant to a contract with an owner of such a mineral or working interest, or to a voluntary pooling agreement or a compulsory pooling order heretofore entered by the division.

E-Signed By: Patsy Clugston

Title: Sr. Regulatory Specialist Date:

2/25/13

SURVEYOR CERTIFICATION

I hereby certify that the well location shown on this plat was plotted from field notes of actual surveys made by me or under my supervision, and that the same is true and correct to the best of my belief.

Surveyed By: Jason Edwards Date of Survey: 6/29/2006 Certificate Number: 15269

District I 1625 N. French Dr., Hobbs, NM 88240 Phone: (575) 393-6161 Fax: (575) 393-0720 District II 811 S. First St., Artesia, NM 88210 District III

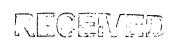
Phone: (575) 748-1283 Fax: (575) 748-9720 1000 Rio Brazos Rd., Aztec, NM 87410 Phone: (505) 334-6178 Fax: (505) 334-6170

District IV 1220 S. St Francis Dr., Santa Fe, NM 87505 Phone: (505) 476-3470 Fax: (505) 476-3462

State of New Mexico

Energy, Minerals and Natural Resources

Oil Conservation Division 1220 S. St Francis Dr. Santa Fe, NM 87505



Form C-102

August 1, 2011

Permit 162986

FFB 25 2013

W	ELL LOCATION AND ACKI	EAGE DEDICATION PLAT	
1. API Number 30–045–33934	2. Pool Code 71599	EAGE DEDICATION PLAT Fatting gent ਦਿੱਤੇ ਉੱਜਿਆ 3. Pool Name Bureau of Lund Mana Jemen. BASIN DAKOTA (PRORATED GAS)	
4. Property Code 31859	5. Property STEWART A (
7. OGRID No. 217817	8. Operator CONOCOPHILLIF		

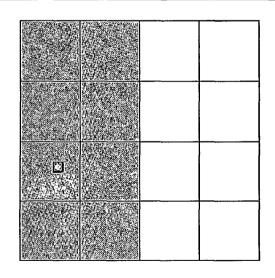
10. Surface Location

UL - Lot	Section	Township	Range	Lot Idn	Feet From	N/S Line	Feet From	E/W Line	County	
L	32	30N	10W		2100	S	805	W	SAN JUAN	

11. Bottom Hole Location If Different From Surface

UL - Lot	Section	То	ownship	Range	Lot	Idn	Feet From	N/S L	ine	Feet From	E/W Line	County
	cated Acres		13. J	oint or Infill		14	. Consolidation C	Code	15. Order No.			

NO ALLOWABLE WILL BE ASSIGNED TO THIS COMPLETION UNTIL ALL INTERESTS HAVE BEEN CONSOLIDATED OR A NON-STANDARD UNIT HAS BEEN APPROVED BY THE DIVISION



OPERATOR CERTIFICATION

I hereby certify that the information contained herein is true and complete to the best of my knowledge and belief, and that this organization either owns a working interest or unleased mineral interest in the land including the proposed bottom hole location(s) or has a right to drill this well at this location pursuant to a contract with an owner of such a mineral or working interest, or to a voluntary pooling agreement or a compulsory pooling order heretofore entered by the division.

E-Signed By: Patsy Clugston

Title: Sr. Regulatory Specialist

Date: 2/25/13

SURVEYOR CERTIFICATION

I hereby certify that the well location shown on this plat was plotted from field notes of actual surveys made by me or under my supervision, and that the same is true and correct to the best of my belief.

Surveyed By: Jason Edwards Date of Survey: 6/29/2006 Certificate Number: 15269