Form 3160-5 (November 1994)

# UNITED STATES DEPARTMENT OF THE INTERIOR

FORM APPROVED OMB No. 1004-0135 Expires July 31, 1996

BUREAU OF LAND MANAGEMENT SUNDRY NOTICES AND REPORTS ON WELLS

AUG 27 2013

5. Lease Serial No.

NMSF-078062A

abandoned well.	Use Form 3160-3 (APD)	for such proposals	on Field <mark>Offic</mark>	ခ	lottee or Tribe Name	
SUBMIT IN TRIPLI	CATE – Other instru	<b>《智·纳克勒斯》</b>	<b>设施公司的第</b>		A/Agreement, Name and/or No.	
1. Type of Well	C Others	<del>-</del>		8. Well Name a	and No	
Oil Well X Gas Well Other  2. Name of Operator					East Bisti Coal 8 1R	
Elm Ridge Exploration Company, LLC					).	
3a. Address		3b. Phone No. (include area code)		30-045-3101	13	
PO BOX 156, Bloomfield, NM	505-632-3476		10. Field and Po	ool, or Exploratory Area		
4. Location of Well (Footage, Sec., T., I	R., M., or Survey Description)	L		Basin Fruitla	ind Coal.	
Sec. 8-T25N-R11W					arish, State	
675' FNL X 1952' FEL (Unit B)					San Juan, NM	
12. CHECK APPROPRIATE BOX(E	S) TO INDICATE NATURE	OF NOTICE, REPORT,	OR OTHER DA	TA	<del></del>	
TYPE OF SUBMISSION	TYPE OF ACTION					
Notice of Intent  Subsequent Report  Final Abandonment Notice	Acidize Alter Casing Casing Repair Change Plans Convert to Injection	Deepen Fracture Treat New Construction Plug and Abandon Plug Back	Production ( Reclamation Recomplete Temporarily Water Dispo	Abandon	Water Shut-Off Well Integrity Other	
13. Describe Proposed or Completed Operation	ons (clearly state all pertinent deta	ils, including estimated starting	ng date of any prop	osed work and ap	pproximate duration thereof.	

If the proposal is to deepen directionally or recomplete horizontally, give subsurface locations and measured and true vertical depths of all pertinent markers and zones. Attach the Bond under which the work will be performed or provide the Bond No. on file with BLM/BIA. Required subsequent reports shall be filed within 30 days. Following completion of the involved operations. If the operation results in a multiple completion or recompletion in a new interval, a Form 3160-4 shall be filed once. Testing has been completed. Final Abandonment Notices shall be filed only after all requirements, including reclamation, have been completed, and the operator has determined that the site is ready for final inspection.)

This well is incapable of production. Elm Ridge Exploration Co., LLC requests permission to plug and abandon this well according to the attached procedure.

> RCVD AUG 30 '13 OIL CONS. DIV. DIST. 3

14. Thereby certify that the foregoing is true and correct				
Name (Printed/Typed)	Title			
Amy Mackey	Sr. Regulatory Supervisor			
Signature	Date August 26, 2013			
THIS SPACE	E FOR FEDERAL OR STATE US	SE 2		
Approved by Original Signed: Stephen Mason	Title	AUG 2 9 2013		
Conditions of approval, if any, are attached. Approval of this notice does not certify that the applicant holds legal or equitable title to those rights in the swhich would entitle the applicant to conduct operations thereon.				
Title 18 U.S.C. Section 1001, makes it a crime for any person knowingly fraudulent statements or representations as to any matter within its jurisdi		nent or agency of the United States any false, fictitious or		

### Plugging Program for East Bisti Coal 8-1R

Plug 1: MOL & RU. NU BOP. TOOH with 2-3/8" tubing. PU 4-1/2" casing scraper and TIH to 1050'. TOOH. TIH with 4-1/2" retainer and set at 1006'. Squeeze 25' sx below retainer and spot 4' sx above retainer to cover Pictured Cliffs top, perforations, and 50' above Fruitland top. PU and reverse circulate with 2 tubing volumes of water. TOOH. The transfer was 100 tubing volumes of water.

Plug 2: With end of tubing at 190', spot 18 sx, or sufficient volume to bring cement to surface inside 4-1/2" casing.

Remediate location in accordance with regulatory agencies' conditions of approval.

Place the Kirdand Ojo Alamo play from 466'-207'

# Elm Ridge Exploration Co., LLC

# **Pertinent Data Sheet**

Well Name: East Bisti Coal 8-1R

Footage: 675' FNL and 1952' FEL

Location: Section 8, T25N, R11W

County:

San Juan County, NM

API No.:

30-045-31013

Field:

Basin Fruitland Coal

Elevation: 6375' KB

**TD:** 1345' KB

**PBTD:** 1300' KB

Completed: 2/10/03

#### **Casing Record:**

Hole Size	Casing Size	Wt.	Grade	Depth Set	Cement
12-1/4"	8-5/8"	24#	J-55	140'	177 ft <sup>3</sup> (Circ. cement to surface)
7-7/8"	4-1/2"	11.6#	J-55	1345'	510 ft <sup>3</sup> (Circ. cement to surface)

**Tubing Record:** 2-3/8" tbg @ 1270'

**Formation Tops:** 

Nacimiento

Surface

Ojo Alamo

Not Logged

Fruitland Coal

1006'

Pictured Cliffs

1287'

Perforations: Fruitland Coal: 1233-1248'

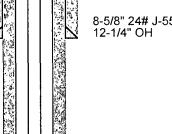
Wellbore Diagram East Bisti Coal 8-1R NE/4 Sec. 8, T25N, R11W San Juan County, NM API #30-045-31013

#### Before

**Nacimiento Surface** 

Ojo Alamo Not Logged

Kirtland Not Logged



8-5/8" 24# J-55 set @ 140'. Circ. cmt to surface. 12-1/4" OH

Fruitland Coal 1006'

Pictured Cliffs 1287'

Perfs: 1233-1248' 2-3/8" tbg landed @ 1270'


PBTD: 1345' 4-1/2" 11.6# set @ 1345'

#### Wellbore Diagram East Bisti Coal 8-1R NE/4 Sec. 8, T25N, R11W San Juan County, NM API #30-045-31013

After

**Nacimiento Surface** 

Ojo Alamo Not Logged Kirtland Not Logged




8-5/8" 24# J-55 set @ 140'. Circ. cmt to surface. 12-1/4" OH

Plug 2: With end of tubing at 190', spot 18 sx, or sufficient volume to bring cement to surface inside 4-1/2" casing

Fruitland Coal 1006'

Pictured Cliffs 1287'



Plug 1: Set retainer @ 1006'. Squeeze 25 sx from 1337' to 1006'. Spot 4 sx on top of retainer.

Perfs: 1233-1248' 2-3/8" tbg landed @ 1270'

PBTD: 1345' 4-1/2" 11.6# set @ 1345'

# UNITED STATES DEPARTMENT OF THE INTERIOR BUREAU OF LAND MANAGEMENT FARMINGTON DISTRICT OFFICE

6251 COLLEGE BLVD. FARMINGTON, NEW MEXICO 87402

Attachment to notice of Intention to Abandon:

Re: Permanent Abandonment Well: 1R East Bisti Coal 8

#### **CONDITIONS OF APPROVAL**

- 1. Plugging operations authorized are subject to the attached "General Requirements for Permanent Abandonment of Wells on Federal and Indian Lease."
- 2. Farmington Office is to be notified at least 24 hours before the plugging operations commence (505) 564-7750.
- 3. The following modifications to your plugging program are to be made:
- a) Place the Fruitland plug from 1185' 908'. Place the retainer approximately 50' above the top perf.
- b) Place the Kirtland/Ojo Alamo plug from 466' 267'.

You are also required to place cement excesses per 4.2 and 4.4 of the attached General Requirements.

Office Hours: 7:45 a.m. to 4:30 p.m.