

Form 3160-5 (August 2007)

UNITED STATES DEPARTMENT OF THE INTERIOR

F : -	フィニュロ	٠. لـــ	: 7	٠ ي	Γ
1.		7	: I	; 4	1 .)
U Vacin	ر لاستار	ك تد ـ	\w\	الستت	الشبيد

AUG 25 2014

FORM AFTROVED
OMB No. 1004-0137
Expires: July 31, 2010

						cpires, raily int, 2010			
			ا الاستان عادا ها عادا	14 16 14 14 14 14 14 14 14 14 14 14 14 14 14	S. I. Lease Serial No. NMNM12314				
Do not use this t	form for proposals i	to drill or to i	re-enter ar		N/A	r Iribe Name			
abandoned well.	Use Form 3160-3 (A	PD) for such	ı proposal	ls.					
SUBMI 1. Type of Well	T IN TRIPLICATE – Other	7. If Unit of CA/Agreement, Name and/or No. N/A							
	Vell Other				8. Well Name and No. Escrito A28-2409 02	?H			
2. Name of Operator Encana Oil & Gas (USA) Inc.		9. API Well No. pending 30-045-35557							
3a. Address 370 17th Street, Suite 1700, Denver, CO 80202		3b. Phone No. (7)	nclude area co	ode)					
4. Location of Well (Footage, Sec., T., SHL: 1234 FNL, 318' FEL, Section 28, Townsh BHL: 1400' FNL, 330' FWL, Section 28, Townsh	R.M., or Survey Description ip 24N, Range 9W nip 24N, Range 9W	j			1				
12. CHEC	CK THE APPROPRIATE BO	X(ES) TO INDIC	ATE NATUR	E OF NOTI	CE, REPORT OR OTH	ER DATA			
TYPE OF SUBMISSION			TY	PE OF AC	TION				
Notice of Intent	Acidize Alter Casing			_	•				
Subsequent Report	Casing Repair Change Plans	=			•	✓ Other Wel	I Name Change		
Final Abandonment Notice	Convert to Injection	Plug B	ack	☐ Wa	ter Disposal				
testing has been completed. Final determined that the site is ready for Encana Oil & Gas (USA) Inc. recen occured on May 29, 2014 at the Ne encompass its own unique oil pool	Abandonment Notices must or final inspection.) tly finalized the formation w Mexico Oil Conservation designation. Therefore, the	be filed only after of a 9,135.51 ac n Division in San e Escrito A28-24	all requirement re Federal exp ta Fe, in whice 09 02H well v	ts, including ploratory us th, Encana vill now be	g reclamation, have been nit named the Nageez requested an undivide a part of the Nageezi	i Unit. The Nagee ed unit be formed Unit. We are subr I.	operator has zi Unit hearing that would also mitting this sundr		
							3		
	•								
	•								
_									
14. I hereby certify that the foregoing is Name (Printed/Typed)	true and correct.								
Rosalie Thim			Title Regulat	ory Analys	t				
Signate La aliu	SUNDRY NOTICES AND REPORTS ON WELLS. and use this form for proposals to drill or to re-enter an adoned well. Use Form 3160-3 (APD) for such proposals. SUBMIT IN TRIPLICATE – Other instructions on page 2. 7. If Unit of CA/Agreement, Name and/or No. N/A 8. Well Name and No. Escrito A28-2409 02H 8. Submit No. Production (Star No. 1) Star No. 10 Star No.								
	THIS SPACE	FOR FEDER	≀AL OR ST	TATE OF	FICE USE				
Approved by					ACCEPTED	OR RECOR	D		
		on and Manager as a second	Title			Date			
Conditions of approval, if any, are attached	ea. Approval of this notice doc	is not warrant or ce	uny	j	j .	1.	1		

that the applicant holds legal or equitable title to those rights in the subject lease which would entitle the applicant to conduct operations thereon. AUG 2 6 2014 Title 18 U.S.C. Section 1001 and Title 43 U.S.C. Section 1212, make it a crime for any person knowingly and willfull to make to any department or agency of the United States any false, fictitious or fraudulent statements or representations as to any matter within its jurisdiction.

(Instructions on page 2)

District I 1625 N. French Drive, Hobbs, NM 88240 Phone: (575) 393-6161 Fax: (575) 393-0720

District II 811 S. First Street, Artesia, NM 88210 Phone: (575) 748-1283 Fax: (575) 748-9720

District III 1000 Rio Brazos Road, Aztec, NM 87410 Phone: (505) 334-6178 Fax: (505) 334-6170 Phone: (505) 334-6178

District IV 1220 S. St. Francis Drive, Santa Fe, NM 87505 Phone: (505) 476-3460 Fax: (505) 476-3462

State of New Mexico Energy, Minerals & Natural Resources Department

OIL CONSERVATION DIVISION 1220 South St. Francis Drive Santa Fe. NM 87505

Form C-102 Revised August 1, 2011


Submit one copy to Appropriate District Office



AUG 25 2014

			WELL L	OCATIO	N AND AC	REAGE DEDIC	CATION PLA	Т :=	و با دوده و وسا	وعيدو البادية الده	
'API Number Pool Cod					le	ACREAGE DEDICATION PLAT					
30.045·35557 98080					1	NAGEEZI UNIT HZ (OIL)					
Property Code					Property	/ Name			⁶ Well Number		
313788 NA					AGEEZI UNIT A28-2409				02H		
'OGRID No.					*Operator	· Name	***		*Elevation		
282327 ENCAP					NA OIL & GAS (USA) INC.				6861		
					¹⁰ Surface	Location					
UL or lat no.	Section	Township	Range	Lot Idn	Feet from the	North/South line	Feet from the	East/	West line	County	
А	28	24N	9W		1234	NORTH	318	E.	AST	SAN JUAN	
``			11 Botto	m Hole	Location I	f Different F	rom Surfac	е			
UL ar lot no.	Section	Township	Range	Lot Idn	Feet from the	North/South line	Feet from the	East/	West line	County	
E	28	24N	9W		1400	NORTH	330	W	EST	SAN JUAN	
² Dedicated Acres	1	320.0 V/2 Sec	Acres tion 28	3	¹³ Joint or Infill	¹⁴ Consolidation Code	15 Order No. R-13	856	9,135	.51 Acres	

NO ALLOWABLE WILL BE ASSIGNED TO THIS COMPLETION UNTIL ALL INTERESTS HAVE BEEN CONSOLIDATED OR A NON-STANDARD UNIT HAS BEEN APPROVED BY THE DIVISION



"OPERATOR CERTIFICATION
I hereby certify that the information contained herein is true and complete to the best of my knowledge and belief, and that this organization either owns a working interest or unleased mineral interest in the land including the proposed bottom-hole location or has a right to drill this well at this location pursuant to a contract with an owner of such a mineral or working interest, or to a valuntary pooling agreement or a compulsory pooling order personner of the division. Signature Posalie Printed Name rosalie. thimeencara.com E-mail Address 18 SURVEYOR CERTIFICATION I hereby certify that the well location shown on this plat was plotted from field notes of actual surveys made by me or under my supervision, and that the same is true and correct to the best of my belief. Date Revised: AUGUST 12, 2014 Survey Date: AUGUST 22, 2013 Signature and Seal of Professional Surveyor C. EDWARDS JASON MEXICO ZEW AFOFESSIONAL SAMEYOR DWARDS DON Certificate Number 15269

#102 6 8.9NY

District I 1625 N. French Drive, Hobbs, NM 88240 Phone:(575) 393-6161 Fax:(575) 393-0720

District II 811 S. First Street, Artesia, NM 88210 Phone: (575) 748–1283 Fax: (575) 748–9720

District III 1000 R10 Brazos Road, Aztec, NM 87410 Phone: (505) 334-6178 Fax: (505) 334-6170

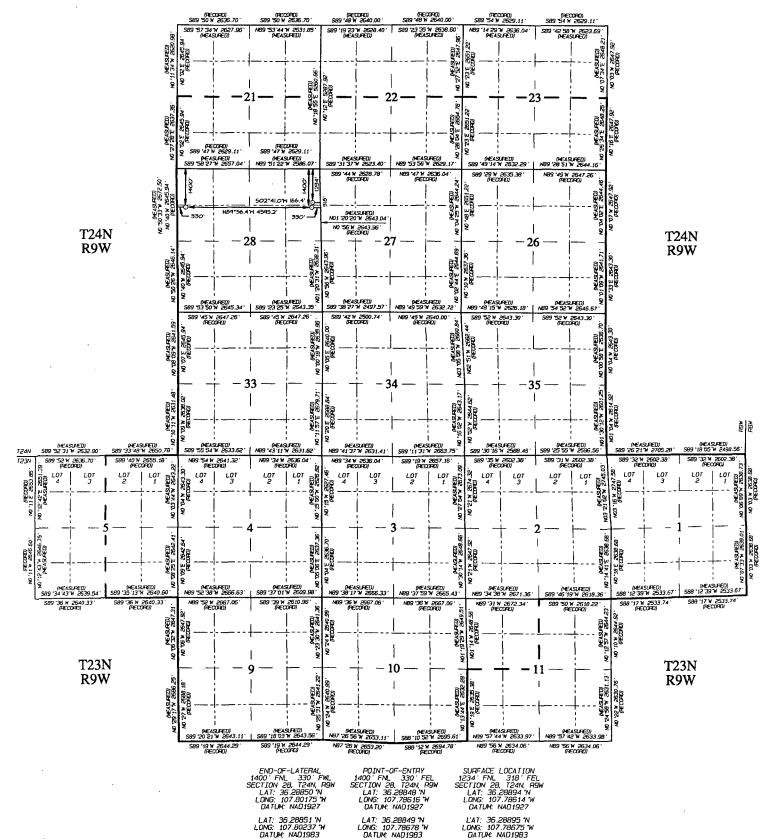
District IV 1220 S. St. Francis Drive, Santa Fe, NM 87505 Phone: (505) 476-3460 Fax: (505) 476-3462

State of New Mexico Energy, Minerals & Natural Resources Department

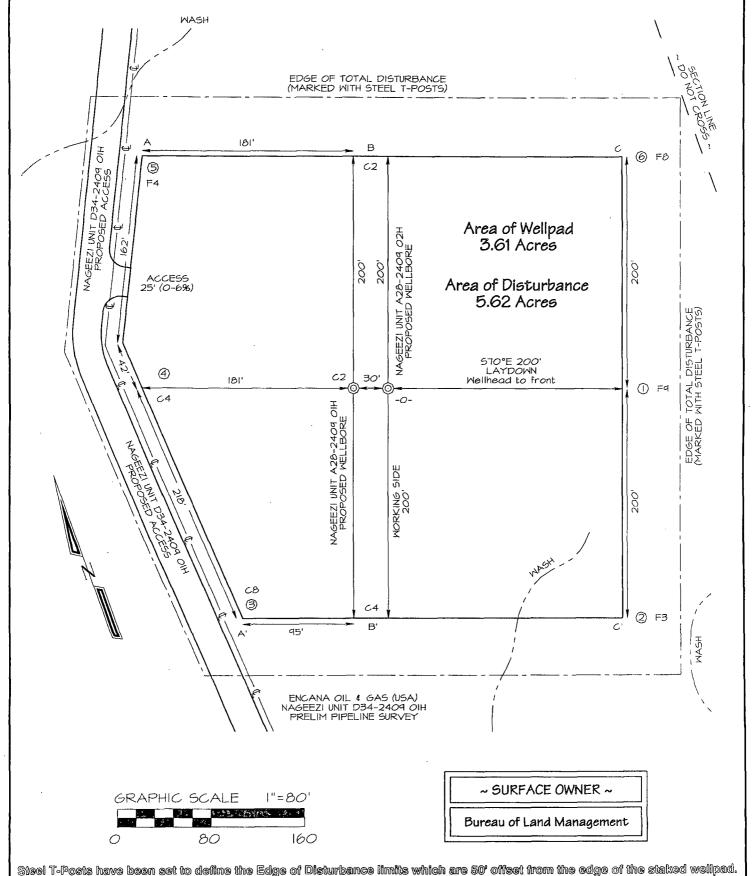
Form C-102 Revised August 1, 2011

Submit one copy to OIL CONSERVATION DIVISION Appropriate District Office 1220 South St. Francis Drive Santa Fe, NM 87505

AMENDED REPORT



ENCANA OIL & GAS (USA) INC. NAGEEZI UNIT A28-2409 02H 1234' FNL & 318' FEL, SECTION 28, T24N, R9W, NMPM SAN JUAN COUNTY, NEW MEXICO ELEVATION: 6861' LAT: 36.28895'N LONG: 107.78675'W DATUM: NAD1983

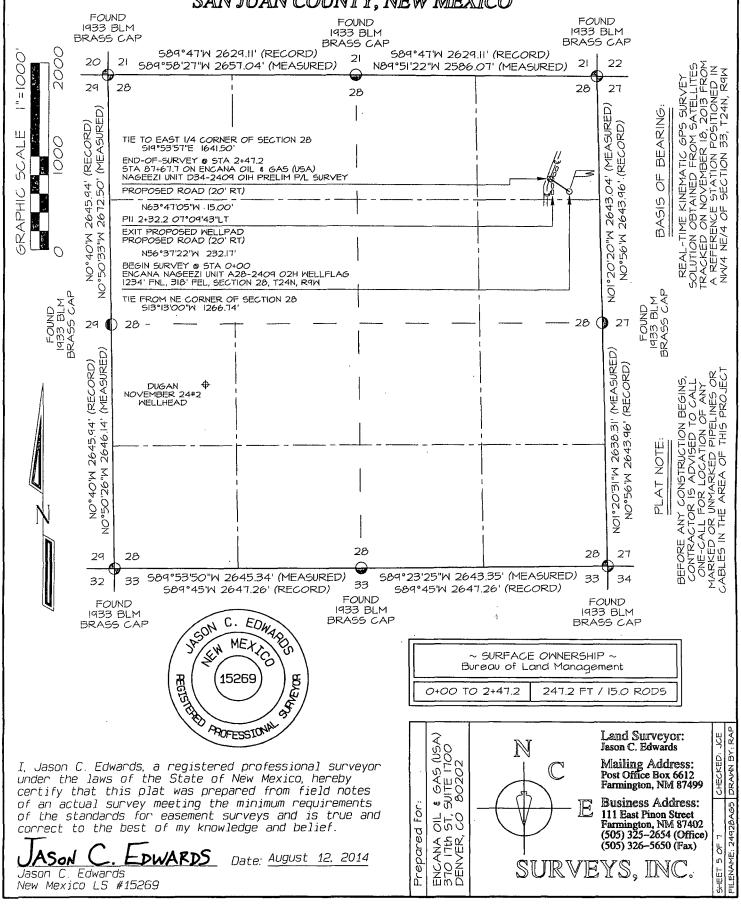


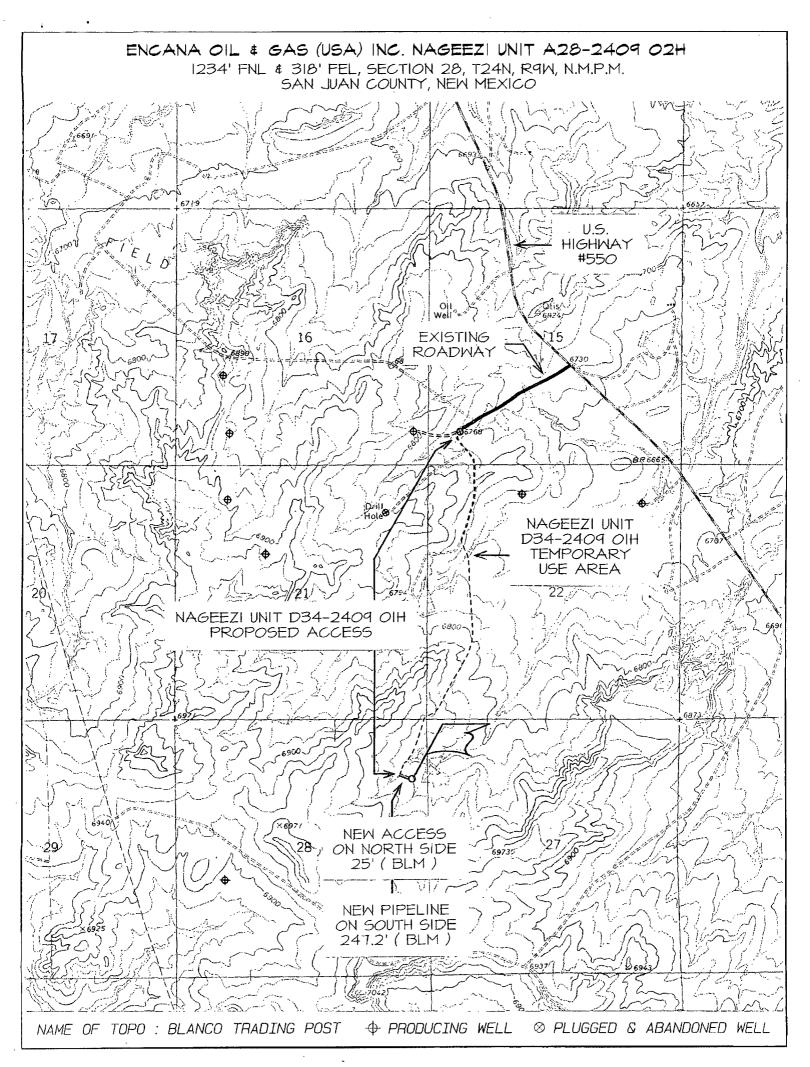
ENCANA OIL & GAS (USA) INC. NAGEEZI UNIT A28-2409 02H 1234' FNL & 318' FEL, SECTION 28, T24N, R9W, NMPM SAN JUAN COUNTY, NEW MEXICO ELEVATION: 6861'

HORIZONTAL SCALE			- 1"=50' C/L			VERT	ICAL SCALE	I"=30'		
A-A'							. :			
6871'										<u> </u>
6861'		/~==			7					
6851'										
A-A'										
					C	/L				
В-В'										
6871'										
6861'			7					7		_
6851'										
B-B'										
C/L										
C-C'										
6871'										
6861'		./ 0	_	~ -	~ 0		0	o _ ~	~_	
6851'		/ - ~ ~			0	~			,	
C-C'										

CONTRACTOR SHOULD CONTACT ONE-CALL FOR LOCATION OF ANY MARKED OR UNMARKED UNDERGROUND UTILITIES OR PIPELINES ON WELLPAD AND/OR ACCESS ROAD AT LEAST TWO WORKING DAYS PRIOR TO CONSTRUCTION.

ENCANA OIL & GAS (USA) INC. NAGEEZI UNIT A28-2409 02H PROPOSED PIPELINE SURVEY LOCATED IN NE/4 NE/4 OF SECTION 28, T24N, R9W, N.M.P.M. SAN JUAN COUNTY, NEW MEXICO





Directions from the Intersection of US Hwy 550 & US Hwy 64 in Bloomfield, NM to Encana Oil & Gas (USA) Inc. Nageezi Unit A28-2409 02H 1234' FNL & 318' FEL, Section 28, T24N, R9W, N.M.P.M., San Juan County, NM

<u>Latitude: 36.28895°N Longitude: 107.78675°W Datum: NAD1983</u>

From the intersection of US Hwy 550 & US Hwy 64 in Bloomfield, NM, travel Southerly on US Hwy 550 for 31.7 miles to Mile Marker 119.5;

Go Right (South-westerly) for 0.4 miles to 4-way intersection;

Go Straight (South-westerly) @ 4-way intersection for 0.1 miles to Nageezi Unit D34-2409 01H well access road on left-hand side of existing roadway which continues for 7597.3' to fork in well access road;

Go Left (Easterly) for an additional 25' to staked Encana Nageezi Unit A28-2409 02H location.