

							Founder		
Form 3160-5 (June 2015)	UNITED STATES DEPARTMENT OF THE INTERIOR BUREAU OF LAND MANAGEMEN			RECEIVED		FORM APPROVED OMB No. 1004-0137 Expires: January 31, 2018			
				JAN 0 9	2017	5. Lease Serial No. Unknown - former SF 078621-A			
SUNDRY NOTICES AND REPORTS ON WELLS						6. If Indian, Allottee or Tribe Name			
Do not use this form for proposals to drill or to re-enter an abandoned well. Use Form 3160-3 (APD) for such a proposal sold Office						Navajo			
Bureau of Land Managem SUBMIT IN TRIPLICATE - Other instructions on page 2						ent f Unit of CA/Agreement, Name and/or No.			
1. Type of Well						East Bisti Unit			
Oil Well 🖌 Gas Well Other						8. Well Name and No. 22			
2. Name of Operator Formerly Skelly Oil - Chevron						9. API Well No. 30-045-05279	30-045-05279		
3a. Address 332 Road 3100 Aztec NM 87410 3b. Phone No. (include area code)						10. Field and Pool or Exploratory Area Bisti Lower Gallup			
4. Location of Well (Footage, Sec., T.,R.,M., or Survey Description)						11. Country or Parish, State			
K-24-25N-11W 1980 FSL 1980 FWL 36.3847122,-107.9						San Juan County, NM			
12. CHECK THE APPROPRIATE BOX(ES) TO INDICATE NATURE OF NOTICE, REPORT OR OTHER DATA									
TYPE OF SUBMISSION TYPE OF AC						TION			
Notice of Inten	Notice of Intent     Acidize       Alter Casing					duction (Start/Resume)     Water Shut-O:       lamation     Well Integrity			
Subsequent Report Casing Repair			New C			Other Other			
✓       Final Abandonment Notice       □       Change Plans       □       Plu				d Abandon Temporarily Abandon ack Water Disposal					
<ul> <li>13. Describe Proposed or Completed Operation: Clearly state all pertinent details, including estimated starting date of any proposed work and approximate duration thereof. If the proposal is to deepen directionally or recomplete horizontally, give subsurface locations and measured and true vertical depths of all pertinent markers and zones. Attach the Bond under which the work will be perfonned or provide the Bond No. on file with BLM/BIA. Required subsequent reports must be filed within 30 days following completion of the involved operations. If the operation results in a multiple completion or recompletion in a new interval, a Form 3160-4 must be filed once testing has been completed. Final Abandonment Notices must be filed only after all requirements, including reclamation, have been completed and the operator has detennined that the site is ready for final inspection.)</li> <li>This well was plugged by Skelly Oil 8/11/1971. There is no record of reclamation activities being completed. In the ensuing years the well was acquired by Chevron through various sales.</li> <li>Recently Chevron located the site via GPS and took the attached photos. The vegetation is well established since plug and abandonment was completed 45 years ago.</li> <li>Chevron respectfully requests FAN approval for this well site.</li> </ul>									
		DEN		OIL CO	INS. DIV MAR 2 9	DIST. 3	4017 6 REC'D		
14. I hereby certify that April E Pohl	s true and correct. Name (Pr.		Permitting Specialist						
Title Title									
Signature April E Ohl Date Anuary 6, 2017									
		THE SPACE	E FOR FEDE	RAL OR S	TATE OF	FICE USE			
Approved by									
				Title		Date			
Conditions of approval, if any, are attached. Approval of this notice does not warrant or certify that the applicant holds legal or equitable title to those rights in the subject lease which would entitle the applicant to conduct operations thereon.									
		3 U.S.C Section 1212, make nents or representations as to				Ifully to make to any department or agency of	f the United States		





E. 9 3x




North

South

6. 1 . 60

E Bisti 22 30-045-05279



East

West

E Bisti 22

30-045-05279



PA marker