

Form 3160-5 (June 2015)

## UNITED STATES DEPARTMENT OF THE INTERIOR BURGALLOG LAND MANAGEMENT

DEC 17 2013

FORM APPROVED OMB No. 1004-0137 Expires: January 31, 2018

			Expires: January	
1	2000	Carial	No	

	EAU OF LAND MANAGEMEN	Farmington	Field Office	SF-078362					
SUNDRY NOTICES AND REPORTS ON WELLS of Land Management of Allottee or Tribe Name  Do not use this form for proposals to drill or to re-enter an abandoned well. Use Form 3160-3 (APD) for such proposals.									
SUBMIT IN	TRIPLICATE - Other instructions on pa		7. If Unit of CA/Agreement, Name and/or No.						
1. Type of Well		N/A							
Oil Well Gas V		8. Well Name and	8. Well Name and No. Marcus 4						
2. Name of Operator DJR Operating,	LLC	9. API Well No.	9. API Well No. 30-039-23736						
3a. Address 1 Road 3263, Aztec,	NM 87410 3b. Phone No 505-632-347	10. Field and Pool	Field and Pool or Exploratory Area     Counselors Gallup-Dakota						
A I STATE OF THE S		0		11. Country or Parish, State					
4. Location of Well (Footage, Sec., T., 1830 FNL, 750 FWL, E-Sec. 5-T2			Rio Arriba County, New Mexico						
12. CHE	ECK THE APPROPRIATE BOX(ES) TO IN	DICATE NATURE	OF NOTICE, REPORT OR C	OTHER DATA					
TYPE OF SUBMISSION	TYPE OF ACTION								
Notice of Intent	Acidize Dee		Production (Start/Resum						
		raulic Fracturing	✓ Reclamation	Well Integrity					
Subsequent Report		Construction and Abandon	Recomplete Temporarily Abandon	Other					
✓ Final Abandonment Notice		Back	Water Disposal						
completion of the involved operations. If the operation results in a multiple completion or recompletion in a new interval, a Form 3160-4 must be filed once testing has bee completed. Final Abandonment Notices must be filed only after all requirements, including reclamation, have been completed and the operator has detennined that the site is ready for final inspection.)  DJR Operating, LLC requests Final Abandonment approval for the Marcus #4.  The well pad, access road, etc., was on-sited for Reclamation on 11-1-18 with Robert Switzer of the Bureau of Land Management-FFO, and Paul Lehrman, DJR Operating, LLC.  The site conforms with current applicable Bureau of Land Management Reclamation standards, therefore a FAN (Final Abandonment Notice) is requested.  Pictures of the site are attached for reference.									
				mm U G D					
DEC 2 1 2018									
			**	DISTRICT III					
4. I hereby certify that the foregoing is	true and correct. Name (Printed/Typed)	Landman							
Paul Lehrman		Title							
Signature		Date 12/15/2018							
	THE SPACE FOR FED	ERAL OR STA	TE OFICE USE						
Approved by Christin &	u <del>A</del>	Title Sy	pr MPS	Date 12/18/18					
	ned. Approval of this notice does not warran quitable title to those rights in the subject leduct operations thereon.	t or	K						

Title 18 U.S.C Section 1001 and Title 43 U.S.C Section 1212, make it a crime for any person knowingly and willfully to make to any department or agency of the United States any false, fictitious or fraudulent statements or representations as to any matter within its jurisdiction.

(Instructions on page 2)



## Attached to Sundry for FAN dated 12-15-18.

API #: 3003923736 Well Name: MARCUS # 004

**Location:** E-5-23.0N-06W, 1830 FNL, 750 FWL **Lat**:36.2556268717 **Long**: -107.498940489

Operator Name: RANGE PRODUCTION County: Rio Arriba

Land Type: Federal Well Type: Oil Spud Date:8/24/1985 Plug Date:5/20/1997 Elevation GL: 6983 Depth TVD: 5855

## Pools associated:

COUNSELORS GALLUP-DAKOTA




Photo Taken 12-13-2018.

Looking North along access road.




Photo Taken 12-13-2018

Looking North along access road to pad.




Photo Taken 12-13-2018

Looking SW from NE Corner of Pad




Photo Taken 12-13-2018

Looking SE from NW corner of Pad




Photo Taken 12-13-2018

Looking NE from SW corner of Pad