RECEIVED

FORM APPROVED

Form 3160-5 (June 2015)	DEI	UNITED STATI PARTMENT OF THE		DEC 1	7 2913		MB No. 1004-0137 ires: January 31, 2018	
	BUR	EAU OF LAND MAN	AGEMENT	_	C:-14 Off		F-078362	
	SUNDRY	NOTICES AND REPO	ORTS ON V	NELLS Bureau of Lan	Field Off d Manage	6. If Indian, Allottee or	r Tribe Name	
Do not use this form for proposals to drill or to re-enter an abandoned well. Use Form 3160-3 (APD) for such proposals.						N/A		
SUBMIT IN TRIPLICATE - Other instructions on page 2						7. If Unit of CA/Agreement, Name and/or No.		
1. Type of Well						N/A		
☐ Oil Well ☐ Gas Well ☐ Other					8. Well Name and No. Marcus #8			
2. Name of Operator DJR Operating, LLC						9. API Well No. 30-03	9-24056	
3a. Address 1 Road		. (include area cod						
	505-632-347			Lybrook Gallup				
4. Location of Well (Fe			11. Country or Parish, State					
410 FNL, 2150 FEL			Rio Arriba County, New Meixco					
	12. CHE	CCK THE APPROPRIATE B	OX(ES) TO IN	DICATE NATUR	E OF NOTIO	CE, REPORT OR OTH	ER DATA	
TYPE OF SUBM		TY	TYPE OF ACTION					
Notice of Intent ✓ Subsequent Report		Acidize	Dee			action (Start/Resume)	Water Shut-Off	
		Alter Casing		raulic Fracturing		mation	Well Integrity	
		Casing Repair Change Plans		Construction and Abandon		mplete orarily Abandon	Other	
Final Abandonment Notice		Convert to Injection		Back		Disposal		
is ready for final ins The Marcus #8 p On 12-13-18, Ro (Pumping Unit, S boundaries. The site has bee Per Robert Switz	spection.) blugged and abobert Switzer of Separator, Mete	pandoned on 7-14-2004. If the BLM-FFO and Paul Ler Run and all above grounds, reseeded and all other s	ehrman of DJ nd facilities as pecified requi	IR Operating, LLC sociated with the rements per the livith the interim re	C visited the well, along Reclamatio	e site. The site has ha g with any undergroun n Plan as approved b s under the BLM guid	elines and the Reclamation Plan.	
Pictures taken of the interim reclamation are attached hereto for reference.							NMOCD	
Fictures taken of the interim reclamation are attached hereto for refere				MMOOD		1	DEC 2 1 2018	
				DEC	212	018	JEC 2 1 2010	
				DIATI		DIS	STRICT III	
14. I hereby certify that the foregoing is/true and correct. Name (Printed/Typed)					KIGI			
Paul Lehrman	V			Landman Title				
	1							
Signature				Date	Date 12/14/2018			
		THE SPACE	FOR FED	ERAL OR ST	ATE OF	CE USE		
Approved by Accepted for Record				Title		Da	DEC 1 7 2018	
Conditions of approval, certify that the applicant which would entitle the a				,				

Title 18 U.S.C Section 1001 and Title 43 U.S.C Section 1212, make it a crime for any person knowingly and willfully to make to any department or agency of the United States any false, fictitious or fraudulent statements or representations as to any matter within its jurisdiction.

(Instructions on page 2)

Attached to Sundry for Interim Reclamation Approval dated 12-14-18.

MARCUS 8

SURFACE:

FEDERAL

MINERALS:

FEDERAL

LEASE NO:

SF-078362

A DI II 0000000 1050 NAI

API #: 3003924056 Well Name: MARCUS # 008

Location: B-12-23.0N-07W, 410 FNL, 2150 FEL Lat: 36.24555725 Long: -107.526385259

Operator Name: ELM RIDGE EXPLORATION COMPANY LLC County: Rio Arriba Land Type: Federal Well Type: Oil Spud Date:9/21/1986 Plug Date:7/14/2004

Elevation GL: 6998 Depth TVD: 5750

Pools associated:

LYBROOK GALLUP




Photo Taken 12-13-2018. Interim Reclamation October 2018.

Looking East from entrance to pad from West.





Photo Taken 12-13-2018. Interim Reclamation October 2018.

 ${\bf Looking\ Southeast\ from\ Northwest\ corner\ of\ pad}.$



Photo Taken 12-13-2018. Interim Reclamation October 2018.

Looking South from NW Corner of Pad.



 ${\tt Photo\ Taken\ 12-13-2018.\ Interim\ Reclamation\ October\ 2018.}$

Looking West along access road from NW corner of Pad.



Photo Taken 12-13-2018. Interim Reclamation October 2018.

Looking East along access road from main access from West. Note barrier fence in foreground with hog wire to prevent access to reclamation.