Form 3160-5 (June 2015)

UNITED STATES DEPARTMENT OF THE INTERIOR BUREAU OF LAND MANAGEMENT

FORM APPROVED OMB NO. 1004-0137 Expires: January 31, 2018

SUNDRY NOTICES AND REPORTS ON WELLS	
not use this form for proposals to drill or to re-enter an	

5. Lease Serial No. NMNM25857

D = == 4 = 4 !-	- f f					
Do not use th abandoned we	6. If Indian, Allottee	or Tribe Name				
SUBMIT IN	7. If Unit or CA/Agr	reement, Name and/or No.				
Type of Well		8. Well Name and No. WF FEDERAL 21 1Y				
Name of Operator HILCORP ENERGY COMPAI	9. API Well No. 30-045-30031-	-00-C1				
3a. Address 1111 TRAVIS STREET HOUSTON, TX 77002	111 TRAVIS STREET Ph: 505-324-5188					
4. Location of Well (Footage, Sec., 7	4. Location of Well (Footage, Sec., T., R., M., or Survey Description)					
Sec 21 T30N R14W SWSW 8 36.794814 N Lat, 108.320664	SAN JUAN CO	SAN JUAN COUNTY, NM				
12. CHECK THE AI	PPROPRIATE BOX(ES)	ГО INDICATE NATURE OI	F NOTICE, REPORT, OR OT	THER DATA		
TYPE OF SUBMISSION	TYPE OF ACTION					
□ Notice of Intent	☐ Acidize	☐ Deepen	☐ Production (Start/Resume)	☐ Water Shut-Off		
	☐ Alter Casing	☐ Hydraulic Fracturing	☐ Reclamation	☐ Well Integrity		
	□ Casing Repair	■ New Construction	☐ Recomplete	☐ Other		
☐ Final Abandonment Notice	☐ Change Plans	☐ Plug and Abandon	▼ Temporarily Abandon			
91			☐ Water Disposal			
Attach the Bond under which the wo following completion of the involved testing has been completed. Final Aldetermined that the site is ready for f Hilcorp Energy has TA'd the at 10/3/2019 - MIRU BWD 103. NU BOP, PTest ok. Unland the set @ 1015'. Load hole w/ page	ally or recomplete horizontally, good will be performed or provide to operations. If the operation respondent Notices must be file inal inspection. bove mentioned well. Csg 0 PSI, Tbg 0 PSI, BH and LD hanger, TOOH, MU	give subsurface locations and measure he Bond No. on file with BLM/BIA ults in a multiple completion or reco d only after all requirements, include O PSI. Unland rods, LD HH, L csg scraper, trip to 1100', LD	red and true vertical depths of all pert: Required subsequent reports must be mpletion in a new interval, a Form 31 mg reclamation, have been completed. D rod string. ND WH, scraper BHA. CIBP	inent markers and zones. be filed within 30 days 60-4 must be filed once		
103.				THE PARTY OF THE P		

10/11/2019 - RU Wellcheck equip. MIT prod csg to 600 PSI for 30 min. Witnessed by Thomas Vermersch, WINDED OCD. Test good.

DISTRICT III

14. I hereby certify that the foregoing is true and correct. Electronic Submission #487800 verified by the BLM Well Information System For HILCORP ENERGY COMPANY, sent to the Farmington Committed to AFMSS for processing by JCHN HOFFMAN on 10/16/2019 (20JH0039SE)							
Name (Printed/Typed)	PRISCILLA SHORTY	Title	OPERATIONS REGULATORY TECH				
Signature	(Electronic Submission)	Date	10/14/2019				
THIS SPACE FOR FEDERAL OR STATE OFFICE USE							
Approved By ACCEPTED			OHN HOFFMAN ETROLEUM ENGINEER	Date 10/16/2019			
Conditions of approval, if any, are attached. Approval of this notice does not warrant or certify that the applicant holds legal or equitable title to those rights in the subject lease which would entitle the applicant to conduct operations thereon.		Office	Farmington				

Title 18 U.S.C. Section 1001 and Title 43 U.S.C. Section 1212, make it a crime for any person knowingly and willfully to make to any department or agency of the United States any false, fictitious or fraudulent statements or representations as to any matter within its jurisdiction.


(Instructions on page 2) ** BLM REVISED ** BLM REVISED ** BLM REVISED ** BLM REVISED **

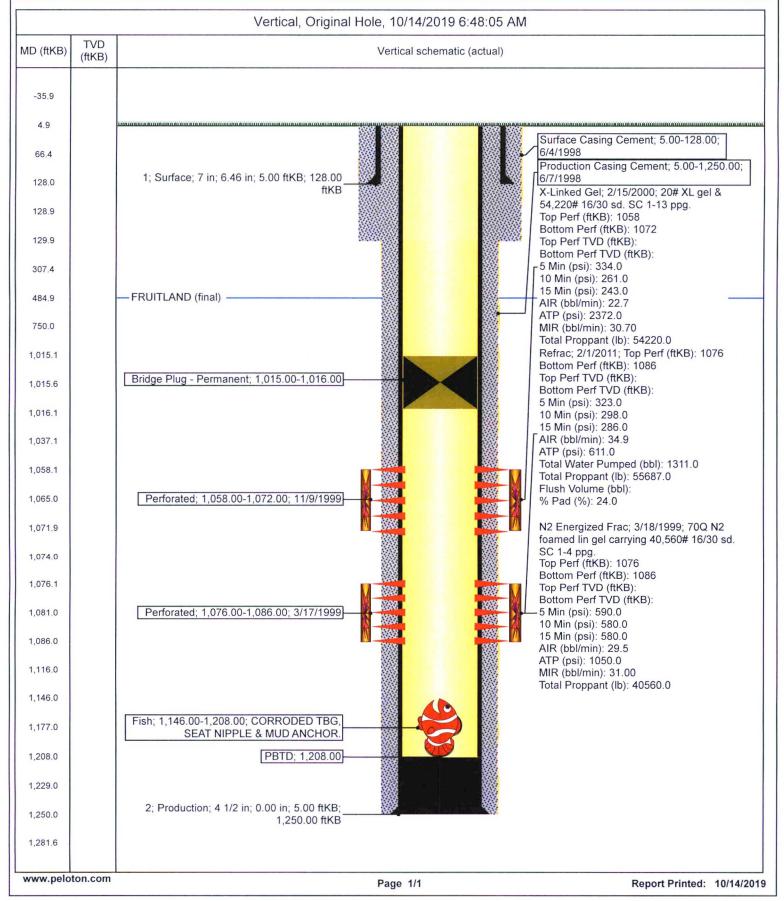


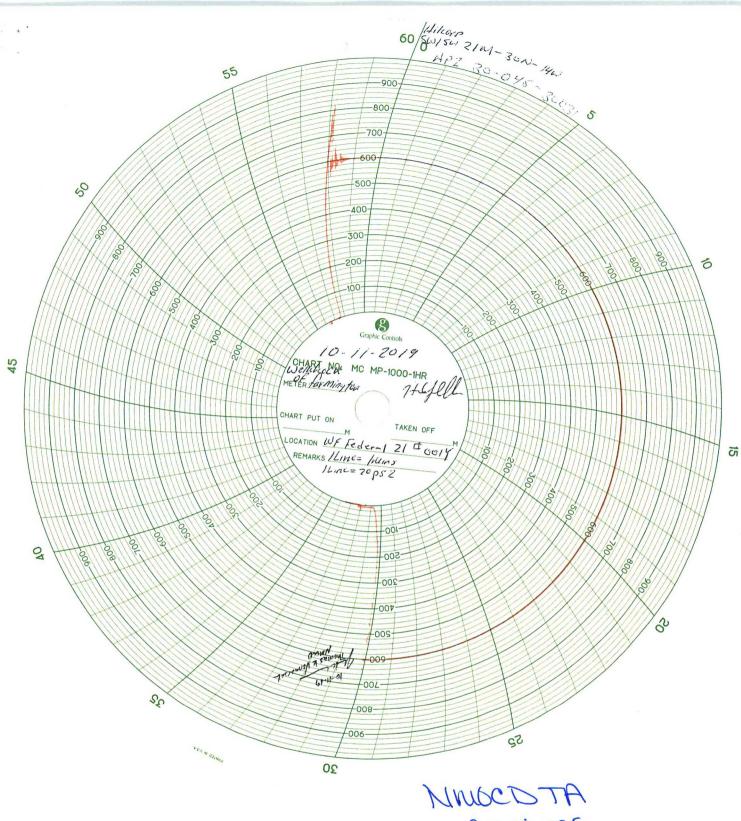


Current Schematic

Well Name: WF FEDERAL 21 #1Y







NNUCCOTA Expires 10.11.24