DISTRICT 1625 N. French Dr., Hobbs, NM 88240 Phone: (575) 393-6161 Fax: (575) 393-0720 DISTRICT II 811 S. First St., Artesia, NM 88210 Phone: (575) 748-1283 Fax: (575) 748-9720 DISTRICT III 1000 Rio Brazos Road, Aztec, NM 87410 Phone: (505) 334-6178 Fax: (505) 334-6170

1220 S. St. Francis Dr., Santa Fe, NM 87505 Phone: (505) 476-3460 Fax: (505) 476-3462

DISTRICT IV

### State of New Mexico Energy, Minerals & Natural Resources Departments OCD OIL CONSERVATION DIVISION

1220 South St. Francis Dr. Santa Fe. New Mexico 87505

Revised August 1, 2011 Submit one copy to appropriate District Office AUG 2 6 2013

MAMENDED REPORT


Form C-102

### RECEIVED

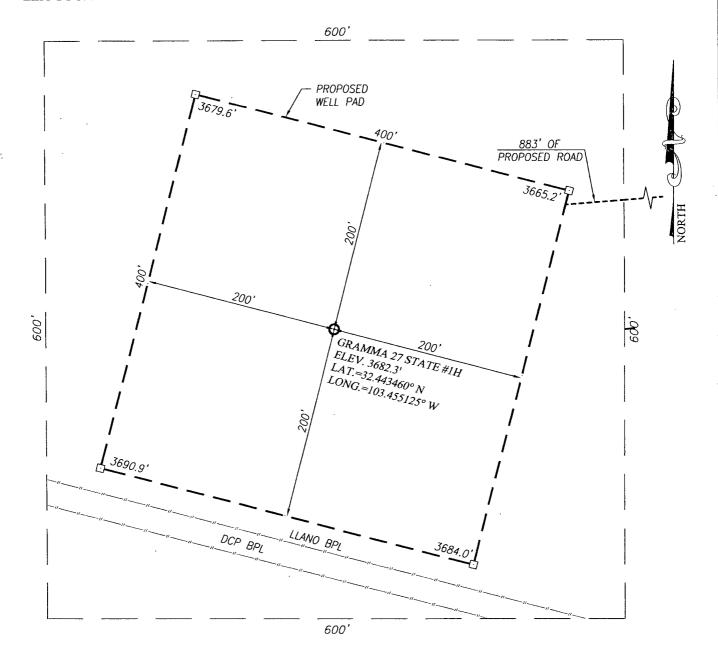
### WELL LOCATION AND ACREAGE DEDICATION PLAT

API Number			Pool Code			Pool Name				
30-025-41361			28435			GRAMA RIDGE-BONE SPRING NORTHEAST				
Property Code		Property Name					W	Well Number		
40096			GRAMMA 27 STATE						1H	
OGRID No.			Operator Name						Elevation	
249099			CAZA OPERATING, LLC.						3682'	
Surface Location										
UL or lot No.	Section	Township	Range	Lot Idn	Feet from the	North/South line	Feet from the	East/West line	County	
О	27	21-S	34-E		330	SOUTH	1980	EAST	LEA	
Bottom Hole Location If Different From Surface										
UL or lot No.	Section	Township	Range	Lot Idn	Feet from the	North/South line	Feet from the	East/West line	County	
В	27	21-S	34-E		330	NORTH	1980	EAST	LEA	
Dedicated Acres   Joint or Infill   Consolidation Code   Order No.										
160										

NO ALLOWABLE WILL BE ASSIGNED TO THIS COMPLETION UNTIL ALL INTERESTS HAVE BEEN CONSOLIDATED OR A NON-STANDARD UNIT HAS BEEN APPROVED BY THE DIVISION



# SECTION 27, TOWNSHIP 21 SOUTH, RANGE 34 EAST, N.M.P.M. LEA COUNTY NEW MEXICO



#### DIRECTIONS TO LOCATION

FROM US. HWY. 176 AND CO. RD. C-32 & SAN SIMON GO WEST ON US. HWY. 176 APPROX. 0.25 MILES; TURN LEFT AND GO SOUTH APPROX. 0.1 MILE; TURN RIGHT AT "Y" AND GO SOUTHWEST APPROX. 3.1 MILES; ROAD VEERS LEFT AND GO SOUTH APPROX. 0.5 MILES TO A STAKED ROAD. FOLLOW THE STAKED ROAD WEST 74 FEET TO THE #2H PAD. FORM THE NORTHWEST CORNER OF PAD FOLLOW STAKED ROAD WEST 883 FEET TO THE #1H PAD.



PROVIDING SURVEYING SERVICES
SINCE 1946
JOHN WEST SURVEYING COMPANY
412 N. DAL PASO
HOBBS, N.M. 88240
(575) 393-3117 www.jwsc.biz

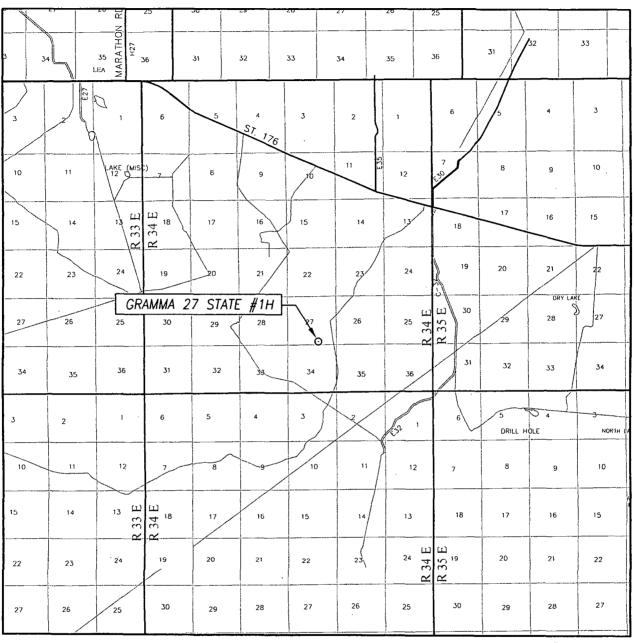
100 0 100 200 Feet

| Scale: 1"=100'

### CAZA OPERATING, LLC.

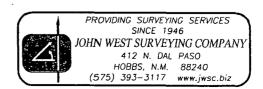
GRAMMA 27 STATE #1H WELL LOCATED 330 FEET FROM THE SOUTH LINE AND 1980 FEET FROM THE EAST LINE OF SECTION 27, TOWNSHIP 21 SOUTH, RANGE 34 EAST, N.M.P.M., LEA COUNTY, NEW MEXICO

# VICINITY MAP

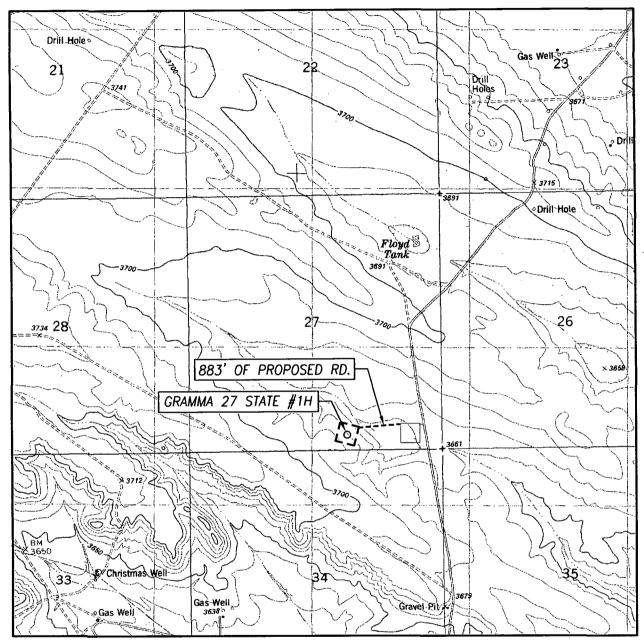


SCALE: 1" = 2 MILES

SEC. <u>27</u>	TWP. <u>21-S</u> RGE. <u>34-E</u>						
SURVEY	N.M.P.M.						
COUNTY	LEA STATE NEW MEXICO						
DESCRIPTION	330' FSL & 1980' FEL						
ELEVATION _	3682'						
OPERATOR _	CAZA OPERATING, LLC.						
LEASE	GRAMMA 27 STATE						



# LOCATION VERIFICATION MAP



SCALE: 1" = 2000'

SEC. <u>27</u> TWP. <u>21-S</u> RGE. <u>34-E</u>

SURVEY\_\_\_\_N.M.P.M.

COUNTY LEA STATE NEW MEXICO

DESCRIPTION 330' FSL & 1980' FEL

ELEVATION\_\_\_\_\_3682'

OPERATOR\_ CAZA OPERATING, LLC.

LEASE\_\_\_\_\_ GRAMMA 27 STATE

U.S.G.S. TOPOGRAPHIC MAP SANSIMON RANCH, NM.

PROVIDING SURVEYING SERVICES
SINCE 1946
JOHN WEST SURVEYING COMPANY
412 N. DAL PASO
HOBBS, N.M. 88240
(575) 393-3117 www.jwsc.biz

CONTOUR INTERVAL:

SANSIMON RANCH, NM. - 10'

NORTH