District I 1625 N. French Dr., Hobbs, NM 88240 State of New Mexico

Form C-102

Phone: (575) 393-6161 Fax: (575) 393-4160 BBS OCD hergy, Minerals & Natural Resources Department OIL CONSERVATION DIVISION

Revised August 1, 2011 Submit one copy to appropriate District Office

311 S. First St., Artesia, NM 88210 Phone: (575) 748-1283 Fax: (575) 748-9720 07 2013

1220 South St. Francis Dr. Santa Fe, NM 87505

☐ AMENDED REPORT

1000 Rio Brazos Road, Aztec, NM 8741 NOV Phone: (505) 334-6178 Fax: (505) 334-6170 District IV

1220 S. St. Francis Dr., Santa Fe, NM 87505 **RECEIVED**Phone: (505) 476-3460 Fax: (505) 476-3462 **RECEIVED**

WELL LOCATION AND ACREAGE DEDICATION PLAT

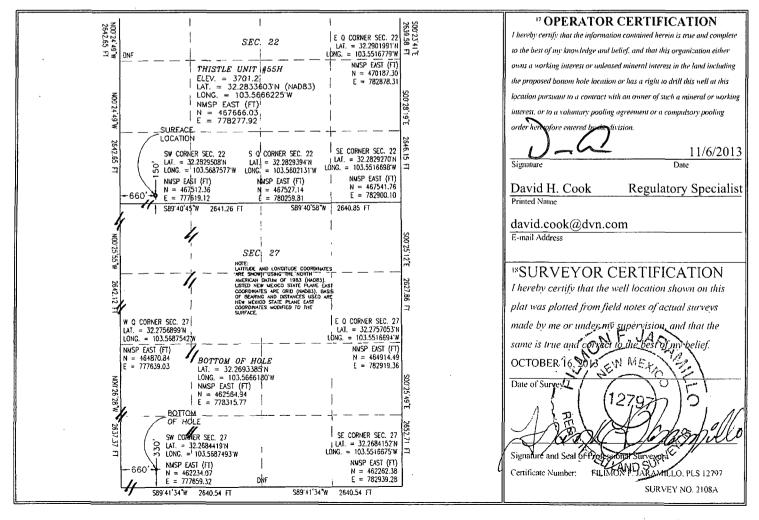
70-024-41	2 Pool Code 59900	3 Pool Name TRIPLE X; BONE SPRING			
⁴ Property Code 30884	⁵ Property Name THISTLE UNIT	⁶ Well Number 55H			
⁷ OGRID N ₀ .	8 Operator Name	⁹ Elevation			
6137	DEVON ENERGY PRODUCTION CO	OMPANY, L.P. 3701.2			

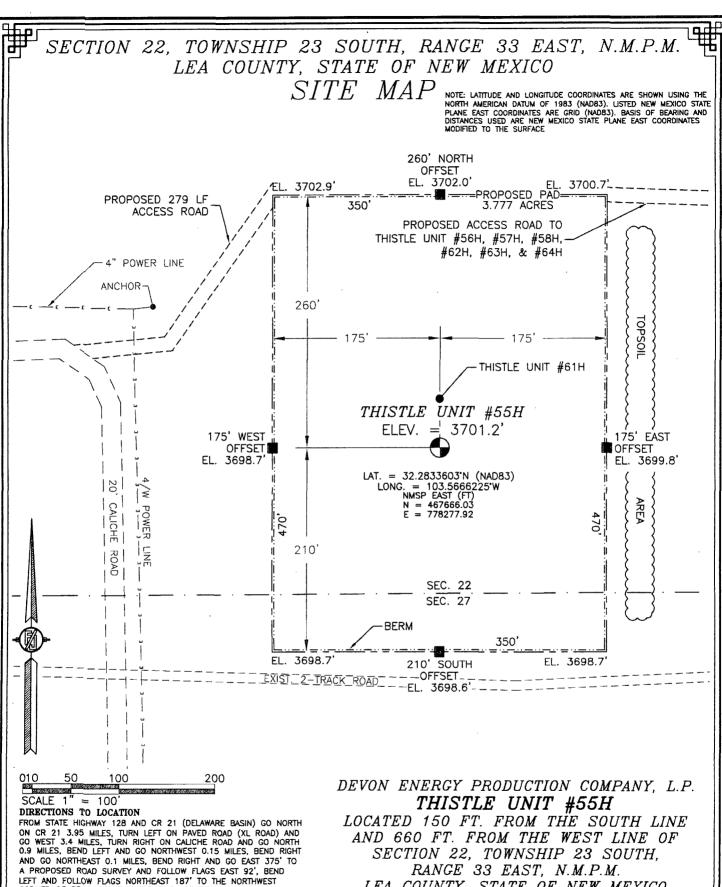
10 Surface Location

	UL or lot no.	Section	Township	Range	Lot Idn	Feet from the	North/South line	Feet from the	East/West line	County	
	M	22	23 S	33 E		150	SOUTH	660	WEST	LEA	
" Bottom Hole Location If Different From Surface											
	UL or lot no.	Section	Township	Range	Lot Idn	Feet from the	North/South line	Feet from the	East/West line	County	
		1	1	1						1	

M	27	23 S	33 E		330	SOUTH	660	WEST	LEA
12 Dedicated Acres	13 Joint o	r Infill	Consolidation	Code 13 O	rder No.		,		
160									

No allowable will be assigned to this completion until all interests have been consolidated or a non-standard unit has been approved by the division.





RANGE 33 EAST, N.M.P.M. LEA COUNTY, STATE OF NEW MEXICO

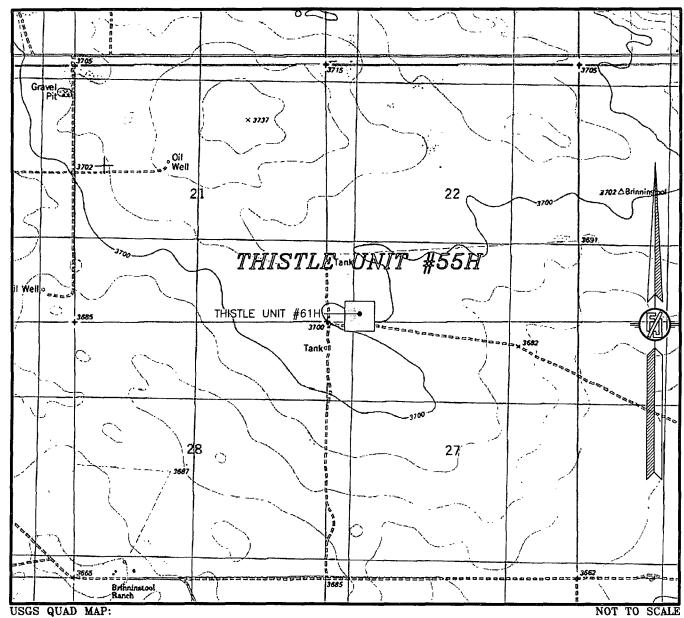
OCTOBER 16, 2013

SURVEY NO. 2108A

MADRON SURVEYING, INC. 301 SOUTH CANAL CARLSBAD, NEW MEXICO

CORNER OF PROPOSED PAD FOR THIS LOCATION.

SECTION 22, TOWNSHIP 23 SOUTH, RANGE 33 EAST, N.M.P.M. LEA COUNTY, STATE OF NEW MEXICO LOCATION VERIFICATION MAP



USGS QUAD MAP: TIP TOP WELLS

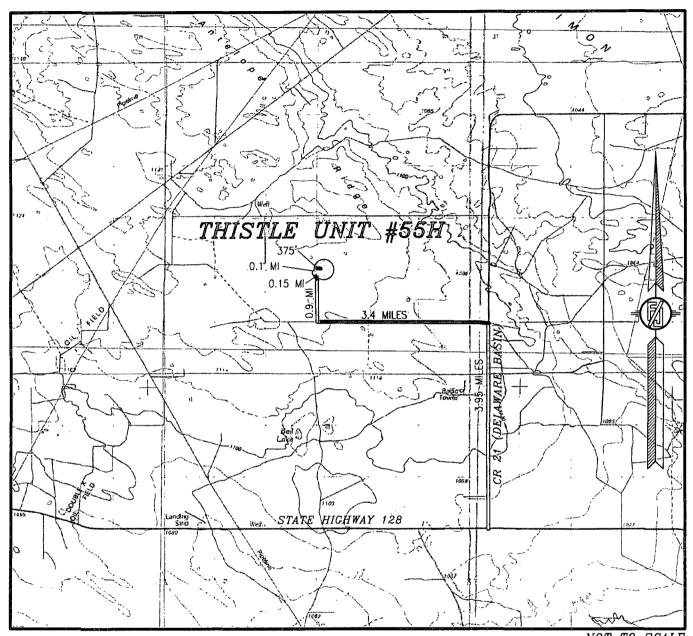
DEVON ENERGY PRODUCTION COMPANY, L.P. THISTLE UNIT #55H

LOCATED 150 FT. FROM THE SOUTH LINE AND 660 FT. FROM THE WEST LINE OF SECTION 22, TOWNSHIP 23 SOUTH, RANGE 33 EAST, N.M.P.M. LEA COUNTY, STATE OF NEW MEXICO

OCTOBER 16, 2013

SURVEY NO. 2108A MADRON SURVEYING, INC. 301 SOUTH CANAL CARLSBAD, NEW MEXICO

SECTION 22, TOWNSHIP 23 SOUTH, RANGE 33 EAST, N.M.P.M. LEA COUNTY, STATE OF NEW MEXICO VICINITY MAP



NOT TO SCALE

DEVON ENERGY PRODUCTION COMPANY, L.P. THISTLE UNIT #55H

LOCATED 150 FT. FROM THE SOUTH LINE AND 660 FT. FROM THE WEST LINE OF SECTION 22, TOWNSHIP 23 SOUTH, RANGE 33 EAST, N.M.P.M. LEA COUNTY, STATE OF NEW MEXICO

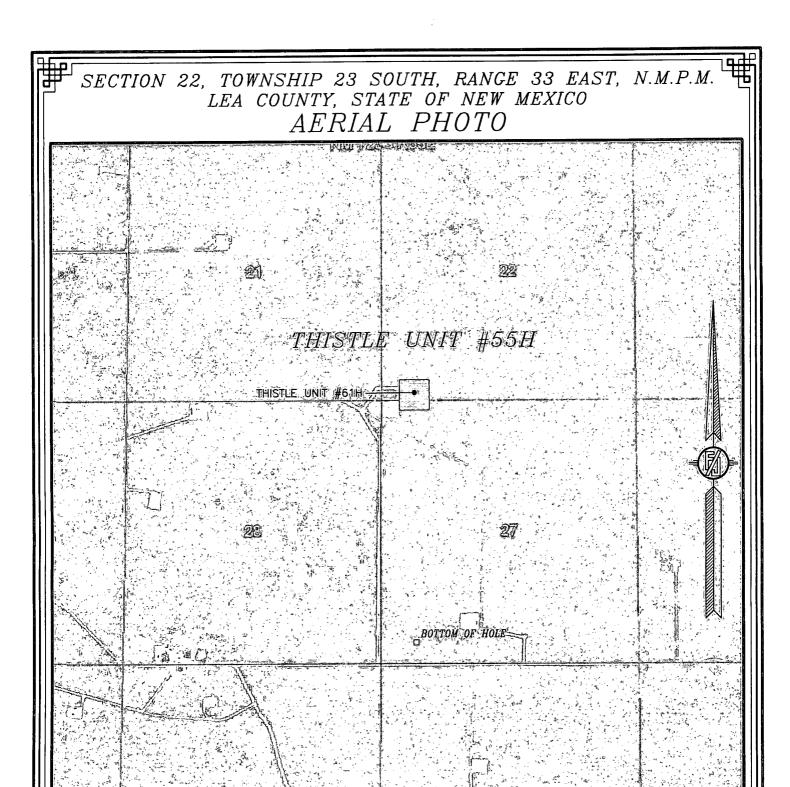
OCTOBER 16, 2013

DIRECTIONS TO LOCATION

FROM STATE HIGHWAY 128 AND CR 21 (DELAWARE BASIN) GO NORTH ON CR 21 3.95 MILES, TURN LEFT ON PAVED ROAD (XL ROAD) AND GO WEST 3.4 MILES, TURN RIGHT ON CALICHE ROAD AND GO NORTH O.9 MILES, BEND LEFT AND GO NORTHWEST 0.15 MILES, BEND RIGHT AND GO NORTHEAST 0.1 MILES, BEND RIGHT AND GO EAST 375' TO A PROPOSED ROAD SURVEY AND FOLLOW FLAGS EAST 92', BEND LEFT AND FOLLOW FLAGS NORTHEAST 187' TO THE NORTHWEST CORNER OF PROPOSED PAD FOR THIS LOCATION.

SURVEY NO. 2108A

MADRON SURVEYING, INC. 301 SOUTH CANAL CARLSBAD, NEW MEXICO



NOT TO SCALE AERIAL PHOTO: GOOGLE EARTH MARCH 2012

DEVON ENERGY PRODUCTION COMPANY, L.P. THISTLE UNIT #55H

LOCATED 150 FT. FROM THE SOUTH LINE AND 660 FT. FROM THE WEST LINE OF SECTION 22, TOWNSHIP 23 SOUTH, RANGE 33 EAST, N.M.P.M. LEA COUNTY, STATE OF NEW MEXICO

OCTOBER 16, 2013

SURVEY NO. 2108A

MADRON SURVEYING, INC. 301 SOUTH CANAL CARLSBAD, NEW MEXICO