District I 1625 N. French Dr., Hobbs, NM 88240 Phone: (575) 393-6161 Fax: (575) 393-0720 District II 811 S. First St., Artesia, NM 88210 Phone: (575) 748-1283 Fax: (575) 748-9720 District III 1000 Rio Brazos Road, Aztec, NM 87410 Phone: (505) 334-6178 Fax: (505) 334-6170 District IV 1220 S. St. Francis Dr., Sante Fe, NM 87505 Phone: (505) 476-3460 Fax: (505) 476-3462

State of New Mexico

PLOS CENERGY, Minerals & Natural Resources
Department

PEB 02 ONSERVATION DIVISION
1220 South St. Francis Dr.

FORM C-102
Revised August 1, 2011
Submit one copy to appropriate
District Office

AMENDED REPORT

WELL LOCATION AND ACREAGE DEDICATION PLAT

Sante Fe, NM 87505

'API Number			- 1	Pool Code		³ Pool Name					
30-015-025-42403 97900					R	Red Hills; Upper Bone Spring Shale					
⁴ Property Code						Well Number					
314172 HAW!					HAWK 26	5 FED	#10H				
OGRID No. 8Ope					⁸ Operator N	lame	⁹ Elevation				
7377 EOG RES					G RESOUR	CES, INC.	3538'				
¹⁰ Surface Location											
UL or lot no.	Section	Township	Range	Lot Idn	Feet from the	North/South line	Feet from the	East/West line	County		
P	26	24-S	33-E		500'	SOUTH	685'	EAST	LEA		

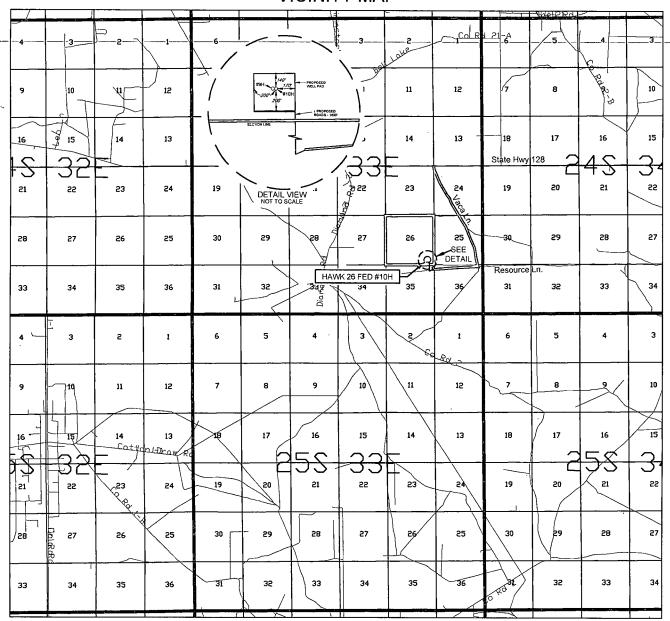
UL or lot no.	Section	Township	Range	Lot Idn	Feet from the	North/South line	Feet from the	East/West line	County
P	35	24-S	33-E	-	230'	SOUTH	380'	EAST	LEA
12Dedicated Acres	¹³ Joint or I	nfill 14C	onsolidation Co	ie ¹⁵ Ord	er No.		_		
160									

No allowable will be assigned to this completion until all interests have been consolidated or a non-standard unit has been approved by the division.

16						
l ^{**} 27	26	<u>.</u>	26	25		¹⁷ OPERATOR CERTIFICATION
1					l	I hereby certify that the information contained herein is true and complete
1	1 1		ľ		1	to the best of my knowledge and belief, and that this organization either
1						owns a working interest or unleased mineral interest in the land including
1						the proposed bottom hole location or has a right to drill this well at this
ļ	 		 		 	location pursuant to a contract with an owner of such a mineral or
1]					working interest, or to a voluntary pooling agreement or a compulsory
1 1	1					pooling order heretofore entered by the division.
i i]	SURFACE LOCATION				1
]	1	NEW MEXICO EAST				1
i i	{	NAD 1927				
		X=746582				A / / / / / / / / / / / / / / / / / / /
1	ł	Y=431058			1	Than War 4/7/14
1.	1	LAT.: N 32.1825853			1	Signature Date
1]	LONG.: W 103.5363209	J	1		/
] [λ			. Stan Wagner
			 \ 		<u> </u>	Printed Name
1			#10H S.H.L.	<i>-685'</i>	i	118100 118110
1 1		#8H S.H.L.	808'		00 070	
1	#1H S.H.L. 2 #2H S.H.L.	S.H.L.	000	AZ = 14 594.		
<u> </u>	S.H.L.	#4H S.H.L. #6H 500	سبه ۲ <i>۲سیا</i> ل	F 557.	ľ	E-mail Address
27	26 / s.H.L	#5H #6H 500	26	ļ		[·
34	35		MINGRI	136		10
34	33	330		/30		¹⁸ SURVEYOR CERTIFICATION
1	1	<u></u>		N	i ' I	I hereby certify that the well location shown on this
1	1 1 1	UPPER MOST PERF.	1/1 1/2	380'	1 1	plat was plotted from field notes of actual surveys
1		NEW MEXICO EAST NAD 1927	K41 K2			li i i i i i i i i i i i i i i i i i i
		X=746892	V/12 V/			made by me or under my supervision, and that the
1	1 1 1 1		[K/X]⊈ . K/X	}	1 1	same is true to the best of my belief.
1		Y=430550	N / S & N /			
1		LONG.: W 103,5353334	アンボ デルク			92408V2011
	1		1/10 SN/			The state of the s
1	' '	AREA		1		Date of Survey Signature and Sand of Professional Survey
 	 			.	 	Date of Survey Signature and Sand of Professional Survey Signature and Sand of Professional Survey S
1	1 : :	BOTTOM HOLE LOCATION 330		330'	ER MOST PERF.	/ */\$`/\``C\\\\
1	1	NEW MEXICO EAST NAD 1927	K X \$6 7		MEXICO EAST	
1	1 1 1	X=746929	K XI 1220 (NAD 1927	(18329) _[m]
1	1 ! !	Y=425510	K125 V1		X=746928	1 1 1 1 1 1 1 1 1 1 1 1 1 1 1 1 1 1 1 1
		LAT.: N 32.1673270			Y=425610	18329 &
		LONG.: W 103.5353329		LAT.	: N 32.1676019	
		330	X / 13 16 /	LONG.	.: W 103.5353329	TONAL SUP
		330	DKSXU \ IV !	380		ONAL S
		#8H \ B.H.L.	KX /	380'		
34	#1HO #2H 0 #3H	#4HO #5UO #6UO #7UO	NAXXX	230'		Certificate Number
34	B.H.L. B.H.L. B.H.L.	0 #4HO #5HO #6HO #7HO 0	V B.H.L	[200	<u> </u>	

FER 0 3 2015

EXHIBIT 2 VICINITY MAP

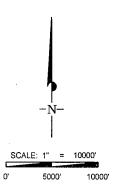


eog resources, inc.

LEASE NAME & W	ELL NO.:	HAWK 26 FED #10H						
SECTION26	_ TWP24-S	. RGE_	33-E	SURVEY .	N.M.P.M.			
COUNTY	LEA		STATE _	۸	IM			
DESCRIPTION _		500' FSL & 685' FEL						
DISTANCE & DIRE	DISTANCE & DIRECTION FROM INT. OF NM-18 N & NM-128, GO WEST							
ON NM-128 W ±2	2.0 MILES, THEN	NCE SO	ио нту	/ACA LN. ±2	2.3 MILES,			
THENCE WEST ON RESOURCE LN. ±0.9 MILES, THENCE SOUTH ON								
PROPOSED ROAD ±515 FEET, THENCE NORTH ON PROPOSED ROAD								
±995 FEET, THENCE WEST ON PROPOSED ROAD ±380 FEET,								
TO A POINT ±270 FEET SOUTH OF THE LOCATION.								

THIS PROPOSED LOCATION SHOWN HEREON HAS BEEN SURVEYED ON THE GROUND UNDER MY SUPERVISION AND PREPARED ACCORDING TO THE EVIDENCE FOUND AT THE TIME OF SURVEY, AND DATA PROVIDED BY EOG RESOURCES, INC. THIS CERTIFICATION IS MADE AND LIMITED TO THOSE PERSONS OR ENTITIES SHOWN ON THE FACE OF THIS PLAT AND IS NON-TRANSFERABLE. THIS SURVEY IS CERTIFIED FOR THIS TRANSACTION ONLY.

ALL BEARINGS, DISTANCES, AND COORDINATE VALUES CONTAINED HEREON ARE GRID BASED UPON THE NEW MEXICO STATE PLANE COORDINATE SYSTEM, EAST ZONE OF THE NORTH AMERICAN DATUM 1927, U.S. SURVEY FEET.





1400 EVERMAN PARKWAY, Ste. 197 • FT. WORTH, TEXAS 76140 TELEPHONE: (817) 744-7512 • FAX (817) 744-7548 2903 NORTH BIG SPRING • MIDLAND, TEXAS 79705 TELEPHONE: (432) 682-1653 OR (800) 767-1653 • FAX (432) 682-1743 WWW.TOPOGRAPHIC.COM

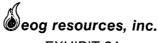
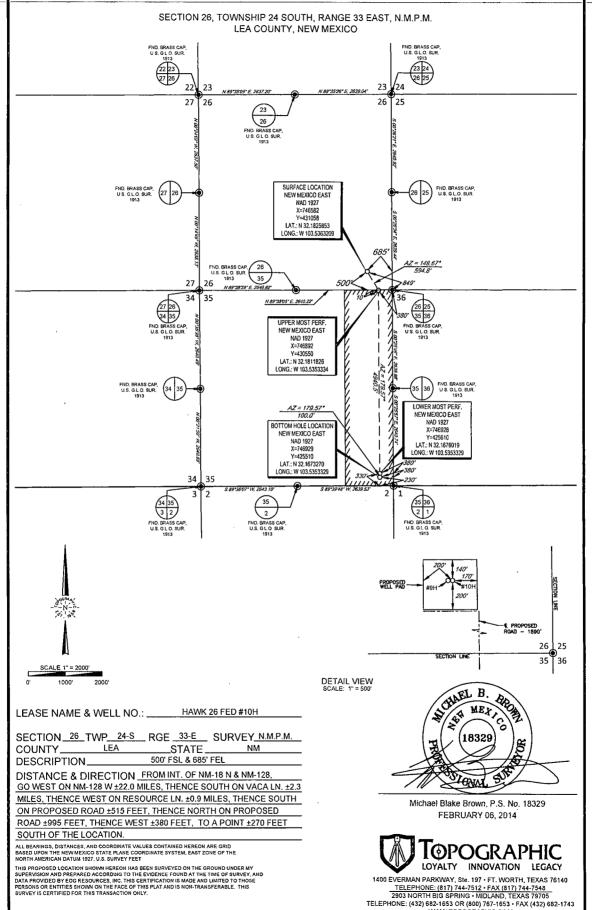
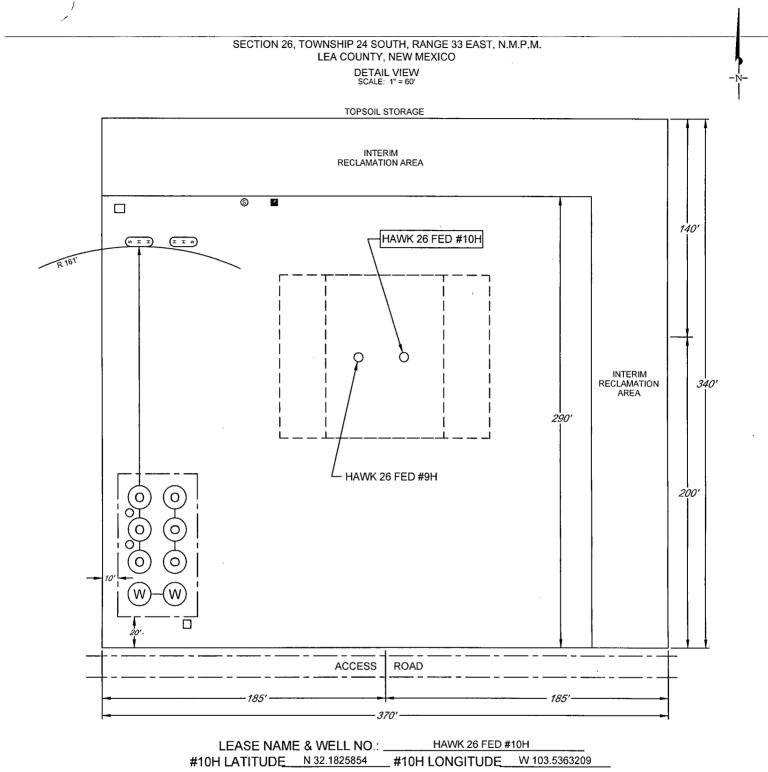


EXHIBIT 2A



WWW.TOPOGRAPHIC.COM

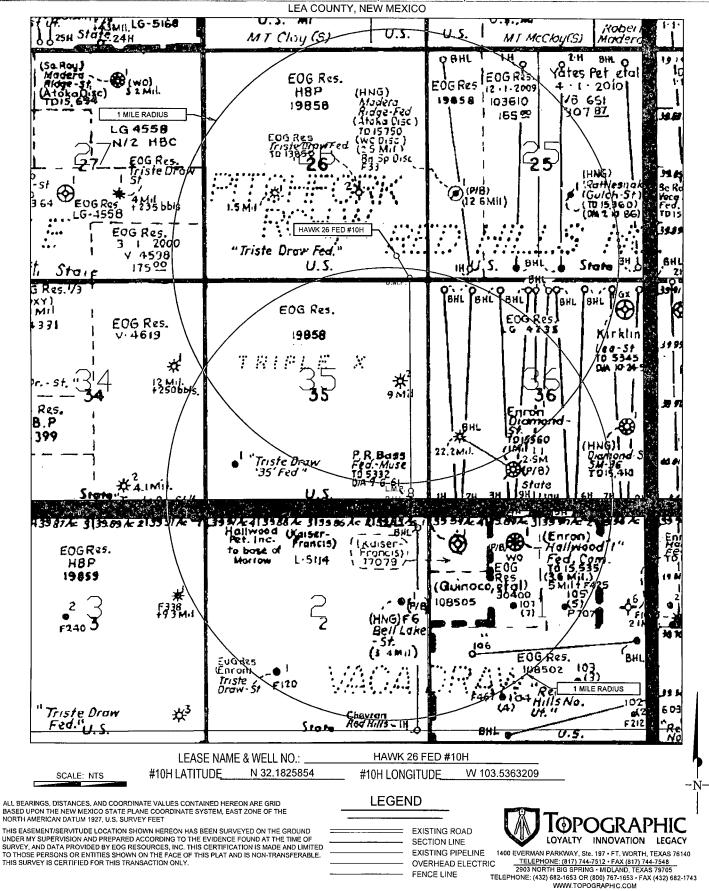
EXHIBIT 2CRECLAMATION AND FACILITY DIAGRAM - PRODUCTION FACILITIES DIAGRAM



LEGEND								
<u> </u>	500 BBL OIL TANK	S	FLARE SEPARATOR					
W	500 BBL WATER TANK		VRU					
H	36 x 15 HEATER/ SEPARATOR	0	48 X 25 VRT					
(3)	SEPARATOR		FP FLARE					
			OP FLARE					

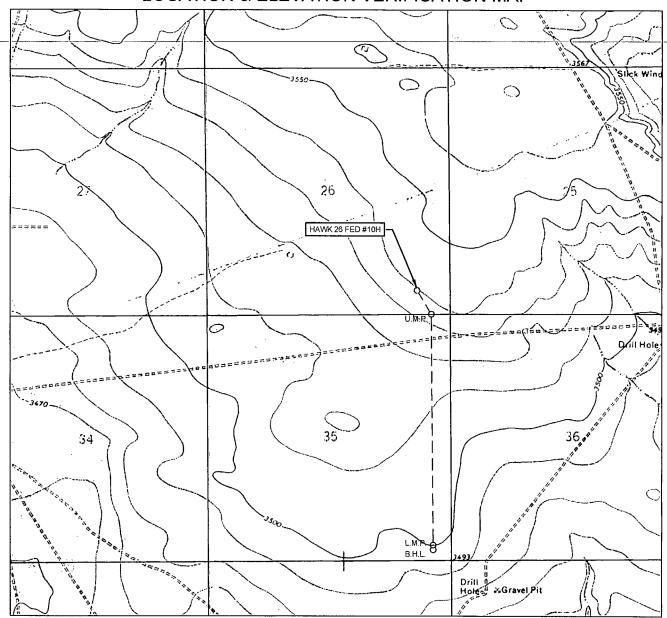
eog resources, inc.

SECTION 26, TOWNSHIP 24 SOUTH, RANGE 33 EAST, N.M.P.M.



FENCE LINE

LOCATION & ELEVATION VERIFICATION MAP





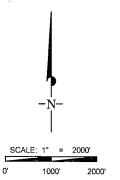
LEASE NAME & WELL NO.: HAWK 26 FED #10H

 SECTION
 26
 TWP
 24-S
 RGE
 33-E
 SURVEY
 N.M.P.M.

 COUNTY
 LEA
 STATE
 NM
 ELEVATION
 3538'

 DESCRIPTION
 500' FSL & 685' FEL

LATITUDE N 32.1825853 LONGITUDE W 103.5363209





THIS PROPOSED LOCATION SHOWN HEREON HAS BEEN SURVEYED ON THE GROUND UNDER MY SUPERVISION AND PREPARED ACCORDING TO THE EVIDENCE FOUND AT THE TIME OF SURVEY, AND DATA PROVIDED BY EOG RESOURCES, INC. THIS CERTIFICATION IS MADE AND LIMITED TO THOSE PERSONS OR ENTITIES SHOWN ON THE FACE OF THIS PLAT AND IS NON-TRANSFERABLE. THIS SURVEY IS CERTIFIED FOR THIS TRANSACTION ONLY.

ALL BEARINGS, DISTANCES, AND COORDINATE VALUES CONTAINED HEREON ARE GRID BASED UPON THE NEW MEXICO STATE PLANE COORDINATE SYSTEM, EAST ZONE OF THE NORTH AMERICAN DATUM 1927, U.S. SURVEY

1400 EVERMAN PARKWAY, Ste. 197 • FT. WORTH, TEXAS 76140

TELEPHONE: (817) 744-7512 • FAX (817) 744-7548

2903 NORTH BIG SPRING • MIDLAND, TEXAS 79705

TELEPHONE: (432) 682-1653 OR (800) 767-1653 • FAX (432) 682-1743

WWW.TOPOGRAPHIC.COM

SCALE 1" = 1000' **EXHIBIT 5** 1000' SECTION 26 & 35, TOWNSHIP 24 SOUTH, RANGE 33 EAST, N.M.P.M. LEA COUNTY, NEW MEXICO HAWK 26 FED #1H-#10H LEASE INFRASTRUCTURE MAP 2-TRACK RD. 23 24 22 23 26 27 26 PROPOSED ROAD -TOTAL FOOTAGES TO EACH PAD SITE 1-4" POLY GAS LIFT LINE -TOTAL FOOTAGE 10,424 FT -(WORKING PRESSURE 75-125 PSI) HAWK 26 FED #1H & #2H HAWK 26 FED #3H & #4H HAWK 26 FED #5H & #6H HAWK 26 FED #7H & #8H HAWK 26 FED #9H & #10H ELECTRIC LINE -TOTAL FOOTAGE 10,424 FT U.S.A. HAWK 26 HAWK 26 HAWK 26 FED #1H FED #2H FED #3H FED #4H HAWK 26 HAWK 26 HAWK 26 HAWK 26 HAWK 26 HAWK 26 FED #5H FED #6H FED #7H FED #8H FED #9H FED #10H SEE DETAIL SEE DETAIL 27 26 34 35 36 35 HAWK 35 FED #2H HAWK 35 FED #4H HAWK 35 FED #6H 4 -0 HAWK 35 FED #5H RESOURCE LN. LEASE RD. 펢 TRISTE DRAW U.S.A. DETAIL VIEW A DETAIL VIEW B REVISION: HAWK 26 FED #1H-#10H LEASE INFRASTRUCTURE 35 DATE MAP DATE: 03/13/14 FILE: SX_HAWX26FED_1H-10H_INFRASTRUCTURE_MA

DRAWN BY:

SHEET:

A.C.C.

1 OF 1