District I 1625 N. French Dr., Hobbs, NM 88240 Phone: (575) 393-6161 Fax: (575) 393-0720 District II 811 S. First St., Artesia, NM 88210 Phone: (575) 748-1283 Fax: (575) 748-9720 District III 1000 Rio Brazos Road, Aztec, NM 87410	FIGERS State of New Mexico FIGERS Energy, Minerals & Natural Resources Department Department FFB OIL CONSERVATION DIVISION	FORM C-102 Revised August 1, 2011 Submit one copy to appropriate District Office
Phone: (505) 334-6178 Fax: (505) 334-6170 <u>District IV</u> 1220 S. St. Francis Dr., Sante Fe, NM 87505 Phone: (505) 476-3460 Fax: (505) 476-3462	1220 South St. Francis Dr. Sante Fe, NM 87505	AMENDED REPORT

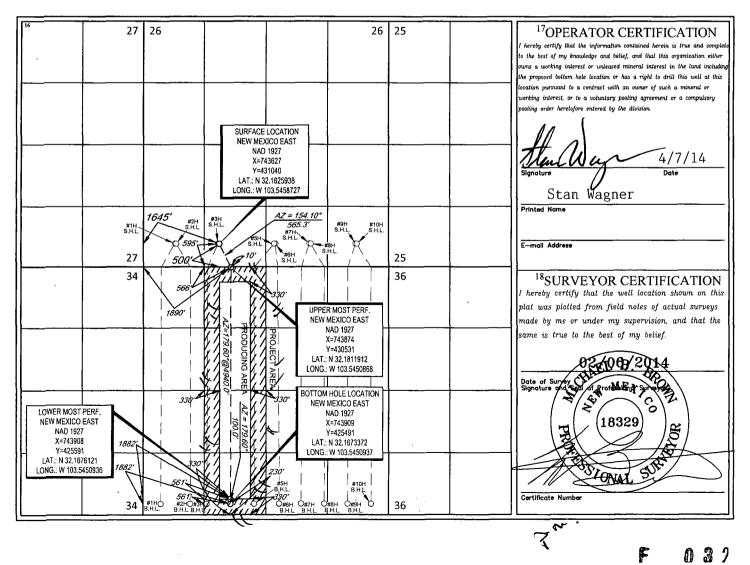
2.4

4

		W	ELL LO	CATION	NAND ACRI	EAGE DEDICA	ATION PLA'	Γ		
¹ API Number				² Pool Code		³ Pool Name				
30-02	25-42	42397 97900 Red Hills; Upper Bo					er Bone Spr	ing Shale		
⁴ Property (Code	5Pro			⁵ Property Na	operty Name			Vell Number	
3141	77	HAWK 26 FED						#4H		
⁷ OGRID	No.	⁸ Operator Name						⁹ Elevation		
7377		EOG RESOURCES, INC. 35					3518'			
<u>,,,,,,,,,,,,,,,,,,,,,,,,,,,,,,,,,,,,,</u>					¹⁰ Surface Lo	cation				
UL or lot no.	Section	Township	Range	Lot Idr	Feet from the	North/South line	Feet from the	East/West line	County	
N	26	24-S	33-E	-	500'	SOUTH	1645'	WEST	LEA	
h	·	·								
III. or lot no.	Section	Townshin	Dongo	L of Ida	Feet from the	North/South line	Feet from the	Fact/Wast line	County	

UL or lot no. N	Section 35	Township 24–S	Range 33–E	Lot Idn —	Feet from the 230'	North/South line SOUTH	Feet from the 1882'	East/West line WEST	County LEA
¹² Dedicated Acres	¹³ Joint or I	nfill ¹⁴ Co	nsolidation Cod	ie ¹⁵ Ord	er No.				
160									

No allowable will be assigned to this completion until all interests have been consolidated or a non-standard unit has been approved by the division.



Ţ

VICINITY MAP റപ A .3 ALE Baba2-B State Hwy 128 S \frown DETAIL VIEW ie Se à ອກ SEE DETAIL 创 Resource Ln. HAWK 26 FED #4H Diamo 36⁄ 4 ` з з Cott UDrawk Ð Ć \mathbf{P} S) -€ /28 ð

EXHIBIT 2

leog resources, Inc.

₫.

- ..

LEASE NAME & WELL NO.: _____ HAWK 26 FED #4H

SECTION26		_ RGE	SURVEYN.M.P.M.
COUNTY	LEA	STATE	NM
DESCRIPTION		500' FSL & 1645	'FWL

 DISTANCE & DIRECTION
 FROM INT. OF NM-18 N & NM-128,

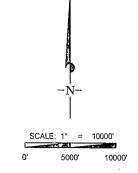
 GO WEST ON NM-128 W ±22.0 MILES, THENCE SOUTH ON

 VACA LN. ±2.3 MILES, THENCE WEST ON RESOURCE LN. ±1.5

 MILES, TO A POINT ±1250 FEET SOUTH OF THE LOCATION.

THIS PROPOSED LOCATION SHOWN HEREON HAS BEEN SURVEYED ON THE GROUND UNDER MY SUPERVISION AND PREPARED ACCORDING TO THE EVIDENCE FOUND AT THE TIME OF SURVEY, AND DATA PROVIDED BY EOG RESOURCES, INC. THIS CERTIFICATION IS MADE AND LIMITED TO THOSE PERSONS OR ENTITIES SHOWN ON THE FACE OF THIS PLAT AND IS NON-TRANSFERABLE. THIS SURVEY IS CERTIFIED FOR THIS TRANSACTION ONLY.

ALL BEARINGS, DISTANCES, AND COORDINATE VALUES CONTAINED HEREON ARE GRID BASED UPON THE NEW MEXICO STATE PLANE COORDINATE SYSTEM, EAST ZONE OF THE NORTH AMERICAN DATUM 1927, U.S. SURVEY FEET.





1400 EVERMAN PARKWAY, Ste. 197 • FT. WORTH, TEXAS 76140 <u>TELEPHONE:</u> (817) 744-7512 • FAX (817) 744-7548 2903 NORTH BIG SPRING • MIDLAND, TEXAS 79705 TELEPHONE: (432) 682-1653 OR (800) 767-1653 • FAX (432) 682-1743 WWW.TOPOGRAPHIC.COM

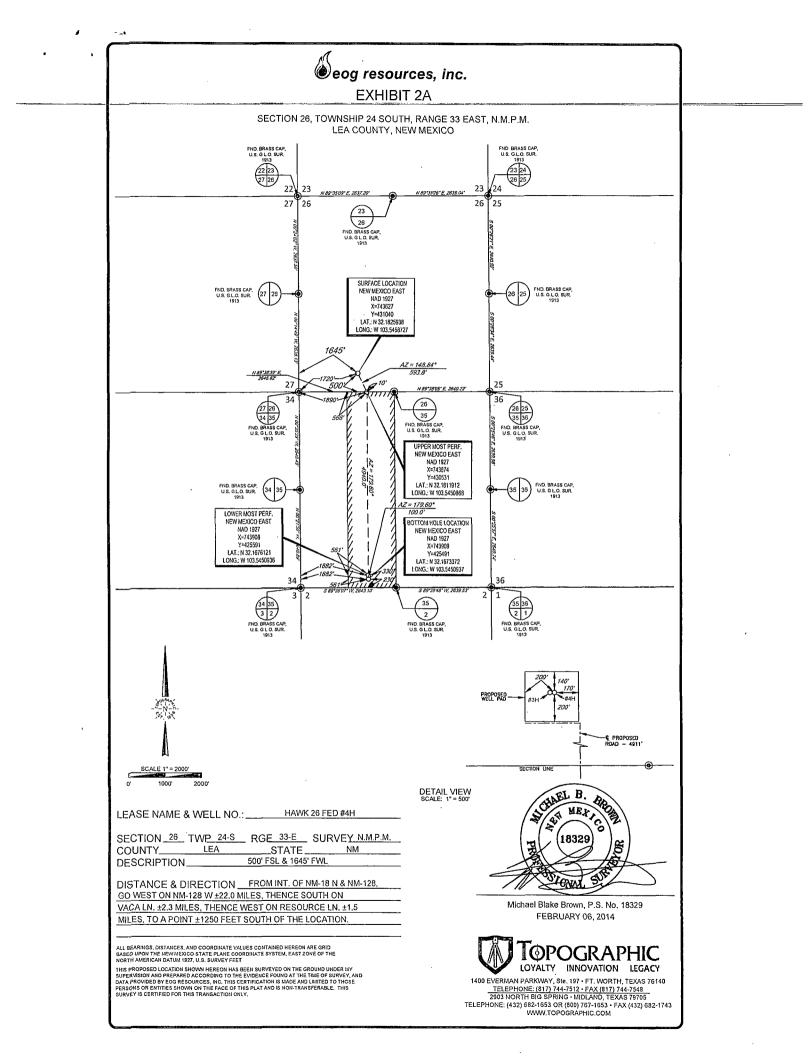
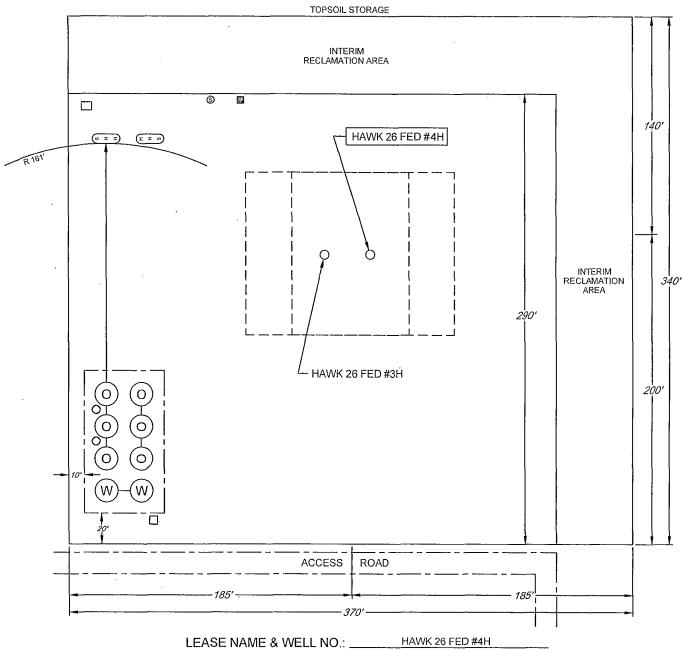


EXHIBIT 2C

RECLAMATION AND FACILITY DIAGRAM - PRODUCTION FACILITIES DIAGRAM

SECTION 26, TOWNSHIP 24 SOUTH, RANGE 33 EAST, N.M.P.M. LEA COUNTY, NEW MEXICO DETAIL VIEW SCALE: 1" = 60'

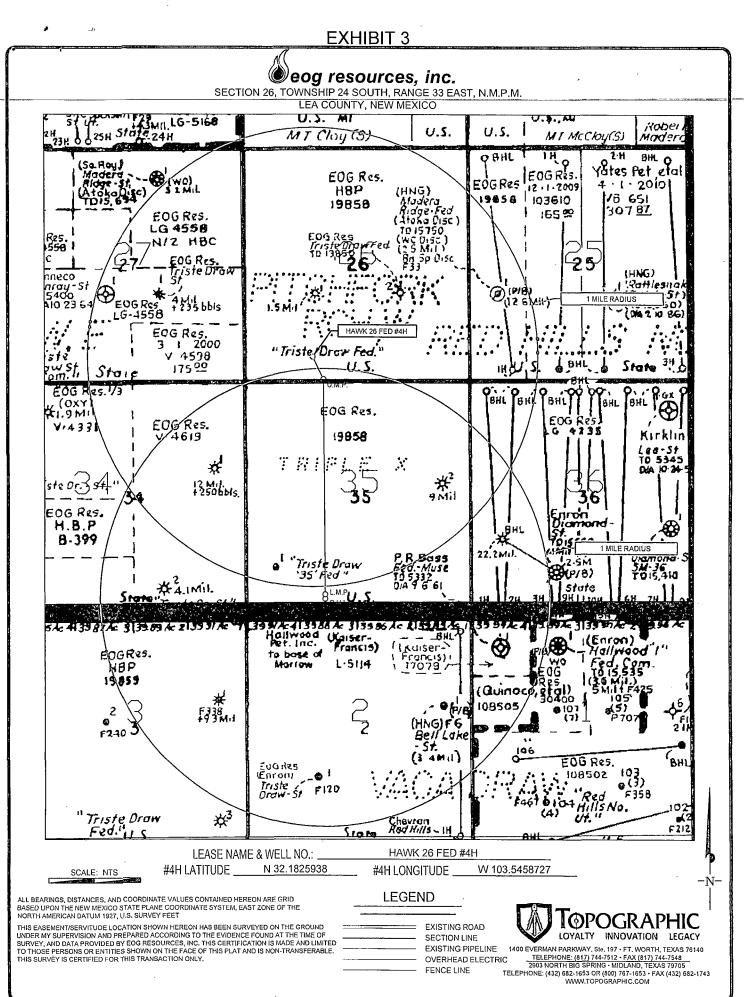


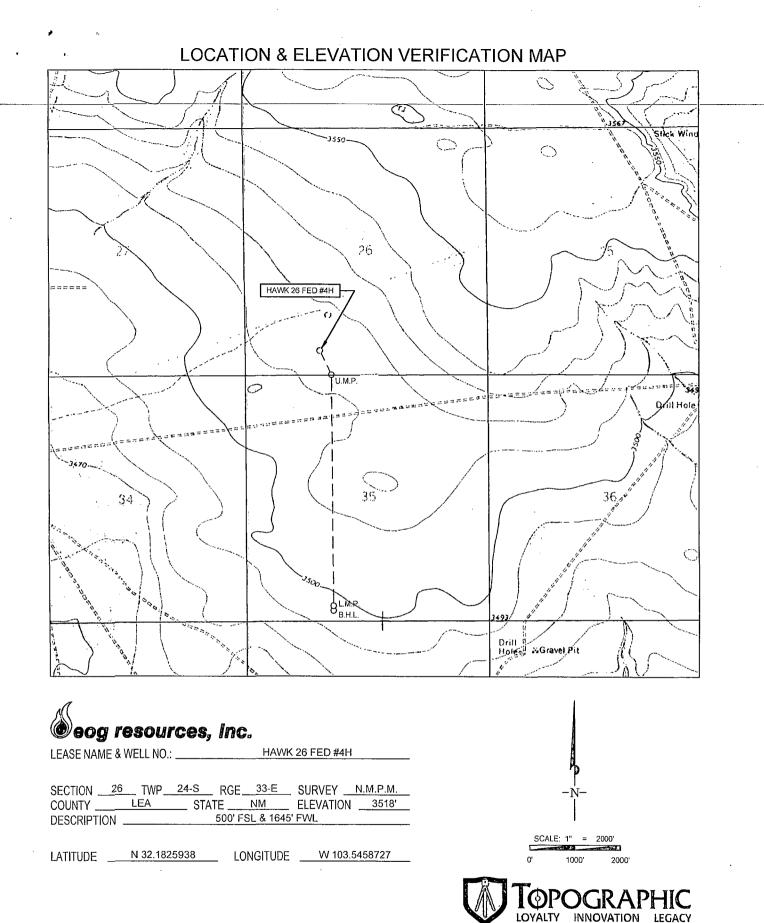
#4H LATITUDE <u>N 32.1825938</u> #4H LONGITUDE <u>W 103.5458727</u>

LEGEND

د نب

\odot	500 BBL OIL TANK	S	FLARE SEPARATOR
\bigotimes	500 BBL WATER TANK		VRU
E I	36 x 15 HEATER/ SEPARATOR	0	48 X 25 VRT
ß	SEPARATOR		FP FLARE
		2	OP FLARE





THIS PROPOSED LOCATION SHOWN HEREON HAS BEEN SURVEYED ON THE GROUND UNDER MY SUPERVISION AND PREPARED ACCORDING TO THE EVIDENCE FOUND AT THE TIME OF SURVEY, AND DATA PROVIDED BY EOG RESOURCES, INC. THIS CERTIFICATION IS MADE AND LIMITED TO THOSE PERSONS OR ENTITIES SHOWN ON THE FACE OF THIS PLAT AND IS NON-TRANSFERABLE. THIS SURVEY IS CERTIFIED FOR THIS TRANSACTION ONLY.

ALL BEARINGS, DISTANCES, AND COORDINATE VALUES CONTAINED HEREON ARE GRID BASED UPON THE NEW MEXICO STATE PLANE COORDINATE SYSTEM, EAST ZONE OF THE NORTH AMERICAN DATUM 1927, U.S. SURVEY FEET.

1400 EVERMAN PARKWAY, Ste. 197 • FT. WORTH, TEXAS 76140 <u>TELEPHONE:</u> (817) 744-7512 • FAX (817) 744-7548 2903 NORTH BIG SPRING • MIDLAND, TEXAS 79705 TELEPHONE: (432) 682-1653 OR (800) 767-1653 • FAX (432) 682-1743 • WWW.TOPOGRAPHIC.COM

