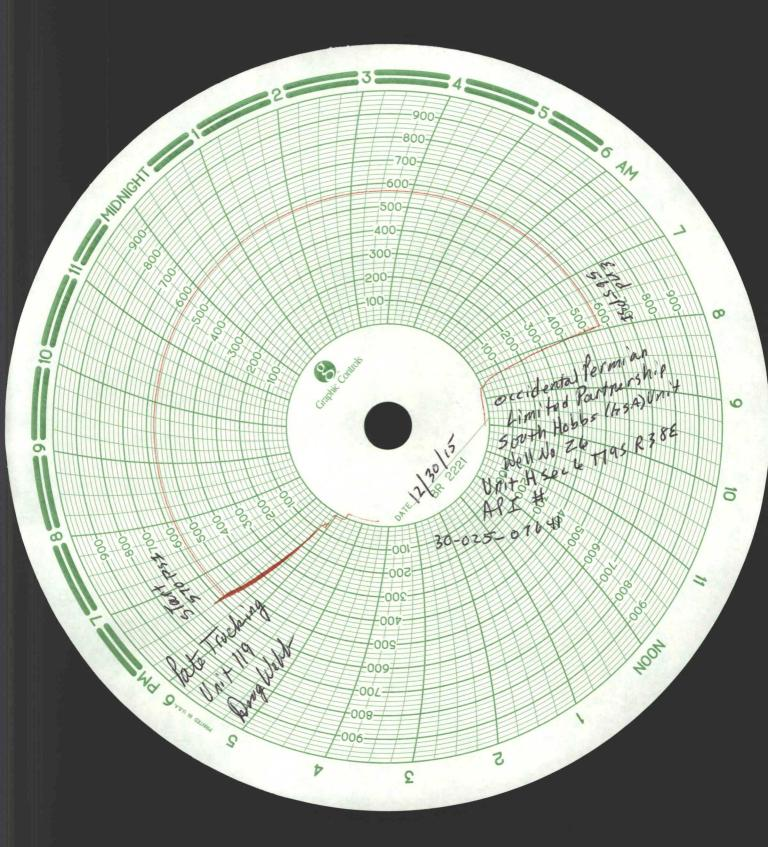
State of New Mexico Energy, Minerals and Natural Resources Department

Form C-103 Revised 5-27-2004

FILE IN TRIPLICATE	OIL CONSERVATION DIVISION	ON
DISTRICT I 1625 N. French Dr. , Hobbs, NM 88240	1220 South St. Francis Dr. Santa Fe, NM 87505	WELL API NO. 30-025-07641 ✓
DISTRICT II		5. Indicate Type of Lease
1301 W. Grand Ave, Artesia, NM 88210		STATE X FEE
DISTRICT III		6. State Oil & Gas Lease No.
1000 Rio Brazos Rd, Aztec, NM 87410		
	AND REPORTS ON WELLS	ease Name or Unit Agreement Name
(DO NOT USE THIS FORM FOR PROPOSAL	LS TO DRILL OR TO DEEPEN OR PLUG BOOK OF	South Hobbs (G/SA) Unit
DIFFERENT RESERVOIR. USE "APPLICA"	TION FOR PERMIT" (Form C-101) for such proposals.)	Section 6
Type of Well: Oil Well Ga	as Well Other Temporarily Abandoned	SWED No. 26
2. Name of Operator Occidental Permian Ltd.	RECI	9. OGRID No. 157984
3. Address of Operator		10. Pool name or Wildcat Hobbs (G/SA)
HCR 1 Box 90 Denver City, TX 79323		110003 (0/071)
4. Well Location		
Unit Letter H : 1650 Feet	From The North 480	Feet From The East Line
Section 6	Township 19-S Range	38-E NMPM Lea County
	Elevation (Show whether DF, RKB, RT GR, etc.) 1' RDB	
Pit or Below-grade Tank Application	or Closure	
Pit Type Depth of Ground Water	Distance from nearest fresh water well	Distance from nearest surface water
	-Grade Tank: Volume bbls; Construction	
12 Check Appro		0.1 7
E-PERMITTING <swdi< td=""><td>opriate Box to Indicate Nature of Notice, Repor</td><td>SUBSEQUENT REPORT OF:</td></swdi<>	opriate Box to Indicate Nature of Notice, Repor	SUBSEQUENT REPORT OF:
CONVERSION RBD	A MARTINE N	
		ALTERING CASING
	COMMENCE DRILLIN	NG OPNS. PLUG & ABANDONMENT
CSNGENVIROCH	GLOC CASING TEST AND C	CEMENT JOB
INT TO PA P&A NRF	AR OTHER: Casing in	ntegrity test/TA status request X
	(Clearly state all pertinent details, and give pertinent tiple Completions: Attach wellbore diagram of prop	t dates, including estimated date of starting any
	tiple Completions. Attach wendore diagram of prop	posed completion of recompletion.
Date of test: 12/30/2015	This A	
Pressure readings: Initial – 570 PSI Ending	This Approval of Tem Abandonment Expire	nporary 130
Lanath of tasts 20 minutes	Abandonment Expire	35_12/ 20 /20/6
Length of test: 30 minutes		1
Witnessed: No		
I hereby certify that the information above is true and c	complete to the best of my knowledge and belief. I further	certify that any pit or below-grade tank has been/will be
constructed or		
closed according to NMOCD guidelines		ernative OCD-approved
\sim	plan	
SIGNATURE / NO M	TITLE Administr	rative Associate DATE 01/25/2016
TYPE OR PRINT NAME Mendy A. Johnson	E-mail address: mendy johnson@ox	
For State Use Only		
APPROVED BY	Down TITLE DUST	SUPPLIED 127/201
	THE TOTAL	DATE TO THE
CONDITIONS OF APPROVAL IF ANY:		

JAN 28 2016


Col





SHU 26

API# 30-025-07641



10-3/4" 40.5# @ 361' cmt'd w/300 sxs TOC @ Surface (Circ.)

Spot 35' on top of CIBP @ 3848'

Plugged Back perfs: 4011-4118' SQZD behind liner: 3942-4180' 7" 22# @ 4074' cmt'd w/ 800 sxs TOC @ 1800' (CBL)

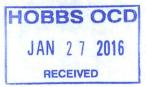
4-1/2" 10.5# @3964-4199' cmt'd w/ 50sks TOC @3964'

PBTD @ 3927' TD @ 4265'

American Valve & Meter, Inc.

1113 W. BROADWAY

P.O. BOX 166 HOBBS, NM 88240



IV. I all I I uching	T0:	Pate	Trucking	
----------------------	-----	------	----------	--

DATE: 12/15/15

This is to certify that:

I, Tony Flores

Technician for American Valve & Meter Inc.

has checked the calibration of the following instrument.

8"_Pressure recorder

Ser.# 12517

at these points.

Pressure	44
Pressure	#

Temperature *or Pressure #

Test	Found	Left	Test	Found	Left-
- 0	-	- 0	W 1_	-	
- 500	-	- 500	2	-	
- 700	-	- 700	-	_	_
- 1000	-	- 1000	_	-	
- 200	-	- 200	- 6	-	- 1
- 0	-	- 0			

Remarks:

Signature