
1625 N. French Dr., Hobbs. NM 882410BBS OCD Phone: (575) 393-6161 Fax: (575) 3940120BBS State of New Mexico Form C-102 Revised August 1, 2011 Energy, Minerals & Natural Resources Department 811 S. First St., Artesia, NM 88210
Phone: (575) 748-1283 Fax: (575) 748-9720 AUG 16 2017 OIL CONSERVATION DIVISION Submit one copy to appropriate District Office District III 1220 South St. Francis Dr. 1000 Rio Brazos Road, Aztec, NM 87410 Phone: (505) 334-6178 Fax: (505) 334-6170 ■ AMENDED REPORT Santa Fe, NM 87505 District IV 1220 S. St. Francis Dr., Santa Fe, NM 87505 Phone: (505) 476-3460 Fax: (505) 476-3462

WELL LOCATION AND ACREAGE DEDICATION PLAT

59900		
39900	Triple X; Bone Spr	ing
5 Pr	operty Name	6 Well Number
THIS	STLE UNIT	118H
8 Operator Name		° Elevation
DEVON ENERGY PRODUCTION COMPANY, L.P.		3649.6
	THIS	³ Property Name THISTLE UNIT ⁴ Operator Name

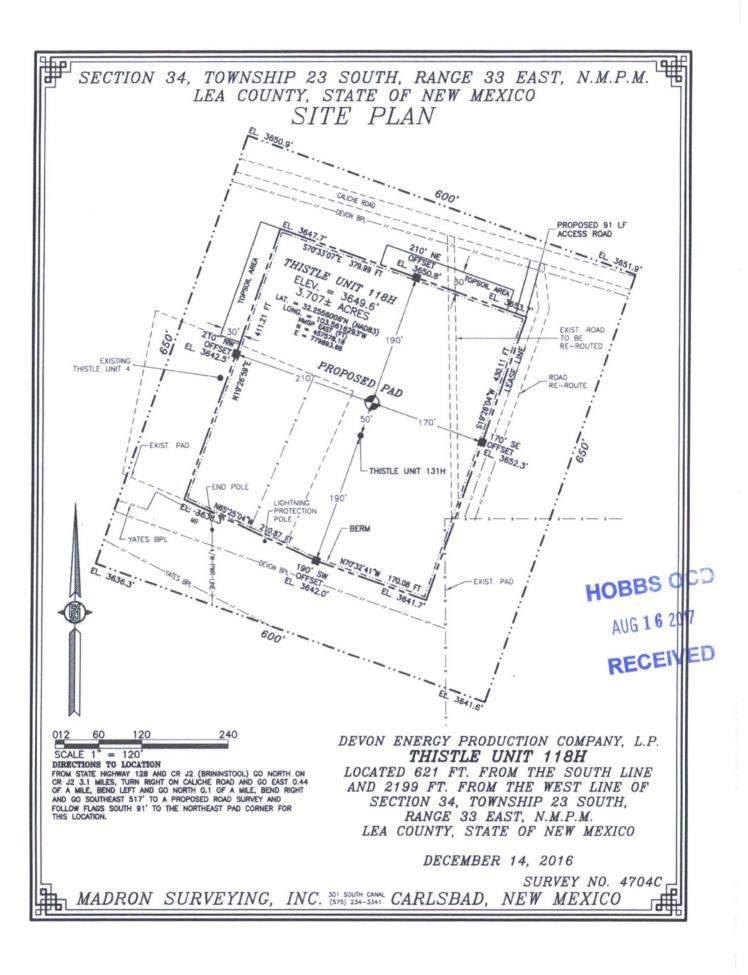
¹⁰ Surface Location Range UL or lot no. Section Township Lot Idn Feet from the North/South line Feet from the East/West line County N 34 23 S 33 E 621 SOUTH 2199 WEST LEA "Bottom Hole Location If Different From Surface UL or lot no. Section Township Range Lot Idn Feet from the North/South line Feet from the East/West line County 27 33 E SOUTH WEST 23 S LEA 2640 2061 Consolidation Code ² Dedicated Acres Joint or Infill Order No. 240

No allowable will be assigned to this completion until all interests have been consolidated or a non-standard unit has been approved by the division.



PP: 119 FSL & 1876 FWL, Sec 34-23S-33E

Project Area: Producing Area:

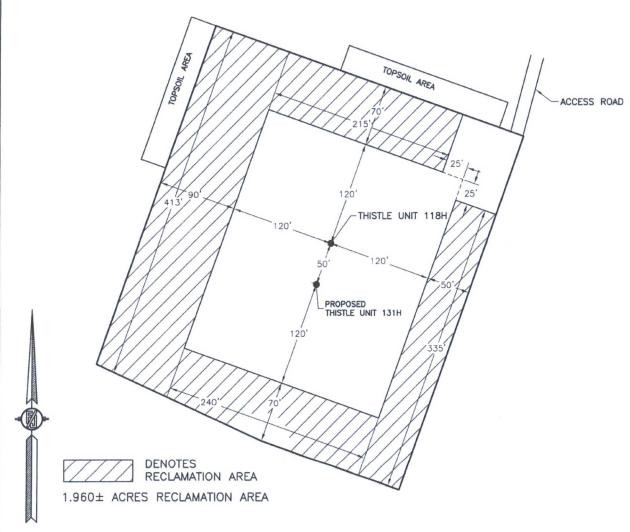


PROPOSED INTERIM SITE RECLAMATION

FOR THISTLE UNIT 118H

SECTION 34, TOWNSHIP 23 SOUTH, RANGE 33 EAST, N.M.P.M.

LEA COUNTY, STATE OF NEW MEXICO



010 50 100 200 SCALE 1" = 100'

DEVON ENERGY PRODUCTION COMPANY, L.P.

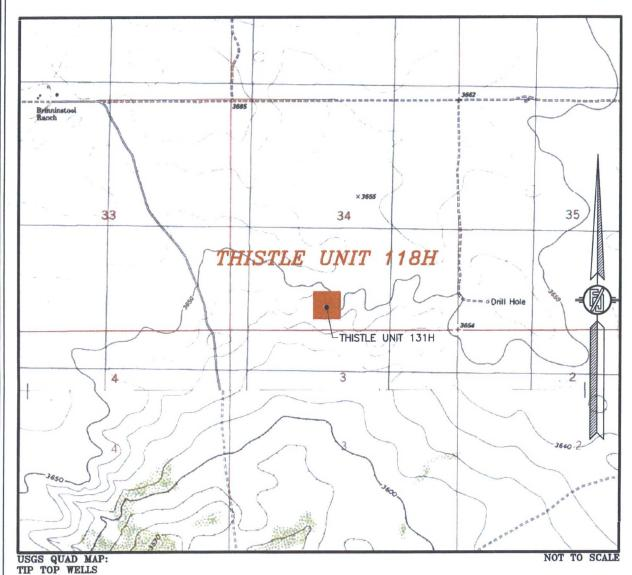
THISTLE UNIT 118H

LOCATED 621 FT. FROM THE SOUTH LINE
AND 2199 FT. FROM THE WEST LINE OF
SECTION 34, TOWNSHIP 23 SOUTH,
RANGE 33 EAST, N.M.P.M.
LEA COUNTY, STATE OF NEW MEXICO

DECEMBER 14, 2016

SURVEY NO. 4704C

SECTION 34, TOWNSHIP 23 SOUTH, RANGE 33 EAST, N.M.P.M. LEA COUNTY, STATE OF NEW MEXICO LOCATION VERIFICATION MAP



DEVON ENERGY PRODUCTION COMPANY, L.P. THISTLE UNIT 118H

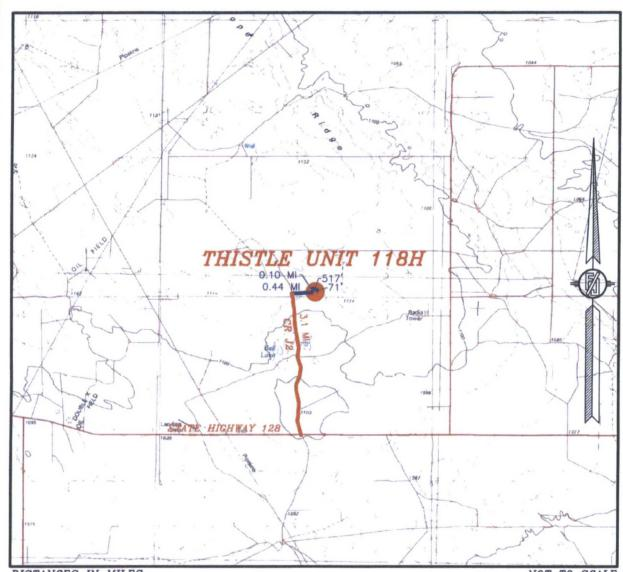
LOCATED 621 FT. FROM THE SOUTH LINE AND 2199 FT. FROM THE WEST LINE OF SECTION 34, TOWNSHIP 23 SOUTH, RANGE 33 EAST, N.M.P.M. LEA COUNTY, STATE OF NEW MEXICO

DECEMBER 14, 2016

SURVEY NO. 4704C

MADRON SURVEYING, INC. (575) 234-3341 CARLSBAD, NEW MEXICO

SECTION 34, TOWNSHIP 23 SOUTH, RANGE 33 EAST, N.M.P.M. LEA COUNTY, STATE OF NEW MEXICO VICINITY MAP



DISTANCES IN MILES

NOT TO SCALE

DEVON ENERGY PRODUCTION COMPANY, L.P. THISTLE UNIT 118H

DIRECTIONS TO LOCATION

FROM STATE HIGHWAY 128 AND CR J2 (BRININSTOOL) GO NORTH ON CR J2 3.1 MILES, TURN RIGHT ON CALICHE ROAD AND GO EAST 0.44 OF A MILE, BEND LEFT AND GO NORTH 0.1 OF A MILE, BEND RIGHT AND GO SOUTHEAST 517' TO A PROPOSED ROAD SURVEY AND FOLLOW FLAGS SOUTH 91' TO THE NORTHEAST PAD CORNER FOR THIS LOCATION.

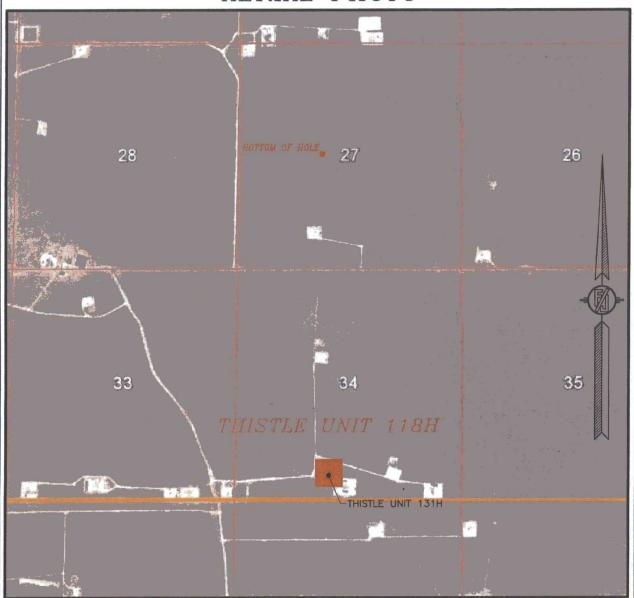
LOCATED 621 FT. FROM THE SOUTH LINE AND 2199 FT. FROM THE WEST LINE OF SECTION 34, TOWNSHIP 23 SOUTH, RANGE 33 EAST, N.M.P.M.

LEA COUNTY, STATE OF NEW MEXICO

DECEMBER 14, 2016

SURVEY NO. 4704C

SECTION 34, TOWNSHIP 23 SOUTH, RANGE 33 EAST, N.M.P.M.
LEA COUNTY, STATE OF NEW MEXICO
AERIAL PHOTO



NOT TO SCALE AERIAL PHOTO: GOOGLE EARTH FEBRUARY 2016


DEVON ENERGY PRODUCTION COMPANY, L.P. THISTLE UNIT 118H

LOCATED 621 FT. FROM THE SOUTH LINE AND 2199 FT. FROM THE WEST LINE OF SECTION 34, TOWNSHIP 23 SOUTH, RANGE 33 EAST, N.M.P.M. LEA COUNTY, STATE OF NEW MEXICO

DECEMBER 14, 2016

SURVEY NO. 4704C

SECTION 34, TOWNSHIP 23 SOUTH, RANGE 33 EAST, N.M.P.M. LEA COUNTY, STATE OF NEW MEXICO ACCESS AERIAL ROUTE MAP



NOT TO SCALE AERIAL PHOTO: GOOGLE EARTH FEBRUARY 2014

DEVON ENERGY PRODUCTION COMPANY, L.P. THISTLE UNIT 118H

LOCATED 621 FT. FROM THE SOUTH LINE AND 2199 FT. FROM THE WEST LINE OF SECTION 34, TOWNSHIP 23 SOUTH, RANGE 33 EAST, N.M.P.M. LEA COUNTY, STATE OF NEW MEXICO

DECEMBER 14, 2016

SURVEY NO. 4704C