	UNITED STATES EPARTMENT OF THE INTI	ERIOR	ിയതര		OMB N	APPROVED NO. 1004-0137 January 31, 2018
	BUREAU OF LAND MANAGEN	S ON WELLS	1063	OCD	5. Lease Serial No. NMNM85937	
	nis form for proposals to dri all. Use form 3160-3 (APD) f			2019	6. If Indian, Allottee	or Tribe Name
SUBMIT IN	TRIPLICATE - Other instruc	tions on page	ECEN	VED	7. If Unit or CA/Agr	eement, Name and/or No.
1. Type of Well S Oil Well Gas Well Oi	ther	(DCD	Field	8. Well Name and No MultipleSee Att	ached
2. Name of Operator COG OPERATING LLC	Contact: AB E-Mail: abbym@bcma	IGAIL ANDERS			9. API Well No. MultipleSee A	Attached
3a. Address ONE CONCHO CENTER 60 MIDLAND, TX 79701-4287	00 W ILLINOIS AVENUE	b. Phone No. (inclu h: 432-580-716			10. Field and Pool or BOOTLEG RID RED TANK	
4. Location of Well (Footage, Sec.,	T., R., M., or Survey Description)			<u> </u>	11. County or Parish,	, State
MultipleSee Attached					LEA COUNTY,	NM
12. CHECK THE A	PPROPRIATE BOX(ES) TO	INDICATE N	ATTAC	HEDT	TREPORT, OR OT	HER DATA
TYPE OF SUBMISSION		CONDII	IONS	FOABPR	LOVAL	
Notice of Intent	C Acidize	🗖 Deepen		Product	tion (Start/Resume)	UWater Shut-Off
_	□ Alter Casing	Hydraulic		🗖 Reclam	ation	U Well Integrity
Subsequent Report	Casing Repair	New Cons		🗖 Recom		Other
Final Abandonment Notice	Change Plans	Plug and A		☐ Tempor	rarily Abandon	
 2. Set 5 1/2" CIBP @ 8370'. 3. Spot 25 sx cmt @ 5500-53 4. Spot 25 sx cmt @ 4730-45 5. Perf & Sqz 50 sx cmt @ 25 6. Perf & Sqz 65 sx cmt @ 12 7. Perf & Sqz 50 sx cmt @ 20 	i30'. WOC & Tag (8 5/8" Shoe	st csg. Spot 25 e) noe)	sx cmt @ 8	3370-8170'.		
See (evised pr						
14. I hereby certify that the foregoing i	Electronic Submission #449	545 verified by t ERATING LLC, s	ne BLM Wel	I Informatio	n System	
	Committed to AFMSS for proc	essing by JIM A	MOS on 01/	/09/2019 (19 .	JA0012SE)	
Name (Printed/Typed) ABIGAIL	ANDERSON	Title	AGENT	w		
Signature (Electronic	Submission)	Date	01/07/2	019		
	THIS SPACE FOR	FEDERAL O	RSTATE	OFFICE U	SE	
	ed. Approval of this notice does not		PETROLE	UM ENGIN	EER	Date 01/31/2018
certify that the applicant holds legal or eq which would entitle the applicant to cond	uitable title to those rights in the sub	ject lease	ce Hobbs			
Title 18 U.S.C. Section 1001 and Title 43 States any false, fictitious or fraudulent	U.S.C. Section 1212, make it a crim	te for any person k	nowingly and	willfully to m	ake to any department o	r agency of the United
(Instructions on page 2)	/ISED ** BLM REVISED **		-D ** BI M			
	XI NN					

٠

ç

Additional data for EC transaction #449545 that would not fit on the form

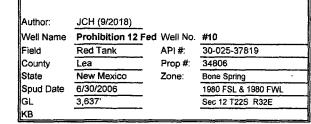
Wells/Facilities, continued

.

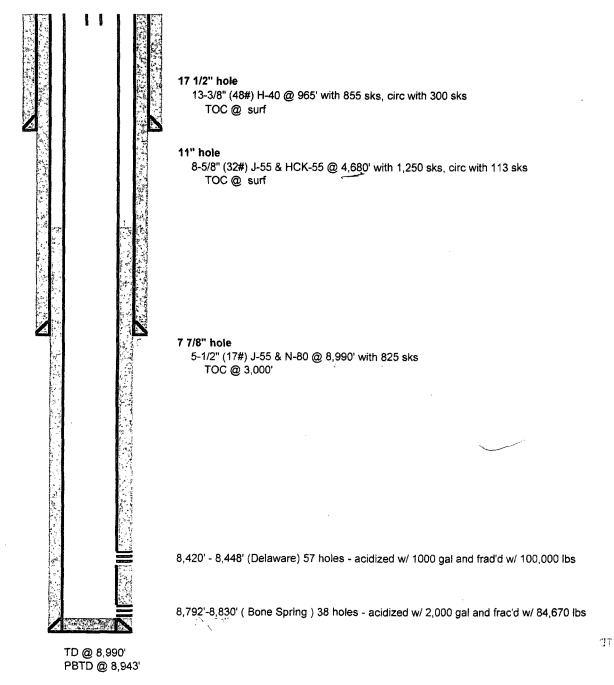
Agreement	Lease	Well/Fac Name, Number	API Number	Location
NMNM85937	NMNM85937	PROHIBITION 12 FEDERAL 10	30-025-37819-00-C1	Sec 12 T22S R32E NESW 1980FSL 1980FWL
NMNM85937	NMNM85937	PROHIBITION 12 FEDERAL 10	30-025-37819-00-C2	Sec 12 T22S R32E NESW 1980FSL 1980FWL

REVISED P & A PROCEDURE

- 1. Set 5 1/2" CIBP @ 8742'. Cap w/ 35' dump bail. WOC & Tag
- 2. Set 5 1/2" CIBP @ 8370'. Circ hole w/ MLF. Pressure test csg. Spot 25 sx cmt @ 8370-8170'.
- 3. Spot 25 sx cmt @ 5500-5300'.
- 4. Spot 25 sx cmt @ 4730-4530'. WOC & Tag (8 5/8" Shoe)
- 5. Perf at 3185'. Squeeze from 3185' to 1285 '. WOC & TAG (SALT SEC.)
- 6. Perf & Sqz 65 sx cmt @ 1200-915'. (T/Salt & 13 3/8"" Shoe)
- 7. Perf & Sqz 50 sx cmt @ 200' to Surface.
- 8. Cut off well head, verify cmt to surface and weld on Dry Hole Marker.

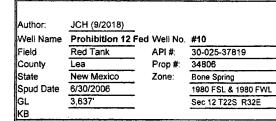


Description	O.D.	Grade	Weight	Depth	Cmt Sx	тос
Surface Csg	13.375"	H-40	48	965'	855	surface
Inter Csg	8.625"	J-55 & HCK-55	32	4,680'	1,250	surface
Prod Csg	5.5"	J-55 & N-80	17	8,990'	825	3,000'
Liner		N 14 1				



32.4044876

-103.6306



Description	O.D.	Grade	Weight	Depth	Cmt Sx	тос
Surface Csg	13.375"	H-40	48	965'	855	surface
Inter Csg	8,625"	J-55 & HCK-55	32	4,680'	1,250	surface
Prod Csg	5.5"	J-55 & N-80	17	8,990'	825	3,000'
Liner						

1 : ÷ 4 4. h

7. Perf & Sqz 50 sx cmt @ 200'-Surface.

17 1/2" hole

13-3/8" (48#) H-40 @ 965' with 855 sks, circ with 300 sks TOC @ surf

6. Perf & Sqz 65 sx cmt @ 1200-915'. WOC & Tag (T/Salt & 13 3/8" Shoe)

5. Perf & Sqz 50 sx cmt @ 2500-2300'.

11" hole

8-5/8" (32#) J-55 & HCK-55 @ 4,680' with 1,250 sks, circ with 113 sks TOC @ surf

4. Spot 25 sx cmt @ 4730-4530'. WOC & Tag (8 5/8" Shoe)

3. Spot 25 sx cmt @ 5500-5300'.

2. Set 5 1/2" CIBP @ 8370'. Pressure test csg. Circulate hole w/ MLF. Spot 25 sx cmt @ 8370-8170'.

8.420' - 8.448' (Delaware) 57 holes - acidized w/ 1000 gal and frad'd w/ 100,000 ibs

1. Set 5 1/2" CIBP @ 8742'. Cap w/ 35' dump bail. WOC & Tag

 $8,792^{\circ}\text{-}8,830^{\circ}$ (Bone Spring) 38 holes - acidized w/ 2,000 gal and frac'd w/ 84,670 lbs 7 7/8" hole

TD @ 8,990' PBTD @ 8,943' 5-1/2" (17#) J-55 & N-80 @ 8,990' with 825 sks TOC @ 3,000'

BUREAU OF LAND MANAGEMENT Carlsbad Field Office 620 East Greene Street Carlsbad, New Mexico 88220 575-234-5972

Permanent Abandonment of Federal Wells Conditions of Approval

Failure to comply with the following Conditions of Approval may result in a Notice of Incidents of Noncompliance (INC) in accordance with 43 CFR 3163.1.

1. Plugging operations shall commence within <u>ninety (90)</u> days from the approval date of this Notice of Intent to Abandon.

If you are unable to plug the well by the 90th day provide this office, prior to the 90th day, with the reason for not meeting the deadline and a date when we can expect the well to be plugged. Failure to do so will result in enforcement action.

The rig used for the plugging procedure cannot be released and moved off without the prior approval of the authorized officer. Failure to do so may result in enforcement action.

2. <u>Notification:</u> Contact the appropriate BLM office at least 24 hours prior to the commencing of any plugging operations. For wells in Chaves and Roosevelt County, call 575-627-0272; Eddy County, call 575-361-2822; Lea County, call 575-393-3612.

3. <u>Blowout Preventers</u>: A blowout preventer (BOP), as appropriate, shall be installed before commencing any plugging operation. The BOP must be installed and maintained as per API and manufacturer recommendations. The minimum BOP requirement is a 2M system for a well not deeper than 9,090 feet; a 3M system for a well not deeper than 13,636 feet; and a 5M system for a well not deeper than 22,727 feet.

4. <u>Mud Requirement:</u> Mud shall be placed between all plugs. Minimum consistency of plugging mud shall be obtained by mixing at the rate of 25 sacks (50 pounds each) of gel per 100 barrels of **brine** water. Minimum nine (9) pounds per gallon.

5. <u>Cement Requirement</u>: Sufficient cement shall be used to bring any required plug to the specified depth and length. Any given cement volumes on the proposed plugging procedure are merely estimates and are not final. Unless specific approval is received, no plug except the surface plug shall be less than 25 sacks of cement. Any plug that requires a tag will have a minimum WOC time of 4 hours.

In lieu of a cement plug across perforations in a cased hole (not for any other plugs), a bridge plug set within 50 feet to 100 feet above the perforations shall be capped with 25 sacks of cement. If a bailer is used to cap this plug, 35 feet of cement shall be sufficient. Before pumping or bailing cement on top of CIBP, tag will be required to verify depth. Based on depth, a tag of the cement may be deemed necessary.

Unless otherwise specified in the approved procedure, the cement plug shall consist of either Neat Class "C", for up to 7,500 feet of depth or Neat Class "H", for deeper than 7,500 feet plugs.

6. <u>Dry Hole Marker</u>: All casing shall be cut-off at the base of the cellar or 3 feet below final restored ground level (whichever is deeper). The BLM is to be notified a minimum of 4 hours prior to the wellhead being cut off to verify that cement is to surface in the casing and all annuluses. Wellhead cut off shall commence within ten (10) calendar days of the well being plugged. If the cut off cannot be done by the 10th day, the BLM is to be contacted with justification to receive an extension for completing the cut off.

The well bore shall then be capped with a 4-inch pipe, 10-feet in length, 4 feet above ground and embedded in cement, unless otherwise noted in COA (requirements will be attached). The following information shall be permanently inscribed on the dry hole marker: well name and number, name of the operator, lease serial number, surveyed location (quarter-quarter section, section, township and range or other authorized survey designation acceptable to the authorized officer such as metes and bounds).

7. <u>Subsequent Plugging Reporting</u>: Within 30 days after plugging work is completed, file one original and three copies of the Subsequent Report of Abandonment, Form 3160-5 to BLM. The report should give in detail the manner in which the plugging work was carried out, the extent (by depths) of cement plugs placed, and the size and location (by depths) of casing left in the well. <u>Show date well was plugged.</u>

8. <u>Trash:</u> All trash, junk and other waste material shall be contained in trash cages or bins to prevent scattering and will be removed and deposited in an approved sanitary landfill. Burial on site is not permitted.

Following the submission and approval of the Subsequent Report of Abandonment, surface restoration will be required. See attached reclamation objectives.



United States Department of the Interior

BUREAU OF LAND MANAGEMENT Carlsbad Field Office 620 E. Greene St. Carlsbad, New Mexico 88220-6292 www.bim.gov/nm



In Reply Refer To: 1310

Reclamation Objectives and Procedures

Reclamation Objective: Oil and gas development is one of many uses of the public lands and resources. While development may have a short- or long-term effect on the land, successful reclamation can ensure the effect is not permanent. During the life of the development, all disturbed areas not needed for active support of production operations should undergo "interim" reclamation in order to minimize the environmental impacts of development on other resources and uses. At final abandonment, well locations, production facilities, and access roads must undergo "final" reclamation so that the character and productivity of the land and water are restored.

The long-term objective of final reclamation is to set the course for eventual ecosystem restoration, including the restoration of the natural vegetation community, hydrology, and wildlife habitats. In most cases this means returning the land to a condition approximating or equal to that which existed prior to the disturbance. The final goal of reclamation is to restore the character of the land and water to its predisturbance condition. The operator is generally not responsible for achieving full ecological restoration of the site. Instead, the operator must achieve the short-term stability, visual, hydrological, and productivity objectives of the surface management agency and take steps necessary to ensure that long-term objectives will be reached through natural processes.

To achieve these objectives, remove any and all contaminants, scrap/trash, equipment, pipelines and powerlines. Strip and remove caliche, contour the location to blend with the surrounding landscape, redistribute the native soils, provide erosion control as needed, rip and seed as specified in the original APD COA. This will apply to well pads, facilities, and access roads. Barricade access road at the starting point. If reserve pits have not reclaimed due to salts or other contaminants, submit a plan for approval, as to how you propose to provide adequate restoration of the pit area.

- The Application for Permit to Drill or Reenter (APD, Form 3160-3), Surface Use Plan of Operations must include adequate measures for stabilization and reclamation of disturbed lands. Oil and Gas operators must plan for reclamation, both interim and final, up front in the APD process as per Onshore Oil and Gas Order No. 1.
- 2. For wells and/or access roads not having an approved plan, or an inadequate plan for surface reclamation (either interim or final reclamation), the operator must submit a proposal describing the procedures for reclamation. For interim reclamation, the appropriate time for submittal would be when filing the Well Completion or Recompletion Report and Log (Form 3160-4). For final reclamation, the appropriate time for submittal would be when filing the Notice of Intent, or the Subsequent Report of Abandonment, Sundry Notices and Reports on Wells (Form 3160-5). Interim reclamation is to be completed within 6 months of well completion, and final reclamation is to be completed within 6 months of well abandonment.
- 3. The operator must file a Subsequent Report Plug and Abandonment (Form 3160-5) following the plugging of a well.
- 4. Previous instruction had you waiting for a BLM specialist to inspect the location and provide you with reclamation requirements. If you have an approved Surface Use Plan of Operation and/or an approved Sundry Notice, you are free to proceed with reclamation as per approved APD. If you have issues or concerns, contact a BLM specialist to assist you. It would be in your interest to have a BLM specialist look at the location and access road prior to the removal of reclamation

equipment to ensure that it meets BLM objectives. Upon conclusion submit a Form 3160-5, Subsequent Report of Reclamation. This will prompt a specialist to inspect the location to verify work was completed as per approved plans.

- 5. The approved Subsequent Report of Reclamation will be your notice that the native soils, contour and seedbed have been reestablished. If the BLM objectives have not been met the operator will be notified and corrective actions may be required.
- 6. It is the responsibility of the operator to monitor these locations and/or access roads until such time as the operator feels that the BLM objective has been met. If after two growing seasons the location and/or access roads are not showing the potential for successful revegetation, additional actions may be needed. When you feel the BLM objectives have been met submit a Final Abandonment Notice (FAN), Form 3160-5, stating that all reclamation requirements have been achieved and the location and/or access road is ready for a final abandonment inspection.
- 7. At this time the BLM specialist will inspect the location and/or access road. If the native soils and contour have been restored, and the revegetation is successful, the FAN will be approved, releasing the operator of any further liability of the location and/or access road. If the location and/or access road have not achieved the objective, you will be notified as to additional work needed or additional time being needed to achieve the objective.

If there are any questions, please feel free to contact any of the following specialists:

Jim Amos Supervisory Petroleum Engineering Tech 575-234-5909, 575-361-2648 (Cell)

Arthur Arias Environmental Protection Specialist 575-234-6230

Henryetta Price Environmental Protection Specialist 575-234-5951

Shelly Tucker Environmental Protection Specialist 575-234-5979

Trishia Bad Bear, Hobbs Field Station Natural Resource Specialist 575-393-3612