

Chevron U.S.A. Inc. 6301 Deauville Blvd Midland, TX 79706 Tel 432.687.7665 LBecerra@chevron.com

October 14, 2020

Oil Conservation Division 1220 S. St. Francis Drive Santa Fe. NM 87505

Application for administrative approval for pool/lease commingling and off-lease measurement, sales and storage of the Wolfcamp (Gas) (98220) and Bone Spring South (15011), Eddy County, NM

Dear Sir/Madam,

Chevron U.S.A. Inc. (OGRID: 4323) seeks administrative approval for a Central Tank Battery/Off Lease Measurement Facility to commingle oil and gas production from the Purple Sage; Wolfcamp (Gas) (98220) and Culebra Bluff; Bone Spring South (15011) pools for the attached list of existing and future wells and leases drilled within the mentioned areas of diverse ownership in Sec. 14 and 23 T23S-R29E & Sec. 25 and 36, T32S-R28E, Eddy County, New Mexico. Copies of the certified C-102 for each well and facilities supporting documents are included with this notification.

Pursuant to NMAC 19.15.12.7, approved spacing units with diverse ownership are considered separate leases for commingling purposes. Chevron USA Inc. is requesting approval to commingle production according to the provisions of NMAC 19.15.12.10.C for all existing and future wells in these separate areas of diverse ownership at the Culebra Bluff Sec. 23 Central Tank Battery in UL: O, T23S-R28E. Pursuant to 19.15.12.10(C)(4)(g), Chevron USA Inc. requests authority to produce future leases with notice provided to only the interest owners of the future wells on these leases.

Names of all WIO and RIO are included with this request. All owners have been notified of this request and that each will have 20 days with which to object to the commingling request per NMOCD Rule 19.15.12.10 Surface Commingle C. (4) c.

Sincerely,

Laura Becerra

Sr. Regulatory Affairs Coordinator

RECEIVED:	REVIEWER:	TYPE:	APP NO:	
RECEIVED.	REVIEWER.	IIFL.	AFF NO.	
	·	ABOVE THIS TABLE FOR OCD D	IVISION USE ONLY	
	NEW MEXIC	CO OIL CONSERV	ATION DIVISION	EXCO
	- Geologi	cal & Engineering	g Bureau – 🖊 🕌	M.
	1220 South St. Fi	ancis Drive, Sant	a Fe, NM 87505	Js/
			ORGERVATION	of the second
	ADMINIST	RATIVE APPLICATI	ON CHECKLIST	
			ATIONS FOR EXCEPTIONS TO DIVISION RULES AN	1D
	REGULATIONS WHICH R	EQUIRE PROCESSING AT THE	DIVISION LEVEL IN SANTA FE	
Applicant:	CHEVRON USA INC		OGRID Number:	4323
	CB CAL 25 36 STATE COM 303H		API: 30-015-46633	
Pool:			Pool Code: 1501	
P00I:	BONE SI KING		Pool Code:	1
CLIDIAIT A.C	CLIDATE AND COMPLETE IN	EODMATION DEOLII	RED TO PROCESS THE TYPE OF AF	
JUDIVIII AC	CORATE AND COMPLETE IN	INDICATED BELO		PLICATION
		INDICATED BEEC	, v	
•	APPLICATION: Check those		=	
A. Loc	ation – Spacing Unit – Simul			
	\square NSL \square NSP _{(P}	roject area) S	P(proration unit)	
	eck one only for [I] or [II]			
[1]	Commingling - Storage - N	leasurement		
	□ DHC □ CTB ■F			
[]	Injection - Disposal - Press			
	☐ WFX ☐ PMX ☐ S	WD 🗌 IPI 🔲 E	_	
				OCD ONLY
	ATION REQUIRED TO: Check		. Notice	Complete
	Offset operators or lease ho			00
	Royalty, overriding royalty o		ners Applica	ation
	Application requires publish		Conter	nt
	Notification and/or concurr			ete
	Notification and/or concurr	ent approval by BL	.M	
	Surface owner	ר ויכי וי		
	•	of notification of pu	blication is attached, and/or,	
H N	No notice required			
2) CERTIFIC	ATION: I bereby cortify that	the information cu	hmitted with this application for	-
			bmitted with this application for	
		-	he best of my knowledge. I also	
	ons are submitted to the Di		ation until the required informati	onanu
Houncau	ons are submitted to the Di	VISIOTI.		
	Note: Statement must be comple	eted by an individual with	managerial and/or supervisory capacity.	
			10/12/2020	
LAURA BECERF	RA		Date	
Print or Type N	ame		(432) 687-7665	
	_		Phone Number	
>0	\sim		THORE NUMBER	
			LBECERRA@CHEVRON.COM	
Signature	~ /		e-mail Address	
Jynature			E-IIIali Addless	



Chevron North America Exploration and Production Company (A Chevron U.S.A. Inc. Division) 6301 Deauville Blvd Midland, TX 79706

October 12, 2020

RE: Application for off lease measurement/sales/storage and surface lease and pool commingling of the Purple Sage; Wolfcamp (Gas) (98220) and Culebra Bluff; Bone Spring South (15011), Eddy County, NM; Culebra Bluff 23 Central Tank Battery

The Culebra Bluff 23 Central Tank Battery is located in the S2SE (UL: P), Sec. 23, T23S-R28E. The Culebra Bluff 26 Compressor Station is located in Section 26, T23S R28E. CB BERU wells are located in Section 14 & 23, T23S R29E. CB CAL wells are located in Section 25 & 36, T23S R28E.

This facility will be commingling new wells (quantity 10), CB CAL 25 36 STATE COM 08 401H, 402H, 403H, 302H and 303H; and CB BERU 23 14 FEE 06 401H, 402H, 403H, 301H and 302H; and are targeted to begin producing in March and May 2021 respectively.

The 401H, 402H, and 403H wells are in the Purple Sage/Wolfcamp formation and 302H and 303H wells are in the Bone Spring formation. CB BERU 23 14 FEE 06 401H, 402H, 403H wells are in the Purple Sage/Wolfcamp formation and 301H and 302H wells are in the Bone Spring formation.

Well production will be allocated based on a production curve from well tests, tested at a frequency of once every 3 days during the initial production phase before peak production is reached but not to exceed 30 days. For each well, during the plateau period and while decline rate is greater than 22%, the oil and gas production shall be allocated using a minimum of three (3) well tests per month. During the final stages of the well decline period, each well will be tested at a frequency of two (2) well tests per month when the decline rate is between 22% and 10% per month; and one (1) well test per month when the decline rate is less than 10% per month.

Jenna Kennedy Facilities Engineer <u>District I</u> 1625 N. French Drive, Hobbs, NM 88240 <u>District II</u>

1000 Rio Brazos Road, Aztec, NM 87410

811 S. First St., Artesia, NM 88210 District III

<u>District IV</u> 1220 S. St Francis Dr, Santa Fe, NM 87505 State of New Mexico
Energy, Minerals and Natural Resources Department

Form C-107-B Revised August 1, 2011

OIL CONSERVATION DIVISION

1220 S. St Francis Drive Santa Fe, New Mexico 87505 Submit the original application to the Santa Fe office with one copy to the appropriate District Office.

APPLICA	ATION FOR SURFACE (<u>COMMINGLI</u> NG	(DIVERSE	OWNERSHIP)		
OPERATOR NAME:	Chevron USA Inc.					
OPERATOR ADDRESS:	6301 Deauville Blvd., Midla	and, TX 79706				
APPLICATION TYPE:	APPLICATION TYPE:					
☐ Pool Commingling ☐ Lease	Commingling Pool and Lease Cor	mmingling	Storage and Measure	ement (Only if not Surface	e Commingled)	
LEASE TYPE:	e 🗌 State 🔲 Feder	ral				
	sting Order? Yes No If anagement (BLM) and State Land				ingling	
		L COMMINGLIN s with the following in				
(1) Pool Names and Codes	Gravities / BTU of Non-Commingled Production	Calculated Gravities / BTU of Commingled Production		Calculated Value of Commingled Production	Volumes	
Bone Spring - (15011)	44 API	Gravity of				
Wolfcamp (Gas) – (98220)	45 API	commingled production: 45				
		1				
]				
 Pool Name and Code. Is all production from same Have all interest owners bee Measurement type:	Please attach sheet source of supply? ☐Yes ☐No en notified by certified mail of the pro			No		
(1) Complete Sections A and	Please attach sheet	LEASE COMMIN s with the following in				
	(D) OFF-LEASE ST	ORAGE and MEA				
(1) Is all production from sam			inioi mation			
(2) Include proof of notice to	— —					
	(E) ADDITIONAL INFO	RMATION (for all s with the following in		rpes)		
(2) A plat with lease boundari	cility, including legal location. es showing all well and facility locati Well Numbers, and API Numbers.			te lands are involved.		
I hereby certify that the informat	tion above is true and complete to the	best of my knowledge an	d belief.			
SIGNATURE:	at) TI	TLE: Sr. Regulatory Af	fairs Coordinator	DATE: 10/12/2020		
TYPE OR PRINT NAME	Laura Becerra		TELEPHONE NO).:		
E-MAIL ADDRESS:	LBecerra@Chevron.com					

APPLICATION FOR COMMINGLING AT A COMMON CENTRAL TANK BATTERY

Chevron U.S.A. Inc.

Culebra Bluff Central Section 23 Tank Battery

Oil & Gas metering:

The central tank battery (Culebra Bluff Central 23 CTB) is located in the S2SE corner of Sec. 23, T23S-R28E. The wells from the Bone Spring Pool and the Purple Sage/Wolfcamp Pool will be commingled through a common production train (Train 1) for separation and measurement. Additionally, wells from CB BERU Section 14 & 23, T23S R29E lease and CB CAL Section 25 & 36, T23S R28E lease will also be commingled through the same production train (Train 1).

For gas, there will be a common central delivery point (CDP) gas sales at the Culebra Bluff Central gas compression station in Section 26, T23S R28E. that takes combined suction gas from Culebra Central CTB 23. This compressor station sends gas either to a High Pressure sales point (Targa) or to a gas lift system. The produced water will go to common water tanks on location and then to NGL (third party) water disposal station.

Flash gas from the Tanks & the Heated Vessels (Heated Production Separator & Heater Treater) will be compressed via the VRU/FGC system and sent through the common facility gas meter before leaving the CTB.

Oil from all wells will be sent to common oil tanks and sold through common LACT units (SN 1912E10170 and 1945E10151). All wells will be tested monthly in order to meet all federal and state requirements regardless of the phase of decline. The value of gas and oil will not be affected due to different formations as BTUs & API gravities are expected to be the same or similar.

Gas Processing:

Gas from Culebra Bluff Central 23 CTB will flow to the Culebra Bluff Central 26 Compressor Station. The CTB's gas will be continuously measured utilizing orifice meters fitted with EFM flow computers located at Culebra Bluff Central 23 CTB (SN 160108778 and SN 160108785) prior to entering the Compressor Station suction. Gas will be compressed and utilized for gas lift of all wells producing into Culebra Bluff Central 23 CTB. Total gas lift volumes for each well will be measured through individual well gas lift orifice meters fitted with Total Flow EFM flow computers as well as a common gas lift meter at the compressor station outlet for total gas lift volume via Total Flow EFM (SN TBD).

•	CB CAL 25 36 STATE COM 08 401H	gas lift meter consists of a Total Flow EFM (SN #TBD)
•	CB CAL 25 36 STATE COM 08 402H	gas lift meter consists of a Total Flow EFM (SN #TBD)
•	CB CAL 25 36 STATE COM 08 403H	gas lift meter consists of a Total Flow EFM (SN #TBD)
•	CB CAL 25 36 STATE COM 08 302H	gas lift meter consists of a Total Flow EFM (SN #TBD)
•	CB CAL 25 36 STATE COM 08 303H	gas lift meter consists of a Total Flow EFM (SN #TBD)
•	CB BERU 23 14 FEE 06 401H	gas lift meter consists of a Total Flow EFM (SN #TBD)
•	CB BERU 23 14 FEE 06 402H	gas lift meter consists of a Total Flow EFM (SN #TBD)
•	CB BERU 23 14 FEE 06 403H	gas lift meter consists of a Total Flow EFM (SN #TBD)
•	CB BERU 23 14 FEE 06 301H	gas lift meter consists of a Total Flow EFM (SN #TBD)
•	CB BERU 23 14 FEE 06 302H	gas lift meter consists of a Total Flow EFM (SN #TBD)

Each Sales Point will have an orifice meter fitted with an EFM flow computer.

- Culebra Bluff Central 26 CS Targa Sales 1 EFM (SN TBD)
- Culebra Bluff West 26 CS Targa Sales 2 EFM (SN TBD)

APPLICATION FOR COMMINGLING AT A COMMON CENTRAL TANK BATTERY Chevron U.S.A. Inc.

Culebra Bluff Central Section 23 Tank Battery

Flaring in the event of an upset will also be measured with a thermal mass meter fitted with an EFM Flow Computer (SN TBD). This flare meter is located upstream of the common Targa sales orifice meters/FMP.

Process and Flow Descriptions:

The flow of production is shown in detail on the enclosed facility flow diagram and map which shows the lease boundaries, location of wells, and locations of the flow lines, facility, and gas sales meter. The commingling of this will not result in reduced royalty or improper measurement of production. The proposed commingling will reduce the surface facility footprint and overall emissions.

Chevron U.S.A. Inc. understands the requested approval will not constitute the granting of any right-of-way or construction rights not granted by the lease instrument.

Crude Statement

• Chevron will receive the same sales price for all crude production in this area, and surface commingling of these pools will not change the value of the crude sales price under current contract terms.

Gas Statement

• The commingling of gas between the captioned wells will not have an impact on the value of the production and Chevron will receive the same sales price, as the same gathering and processing fees are expected to apply to all gas production.

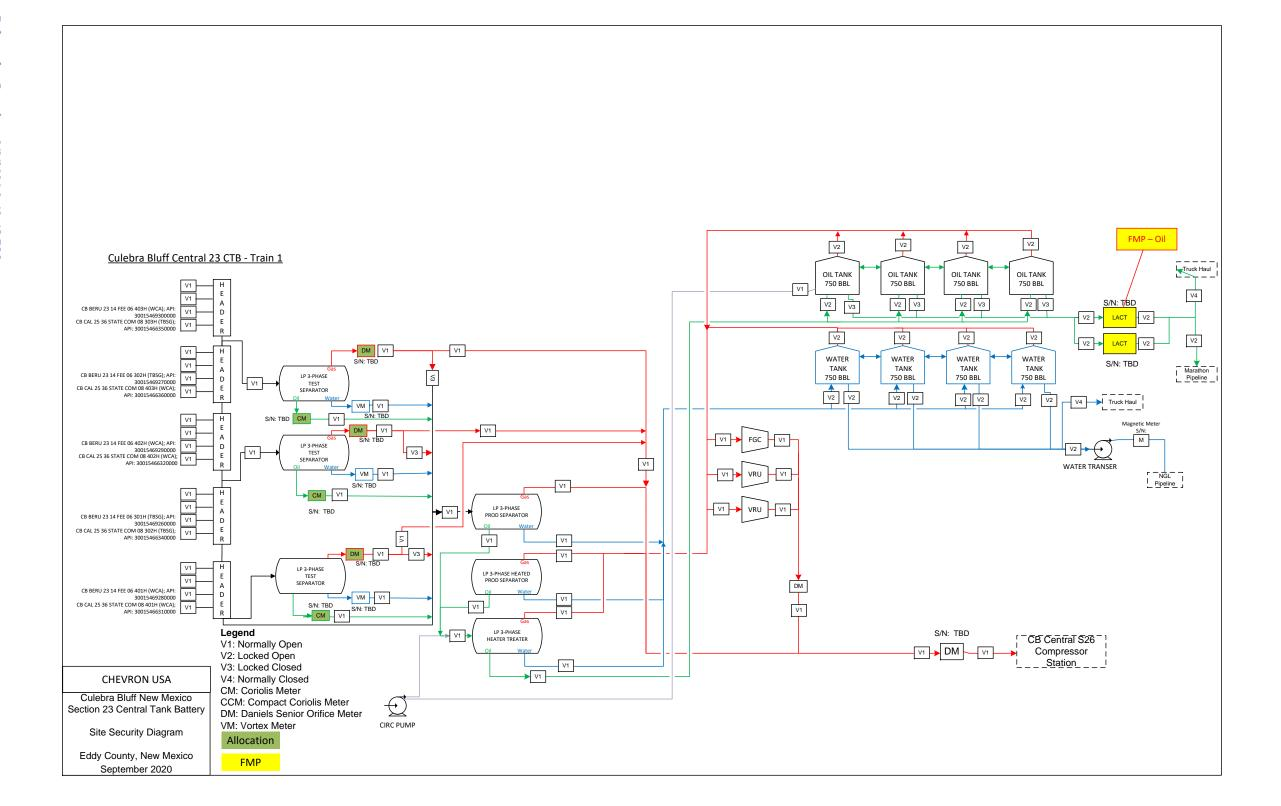
Total Sales Gas from CS 26

- = CS26 Targa Check Meter 1 + CS26 Targa Check Meter 2 + Gas Lift Meter
- Targa Buyback Meter

Total Gas Lift = Sum of all well gas lift meters

CTB 23 Produced Gas = 23 CTB Facility Gas Meters (SN: TBD + SN: TBD)

Received by OCD: 10/15/2020 1:51:08 PM



	well Li	ST		
Spacing Unit: CB BERU 23 14 FEE 06 30	01H			
No Federal Leases in Spacing Unit				
Well Name		Location	API#	Pool
CB BERU 23 14 FEE 06 301H	327345	Section 14 & 23, T23S R29E	30-015-46926	Bone Spring (15011)
Spacing Unit: CB BERU 23 14 FEE 06 30	02H			
No Federal Leases in Spacing Unit				
Well Name		Location	API#	Pool
CB BERU 23 14 FEE 06 302H	327345	Section 14 & 23, T23S R29E	30-015-46927	Bone Spring (15011)
Spacing Unit: CB BERU 14 23 FEE 06 40	01H, 402H, 403F	1		
No Federal Leases in Spacing Unit				
Well Name		Location	API#	Pool
CB BERU 23 14 FEE 06 401H	327345	Section 14 & 23, T23S R29E	30-015-46928	Purple Sage; Wolfcamp (98220)
CB BERU 23 14 FEE 06 402H	327345	Section 14 & 23, T23S R29E	30-015-46929	Purple Sage; Wolfcamp (98220)
CB BERU 23 14 FEE 06 403H	327345	Section 14 & 23, T23S R29E	30-015-46930	Purple Sage; Wolfcamp (98220)
Consider Heits On CAL 35 36 STATE CON	4.00.20211			
Spacing Unit: CB CAL 25 36 STATE CON No Federal Leases in Spacing Unit	VI UO 302FI			
Well Name		Location	API#	Pool
CB CAL 25 36 STATE COM 08 302H	327020	Section 25 & 36, T23S R28E		Bone Spring (15011)
Spacing Unit: CB CAL 25 36 STATE CON No Federal Leases in Spacing Unit	M 08 303H			
Well Name		Location	API#	Pool
CB CAL 25 36 STATE COM 08 303H	327020	Section 25 & 36, T23S R28E	30-015-46635	Bone Spring (15011)
Spacing Unit: CB CAL 25 36 STATE COM No Federal Leases in Spacing Unit	M 08 401H, 402H	н, 403Н		
Well Name		Location	API#	Pool
CB CAL 25 36 STATE COM 08 401H	327020	Section 25 & 36, T23S R28E		Purple Sage; Wolfcamp (98220)
CB CAL 25 36 STATE COM 08 402H	327020	Section 25 & 36, T23S R28E		Purple Sage; Wolfcamp (98220)
CB CAL 25 36 STATE COM 08 40211	327020	Section 25 & 36, T23S R28E		Purple Sage; Wolfcamp (98220)
CD C. I.E 25 50 517/1E COM 00 405/1		30000011 23 G 30, 1233 N20L	33 013 40030	1 dipie 305c, Wolledilip (98220)

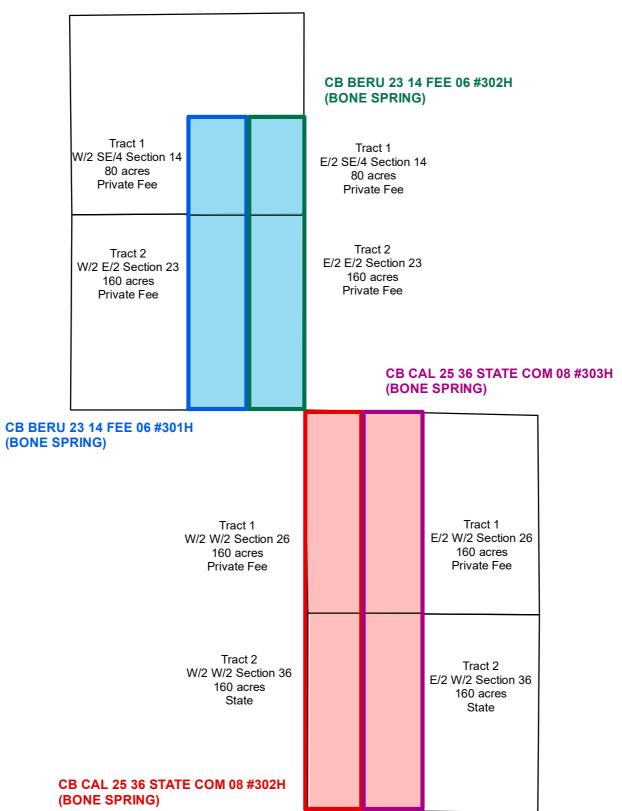
Received by OCD: 10/15/2020 1:51:08 PM

***Forecasted Monthly Production. These wells have not been completed.

			Mar 21			Apr 21			May 21			Jun 21			Jul 21			Aug 21	
API	WELL	BOPD	Mscf/day	BWPD	BOPD	Mscf/day	BWPD	BOPD	Mscf/day	BWPD	BOPD	Mscf/day	BWPD	BOPD	Mscf/day	BWPD	BOPD	Mscf/day	BWPD
30-015-46634	CB CAL 25 36 STATE COM 08 302H	901	1,543	5,127	1,336	2,343	5,127	1,327	2,343	4,575	1,215	2,343	4,060	1,066	2,177	3,694	943	1,978	3,340
30-015-46635	CB CAL 25 36 STATE COM 08 303H	901	1,543	5,127	1,336	2,343	5,127	1,327	2,343	4,575	1,215	2,343	4,060	1,066	2,177	3,694	943	1,978	3,340
30-015-46631	CB CAL 25 36 STATE COM 08 401H	901	1,543	5,127	1,336	2,343	5,127	1,327	2,343	4,575	1,215	2,343	4,060	1,066	2,177	3,694	943	1,978	3,340
30-015-46632	CB CAL 25 36 STATE COM 08 402H	901	1,543	5,127	1,336	2,343	5,127	1,327	2,343	4,575	1,215	2,343	4,060	1,066	2,177	3,694	943	1,978	3,340
30-015-46636	CB CAL 25 36 STATE COM 08 403H	901	1,543	5,127	1,336	2,343	5,127	1,327	2,343	4,575	1,215	2,343	4,060	1,066	2,177	3,694	943	1,978	3,340

			Jun 21			Jul 21			Aug 21			Sep 21			Oct 21			Nov 21	
API	WELL	BOPD	Mscf/day	BWPD	BOPD	Mscf/day	BWPD	BOPD	Mscf/day	BWPD	BOPD	Mscf/day	BWPD	BOPD	Mscf/day	BWPD	BOPD	Mscf/day	BWPD
30-015-46926	CB BERU 23 14 FEE 06 301H	741	1,292	4,214	1,098	1,962	3,966	1,019	1,962	3,396	885	1,756	3,017	768	1,571	2,672	679	1,427	2,407
30-015-46927	CB BERU 23 14 FEE 06 302H	741	1,292	4,214	1,098	1,962	3,966	1,019	1,962	3,396	885	1,756	3,017	768	1,571	2,672	679	1,427	2,407
30-015-46928	CB BERU 23 14 FEE 06 401H	741	1,292	4,214	1,098	1,962	3,966	1,019	1,962	3,396	885	1,756	3,017	768	1,571	2,672	679	1,427	2,407
30-015-46929	CB BERU 23 14 FEE 06 402H	741	1,292	4,214	1,098	1,962	3,966	1,019	1,962	3,396	885	1,756	3,017	768	1,571	2,672	679	1,427	2,407
30-015-46930	CB BERU 23 14 FEE 06 403H	741	1,292	4,214	1,098	1,962	3,966	1,019	1,962	3,396	885	1,756	3,017	768	1,571	2,672	679	1,427	2,407

Received by OCD: 10/15/2020 1:51:08 PM



Tract 1 SE/4 Section 14 160 acres Private Fee

CB BERU 23 14 FEE 06 #401H, 402H, 403H (WOLFCAMP/PURPLE SAGE)

Tract 2 E/2 Section 23 320 acres Private Fee

CB CAL 25 36 STATE COM 08, 402H, 403H (WOLFCAMP/PURPLE SAGE)

Tract 1 W/2 Section 26 320 acres Private Fee

Tract 2 W/2 Section 36 320 acres State

NEW MEXICO STATE LAND OFFICE

APPLICATION FOR

COMMINGLING AND OFF-LEASE STORAGE



ON STATE TRUST LANDS

This application form is required for all commingling applications requiring approval by the Commissioner of Public Lands.

Applicant: _	CHEVRON USA INC.	OGRID #:	4323	_
Well Name:	CB CAL 25 36 STATE COM 08 303H	API #:	30-015-46635	_
Pool:	BONE SPRING (15011)			
OPERATOR NA	AME:CHEVRON USA INC.			
OPERATOR AD	DDRESS: 6301 DEAUVILLE BLVD., MIDLAND, TX 7970	6		

APPLICATION REQUIREMENTS – SUBMIT:

- 1. New Mexico Oil Conservation Division (NMOCD) application packet (or equivalent information if no application is required by NMOCD),
- 2. Commingling application fee of \$150.

CERTIFICATION: To the best of my knowledge,

- All business leases and rights-of-way necessary for conducting the proposed operation on State Trust lands have been applied for or obtained,
- The information submitted with this application is accurate and complete, and
- No loss will accrue to the state of New Mexico as a result of the proposed operation.

I also understand that **no action** will be taken on this application until the required information and fee are submitted to the State Land Office.

Note: Statement must be completed by an individual with managerial and/or supervisory capacity.

LAURA BECERRA	
Print or Type Name	
Zama Ka	(432) 687-7665
Signature	Phone Number
10/12/2020	LBECERRA@CHEVRON.COM
Date	e-mail Address

Submit application to:

Commissioner of Public Lands Attn: Commingling Manager PO Box 1148 Santa Fe, NM 87504-1148 Questions?
Contact the Commingling Manager: 505.827.5791

Upon approval, the requesting organization will receive an acknowledgment letter from the Commissioner of Public Lands.



Kelly Rau Land Representative Chevron U.S.A. Inc. 1400 Smith Street Houston, Texas 77002 Tel 713.713.7411 Kelly.rau@chevron.com

VIA CERTIFIED MAIL - RETURN RECEIPT REQUESTED

September 22, 2020

BELINDA WILLIAMS 13260 W 42ND ST ODESSA, TX 79764

RE: Application for Commingling & Off-Lease Measurement:

CB BERU 23 14 FEE 06 301H

CB BERU 23 14 FEE 06 302H

CB BERU 23 14 FEE 06 401H

CB BERU 23 14 FEE 06 402H

CB BERU 23 14 FEE 06

CB CAL 25 36 STATE COM 08 302H

CB CAL 25 36 STATE COM 08 303H

CB CAL 25 36 STATE COM 08 401H

CB CAL 25 36 STATE COM 08 402H

CB CAL 25 36 STATE COM 08 403H

Section 14 & 23, Township 23 South, Range 28 East and

Section 25 & 36, Township 23 South, Range 28 East, N.M.P.M.,

Eddy County, New Mexico

Dear Interest Owner:

This letter will serve as notice that Chevron U.S.A. Inc. is filing an application with the New Mexico Oil Conservation Division ("NMOCD") in Santa Fe, NM. seeking approval to commingle production from the attached list of wells and for Off-Lease Measurement, Sales & Storage at a common central tank battery.

Should your company have any objection, it must be filed in writing within twenty (20) days from the date of this notice. If the Oil Conservation Division determines the application complies with the applicable regulations, then it will be approved. The New Mexico Oil Conservation Division address is 1220 South St. Francis Drive, Santa Fe, New Mexico, 87505, the telephone number is 505-476-3200.

Sincerely,

Kelly Rau Land Representative

Owner	Address	State & Zip
Joe T. Milavec and Cella B. Milavec Revocable Trust, dated 7/15/94	P.O. Box 22	Peralta, NM 87042
Robert Duncan Cain, Jr. a.k.a. Burly Cain	12004 Zia NE Rd., Apt. E1	Albuquerque, NM 87123
Salem Pecos Stribling a.k.a. Sam Stribling	9300 Mabry Avenue NE	Albuquerque, NM 87109
Terry Lee Williams	14 644 CR #8	Montpelier, OH 43543
GB Williams Properties, LLC	3166 County Line Rd.	Mountain Grove, MO 65711
Melissa McCarthy fka Melissa Breaux fka Lisa Williams	1820 S. Skipworth	Spokane, WA 99206
Alex Rey Cardona	201 W Rose	Carlsbad, NM 88220
Frances S. Cardona	201 W Rose	Carlsbad, NM 88220
Patricia Ann Armedariz Veronica Marie Nieto	192 Murray St. #1 5717 Bonneville	Newark, NJ 07114
Billy Frank Hill	307 Iowa Ave	El Paso, TX 79912 Holton, KS 66436
Dale M. Richardson	5824 E 15th Ter	Kansas City, MO 64126
Dale M. Richardson	5093 E US Highway 82	Gainesville, TX 76240
FlatRock Royalties, LLC	PO Box 1287	Artesia, NM 88211
George E. Richardson	4288 American Legion Rd	Abbeville, GA 31001
Gregory A. Collier	3336 NW 12th St. Apt. #1	Oklahoma City, OK 73107
Harry J. Richardson	13363 E Asbury Dr #104	Aurora, CO 80014
Hope Royalties, LLC	P.O. Box 1326	Artesia, NM 88211
Liana Darlene Pearson	2706 Fort St.	Hays, KS 7601
Linda Sue Richardson Margaret L. Mehl	4 Sagebrush Trail	Artesia, NM 88210 Lee Summit, MO 64086
Phoenix Four, LLC	702 NE Cambridge Dr. 400 W Illinios Suite 1400	Midland, TX 79701
Robert D. Richardson	13363 E Asbury Dr #104	Aurora, CO 80014
Sheryl A. (Swearingen Johnson Collins) Gilchrist	3242 NW 43rd St.	Topeka, KS 66618
Tularosa Oil Company	P.O. Box 471349	Fort Worth, TX 76147
Mark L. Hensley	602 W. Riverside Dr.	Carlsbad, NM 88220
Mark L. Hensley	56 Giovengo Rd.	Loving, NM 88256
Pearl F. Giovengo	P.O. Box 416	Loving, NM 88256
Estate of Lawrence P. Williams	P.O. Box 1021	Princeton, Texas 75407
John Michael & Marion Richardson	3660 Highway 41	Stanley, NM 87056
Leslie B. Einstein Trust Roy A. Howard	17017 Avenida de Santa Ynez 6005 Brow Road	Pacific Palisades, CA 90272
William M. Baker and Francine L. Baker Family Trust	488 W. 6th Street	Dunster, BC, Canada Claremont, CA 91711
Marion Jane Gordon	P.O. Box 952	Carlsbad, NM 88220
Belinda Sue Williams aka Belinda Raines	13260 W 42ND ST	ODESSA, TX 79764
George O. Stribling, Trustee for Margaret Stribling, Robert Cain and Salem Strib	olii 61 AVENIDA DEL SOL	CEDAR CREST, NM 87008
James Clay Williams	743 N OAK ST	KERMIT, TX 79745
James W. Williams	7985 HIGHWAY 38	MOUNTAIN GROVE, MO 65711
John D. Stribling	P O BOX 10204	ALBUQUERQUE, NM 87184
Linville D. Williams	1345 N GREENFIELD RD	GILBERT, AZ 85234
Margaret M. Stribling	615 WINDMILL RANCH RD	ENCINTAS, CA 92024
Margaret M. Stribling MRC Permian Company	61 AVIENDA DEL SOL 5400 LBJ FREEWAY, STE 1500	CEDAR CREST, NM 87008 DALLAS, TX 75240
Stephen Frank Williams, Jr.	4927 HIGHWAY 5	HARTVILLE, MO 65667
Lanora Sue Williams Allomong	14-644 CO RD 8	MONTPELIER, OH 43543
Linda Williams Militello	P O BOX 305	WATSON, LA 70786
Lovella Kilman	8425 JAMES AVE NE	ALBUQUERQUE, NM 87111
Williams Living Trust dated March 18, 2008	1323 WILLOW LN	FARMERSVILLE, TX 75442
1836 Royalty Partners, LLC	306 W WALL ST, STE 620	MIDLAND, TX 79701
Beatrice C. Barrera	3652 BURMITE COURT	LAS CRUCES, NM 88012
Christina Elizabeth Guerrero Ranchito AD4, LP	4211 E PHILLIPS PL 2100 ROSS AVE	CENTENNIAL, CO 80122
Uplift Energy LLC	PO Box 10702	DALLAS, TX 75201 Midland, TX 79702
Barbara Lee Backman, Inc.	510 W RIVERSIDE AVE STE 400	SPOKANE, WA 99201
Brett Guitar Witherspoon	3833 ARROYO RD	FORT WORTH, TX 76109
Caki Family Limited Partnership	5851 ROYAL CREST DR	DALLAS, TX 75230
Caren G. Machell	174 WATERCOLOR WY STE 103 PMP 340	SANTA ROSA BEACH, FL 32459
Caren Gall Machell Exempt Trust	174 WATERCOLOR WY STE 103 PMP 340	SANTA ROSA BEACH, FL 32459
Carol Gibson Trust	PO BOX 701	ABILENE, TX 79604
CrownRock Minerals, L.P.	PO BOX 51933	MIDLAND, TX 79710
Cynthia Rhodes Trust	PO BOX 701 PO BOX 56429	ABILENE, TX 79604 HOUSTON, TX 77256
Earl B. Guitar, Jr. Bypass Trust Guitar Galusha, L.P.	PO BOX 56429 PO BOX 1438	ABILENE, TX 79604
Guitar Land & Cattle Company, L.P.	PO BOX 1436 PO BOX 2213	ABILENE, TX 79604 ABILENE, TX 79604
Guy Witherspoon, III	PO BOX 100403	FORT WORTH, TX 76185
Jack G. Woods, Jr.	PO BOX 341342	AUSTIN, TX 78734
JMA Oil Properties, LTD.	PO BOX 58	ABILENE, TX 79604
John Guitar Witherspoon, Jr.	7404 LEMONWOOD	FORT WORTH, TX 76133
John Kelly Guitar	PO BOX 1121	CLYDE, TX 79510
JPH Holdings, L.P.	4400 ARCADY AVE	DALLAS, TX 75205
Judy Guitar Uhey, LLC	PO BOX 632	ELIZABETHTOWN, KY 42702

Kelly Woods Leach Laura Jean Hofer Trust Lesli Guitar Nichols Melissa McGee Murchison-Guitar Family, LP

Pardue Limited Company Polk Land & Minerals, LP Pressley H. Guitar Sally Guitar Santa Elena Minerals, LP Sharon Guitar Ellis, LLC Truchas Peaks, LLC

Virginia Nevill Hoff Management Trust Wende Witherspoon Morgan Whitten Guitar Witherspoon Woods Dickens Ranch, L.P. Carnegie Energy, LLC

Craig Collins Diana Lee Peace

EnCore Permian Holding LP Evalyn Swearingen Testamentary Trust Fort Worth Mineral Company, LLC

Grant Allen Swearingen
James A. Collier, III
Jesma Roberta Hopper
Joyce Ann Sasse
Justin Nine & Sara Nine
Koray Ali Cagliergin
Lois M. Lundbland Durland
Marc Lilley & Lisa Lilley
Mark McClellan & Paula McClellan

Meredith E. Hardgrave and Helen Joyce Hardgrave Revocable Living Trust

PetroLima, LLC Princess Properties, LLC Ronald Melvin Rogers

Roy G. Barton, Jr. and Claudia R. Barton (JTWROS)

Russell T. Rudy LTD. Sharon K. Fenton

Martha Joy Stribling

Solomon Valley Community Foundation

Sonja S. Lopez Susan M. Hinkle

Terry and Carla White Trust dated May 7, 2014

The John Charles Major Trust Tim Lilley & Tashina Lilley Tundra AD3, LP Kathleen A. Phillips Thomas B. Stribling Sr. Trust State of New Mexico Jack Austin Richardson

John Michael and Marion Richardson Chalcolm Exploration, LLC

Tierra Oil Company, LLC

Richardson Mineral and Royalty LLC

Morris Schertz
Harvard Energy P

Harvard Energy Partners
Tumbler Energy Partners, LLC

The Cress Family Trust, Robert H. Cress Trustee

Linville D. Williams GB Williams Properties, LLC James and Troyce Williams

James A. Brown Family Trust Dated April 6, 2011

Browne Family Revocable LivingTrust u/a dated August 7, 2013

Watt Living Trust u/a dated January 16, 2009 Charlotte E. Wells and Kaiulani L. Bumpus (JT)

Tundra AD3, LP Stanico Energy Corporation Hillier Oil & Gas Ltd.

Highland (Texas) Eneregy Company Kaiser Francis Oil Company

B. Craig Duke

ROCKEWELL ENERGY RESOURCES LLC

4610 8TH ST
11248 S TURNER AVE
PO BOX 327
6 WOODHAVEN
PO BOX 712
PO BOX 2018
1101 BUTTERNUT
PO BOX 5383
10 WOODHAVEN CIR
PO BOX 2063
PO BOX 469

PO BOX 469 110 LOUISIANA ST, STE 500 2601 LAKEWOOD CIR 1720 SOUTHWICKE 7524 PEAR TREEE LN 4610 8TH ST

4925 GREENVILLE AVE STE 200

12512 MONARCH DR NE PO BOX 1113 1362 N 80TH RD 500 MAIN ST SUITE 1200 209 S ASHLEY PARK PO BOX 63 2926 COLUMBINE 2500 LONGVIEW DR 1900 LARKSPUR DR

3242 NW 43RD ST

410 SOUTH ARMENIA AVE, UNIT #922

527 E CLACKAMAS CIR
19008 N 98TH WAY
8580 WOODWAY DR
918 PARKLAND CIRCLE SE
6012 EAST 114TH ST
PO BOX 1113
1213 WEST THIRD ST
19955 INDIAN SUMMER LANE

PO BOX 572260 3447 SE 35TH ST PO BOX 2876 4006 SAN ANDRES NE 70 RIVERSIDE DR 1302 W THIRD ST

7751 S MEMORIAL DR APT 5209

4873 RAINTREE CIR 2100 Ross Ave, Suite 1870 PO BOX 11313 520 RANCHITOS RD NW PO BOX 1148 P. O. Box 20100

3660 Highway 41 403 Tierra Berrenda P. O. Box 700968 P. O. Box 2423 P. O. Box 2588 P. O. Box 936 P. O. Box 50938 1400 West 4th Street 1345 N. Greenfield Rd 3166 County Line Rd

7985 Highway 38, Mountain Grove

P. O. Box 928

3473 KIMBERLY RD 128 Dyrell WaY

900 Broken Feather Trail, Trailer 219

2100 Ross Ave, Suite 1870 P. O. Box 32467 4620 Livingston Ave 7557 Rambler Rd, #918 P. O. Box 21468 P. O. Box 10403

PO BOX 5484

LUBBOCK, TX 79416 ONTARIO, CA 91761 BIG SPRINGS, TX 79721 ABILENE, TX 79605 RED BLUFF, CA 96080 CARLSBAD, NM 88221 ABILENE, TX 79602 ABILENE, TX 79608 ABILENE, TX 79605 MIDLAND, TX 79702 VALLEYFORD, WA 99036 MIDLAND, TX 79701 TUSCALOOSA, AL 35405 FLOWERMOUND, TX 75022 FORT WORTH, TX 76133 LUBBOCK, TX 79416 DALLAS, TX 75206 **TOPEKA, KS 66618** ALBUQUERQUE, NM 87110

MIDLAND, TX 79702
CONCORDIA, KS 66901
FORT WORTH, TX 76102
WICHITA, KS 67209
ELGIN, OK 73538
WICHITA, KS 67204
COLUMBIA, MO 65203
GOLDEN, CO 80401
TAMPA, FL 33609
WOODBURN, OR 97071
SCOTTSDALE, AZ 85255
HOUSTON, TX 77063
ALBUQUERQUE, NM 87108
TULSA, OK 74137
MIDLAND, TX 79702
ROSWELL NM 88201

MIDLAND, TX 79702
ROSWELL, NM 88201
MONUMENT CO 80132-0000
HOBBS, NM 88240
HOUSTON, TX 77257
TOPEKA, KS 66605
SALINA, KS 67402
ALBUQUERQUE, NM 87110
ROSWELL, NM 88210
CHANUTE, KS 66720
TULSA, OK 74133
PARKER CO 80134

TULSA, OK 74133
PARKER, CO 80134
Dallas, TX 75201
MIDLAND, TX 79702
ALBUQUERQUE, NM 87110
SANTA FE, NM 87504
Albuquerque, NM 87154
Stanley, NM 87506
Roswell, NM 88201
San Antonio, TX 78270-0968
Roswell, NM 88202
Roswell, NM 88201

Roswell, NM 88201 Roswell, NM 88201 Midland, TX 79710 Roswell, NM 88201 Gilbert, AZ 85234 Mountain Grove, MO 65711

MO 65711 Elk City, OK 73648

CAMERON PARK, CA 95682 Folsom, CA 95630

Pflugerville, TX 78660
Dallas, TX 75201
Oklahoma City, OK 73123
Dallas, TX 75209
Dallas, TX 75231
Tulsa, OK 74121
Midland, TX 79702

OKLAHOMA CITY, OK 73112

Read & Stevens, Inc. Desert States Energy, Inc. OXY USA WTP Limited Partnership Marathon Oil Permian, LLC

Bogle Oil, Inc, BX4, LLC Cheryl Beck

Concepcion C. Onsurez Revocable Trust

Crystal A. Howard Danielle Levine-Baum Darrin M. Margulies Trust

David L. Margulies and Gloria S. Margulies Trust

El Rojo, L.L.C. **Emil Berger Trust** Estate of Cella B. Milavec **Greg Martinez** Harvey R. Hicks, Jr.

Heather Holesapple Oil, Gas and Mineral Management

Howard Family Resources, LLC

Joan W. Clem Joe A. Clem

John Draper Brantley, Jr.

Judith Clem Hamilton

Johnny L. Reid, husband of, & Jackie L. Reid, as JTS

Julee Marguiles-Metz Linda Sue Williams Militello Margaret Stribling Mark D. Howard

Marsha Sue Kantor Melinda Thompson Merland, Inc.

Pegasus Resources, LLC Renee Ann Levine-Blonder Richard Holesapple Revocable Trust Ross Duncan Properties, LLC

Sammy King Price Shayna Levine-Hoffman Solomon N. Grover Trust Stennis Family Trust H Tommy Lee Pierce Tundra AD3, PL

Urquidez Family Living Trust Valdez Family 2006 Irrevocable Trust

Brady Lynn Raindl Brandi Blair Raindl Brent Mitchell Raindl Cynthia Fay Lee Debra Kay Primera George McBeath Tracy Mittie Beth Haves Morris E. Schertz Ricky D. Raindl Robert Mitchell Raindl Susie Belle Bindel

Thunder Moon Resources, LLC CapRock Resources, LLC Glasgow Oil & Gas Company

Kerry Lynn Paape Stroube Energy Corporation William Robert Paape McMullen Minerals, LLC **BK Exploration Corporation** TLW Investments, LLC Alpha Permian Resources, LLC Alpha Energy Partners

400 N. Pennsylvania Ave 230 S. River St.

5 Greenway Plaza, Suite 110 5555 San Felipe St.

P O BOX 460 21915 E SILVER CREEK CT

1229 SASEBO NE P O BOX 393 1563 SOLANA AVE

3908 OLEANDER COURT #P 5502 MURIETTA AVE 5502 MURIETTA AVE P O BOX 514

12211 IDAHO AVE #104 119 TIERRA DEL SOL LOOP 8270 CHASE WAY

3216 W BELMONT AVE P O BOX 5383 P O BOX 230222 1033 NEWCASTLE DR P O BOX 1402 706 W RIVERSIDE RD 245 E LONDON RD 5136 N 31ST PL #627 4534 RADFORD AVE P O BOX 305

61 AVIENDA DEL SOL 4590 HALKIRK CT 75 STONE RUN RD P O BOX 740362 P O BOX 548 P O BOX 733980 21234 PROVIDENCIA ST P O BOX 40909

P O BOX 647 4905 W PINE LODGE RD 22405 KEARNY ST 5502 MURIETTA AVE

200 MICHELLE DR

681 ELKINS LANE 2100 ROSS AVE, STE 1870 LB-9

9021 N 63RD DR 8844 FCHO I N PO BOX 65043 PO BOX 853 3315 LANCELOT DR 416 N LAKE ST PO BOX 28504 10504 LEXINGTON AVE 116 W PEACH LANE P O DRAWER 2588 PO BOX 142454 PO BOX 853 1212 WEST URAL DR P. O. Box 180573

6859 Riverbrook Trace 17194 Preston Rd.No. 102 LB 249

1110 Kennan Rd.

P. O. Box 670857

P. O. Box 670581

P O Box 849

10159 E. 11th Street, Suite 401

1001 Fannin, Suite 2020 P O Box 10701 508 W WALL ST, STE 1200

Roswell, NM 88201 Wimberley, TX 78676 Houston, TX 77046-0521 Houston, TX 77056 **DEXTER, NM 88230** QUEEN CREEK, AZ 85142 ALBUQUERQUE, NM 87112 LOVING, NM 88256-0393 BERKELEY, CA 94707 CALABASAS, CA 91302 SHERMAN OAKS, CA 91401 SHERMAN OAKS, CA 91401 CHANDLER, AZ 85244 LOS ANGELES, CA 90025 BELEN. NM 87002 ARVADA, CO 80003 PHOENIX, AZ 85051 **DENVER, CO 80217** PORTLAND, OR 97281 WEATHERFORD, TX 76086 EAGAR, AZ 85925 CARLSBAD, NM 88220

LOVING, NM 88256 PHOENIX, AZ 85016 STUDIO CITY, CA 91607 WATSON, LA 70786 CEDAR CREST, NM 87008 PALM HARBOR, FL 34685 BEDMINSTER NJ 07921 ARVADA, CO 80003 CARLSBAD, NM 88221 DALLAS, TX 75373 AUSTIN, TX 78704

WOODLAND HILLS, CA 91364

ARTESIA, NM 88211 ROSWELL, NM 88201 CALABASAS, CA 91302 SHERMAN OAKS, CA 91401 SANTA FE, NM 87501 HUNTVILLE, TX 77340 DALLAS, TX 75201 GLENDALE, AZ 85302 PEORIA AZ 85345 LUBBOCK, TX 79464 **TAHOKA. TX 79373 DALLAS, TX 75229** CARLSBAD, NM 88220 AUSTIN, TX 78755

ALBUQUERQUE, NM 87112 CARLSBAD, NM 88220 ROSWELL, NM 88202 IRVING, TX 75014 **TAHOKA, TX 79373** CARLSBAD, NM 88220 Dallas, TX 75218 Dallas, TX 75367-0581 Prosper, TX 75078 Columbus, GA 31904 Dallas TX 75248 West Lake Hills, TX 78746 Fort Worth, TX 76147 Tulsa, OK 74128 Houston, TX 77002

Midland TX 79702

MIDLAND, TX 79701

City, St

PS Form 3800, April 2015 PSN 7530-02-000-9047

CERTIFIED MAIL® RECEIPT Domestic Mail Only For delivery information, visit our website at www.usps.com®. Certified Mail Fee \$ Extra Services & Fees (check box, add fee as appropriate) Return Receipt (hardcopy)	U.S. POSTAI SETVICE CERTIFIED MAIL® RECEIPT Domestic Mail Only For delivery information, visit our website at www.usps.com®. OFFICIAL SE Certified Mail Fee S Extra Services & Fees (check box, add fee as appropriate). Return Receipt (hardcopy) \$ Return Receipt (hardcopy) \$ Return Receipt (electronic) \$ Adult Signature Required \$ Adult Signature Required \$ Adult Signature Restricted Delivery \$ Postmark Here Pos Pos S PEGASUS RESOURCES LLC P O BOX 733980 Ser DALLAS, TX 75373
U.S. Postal Service CERTIFIED MAIL® RECEIPT Domestic Mail Only For delivery Information, visit our website at www.usps.com®. Certified Mail Fee \$ Extra Services & Fees (check box, add fee as appropriate) Return Receipt (feetcronic)	U.S. Postal Service CERTIFIED MAIL® RECEIPT Domestic Mail Only For delivery information, visit our website at www.usps.com®. Certified Mail Fee SExtra Services & Fees (check box, add fee as appropriate) Return Receipt (hardcopy) SEXTRADE Restricted Delivery SEXTRADE Restricted Delivery SEXTRADE REV TRST POBOX 40909 AUSTIN, TX 78704 Sireet and A
U.S. Postal Service To CERTIFIED MAIL® RECEIPT Domestic Mail Only For delivery information, visit our website at www.usps.com®. Certified Mail Fee Sextra Services & Fees (check box, add fee as appropriate) Return Receipt (electronic) Return Receipt (electronic) Adult Signature Required Adult Signature Required Adult Signature Restricted Delivery \$ Postage Total F Shayna Levine-Hoffman Sec Reverse for Instructions Per CEIPT Domestic Mail Cell Cell Postage Total F Shayna Levine-Hoffman Sec Reverse for Instructions Per CEIPT Domestic Mail Cell Postage Total F Shayna Levine-Hoffman Sec Reverse for Instructions	U.S. Postal Service TM CERTIFIED MAIL® RECEIPT Domestic Mail Only For delivery information, visit our website at www.usps.com®. Certified Mail Fee Extra Services & Fees (check box, add fee as appropriate) Return Receipt (nardcopy) Return Receipt (electronic) Certified Mail Restricted Delivery \$ Postmark Here Adult Signature Restricted Delivery \$ Postage SamMY KING PRICE 4905 W PINE LODGE RD ROSWELL, NM 88201

iate) Postmark
Here

IICE
3E RD
3201


See Reverse for Instruct Postmark Here 3 PRICE ODGE RD ROSWELL, NM 88201 2 Street an City, State

See Reverse for Instructions


See Reverse for Instructions

Domes For del	stic Mail Only very information, visit our website a	at www.uene.com®
O TOTAL	very information, visit our website a	E E ATTA TRANS
	JEFIGIAL	USE
Certified M	ail Fee	
U S		
EXTRA Service	ces & Fees (check box, add fee as appropriate) scelpt (hardcopy)	
	eceipt (hardcopy) \$eceipt (electronic) \$	Postmark
Gertifled	Mail Restricted Delivery \$	Here
Adult Sig	nature Required \$	11010
Adult Sig	nature Restricted Delivery \$	
Postage		
Postage \$ Total Pos	- g	
- lotai Pos	STENNIS FAMILY TR	l H
\$ Sent To	200 MICHELLE DR	
- Sent 10		
Sent To	SANTA FE, NM 8750	01
City, Stat		

120	U.S. Postal Service™ CERTIFIED MAIL® REC Domestic Mail Only	EIPT
-7 -0	For delivery information, visit our website	e at www.usps.com®.
0007 2270	Certified Mall Fee \$ Extra Services & Fees (check box, add fee as appropriate) Return Receipt (hardcopy)	USE Postmark
7P+0 00	Certifled Mail Restricted Delivery \$	Here
	s 2100 ROSS AVE, STE 187	0 LB-9
7019	Street DALLAS, TX 75201	
	City, S PS Form 3800, April 2015 PSN 7530-02-000-9047	See Reverse for Instructions



T I	For delivery information, visit	our website at	www.usps.com®.
	OFFIC	IAL	USE
- S	Certified Mail Fee		
	ixtra Services & Fees (check box, add fee a	s appropriate)	
	Return Receipt (electronic) S		Postmark
	Certified Mail Restricted Delivery \$ Adult Signature Required \$		Here
	Adult Signature Restricted Delivery \$ Postage		
\$	SOLONAON N	GROVER T	RLIST
	otal i dat	RIETTA AVI	
S	SHERMAN O		
S	Street and	ANJ, CA J1	.401
11			
č	Dity, State		
P U D	PS Form 3800, April 2015 PSN 7530-02 J.S. Postal Service™ CERTIFIED MAIL® Domestic Mail Only	RECEI	
	PS Form 3800, April 2015 PSN 7530-02 J.S. Postal Service™ CERTIFIED MAIL®	RECEI	PT
P U C D	PS Form 3800, April 2015 PSN 7530-02 J.S. Postal Service™ CERTIFIED MAIL® Domestic Mail Only	RECEI	PT
P Ceris	J.S. Postal Service TM CERTIFIED MAIL® Domestic Mail Only or delivery information, visit ou	RECEIR	PT
P Ceris	J.S. Postal Service J.S. Postal Service J.S. Postal Service Dentified Mail Only or delivery information, visit ou OFFIGER Ta Services & Fees (check box, edd fee as a leaturn Receipt (hardcopy)	RECEIR	PT www.usps.com*. USE
F Extr	J.S. Postal Service TM CERTIFIED MAIL® Domestic Mail Only or delivery information, visit ou tifled Mail Fee ra Services & Fees (check box, add fee as a Return Receipt (hardcopy) \$ Return Receipt (hardcopy) \$ Return Receipt (electronic) \$ Certified Mail Restricted Delivery \$	RECEIR	PT
Cerris Extra	J.S. Postal Service J. J	RECEIR	evw.usps.com°. USE
FF \$ Extra C	J.S. Postal Service TM CERTIFIED MAIL® Domestic Mail Only or delivery information, visit out tiffed Mail Fee ra Services & Fees (check box, add fee as a Return Receipt (hardcopy) \$ Return Receipt (electronic) \$ Certified Mail Restricted Delivery \$ Adult Signaturo Restricted Delivery \$ Adult Signaturo Restricted Delivery \$ stage	RECEIR T website at with the second	evw.usps.com°. USE
F Cerris Poss	U.S. Postal Service TM CERTIFIED MAIL® Domestic Mail Only or delivery information, visit out tifled Mail Fee ra Services & Fees (check box, add fee as a leturn Receipt (hardcopy) \$ Return Receipt (hardcopy) \$ Certified Mail Restricted Delivery \$ Adult Signature Required \$ Adult Signature Restricted Delivery \$ stage	RECEIR r website at with the propriate of the propriate	evw.usps.com°. USE
F Cerris S Extra C Cerris S Tot	J.S. Postal Service L. Service Adult Signaturo Restricted Delivery \$ J.S. Postal Service Active Company or delivery information, visit out the company of t	RECEIR r website at with the percentage of the	Postmark Here
F Cerris \$ Extra	U.S. Postal Service J.S. Postal Service J.S. Postal Service Dentified Mail Only Or delivery information, visit out Titified Mail Fee Ta Services & Fees (check box, add fee as a feeture Receipt (hardcopy) Certified Mail Restricted Delivery Adult Signature Required J. Adult Signature Restricted Delivery Stage TOMMY I 681 ELK HUNTVILL	RECEIR r website at with the propriate of the propriate	Postmark Here
F Cerris \$ Extra	J.S. Postal Service L. Service Adult Signaturo Restricted Delivery \$ J.S. Postal Service Active Company or delivery information, visit out the company of t	RECEIR r website at with the percentage of the	Postmark Here



City, St.

PS Form 3800, April 2015 PSN 7530-02-000-9047

	or delivery information, visit our website	at www.usps.com®.	
Cer	rtified Mail Fee	1 W W Best	
	ra Services & Fees (check box, add fee as appropriate) Return Receipt (hardcopy) Return Receipt (efectronic) Certifled Mail Restricted Delivery \$ Adult Signature Required \$ Adult Signature Restricted Delivery \$ stage	Postmark Here	
s	BRANDI BLAIR RAII	MDI	
1.4	PO BOX 853	VDL	
9 I	TAHOKA, TX 7937	73	
-	eet an		
City	y, Stal		
PS	Form 3800, April 2015 PSN 7530-02-000-9047	See Reverse for Instructions	
70 8231	U.S. Postal Service™ CERTIFIED MAIL® RE Domestic Mail Only For delivery information, visit our web Certified Mail Fee		
0007 25	\$ Extra Services & Fees (check box, add fee as appropri. Return Receipt (hardcopy) \$ Return Receipt (electronic) \$ Certified Mail Restricted Delivery \$ Adult Signature Required \$	Postmark Here	
P	Adult Signature Restricted Delivery \$Postage		
75	Total Pos CYNTHIA FAYE	LEE	
ır	\$ 416 N LAKE	ST	
707	Street an CARLSBAD, NM	88220	
1,-	Čity, Stat		
	PS Form 3800, April 2015 PSN 7530-02-000-904	See Reverse for Instructions	
101, 2270 8255	For delivery information, visit our We Certified Mail Fee \$ Extra Services & Fees (check box, add fee as appropriate the company of the compa	bsite at www.usps.com®.	
E			
5	Postage		
	\$ CEOPCE MCDEA		

10504 LEXINGTON AVE ALBUQUERQUE, NM 87112

Street and

2014 1640 0001 22	\$ Extra Services & Fees (check box, add fee as appropriate) Return Receipt (hardcopy) \$ Return Receipt (electronic) \$ Certified Mail Restricted Delivery \$ Adult Signature Required \$ Adult Signature Restricted Delivery \$ Postage \$ Total Posi BRADY LYNN RAIN \$ Sent To LUBBOCK, TX 794	_
4558 OY:	U.S. Postal Service TM CERTIFIED MAIL® REC Domestic Mail Only For delivery information, visit our website Certified Mail Fee	
7019 1640 0001 22	\$ Extra Services & Fees (check box, add fee as appropriate) Return Receipt (hardcopy)	Postmark Here
9+	U.S. Postal Service™ CERTIFIED MAIL® REC Domestic Mail Only	See Reverse for Instruction

CERTIFIED MAIL® RECEIPT

Domestic Mail Only

	8248
	2270
	1000
	1640
	7019
ctions	Č

For delivery information, visit our website at	www.usps.com
Certified Mail Fee \$ Extra Services & Fees (check box, add fee as appropriate) Return Receipt (hardcopy) Return Receipt (electronic) Certified Mail Restricted Delivery Adult Signature Required Adult Signature Restricted Delivery \$ Postage	Postmark Here
DEBRA KAY PRIMERA Sent To PO BOX 28504 AUSTIN, TX 78755	Here d S
Öliy, Stat PS Form 3800, April 2015 PSN 7530-02-009-9047	See Heverse for insufficient assets

7019

Sent To

Street and

City, State,

PS Form 3800, April 2015 PSN 7530-02-000-9047

For delivery information, visit our website at ww	w usps com [®]
of E I O I A I	W.usps.com .
Certified Mail Fee \$ Extra Services & Fees (check box, add fee as appropriate)	JSE
Return Receipt (hardcopy) S	Postmark Here
Some To ROSWELL, NM 88202	
Street and	
PS Form 3800, April 2015 PSN 7530-02-000-9047 See R	everse for Instructions
U.S. Postal Service [™] CERTIFIED MAIL [®] RECEIP Domestic Mail Only	T
	w.usps.com®.
OFFICIAL I	JSE
Certified Mail Fee	
Extra Services & Fees (check box, add fee as appropriate) Return Receipt (hardcopy)	Postmark Here
ROBERT MITCHELL RAIND	L
PO BOX 853	
TAHOKA, TX 79373	
TAHOKA, TX 79373	
Sent To TAHOKA, TX 79373	Reverse for Instructions
Sent To TAHOKA, TX 79373	Reverse for Instructions
Sent To Street at City, Sta PS Form 3800, April 2015 PSN 7530-02-000-9047 U.S. Postal Service TM CERTIFIED MAIL® RECE Domestic Mail Only	
Sant To Siried at City, Sta PS Form 3800, April 2015 PSN 7530-02-000-9047 U.S. Postal Service TM CERTIFIED MAIL® RECE Domestic Mail Only For delivery information, visit our website at	IPT
Sent To Sireet at City Sta PS Form 3800, April 2015 PSN 7530-02-000-9047 U.S. Postal Service CERTIFIED MAIL® RECE Domestic Mail Only For delivery information, visit our website at Certified Mail Fee S Extra Services & Fees (check box, add fee as appropriate) Return Receipt (hardcopy) Return Receipt (hardcopy) Certified Mail Restricted Delivery \$	IPT
Sent To Sireet at City, Sta PS Form 3800, April 2015 PSN 7530-02-000-9047 U.S. Postal Service CERTIFIED MAIL® RECE Domestic Mail Only For delivery information, visit our website at Certified Mail Fee S Extra Services & Fees (check box, add fee as appropriate) Return Receipt (hardcopy) Return Receipt (hardcopy) Return Receipt (electronic) S TAHOKA, TX 79373	IPT www.usps.comº. USE

SUSIE BELLE RAINDL

1212 WEST URAL DR

CARLSBAD, NM 88220

Extra	aturn Receipt (hard- aturn Receipt (elect ertified Mall Restric dult Signature Requ dult Signature Restr ge	Icopy) tronic) sted Delivery uired sricted Deliver	add fee as approgrit \$ \$ \$ \$ \$ y \$	ate)	Postmark Here
Extra Extra C O A O A O A O Total	aturn Receipt (hard- aturn Receipt (elect ertified Mall Restric dult Signature Requ dult Signature Restr ge	Icopy) tronic) sted Delivery uired sricted Deliver	\$ \$ \$	iate)	
Posta \$ Total	ge		уэ		
	Pc			\neg	
		MITT	IE BETH HA	AYES	
Sent		116 V	V PEACH L	ANE	_
Stree		CARLS	BAD, NM 8	38220	
City,	5t.				
PS F	orm 3800, Apr	ril 2015 PS	N 7530-02-000-9047	See Re	everse for Instru
Certif	ed Mail Fee	FI	CIA	1	JSE
Fo	OF	FI	CIA	L	JSE
Certif	ed Mail Fee				
	Services & Fees		add fee as appropri	3te)	
☐ □R	eturn Receipt (elect	tronic)	ss	***************************************	Postmark Here
	fult Signature Requ	ulred	\$		пете
Posta	fult Signature Resti gf	ricted Deliver	у э	=	
Posta	P,	RICK	Y D RAINE)L	
100			BOX 14245		
Sent Siree		IRVIN	IG, TX 750	14	
Stree	Ēē.				***
City,	51.				***
1	Contract of the Contract of th	11 201E po	N 7530-02-000-9047	See Re	everse for Instru
	orm 3800, Apr	n zu i 5 PSI	700 0077		
	orm 3800, Apr	11 2015 PSI	32 300 3377		
PS F					
PS F	S. Posta	al Serv			

U.S. Postal Service"

Domestic Mail Only

CERTIFIED MAIL® RECEIPT

9168	U.S. CEF Dome:
0001 2270	Certified M \$ Extra Servi Return R Return R Certified Adult Sig
7019 1640	Postage \$ Total Posta \$ Sent To Street and
	City, State,
	גבט מלבב גססט סאטג פו

Postmark
Here

1rces, LLC
73
18

See Reverse for Instruction
See Reverse for Instructi ices & Fees (check box, add fee as appropriate)
Receipt (hardcopy) \$______
Receipt (electronic) \$_____ Mall Restricted Delivery gnature Required gnature Restricted Delivery \$ aç Thunder Moon Resources, LLC P. O. Box 180573 Dallas, TX 75218 Ä Ž 3800, April 2015 PSN 7530-02-000-9047

U.S. FUSIAI SELVICE	U.U. I USIAI DEI VICE
CERTIFIED MAIL® RECEIPT	CERTIFIED MAIL® RECEIPT
Domestic Mail Only	Domestic Mail Only
For delivery information, violatous website at your years come	M For delivery left and left a
	For delivery information, visit our website at www.usps.com*.
- OFFICIAL USE	D UFFICIAL USE
Certified Mail Fee	Certified Mail Fee
\$ Extra Services & Fees (check box, add fee as appropriate)	Extra Services & Fees (check box, add fee as appropriate)
Return Receipt (hardcopy) \$	Return Receipt (hardcopy) \$
☐ ☐ Return Receipt (electronic) S Postmark	Return Receipt (electronic) \$ Postmark
Gertifled Mail Restricted Delivery \$ Here Gertifled Mail Restricted S Here	Gertified Mali Restricted Delivery \$ Here
/ Adult Signature Restricted Delivery S	Adult Signature Restricted Delivery \$
Postage	Postage
J S Total Posts Glasgow Oil & Cas Company	CapRock Resources, LLC
Glasgow Oil & Gas Company	P. O. Box 670581
I Sent To P O Roy 849	IT Sept To
	Dallas, 1X 75367-0581
Street and Prosper, TX 75078	C Street all
City, State,	City, Sta
	PS Form 3800, April 2015 PSN 7530-02-000-9047 See Reverse for Instruc
PS Form 3800, April 2015 PSN 7530-02-000-9047 See neverse for instructions	TO TOTAL GOOD, April 2013 Fak /350-2-000-304/ See neverse for instruc
U.S. Postal Service™	U.S. Postal Service™
CERTIFIED MAIL® RECEIPT	CERTIFIED MAIL® RECEIPT
Domostic Mail Only	Domostic Mail Only
For delivery information, visit our website at www.usps.com ^o .	For delivery information, visit our website at www.usps.com°.
OFFICIAL USE	- OFFICIAL USE
Certified Mall Fee	Certified Mail Fee
Extra Services & Fees (check box, add fee as appropriate) Return Receipt (hardcopy)	Return Receipt (hardcopy) \$
Return Receipt (electronic) \$ Postmark	Return Receipt (electronic) \$ Postmark
Certified Mail Restricted Delivery \$ Here	Certified Mail Restricted Delivery \$ Here
Adult Signature Required \$	☐ Adult Signature Required \$ ☐ Adult Signature Restricted Delivery \$
Postage	Postage
S Stroube Francy Connection	Kerry Lynn Paape
Total Posta Stroube Energy Corporation	Refly Lyffil Faape 6859 Riverbrook Trace
\$ 17194 Preston Rd.No. 102 LB 249	5
Dallas TX 75248	
Street and)	Street and A
City, State,	City, State, ∠
ony outsy.	
PS Form 3800, April 2015 PSN 7530-02-000-9047 See Reverse for Instructions	PS Form 3800, April 2015 PSN 7530-02-000-9047 See Reverse for Instruc
U.S. Postal Service [™]	U.S. Postal Service [™]
CERTIFIED MAIL® RECEIPT	CERTIFIED MAIL® RECEIPT
Domestic Mail Only	Pomostic Meil Only
For delivery information, visit our website at www.usps.com®.	For delivery information, visit our website at www.usps.com ^o .
OFFICIAL USE	OFFICIAL USE
Certified Mall Fee	Certified Mail Fee
U S	
Extra Services & Fees (check box, add fee as appropriate) Return Receipt (hardcopy) \$	EXTra Services & Fees (check box, add fee as appropriate)
Return Receipt (electrosic) S Postmark	Return Receipt (electronic) \$ Postmark
Certifled Mall Restricted Delivery \$ Here	Cartified Mail Restricted Delivery \$ Here
Adult Signature Required \$	Adult Signature Required \$
Postage	Postage
J .	=
William Robert Paape	Total Post McMullen Minerals, LLC

| Return Receipt (electronic) | Retu

72	U.S. Postal Service CERTIFIED MAIL® RECEIPT Domestic Mail Only	
m l	For delivery information, visit our website at www.usps	i.com®.
	OFFICIAL US	E
1000	Extra Services & Fees (check box, add fee as appropriate) Return Receipt (hardcopy) \$ Postr Return Receipt (electronic) \$ Postr Gartified Mail Restricted Delivery \$ He Adult Signature Required \$ Adult Signature Restricted Delivery \$	
	TLW Investments, LLC	
5	Sent To 1001 Fannin, Suite 2020	-
7019	Houston, TX 77002	
	PS Form 3800, April 2015 PSN 7530-02-000-9047 See Reverse f	
	See Reverse f	or Instructions
47.5	U.S. Postal Service™ CERTIFIED MAIL® RECEIPT Domestic Mail Only	
70 8	For delivery information, visit our website at www.usp	s.com [®] .
22 1000	The second secon	stmark lere
1640	Postage \$ Total Pos ALPHA ENERGY PARTNERS LLC	
	s 508 W WALL ST, STE 1200	
	Sent To MIDLAND, TX 79701	-
7019	Street an	********
	City, Stat.	
	PS Form 3800 , April 2015 PSN 7530-02-000-9047 See Reverse	for Instructions
139	U.S. Postal Service [™] CERTIFIED MAIL [®] RECEIPT Domestic Mail Only	
70 84	For delivery information, visit our website at www.usps	s.com®.
0001 25	Certified Mail Restricted Delivery \$ Ho	mark ere
1640	\$ lobert Duncan Cain, Jr. a.k.a. Burly Ca	ain .
	s 12004 Zia NE Rd., Apt. F1	
	Sent To Albuquerque, NM 87123	
7019	Street a	
	City, State, Lir+-	
	PS Form 3800, April 2015 PSN 7530-02-000-9047 See Reverse	for Instructions

2	U.S. Postal Service™ CERTIFIED MAIL® RECEIPT Domestic Mail Only	
-	For delivery information, visit our website at www.usps.com®.	Ш
Г	Certified Mail Fee	_
	\$ Extra Services & Fees (check box, add fee as approfitate) Return Receipt (flardcopy)	
	\$ BK Exploration Corporation	
	\$ 10159 E. 11th Street, Suite 401 Tulsa, OK 74128	-
ř		
	City, State, 2	_
	PS Form 3800, April 2015 PSN 7530-02-000-9047 See Reverse for Instruction	n
= C	U.S. Postal Service™ CERTIFIED MAIL® RECEIPT Domestic Mail Only	
	For delivery information, visit our website at www.usps.com°. OFFICIAL USE Certified Mail Fee	1
	H s	
	CATICA SerVICES & Pees (CHECK BOX, and ree as appropriate)	
E	Certified Mail Restricted Delivery \$ Here	
	Adult Signature Restricted Delivery \$	
=	Postage S	
-	Alpha Permian Resources, LLC	
0	3	-
	Street and Aj Midland, TX 79702	**
1.	<u> </u>	
ľ	City, State, 2	
	City, State, 2 PS Form 3800, April 2015 PSN 7530-02-000-9047 See Reverse for Instruction	ī
ת	PS Form 3800, April 2015 PSN 7530-02-000-9047 U.S. Postal Service™ CERTIFIED MAIL® RECEIPT Domestic Mail Only	
	PS Form 3800, April 2015 PSN 7530-02-000-9047 U.S. Postal Service™ CERTIFIED MAIL® RECEIPT Domestic Mail Only	n
8 4 Z	U.S. Postal Service TM CERTIFIED MAIL® RECEIPT Domestic Mail Only For delivery information, visit our website at www.usps.com®. Certified Mail Fee	
548 A755 LUUU	U.S. Postal Service TM CERTIFIED MAIL® RECEIPT Domestic Mail Only For delivery information, visit our website at www.usps.com®. Certified Mail Fee S Extra Services & Fees (check box, add fee as appropriate) Return Receipt (tardcopy) Return Receipt (electronic) Postmark	
548 A755 LUUU	U.S. Postal Service TM CERTIFIED MAIL® RECEIPT Domestic Mail Only For delivery information, visit our website at www.usps.com®. Certified Mail Fee S Extra Services & Fees (check box, add fee as appropriate) Return Receipt (tardcopy) Return Receipt (electronic) Postmark	
1.cun nnn, 2278 842	U.S. Postal Service TM CERTIFIED MAIL® RECEIPT Domestic Mail Only For delivery information, visit our website at www.usps.com®. Certified Mail Fee S Extra Services & Fees (check box, add fee as appropriate) Return Receipt (tardcopy) Return Receipt (electronic) Postmark	
1.cun nnn, 2278 842	U.S. Postal Service TM CERTIFIED MAIL® RECEIPT Domestic Mail Only For delivery information, visit our website at www.usps.com®. Certified Mail Fee S Extra Services & Fees (check box, add fee as appropriate) Return Receipt (tardcopy) Return Receipt (electronic) Postmark	
548 A755 LUUU	U.S. Postal Service TM CERTIFIED MAIL® RECEIPT Domestic Mail Only For delivery information, visit our website at www.usps.com®. Certified Mail Fee S Extra Services & Fees (check box, add fee as appropriate) Return Receipt (tardcopy) Return Receipt (electronic) Postmark	
1.cun nnn, 2278 842	U.S. Postal Service TM CERTIFIED MAIL® RECEIPT Domestic Mail Only For delivery information, visit our website at www.usps.com®. Certified Mail Fee S Extra Services & Fees (check box, add fee as appropriate) Return Receipt (tardcopy) Return Receipt (electronic) Postmark	
1.cun nnn, 2278 842	U.S. Postal Service TM CERTIFIED MAIL® RECEIPT Domestic Mail Only For delivery information, visit our website at www.usps.com®. Certified Mail Fee S Extra Services & Fees (check box, add fee as appropriate) Return Receipt (tardcopy) Return Receipt (electronic) Postmark	
1.cun nnn, 2278 842	U.S. Postal Service TM CERTIFIED MAIL® RECEIPT Domestic Mail Only For delivery information, visit our website at www.usps.com®. Certified Mail Fee S Extra Services & Fees (check box, add fee as appropriate) Return Receipt (tardcopy) Return Receipt (electronic) Postmark	
1.cun nnn, 2278 842	U.S. Postal Service TM CERTIFIED MAIL® RECEIPT Domestic Mail Only For delivery information, visit our website at www.usps.com®. Certified Mail Fee S Extra Services & Fees (check box, add fee as appropriate) Return Receipt (tardcopy) Return Receipt (electronic) Postmark	
1.cun nnn, 2278 842	U.S. Postal Service TM CERTIFIED MAIL® RECEIPT Domestic Mail Only For delivery information, visit our website at www.usps.com®. Certified Mail Fee S Extra Services & Fees (check box, add fee as appropriate) Return Receipt (tardcopy) Return Receipt (electronic) Postmark	
1.cun nnn, 2278 842	U.S. Postal Service TM CERTIFIED MAIL® RECEIPT Domestic Mail Only For delivery information, visit our website at www.usps.com®. Certified Mail Fee Sextra Services & Fees (check box, add fee as appropriate) Return Receipt (hardcopy) Return Receipt (electronic) Certified Mail Restricted Delivery Adult Signature Required Adult Signature Required Adult Signature Required Adult Signature Restricted Delivery S Postage Joe T. Milavec and Cella B. Milavec Total Po Revocable Trust, dated 7/15/94 P.O. Box 22 Peralta, NM 87042	

L L	Domestic Mail Only
4	
L L	J Odrtined (Mail 1 66
п	Extra Services & Fees (check box, add fee as appropriate)
Ë	Return Receipt (hardcopy) S Postmark
	Certified Mall Restricted Delivery \$ Here
	Adult Clanatum Destricted Dallings &
7.5.4.0	Postage
P.L.D.C	Sent To 14 644 CR #8
	Montpelier, OH 43543
1	City, State,
	PS Form 3800, April 2015 PSN 7530-02-000-9047 See Reverse for Instructions
	See neverse for instructions
8477	U.S. Postal Service™ CERTIFIED MAIL® RECEIPT Domestic Mail Only
9 6	For delivery information, visit our website at www.usps.com®.
	OFFICIAL USE
	Certified Mail Fee
П	Extra Services & Fees (check box, add fee as appropriate)
	Return Receipt (hardcopy) \$
	Certified Mail Restricted Delivery \$ Here
	Adult Signature Restricted Delivery \$
10	Postage \$ #Plics McCartle # 20 10
ם	Total Postage Aelissa McCarthy fka Melissa Breaux fka
5	\$ Lisa Williams
7019	1820 S. Skipworth
-	Spokane, WA 99206
	PS Form 3800, April 2015 PSN 7530-02-000-9047 See Reverse for Instructions
191	U.S. Postal Service [™] CERTIFIED MAIL® RECEIPT Domestic Mail Only
中日	For delivery information, visit our website at www.usps.com®.
0	OFFICIAL USE
7	
П	Extra Services & Fees (check box, edd fee as appropriate)
1000	Heturn Receipt (hardcopy) \$
	☐ Certified Mail Restricted Delivery \$ Here ☐ Adult Signature Required \$
	Adult Signature Restricted Delivery \$Postage
1640	
	Total Post Frances S. Cardona
19	Sent To 201 W Rose
0	Carlsbad, NM 88220
1,~	City, State

PS Form 3800, April 2015 PSN 7530-02-000-9047 See Reverse for Instructions

9448	CERTIFIED MAIL® REC	CEIPT
9	For delivery information, visit our website	e at www.usps.com®.
	OFFICIAL	USE
270	Certified Mail Fee	
ū	\$ Extra Services & Fees (check box, add fee as appropriate)	
ᅼ	Return Receipt (hardcopy) \$	Postmark
1000	Certified Mail Restricted Delivery \$	Here
	Adult Signature Required \$	
7	Postage	
1640	Total Postralem Pecos Stribling a.k.a	. Sam Stribling
	\$ 9300 Mabry Aven	_
7019	Albuquerque NM	
7	Street and.	
	City, State,	••••
	PS Form 3800, April 2015 PSN 7530-02-000-9047	See Reverse for Instruction
9460	U.S. Postal Service [™] CERTIFIED MAIL [®] REC Domestic Mail Only For delivery information, visit our website	
	OFFICIAL	e at www.usps.com
2	Certified Mall Fee	. USE
n n	s	
	Extra Services & Fees (check box, add fee as appropriate) Return Receipt (hardcopy)	
0001	Return Receipt (electronic) \$	Postmark Here
	Adult Signature Required \$	11616
	Adult Signature Restricted Delivery \$Postage	
1640	s GB Williams Proper	ties, LLC
	3166 County Lin	ie Rd.
	Sent To Mountain Grove, N	IO 65711 —
707	Street and A	See.
	City, State, Z.,	***
	PS Form 3800, April 2015 PSN 7530-02-000-9047	See Reverse for Instruction
+8+	U.S. Postal Service™ CERTIFIED MAIL® REC Domestic Mail Only	经验证的
마	For delivery information, visit our website	e at www.usps.com ^o .
	OFFICIAL	USE
227	Certified Mail Fee \$	X III
	Extra Services & Fees (check box, add fee as appropriate) Return Receipt (hardcopy)	nine I
0001	Return Receipt (electronic) \$	Postmark
	Certified Mall Restricted Delivery \$	Here
8	Adult Signature Restricted Delivery \$	151
049	e	12:-
	Total Posta Alex Rey Cardo	na 🐇
5	\$ 201 W Rose	220
707	Carlsbad, NM 88	220
1,-	City, State, .	3/
		S. S.
	PS Form 3800, April 2015 PSN 7530-02-000-9047	See Reverse for Instruction,
		In the second
		t to
		See a se
		Section 19 19 19 19 19 19 19 19 19 19 19 19 19
		na 252/2021 3:42:45 PM

7.4	CERTIFIED MAIL® RECEIPT Domestic Mail Only	20	CERTIFIED MAIL® RECEIPT Domestic Mail Only
70 85	For delivery information, visit our website at www.usps.com°.	70 85	For delivery information, visit our website at www.usps.com ^o . OFFICIAL USE Certified Mail Fee
.40 0001 22	\$ Extra Services & Fees (check box, add fee as appropriate) Return Receipt (hardcopy) S	640 0001 22	\$ Extra Services & Fees (check box, add fee as appropriate) Return Receipt (hardcopy) \$
119	Veronica Marie Nieto Sent To 5717 Bonneville El Paso, TX 79912	1 610	Patricia Ann Armedariz Sent To 192 Murray St. #1 Siriet ar Newark, NJ 07114
~	City, Sta	L-	City, Stat
	PS Form 3800, April 2015 PSN 7530-02-000-9047 See Reverse for Instructions		PS Form 3800, April 2015 PSN 7530-02-000-9047 See Reverse for Instruction
8538	U.S. Postal Service [™] CERTIFIED MAIL [®] RECEIPT Domestic Mail Only For delivery information, visit our website at www.usps.com [®] .	527	Eor delivery information visit our website at www.vees
2270	OFFICIAL USE Certified Mail Fee S	270 8	OFFICIAL USE
.40 00 T	Extra Services & Fees (check box, add fee as appropriate) Return Receipt (hardcopy) \$ Postmark Certifled Mail Restricted Delivery \$ Postmark Adult Signature Required \$ Postage	2 7000 0	Return Receipt (nardcopy)
7019 16	Total Postage Dale M. Richardson \$ 5824 E 15th Ter Kansas City, MO 64126	19 164	\$ 307 Iowa Ave —
~	Street and Ap City, State, 2	7	Holton, KS 66436
	PS Form 3800, April 2015 PSN 7530-02-000-9047 See Reverse for Instructions		City, Stai
8552	Domestic Mail Only	545	U.S. Postal Service™ CERTIFIED MAIL® RECEIPT Domestic Mail Only
075	OFFICIAL USE	270 8	For delivery information, visit our website at www.usps.com°. OFFICIAL USE Certified Mall Fee
2 TOOO 049	Extra Services & Fees (check box, add fee as appropriate) Return Receipt (hardcopy) \$ Return Receipt (electronic) \$ Certified Mail Restricted Delivery \$ Adult Signature Required \$ Adult Signature Restricted Delivery \$ Postage	40 000 25	\$ Extra Services & Fees (check box, add fee as appropriate) Return Recelpt (inardcopy)
검	Total Posta FlatRock Royalties, LLC PO Box 1287	4	\$ Dale M. Richardson
77.9	Sent To Artesia, NM 88211	- E	\$ 5093 E US Highway 82
70	Street and /	701	Gainesville, TX 76240
	City, State, . PS Form 3800, April 2015 PSN 7530-02-000-9047 See Reverse for Instructions		City, State, 2
	See neverse for instructions		DC Form 2000 April 2015 DOLLERS

Postmark
Here

8000

17 82

17 82

See Reverse for Instruction
See Reverse for Instruction PS Form 3800, April 2015 PSN 7530-02-000-9047

City, State,

PS Form 3800, April 2015 PSN 7530-02-000-9047

For delivery information, visit our website at www.usps.com*.		
OFFICIAL	USE	
Certified Mail Fee		
\$ Extra Services & Fees (check box, add fee as appropriate)		
Return Receipt (hardcopy)	Postmark	
Return Receipt (electronic) \$ Certified Mall Restricted Delivery \$	Here	
Adult Signature Required \$ Adult Signature Restricted Delivery \$		
Postage		
\$	r	
\$ 3336 NW 12th St Ar		
Oklahoma City. OK 7		
Street and Apt		
City, State, ZII		
PS Form 3800, April 2015 PSN 7530-02-000-9047 Se	e Reverse for Instructions	
U.S. Postal Service™		
CERTIFIED MAIL® RECEI	PT	
Domestic Mail Only		
For delivery information, visit our website at w	ww.usps.com ^o .	
OFFICIAL	USE	
Certified Mail Fee		
xtra Services & Fees (check box, edd fee as appropriate)		
Return Receipt (hardcopy) \$ Return Receipt (electronic) \$	Postmark	
Certifled Mall Restricted Delivery \$	Here	
Adult Signature Restricted Delivery \$		
Postage S Hope Royalties, LLC		
Total Posta P.O. Box 1326		
\$ Artesia, NM 88211	-	
Street and /	****	
City, State, 417+4		
	ee Reverse for Instructions	
	se rievelee is.	
PS Form 3800, April 2015 PSN 7530-02-000-9047		
PS FORM 3000, April 2010 GRANGE 2011		
II S Postal Service™	FIDT	
U.S. Postal Service™ CERTIFIED MAIL® REC	CEIPT	
U.S. Postal Service™ CERTIFIED MAIL® REC Domestic Mail Only	BELLISUE EUR YUR GERALE	
U.S. Postal Service™ CERTIFIED MAIL® REC	BELLISUE EUR YUR GERALE	
U.S. Postal Service CERTIFIED MAIL® RECO	BELLISUE EUR YUR GERALE	
U.S. Postal Service™ CERTIFIED MAIL® REC Domestic Mail Only For delivery information, visit our websit Certified Mail Fee	e at www.usps.com [®] .	
U.S. Postal Service™ CERTIFIED MAIL® REC Domestic Mail Only For delivery information, visit our websit Certified Mail Fee Extra Services & Fees (check box, add fee as appropriate)	e at www.usps.com®.	
U.S. Postal Service™ CERTIFIED MAIL® REC Domestic Mail Only For delivery information, visit our websit Certified Mail Fee Extra Services & Fees (check box, add fee as appropriate)	e at www.usps.com [®] .	
U.S. Postal Service TM CERTIFIED MAIL® REC Domestic Mail Only For delivery information, visit our websit Certified Mail Fee \$ Extra Services & Fees (check box, add fee as appropriate) Return Receipt (hardcopy) Return Receipt (hardcopy) Return Receipt (electronic) Certified Mail Restricted Delivery Adult Signature Required \$	e at www.usps.com®.	
U.S. Postal Service TM CERTIFIED MAIL® REC Domestic Mail Only For delivery information, visit our websit Certified Mail Fee \$ Extra Services & Fees (check box, add fee as appropriate) Return Receipt (hardcopy) Return Receipt (electronic) Certified Mail Restricted Delivery \$ Adult Signature Required Adult Signature Required Adult Signature Rectricted Delivery \$	e at www.usps.com®.	
U.S. Postal Service TM CERTIFIED MAIL® REC Domestic Mail Only For delivery information, visit our websit Certified Mail Fee Extra Services & Fees (check box, add fee as appropriate) Return Receipt (hardcopy) Return Receipt (electronic) Certified Mail Restricted Delivery \$ Adult Signature Required Adult Signature Restricted Delivery \$ Postage	e at www.usps.com®. USE Postmark Here	
U.S. Postal Service CERTIFIED MAIL® RECODOMESTIC Mail Only For delivery information, visit our website Mail Fee SEXTRA Services & Fees (check box, add fee as appropriate) Return Receipt (hardcopy) Return Receipt (hardcopy) Return Receipt (electronic) Certified Mail Restricted Delivery Adult Signature Rectricted Delivery S Postage Total Posta Linda Sue Richa	e at www.usps.com®. Postmark Here	
U.S. Postal Service TM CERTIFIED MAIL® REC Domestic Mail Only For delivery information, visit our websit Certified Mail Fee Stxra Services & Fees (check box, add fee as appropriate) Return Receipt (hardcopy) Return Receipt (electronic) Certified Mail Restricted Delivery \$ Adult Signature Rectricted Delivery \$ Postage Postage	e at www.usps.com®. Postmark Here rdson Trail	

56.9	Domestic Mail Only	
=0	For delivery information, visit our website at www	v.usps.com°.
7019 1640 0001 2270	Certified Mail Fee \$ Extra Services & Fees (check box, add fee as appropriate) Return Receipt (hardcopy)	Postmark Here
•		
-0	U.S. Postal Service [™] CERTIFIED MAIL [®] RECEIP Domestic Mail Only	
8583	PS Form 3800, April 2015 PSN 7530-02-000-9047 See Re U.S. Postal Service TM CERTIFIED MAIL® RECEIP	Т
0001 2270 858	PS Form 3800, April 2015 PSN 7530-02-000-9047 U.S. Postal Service CERTIFIED MAIL® RECEIP Domestic Mail Only For delivery information, visit our website at www Certified Mail Fee \$ Extra Services & Fees (check box, add fee as appropriate) Return Receipt (hardcopy) Return Receipt (electronic) Certified Mail Restricted Delivery \$ Adult Signature Restricted Delivery \$ Adult Signature Restricted Delivery \$	Т
28	PS Form 3800, April 2015 PSN 7530-02-000-9047 U.S. Postal Service CERTIFIED MAIL® RECEIP Domestic Mail Only For delivery information, visit our website at www. Certified Mail Fee \$ Extra Services & Fees (check box, add fee as appropriate) Return Receipt (hardcopy) Return Receipt (electronic) Certified Mail Restricted Delivery Adult Signature Required \$	T .usps.com ^o . JS E

0P	U.S. Postal Service CERTIFIED MAIL® RECEIPT Domestic Mail Only
86	For delivery information, visit our website at www.
2270	Certified Mail Fee \$ Extra Services & Fees (check box, add fee as appropriate)

PS Form 3800, April 2015 PSN 7530-02-000-9047

0001

1,640

7019

\$ Extra Services & Fees (check box, add fee as appropriate)

Return Receipt (hardcopy) \$ | Return Receipt (electronic) \$ | Certified Mail Restricted Delivery \$ Postmark Here

1.2021
3.42.45 PM

See Reverse for Instruction

Released to Instruction

Released Adult Signature Required \$ ____ Adult Signature Restricted Delivery \$ ____ Adult Signature Restricted Delivery Postage Liana Darlene Pearson Total Postag 2706 Fort St. Sent To Hays, KS 7601 Street and A City, State, 2

7019 1640 0001 2270 8637	U.S. Postal Service CERTIFIED MAIL® RECEIPT Domestic Mail Only For delivery information, visit our website at www.usps.com®. Certified Mail Fee \$ Extra Services & Fees (check box, add fee as appropriate) Return Receipt (hardcopy) Return Receipt (electronic) Certified Mail Restricted Delivery \$ Adult Signature Required Adult Signature Restricted Delivery \$ Postage Phoenix Four, LLC Total Pos 400 W Illinios Suite 1400 Sent To Midland, TX 79701	מבשל מכככ ומחם מששור פי
70.	Street and	
	City, State	
7019 1640 0001 2270 8651	For delivery information, visit our website at www.usps.com®. Certified Mail Fee \$ Extra Services & Fees (check box, add fee as appropriate) Return Receipt (hardcopy) \$ Return Receipt (electronic) Postmark Certified Mail Restricted Delivery Here Adult Signature Required \$ Adult Signature Required \$ Postage Sheryl A. (Swearingen Johnson Collins) Total Postage Gilchrist Sent To 3242 NW 43rd St Sitreet and Apt Topeka, KS 66618	מרכב ומחח חופן פוחל
	PS Form 3800, April 2015 PSN 7530-02-000-9047 See Reverse for Instructions	
	U.S. Postal Service TM CERTIFIED MAIL® RECEIPT Domestic Mail Only For delivery information, visit our website at www.usps.com®. Certified Mail Fee \$ Extra Services & Fees (check box, add fee as appropriate) Return Receipt (stardcopy)	1.9 1.640 0001. 2220 8668

U.S. Postal Service [™] CERTIFIED MAIL [®] RECEIPT Domestic Mail Only For delivery information, visit our website at www.usps.com [®] .	
For delivery information, visit our website at www.usps.com®.	
Certified Mail Fee	
Statra Services & Fees (check box, add fee as appropriate) Return Receipt (hardcopy)	
Total Posta Margaret L. Mehl	
702 NF Cambridge Dr.	
Sent To Lee Summit, MO 64086	
Lee Summit, MO 64086	****
City, State, .	
PS Form 3800, April 2015 PSN 7530-02-000-9047 See Reverse for Instruct	ion
U.S. Postal Service™ CERTIFIED MAIL® RECEIPT Domestic Mail Only For delivery Information, visit our website at www.usps.com®.	
Certified Mail Fee	_
S Extra Services & Fees (check box, add fee as appropriate) Return Receipt (hardcopy) S Postmark Certified Mail Restricted Delivery Here	
Adult Signature Restricted Delivery \$	
Postage Robert D. Richardson	
Robert D. Richardson 13363 E Asbury Dr #104	
15505 E ASBUTY 21 1120 1	_
Aurora, CO 80014	
Street an	
City, State,	****
PS Form 3800, April 2015 PSN 7530-02-000-9047 See Reverse for Instruct	on
U.S. Postal Service™ CERTIFIED MAIL® RECEIPT Domestic Mail Only To the literature desired to	
Por delivery information, visit our website at www.usps.com.	
Extra Services & Fees (check box, add fee as appropriate)	
Return Receipt (electronic) \$ Postmark	N
☐ ☐ Certified Mall Restricted Delivery \$ Here ☐ ☐ Adult Signature Required \$	2021 3:42:45 PM
Adult Signature Restricted Delivery \$	4
Postage \$ Total Po Tularosa Oil Company	4.7
Tularosa Oil Company	13
	202
Sent To P.O. Box 471349 — Street at	1/2/
	00
City, Sta	gin
PS Form 3800, April 2015 PSN 7530-02-000-9047 See Reverse for Instruction	0
	Released to Imagin
	pa
	eas
	Rel

or delivery information visit our website at www.usps.come

Postmark Here

omestic Mail Only; No Insurance Coverage Provide

U.S. Postal Service of CERTIFIED MAIL® RECEIPT Domestic Mail Only For delivery information, visit our website at www.usps.com*. For delivery information, visit our website at www.usps.com*. For delivery information, visit our website at www.usps.com*. Certified Mail Fee Sextra Services & Fees (check box, add fee as appropriate) Sextra Services & Fees (check box, add fee as appropriate) Sextra Services & Fees (check box, add fee as appropriate) Sextra Services & Fees (check box, add fee as appropriate) Sextra Services & Fees (check box, add fee as appropriate) Sextra Services & Fees (check box, add fee as appropriate) Sextra Services & Fees (check box, add fee as appropriate) Sextra Services & Fees (check box, add fee as appropriate) For delivery information, visit our website at www.usps.com*. For delivery information information, visit our website at www.usps.com*. For delivery information information information, visit our website at www.usps.	U.S. Postal Service To CERTIFIED MAILTIN RECEIPT (Domestic Mail Only; No Insurance Coverage Provided) For delivery information visit our website at www.usps.com. Postage Postage Certified Fee (Endorsement Required) Restricted Delivery Fee (Endorsement Required) MARSHA SUE KANTOR 75 STONE RUN RD BEDMINSTER, NJ 07921 See Reverse for instructions
U.S. Postal Service CERTIFIED MAIL® RECEIPT CERTIFIED MAIL® RECEIPT For delivery information, visit our website at www.usps.com®. For delivery information. For delivery informatio	U.S. Postal Service TAI CERTIFIED MAILTAN RECEIPT (Domestic Mail Only; No Insurance Coverage Provided) (Domestic Mail Only) (Dome
U.S. Postal Service CERTIFIED MAIL® RECEIP Domestic Mail Only For delivery information, visit our website at ww For delivery information our website at ww For delivery information, visit our website at ww For delivery information our website at ww For delivery inf	U.S. Postal Service TA CERTIFIED MAILTE RECEIPT (Domestic Mail Only; No Insurance Coverage Information visit our website at www.us For delivery information visit our website at www.us Formation Delivery Fee (Endorsement Required) Restricted Delivery Fee (Endorsement Required) MERLAND INC DO BOX 548-75 CARLSBAD, NM 88221 PS Form 3800, August 2006 See Rev

JAMES CLAY WILLIAMS

KERMIT, TX 79745 **743 N OAK ST**

Postmar Here

For delivery information, visit our website at www.usps.co

CERTIFIED MAIL® RECEIPT

See Reverse for ins

See Reverse to

U.S. Postal Service" CERTIFIED MAIL® RECEIPT Domestic Mail Only For delivery information, visit our website at www.usps.com? Cartified Mail Fee Extra Services & Fees (check box, add fee as appropriate) Cartified Mail Fee Cartified Mail Fees Cartified Mail Fees Cartified Mail Fees Cartified Mail Fees (check box, add fee as appropriate) Cartified Mail Fees Cartified Mail Fee	U.S. Postal Service™ CERTIFIED MAIL® RECEIPT Domestic Mail Only For delivery information, visit our website at www.usps.com®. Certified Mail Fee Strate Services & Fees (check box, add fee as appropriate) Certified Mail Fee Strate Services & Fees (check box, add fee as appropriate) Certified Mail Fee Strate Services & Fees (check box, add fee as appropriate) Certified Mail Feet (actions) Strate Services & Fees (check box, add fee as appropriate) Certified Mail Feet (actions) Strate Services & Fees (check box, add fee as appropriate) Certified Mail Feet (actions) Strate Services & Fees (check box, add fee as appropriate) Margaret Stribling Services and Applied Posts and Margaret Stribling Sirred and Applied Posts and Applied
U.S. Postal Service" CERTIFIED MAIL® RECEIPT Domestic Mail Only For delivery information, visit our website at www.usps.com*. Gertified Mail Fee State Services & Fees (check box, add fee as appropriate) Betun Receipt (hardcopy) Betun Receipt (hardcopy) Betun Receipt (hardcopy) Cortified Mail Fee State Services & Fees (check box, add fee as appropriate) Betun Receipt (hardcopy) Betun Receipt (hardcopy) Cortified Mail Fee State Services & Fees (check box, add fee as appropriate) Betun Receipt (hardcopy) Cortified Mail Fee Services & Fees (check box, add fee as appropriate) Betun Receipt (hardcopy) Secrified Mail Fee Services & Fees (check box, add fee as appropriate) Services & Fees (check box	U.S. Postal Service" CERTIFIED MAIL® RECEIPT Domestic Mail Only For delivery information, visit our website at www.usps.com? Certified Mail Feel Received Conflict Co

CCCH

Released to Imaging: 3/2/2021 3:42:45 PM

	the same of the sa	The state of the s
37	U.S. Postal Service [™] CERTIFIED MAIL [®] RE Domestic Mail Only	
m	For delivery information, visit our webs	site at www.usps.com®.
.	OFFICIA	ILIGE
	OFFICIA	LUJL
27	Certified Mail Fee	
1640 0001 2E	\$ Extra Services & Fees (check box, add fee as appropria Return Receipt (hardcopy)	Postmark
고	S Marion Jane	e Gordon
	\$ P.O. Box	
7019	Street and Apt.	IVI 8822U
	City, State, ZIF	J
	PS Form 3800, April 2015 PSN 7530-02-000-9047	See Reverse for Instructions

U.S. Postal Service™ CERTIFIED MAIL® RECEIPT Domestic Mail Only					
901	For delivery information, visit our website a	t www.usps.com°.			
	OFFICIAL	U D E			
270	Certifled Mail Fee				
in in	Extra Services & Fees (check box, add fee as appropriate)				
7	Return Receipt (hardcopy)	Postmark Here			
1000	Certified Mail Restricted Delivery \$	11010			
], F, ty []	JOE A CLEM				
그	P O BOX 1402	Strain Francisco			
П.	EAGAR, AZ 85925				
פ.רחכ	EAGAN, AZ 63923	,			
L		> ~ # ## ## ## ## ## ## ## ## ## ## ## ##			
	PS Form 3800, April 2015 PSN 7530-02-000-9047	See Reverse for Instructions			
	PS FORM 3800, April 23				
	U.S. Postal Service™				
8019	CERTIFIED MAIL® RECI				
2	For delivery information, visit our website a	at www.usps.com®.			
	OFFICIAL	Uble			
<u>Г</u>	Certified Mail Fee				
<u>п</u>	Extra Services & Fees (check box, add fee as appropriate)				
0001	Return Receipt (electronic)	Postmark Here			
	Certifled Mail Restricted Delivery \$	neie			
	Adult Signature Restricted Delivery \$ Postage				
1.640					
7	706 W RIVERSIDE RD				
7	CARLSBAD, NM 88220				

	PS Form 3800, April 2015 PSN 7530-02-000-8047	See Reverse for Instructions			
	U.S. Postal Service™				
	CERTIFIED MAIL® REC	FIDT			
	Domestic Mail Only	EIP (
E	For delivery information, visit our website a	at Manay ucas some			
_	OFFICIAL	at www.usps.com~.			
270	Certified Mail Fee	70E			
U L	\$ Extra Services & Fees (check box, add fee as appropriate)	_			
ī	Li Heturn Receipt (hardcopy) \$	Z.			
1000	Certified Mail Restricted Delivery \$	Postmark Here			
	Adult Signature Required Adult Signature Restricted Delivery \$	2			
1640	Postage	3:			
7.5	S Total Postage Villiam M. Baker and Fran	Postmark Here 27.			
	\$ Family Trust				

| Return Receipt (hardcopy) | Seturn Receipt (hardcopy) | Return Receipt (electronic) | Seturn R

	CERTIFIED MAIL® REC Domestic Mail Only For delivery information, visit our website Certified Mail Fee \$ Extra Services & Fees (check box, add fee as appropriate) Return Receipt (nardcopy) Return Receipt (electronic) Certified Mail Serviced Delivery Adult Signature Required Adult Signature Restricted Delivery \$ Postage GREG MARTINEZ JR 8270 CHASE WAY ARVADA, CO 80003	
	PS Form 3800, April 2015 PSN 7530-02-000-9047	See Reverse for Instructions
; ; ;	U.S. Postal Service™ CERTIFIED MAIL® REC Domestic Mail Only For delivery information, visit our website Certified Mail Fee	
	\$ Extra Services & Fees (check box, add fee as appropriate) Return Receipt (hardcopy)	Postmark Here
r	Heather Holesapple Oil, Gas and Mi	ineral
-	Management P O BOX 5383	
ב ב	DENVER, CO 80217	
	-111210, CO 80217	***************************************
	PS Form 3800, April 2015 PSN 7530-02-000-9047	See Reverse for Instructions
7999	U.S. Postal Service™ CERTIFIED MAIL® RECEI Domestic Mail Only	
Γ~	For delivery information, visit our website at w	www.usps.com®.
1640 0001 2270	Certified Mail Fee \$ Extra Services & Fees (check box, add fee as appropriate) Return Receipt (hardcopy) Return Receipt (electronic) Certified Mail Restricted Delivery Adult Signature Required Adult Signature Restricted Delivery \$ Postage	Postmark Here
	JOAN W CLEM	1 3 5
13	1033 NEWCASTLE DR	
7019	WEATHERFORD, TX 76086	

PS Form 3800, April 2015 PSN 7530-02-000-9047 See Reverse for Instructions

Hhbe Decim	S. Postal Service ** ERTIFIED MAIL® RECOMMENT CONTROL OF FACE A LEGISLE AND CONTROL OF THE PROPERTY OF THE PR	
Rei Rei	Services & Fees (check box, add fee as appropriate) um Receipt (hardcopy) \$ um Receipt (electronic) \$ ulfied Mail Restricted Delivery \$ ult Signature Required \$ ult Signature Restricted Delivery \$ e Estate of Cella B. Milavec	Postmark Here
7019	119 TIERRA DEL SOL LOOP BELEN, NM 87002	
- December 1	m 3800, April 2015 PSN 7530-02-000-9047	See Heverse for Instructions
9962 Doi	S. Postal Service [™] ERTIFIED MAIL® REC mestic Mail Only delivery information, visit our website Mail Fee	
Extra Se	ervices & Fees (check box, add fee as appropriate) m Receipt (hardcopy) \$ m Receipt (electronic) \$ fled Mail Restricted Delivery \$ \$ Signature Required \$ \$ Signature Restricted Delivery \$	Postmark Here
	HARVEY R HICKS JR 3216 W BELMONT AVE	
7019	PHOENIX, AZ 85051	***************************************
PS.Form	3800, April 2015/PSN 7530-02-000-9047	See Reverse for Instructions
CE	. Postal Service [™] RTIFIED MAIL [®] REC ^{estic Mail Only}	EIPT

For d	elivery information, viśit o	ır website at ww	w.usps.com®
Certified	Mail Fee	May In	u o E
\$			
Extra Sei	rvices & Fees (check box, add fee as Receipt (hardcopy) \$	appropriate)	
Return	Receipt (electronic) \$		Postmark
	ed Mall Restricted Delivery \$ Signature Required \$		Here
Adult :	Signature Restricted Delivery \$		
ostage		1	
HO'	WARD FAMILY RESC	URCES LLC	
	P O BOX 23022		
	PORTLAND, OR 9		
	-,		

S Form	3800, April 2015 PSN 7530-02-0	00-9047 See R	everse for Instructions

CERTIFIED MAIL® RECEIPT Domestic Mail Only For delivery information, visit our website at www.usps.com®. Certified Mail Fee \$ Extra Services & Fees (check box, add fee as appropriate) Return Receipt (nardcopy) Return Receipt (electronic) Certified Mail Restricted Delivery \$ Adult Signature Required Adult Signature Restricted Delivery \$ Postage Read & Stevens, Inc. 400 N. Pennsylvania Ave Roswell, NM 88201	CERTIFIED I Domestic Mail Only For delivery information Certified Mail Fee \$ Extra Services & Fees (check box Return Receipt (hardcopy) Return Receipt (electronic) Certified Mail Restricted Delivery Adult Signature Restricted Delivery Adult Signature Restricted Delivery Postage ROCKWELL ENERGY PO BO OKLAHOMA CO
U.S. Postal Service TM CERTIFIED MAIL® RECEIPT Domestic Mail Only For delivery information, visit our website at www.usps.com®. Certified Mail Fee \$ Extra Services & Fees (check box, add fee as appropriate) Return Receipt (flardcopy) Return Receipt (flardcopy) Adult Signature Restricted Delivery \$ Adult Signature Restricted Delivery \$ Postage \$ Total Postage John Michael & Marion Richardson \$ Sent To Stanley, NM 87056 Sireet and Api. City, State, Zip PS Form 3800, April 2015 PSN 7530-02-000-9047 See Reverse for Instructions	U.S. Postal Ser CERTIFIED IN Domestic Mail Only For delivery information Certified Mail Fee Sextra Services & Fees (check box, Return Receipt (nardcopy) Return Receipt (nardcopy) Adult Signature Required Adult Signature Required Adult Signature Required Sent To Postage Estate of Sent To Prince Sineet and City, State, ZIP+4* PS Form 3800, April 2015 psn
U.S. Postal Service™ CERTIFIED MAIL® RECEIPT Domestic Mail Only For delivery information, visit our website at www.usps.com®. Certified Mail Fee	U.S. Postal Serv CERTIFIED M Domestic Mail Only For delivery information,

<u>1</u> 3	CERTIFIED MAIL® RECEIPT Domestic Mail Only						
E B	For delivery information, visit our website at www.usps.com®.						
, 0222	OFFICIALUSE Certified Mail Fee \$ Extra Services & Fees (check box, add fee as appropriate)						
1000 0	Return Receipt (hardcopy) \$ Postmark , Certified Mail Restricted Delivery \$ Here Adult Signature Required \$ Adult Signature Restricted Delivery \$						
7014 1640	Roy A. Howard Sent To Dunster, BC, Canada Street and Apt City, State, Zir						
	PS Form 3800, April 2015 PSN 7530-02-000-9047 See Reverse for Instructions						

7797	CERTIFIED MAIL® RECEIPT Domestic Mail Only For delivery information, visit our website at www.usps.com®.
1640 0001 2270	Certified Mail Fee \$ Extra Services & Fees (check box, add fee as appropriate) Return Receipt (hardcopy)
7019	PO BOX 5484 OKLAHOMA CITY, OK 73112 PS Form 3800, April 2015 FSN 7500-02-000-9047 See Reverse for Instructions
70 8705	U.S. Postal Service™ CERTIFIED MAIL® RECEIPT Domestic Mail Only For delivery information, visit our website at www.usps.com®.
0001 22	Certified Mail Fee \$ Extra Services & Fees (check bax, add fee as appropriate Return Receipt (flandcopy)
	Princeton, Texas 75407

270 9306	U.S. Postal Service™ CERTIFIED MAIL® RECEIPT Domestic Mail Only For delivery information, visit our website at www.usps.com®. Certified Mail Fee
7019 1640 0001 22	Street and A Street and A Street and A Street and A
	PS Form 3800, April 2015 PSN 7530-02-000-9047 See Reverse for Instructions

CERTIFIED MAIL® RECEIPT Page 34 of 134 Domestic Mail Only For delivery information, visit our website at www.usps.com*. Certified Mail Fee Certified Mail Fee Certified Mail Restricted Delivery \$	76P5 0755 1000 0401 P107	PS Form 3800, April 2015 PSN 7530-02-000-9047
CERTIFIED MAIL® RECEIPT Domestic Mail Only For delivery information, visit our website at www.usps.com*. For delivery information, visit our website at www.usps.com*. For delivery information, visit our website at www.usps.com*. Certified Mail Fee Certified Mail Fee Cartified Mail Fee Cartified Mail Restricted Delivery \$ \$ Flere Adult Signature Restricted Delivery \$ \$ Flere Adult Signature Restricted Delivery \$ \$ Flere CRYSTAL A HOWARD 1563 SOLANA AVE BERKELEY, CA 94707	S Ш is in the control of the contro	PS Form 3800, April 2015 PSN 7530-02-000-9047 See Reverse for Instructions
Received by OCD: 10/152020 1:51:08 PM CERTIFIED WANTE INCOLLED Domestic Mail Only For delivery information, visit our website at www.usps.com*. Certified Mail Fee Starta Services & Fees (check box, add fee as appropriate) Extra Services & Fees (check box, add fee as appropriate) Starta Services & Fees (check box, add fee as appropriate) Certified Mail Fee Starta Services & Fees (check box, add fee as appropriate)	PS Form 3800, April 2015 PSN 7530-02-000-8047 U.S. Postal Service" CERTIFIED MAIL® RECE Domestic Mail Only For delivery information, visit our website at Certified Mail Fee State Services & Fees (check box, acd fee as appropriate) The turn Receipt (heartcopy) Certified Mail Fee State Services & Fees (check box, acd fee as appropriate) Adult Signature Required Adult Signature Required Delivery \$ Adult Signature Required Delivery \$ Adult Signature Required Postage Stock Muritary AVE Stock MURIETTA AVE SHERMAN OAKS, CA 91401	PS Form 3800, April 2015 PSN 7530-02-000-9047 See Reverse for Instructions

CERTIFIED MAIL® RECEIPPuge 35 of 134 Domestic Mail Only	For delivery information, visit our website at www.usps.com°.	Extra Services & Fees (check box, add fee as appropriate) Extra Services & Fees (check box, add fee as appropriate) Return Receipt (hardcopy) \$	Marathon Oil Permian; LLC 5555 San Felipe St. Houston, TX 77056	ions PS Form 3800, April 2015 PSN 7230-02-0047 See Reverse for instruction	U.S. Postal Service" CERTIFIED MAIL® RECEIPT Domestic Mail Only	For delivery information, visit our web-tig-** www.usps.com*.	Strata Services & Fees (check box, add fee as appropriate) Heum Receipt (hardcopy) S Here Here	CHERYL BECK 1229 SASEBO NE ALBUQUERQUE, NM 87112	ions PS Form 3800, April 2015 PSN 7530-02-000-9047 See Reverse for Instructions	
CERTIFIED MAIL® RECEIPT Domestic Mail Only	For delivery information, visit our website at www.usps.com°.	Stria Services & Fees (check box, add fee as appropriate)	A OXY USA WTP Limited Partnership F 5 Greenway Plaza, Suite 110	PS Form 3800, April 2015 PSN 7590-02-000-9047 See Reverse for Instructions	U.S. Postal S CERTIFIED	0	Extra Services & Fees (check box, add fee as appropriate) Return Recipit (electron) Clearing Abail Estricted Delivery \$ Here Adult Signature Restricted Delivery \$ Here Postage	BX4 LLC 21915 E SILVER CREEK CT QUEEN CREEK, AZ 85142	PS Form 3800, April 2015 PSN 7530-02-00-00-10-1	
Received by OCD: 10/15/2020 1:51:08 PM Domestic Mail Only	For delivery information, visit our website at www.usps.com*. Certified Mall Fee	\$ Extra Services & Fees (check box, add fee as appropriate) Heturn Receipt (trandoopy)	Desert States Energy, Inc. 230 S. River St. Wimberley, TX 78676	PS Form 3800, April 2015 PSN 7530-02-000-9047 See Reverse for Instructions	U.S. Postal Service" CERTIFIED MAIL® RECEIPT Domestic Mail Only	For delivery information, visit our website at www.usps.com°.	Extra Services & Fees (check box, add fee as appropriate) Extra Services & Fees (check box, add fee as appropriate) Thetum Receipt (inardcopy) Contilied Mail Rectricted Delivery \$ Here Adult Signature Required Adult Signature Restricted Delivery \$ Here Postage	P O BOX 460 DEXTER, NM 88230	PS Form 3800, April 2015 PSN 7830-02-000-9047 See Reverse for Instructions	

U.S. Postal Service CERTIFIED MAIL® RECEIPT Domestic Mail Only For delivery information, visit our website at www.usps.com®. Certified Mail Fee \$ Extra Services & Fees (check box, add fee as appropriate) Return Receipt (hardcopy) Return Receipt (electronic) Certified Mail Restricted Delivery \$ Adult Signature Required Adult Signature Required \$ Adult Signature Restricted Delivery \$ Postage Tundra AD3, LP 2100 Ross Ave, Suite 1870 Dallas, TX 75201	U.S. Postal Service™ CERTIFIED MAIL® RECEIPT Domestic Mail Only For delivery information, visit our website at www.usps.com®. Certified Mail Fee \$ Extra Services & Fees (check box, add fee as appropriate) Return Receipt (leardcopy) Return Receipt (leardcopy) Adult Signature Required Adult Signature Restricted Delivery \$ Postage Stanico Energy Corporation P. O. Box 32467 Oklahoma City, OK 73123
PS Form 3800, April 2015 PSN 7530-02-000-9047 See Reverse for Instructions	PS Form 3800, April 2015 PSN 7530-02-000-9047 See Reverse for Instructions
U.S. Postal Service™ CERTIFIED MAIL® RECEIPT Domestic Mail Only For delivery information, visit our website at www.usps.com®. Certified Mail Fee \$ Extra Services & Fees (check box, add fee as appropriate) Return Receipt (hardcopy) Return Receipt (electronic) \$ Return Receipt (electronic) \$ Adult Signature Required \$ Adult Signature Required \$ Postage Highland (Texas) Energy Company 7557 Rambler Rd, #918 Dallas, TX 75231	U.S. Postal Service™ CERTIFIED MAIL® RECEIPT Domestic Mail Only For delivery information, visit our website at www.usps.com®. Certified Mail Fee \$ Extra Services & Fees (check box, add fee as appropriate) Return Receipt (hardcopy) \$ Return Receipt (electronic) \$ Certified Mail Restricted Delivery \$ Adult Signature Required \$ Adult Signature Restricted Delivery \$ Postage Hillier Oil & Gas Ltd. 4620 Livingston Ave Dallas, TX 75209
PS Form 3800, April 2015 PSN 7530-02-000-9047 See Reverse for Instructions	PS Form 3800, April 2015 PSN 7530-02-000-9047 See Reverse for Instructions
U.S. Postal Service™ CERTIFIED MAIL® RECEIPT Domestic Mail Only For delivery information, visit our website at www.usps.com®. Certified Mail Fee \$ Extra Services & Fees (check box, add fee as appropriate) Return Receipt (hardcopy) S Return Receipt (electronic) S Certified Mail Restricted Delivery S Addit Signature Required S Addit Signature Restricted Delivery S Addit Signature Restricted Delivery S Addit Signature Restricted Delivery S Certified Mail Restricted Delivery S Certified Mail Restricted Delivery S Certified Mail Fee S Certified Mail Restricted Delivery S Certified Mail Restricted Delivery S Certified Mail Fee S Certified Mail Fee S Certified Mail Restricted Delivery S Certified Mail Fee S Certified Mail Restricted Delivery S Certified Mail Fee S Certified Mail Restricted Delivery S Certified Mail Fee S Certified Mail Restricted Delivery S Certified Mail Fee S Certified Mail Restricted Delivery S Certified Mail Restricted Deli	U.S. Postal Service TM CERTIFIED MAIL® RECEIPT Domestic Mail Only For delivery information, visit our website at www.usps.com®. Certified Mail Fee \$ Extra Services & Fees (check box, add fee as appropriate) Return Receipt (plardcopy) Return Receipt (plardcopy) Return Receipt (plardcopy) Adult Signature Required \$
Postage	Adult Signature Restricted Delivery \$ Postage
四 B. Craig Duke	77
P. O. Box 10403	Raiser Francis Oil Company
Midland, TX 79702	P. O. Box 21468
r	무 Tulsa, OK 74121
PS Form 3800, April 2015 PSN 7530-02-000-9047 See Reverse for Instructions	PS Form 3800, April 2015 PSN 7530-02-000-9047 See Reverse for Instructions
	See Reverse for Instructions
	as a second seco

CERTIFIED MAIL® RECEIPT U.S. Postal Service™

Promission:

Released to Imaging: 3/2/2021 3:42:45 PM

For delivery information, visit our website at www.usps.com®.

Extra Services & Fees (check box, Certified Mail Restricted Delivery Adult Signature Restricted Delivery \$ Mountain Grove, MO 65711 GB Williams Properties, LLC 3166 County Line Rd add fee as appropriate, Postmark Here

PS Form 3800, April 2015 PSN 7530-02-000-9047 See Reverse for Instruction

U.S. Postal Service" CERTIFIED MAIL® RECEIPT

For delivery information, visit our website at www.usps.com®

П

Extra Services & Fees (check box, add fee as appropriate) Adult Signature Restricted Delivery Postmarl Here

7985 Highway 38, Mountain Grove James and Troyce Williams MO 65711

Received by OCD: 10/15/2020 1:51:08 PM


164	CERTIFIED MAIL® RECEIPT Domestic Mail Only
8	For delivery information, visit our website at www.usps.com®.
270	OFFICIAL USE
īū	S Extra Services & Fees (4)
T000 0+	Extra Services & Fees (check box, add fee as appropriate) Return Receipt (hardcopy) \$ Return Receipt (electronic) \$ Postmark Certified Mail Restricted Delivery \$ Here Adult Signature Required \$ Adult Signature Restricted Delivery \$ Postage
1 1640	S Total Postage: JOHN KELLY GUITAR
1.5	Sent To PO BOX 1121
707	Street and Apr. CLYDE, TX 79510
	City, State, ZIP.
	PS Form 3800, April 2015 PSN 7530-02-000-9047 See Reverse for Instructions

	U.S. Postal Service™
E B	CERTIFIED MAIL® RECEIPT Domestic Mail Only
-	For delivery information, visit our website at www.usps.como.
20	OFFICIAL USE
딥	\$ Extra Services & Fees (check box, add fee as appropriate)
1000	Return Receipt (hardcopy) \$ Return Receipt (electronic) \$ Certified Mail Restricted Delivery \$ Adult Signature Required \$ Adult Signature Restricted Delivery \$
	Postage
1640	s Total Postage and Helen Joyce
	\$ Hardgrave Revocable Living Trust
7019	6012 EAST 114TH ST
7	Street and Apt. N TULSA, OK 74137
	City, State, ZIP+4
	PS Form 3800, April 2015 PSN 7530-02-000-9047 See Reverse for Instructions

	U.S. Postal Service CERTIFIED MAIL® RECEIPT Domestic Mail Only	
9-	For delivery information, visit our website at www.usps.com®.	43
70	OFFICIAL USE Certified Mail Fee	
U	\$ Extra Services & Fees (check box, add fee as appropriate)	
1000	Return Receipt (hardcopy) \$ Return Receipt (electronic) \$ Certified Mail Restricted Delivery \$ Adult Signature Required \$ Adult Signature Restricted Delivery \$	
1640	Postage \$ Pearl F. Giovengo	
	P.O. Box 416	
7019	Sent To Loving, NM 88256	
2	Street and A	
	City, State, Zir++	
	PS Form 3800, April 2015 PSN 7530-02-000-9047 See Reverse for Instruction	ons

157	CERTIFIED MAIL® RECEIF Domestic Mail Only	т
90	For delivery information, visit our website at ww	vw.usps.com®.
2270	OFFICIAL Certified Mail Fee \$	USE
1000	Extra Services & Fees (check box, add fee as appropriate) Return Receipt (hardcopy) Return Receipt (electronic) Certified Mail Restricted Delivery Adult Signature Required	Postmark Here
1640	Postage \$ Total Postag JOHN GUITAR WITHERSPO	OON JR
п-	\$ 7404 LEMONWOOD) —
7019	Sireet and A _i FORT WORTH, TX 761	33
	City, State, Z	
	PS Form 3800, April 2015 PSN 7530-02-000-9047 See	Reverse for Instructions

For delivery info	mation, visit our website a	t www.usps.com®.
OF	FICIAL	USE
ertified Mail Fee		
xtra Services & Fees Return Receipt (hardot Return Receipt (electro Certified Mail Restricte Adult Signature Requir	anic) \$	
Aduit Signature Restrict		
Total Postage	JPH HOLDINGS	LP .
<u> </u>	4400 ARCADY	AVE
Sent To	DALLAS, TX 75	205
Street and Ap	DALLAS, IX 75	203
City, State, Zi		
		The second secon



8040

2270

1640 0001

7019


38	CERTIFIED MAIL® RECEIPT Domestic Mail Only	
디	For delivery information, visit our website at www.usps.com®.	S TOWN
0843	OFFICIAL USE Certified Mail Fee s	
2000	Extra Services & Fees (check box, add fee as appropriate) Return Receipt (electronic) \$ Postmark Certified Mail Restricted Delivery \$ Here Adult Signature Restricted Delivery \$	
7019 2280	Postage \$	
. –	City, State, ZIP: PS Form 3800, April 2015 PSN,7530-02-000-9047 See Reverse for Instruction	oņs

2752	CERTIF Domestic M	The state of the s	
Ш	For delivery i	nformation, visit our website	e at www.usps.com®.
0843	Certified Mail Fee	FICIAL	USE
80 000z	Extra Services & Fe	ectronic) \$ tricted Delivery \$ equired \$	Postmark Here
고고	\$ Total Postage	GUY P WITHERSI	POON III
	\$ Sent To	PO BOX 100	403
7019	Street and Apt.	FORT WORTH, T	
	City, State, ZIF		
	PS Form 3800, A	pril 2015 PSN 7530-02-000-9047	See Reverse for Instructions

U.S. Postal Service [™] CERTIFIED MAIL [®] REC Domestic Mail Only	EIPT
For delivery information, visit our website OF C A L Dertified Mail Fee	at www.usps.com°.
xtra Services & Fees (check box, add fee as appropriate) Return Receipt (hardcopy) \$ Return Receipt (electronic) \$ Certified Mail Restricted Delivery \$ Adult Signature Required \$ Adult Signature Restricted Delivery \$	Postmark Here
JMA OIL PROPERTION PO BOX 58 Sent To ABILENE, TX 79 Dity, State, 2	0604
PS Form 3800, April 2015 PSN 7530-02-000-9047	See Reverse for Instructions

727	U.S. Postal Service To CERTIFIED MAIL® RECEIPT Domestic Mail Only	
디	For delivery information, visit our website at www.usps.com*.	SERVICE SERVICE
m	OFFICIAL USE	
4	Certified Mail Fee	
00	\$ Extra Services & Fees (check box, add fee as appropriate)	
	Return Receipt (hardcopy)	
	Return Receipt (electronic) \$ Postmark	
000	Certified Mail Restricted Delivery \$ Here Adult Signature Required \$	
	Adult Signature Restricted Delivery \$	
	Postage	
- L	S Total Postage EARL B GUITAR JR BYPASS TRUST	
ш	1 1 1 1 1 1 1 1 1 1 1 1 1 1 1 1 1 1 1	
П	PO BOX 56429	-
ä	HOUSTON, TX 77256	
7019	Street and Apt.	
	City, State, ZIF	I I
	1PS Form 3800, April 2015 PSN 7530-02-000-9047 See Reverse for Instru	ctions

2745	U.S. Postal Service™ CERTIFIED MAIL® RECEIPT Domestic Mail Only	
LI 1	For delivery information, visit our website at www.usps.com®.	
0843	OFFICIAL USE Certified Mail Fee	
- - -	\$ Extra Services & Fees (check box, add fee as appropriate) Return Receipt (hardcopy) \$	
000	Return Receipt (electronic) \$ Postmark Certifled Mail Restricted Delivery \$ Here Adult Signature Required \$	
80	Adult Signature Restricted Delivery \$ Postage	
LI LI	Total Postage GUITAR LAND AND CATTLE CO LP	
_	\$ PO BOX 2213	
7019	Street and Apt ABILENE, TX 79504	
	City, State, 21	
	PS Form 3800, April 2015 PSN 7530-02-000-9047 See Reverse for Instruction	-




1.1	U.S. Postal Service [™] CERTIFIED MAIL [®] RECEIPT Domestic Mail Only
26	For delivery information, visit our website at www.usps.com ⁶ .
0843	OFFICIAL USE Certified Mail Fee \$ Extra Services & Fees (check box, edd fee as appropriate)
2000	Return Receipt (hardcopy) \$
9 2280	Postage \$ Total Postage ar CAROL GIBSON TRUST \$ Sent To PO BOX 701
7019	Street and Apr. N ABILENE, TX 79604 City, State, ZIP
	PS Form 3800, April 2015 PSN 7530-02-000-9047 See Reverse for Instructions
2707	U.S. Postal Service [™] CERTIFIED MAIL [®] RECEIPT Domestic Mail Only
m	For delivery information, visit our website at www.usps.com®. OFFICIAL USE ertified Mail Fce

2707	U.S. Postal Service™ CERTIFIED MAIL® RECEIPT Domestic Mail Only
L,	For delivery information, visit our website at www.usps.com®.
6490	OFFICIAL USE
0002 09	\$ Extra Services & Fees (check box, add fee as appropriate) Return Receipt (hardcopy) \$ Return Receipt (electronic) \$ Certified Mail Restricted Delivery \$ Adult Signature Required \$ Here
2280	Adult Signature Restricted Delivery \$ Postage \$ Total Postage a CROWNROCK MINERALS LP
Б	PO BOX 51933
707	Sent To MIDLAND, TX 79710 Street and Apt. 1
	City, State, ZIP4
	PS Form 3800, April 2015 PSN 7530-02-000-9047 See Reverse for Instructions

17.4	U.S. Postal Service™ CERTIFIED MAIL® RECEIPT Domestic Mail Only
디그	For delivery information, visit our website at www.usps.com®.
m	OFFICIAL USE
40 DOOD 084	Certified Mall Fee Extra Services & Fees (check box, add fee as appropriate) Extra Services & Fees (check box, add fee as appropriate) Extra Services & Fees (check box, add fee as appropriate) Return Receipt (hardcopy) Return Receipt (electronic) Certified Mall Restricted Delivery Adult Signature Required Adult Signature Restricted Delivery \$ Postage
김	\$ CYNTHIA RHODES TRUST
7019 8	PO BOX 701 Street and Apt. 1 PO BOX 701 ABILENE, TX 79604
	City, State, ZIP4 PS Form 3800, April 2015 PSN 7530-02-000-9047 See Reverse for Instructions

2660	U.S. Postal Service [™] CERTIFIED MAIL [®] R Domestic Mail Only	ECEIPT
뷥	For delivery information, visit our we	bsite at www.usps.com®.
m	OFFICIA Certified Mail Fee	LUSE
ED	\$ Extra Services & Fees (check box, add fee as appropri	fate)
000	Return Receipt (hardcopy) \$ Return Receipt (electronic) \$ Certified Mail Restricted Delivery \$ Adult Signature Required \$ Adult Signature Restricted Delivery \$	Here
=D	Postage \$	FAMILY LP
	John 10	YAL CREST DR S, TX 75230
	City, State, ZIP-	
	PS Form 3800, April 2015 PSN 7530-02-000-9047	 See Reverse for Instructions

75	U.S. Postal Ser'vice™ CERTIFIED MAIL® REC Domestic Mail Only	EIPT
먑	For delivery information, visit our website	at www.usps.com®,
0843	OF FIGURE CERTIFIED A L	USE
	S Extra Sandage 2 Face	
2000	Extra Services & Fees (check box, add fee as appropriate) Return Receipt (hardcopy) Return Receipt (electronic) Certified Mall Restricted Delivery Adult Signature Required Services &	
9.0	Adult Signature Restricted Delivery \$Postage	
디디	s Total Postagi CAREN G MACI	HELL
	E 103 PMP 340 —	
Sireet and Ac SANTA ROSA BEACH, FL 32459		
	Clty, State, Z	
	PSiForm 3800, April 2015 PSN-7530-02-000-9047	See Beverso for Instruction




1.5	U.S. Postal Service™ CERTIFIED MAIL® RECEIPT Domestic Mail Only				
급	For delivery information, visit our website at www.usps.com®.				
E480	OFFICIAL USE Certified Mail Fee				
2000	Extra Services & Fees (check box, add fee as appropriate) Return Receipt (inardcopy) \$ Return Receipt (electronic) \$ Certified Mail Restricted Delivery \$ Adult Signature Required \$ Adult Signature Restricted Delivery \$				
2280	Postage \$ Total Postage at CHRISTINA E GUERRERO				
	\$ 4211 E PHILLIPS PL	1			
7019	Street and Apt. N CENTENNIAL, CO 80122				
	City, State, ZIP+	1			
	PS Form 3800, April 2015,PSN 7530-02-000-9047 See Reverse for Instruction	กร			

2608	U.S. Postal Service CERTIFIED MAIL® RECEIPT Domestic Mail Only	
믭	For delivery information, visit our website at www.usps.com®.	16.16
m	OFFICIAL USE	
190	Certified Mail Fee	
õ	\$ Extra Services & Fees (check box, add fee as appropriate)	
гu	Return Receipt (hardcopy) \$ Postmark	
2000	Cartified Mail Restricted Delivery \$ Here	
	Adult Signature Required \$	
	Postage	
교육교	\$	
ni	Total Postage at BEATRICE BARRERA	
п	\$ 3652 BURMITE COURT	
7019	LAS CRUCES, NM 88012	
72	Street and Apt. N	
	City, State, ZIP+4	
	PS Form 3800, April 2015 PSN 7530-02-000-9047 See Reverse for Instruction	ions

39	U.S. Postal Service™ CERTIFIED MAIL® RECEIPT Domestic Mail Only	The state of the s
믭	For delivery information, visit our website at www.usps.com®.	
0843	OFFICIAL USE Certified Mail Fee	
2000	Extra Services & Fees (check box, add fee as appropriate) Return Receipt (lectronic) \$ Postmark Certified Mail Restricted Delivery \$ Here Adult Signature Required \$ Adult Signature Restricted Delivery \$	
280	Postage \$	
Tu	Total Postage UPLIFT ENERGY LLC	
_	\$ PO Box 10702	٦
7019	Midland, TX 79702	-
	City, State, Zif	
	PSiForm 3800, April 2015 PSN 7530-02-000-9047 See Reverse for Instructions	ŝ

	PSiForm 3800, April 2015 PSN 7550-02-000-9047	.See Reverse for Instructions
F23	U.S. Postal Service™ CERTIFIED MAIL® REC Domestic Mail Only	
디모	For delivery information, visit our website	at www.usps.com*.
Ψ	Certified Mail Fee	
0002 084	Certified Mail Fee \$ Extra Services & Fees (check box, add fee as appropriate) Return Receipt (hardcopy)	, Postmark Here
2280	Postage \$ Total Postage a BRETT GUITAR WI	THERSPOON
	\$ 3833 ARRO	
7014	Street and Apt. N FORT WORTH,	
	City, State, ZIP+-	Î
	PS Form 3800, April 2015 PSN 7530-02-000-9047	See Reverse for Instructions

디디	U.S. Postal Servi CERTIFIED M. Domestic Mail Only		PT
디	For delivery information, v	visit our website at w	ww.usps.com®.
ʱ	OFF	CIAL	USE
0.8	\$ Extra Services & Fees (check box, ac	id fae as appropriate)	
000		\$ \$ \$	Postmark Here
8.0	Postage \$		
LU		RANCHITO AD4	LP
5	Sent To	2100 ROSS AV	_
7019	Street and Ap	DALLAS, TX 752	01
	City, State, Zi		




Street and Ap

City, State, Zi.

-C s	U.S. Postal Service™ CERTIFIED MAIL® REC Domestic Mail Only For delivery information, visit our website OFFICIAL Pertified Mail Fee	THE CONTRACTOR AND
280 0002	oxtra Services & Fees (check box, add fee as appropriate) Return Receipt (hardcopy)	Postmerk Here
\$ S S S S S S S S S S S S S S S S S S S	ent To 8425 JAMES A ALBUQUERQUE, N Nity, State, 2	VE NE
7019 2280 0002 0843 2585	U.S. Postal Service TM CERTIFIED MAIL® REC Domestic Mail Only For delivery information, visit our website OFF AL ertifled Mail Fee xtra Services & Fees (check box, add fee as appropriate) Return Receipt (inardcopy) Return Receipt (electronic) Certifled Mail Restricted Delivery Adult Signature Restricted Delivery Vostage WILLIAMS LIVE Street and Apt. Street and Apt. City, State, ZIA- PS Form 3800, April, 2015 PSN 7530 02-000-9047	at www.usps.com®. Postmark Here
1 2280 0002 0843 2592 1 3 3 3 3 1 1 1 1 1 1 1 1 1 1 1 1 1 1 1	U.S. Postal Service™ CERTIFIED MAIL® REC Domestic Mail Only For delivery information, visit our website ordified Mail Fee tra Services & Fees (check box, add fee as appropriate) Return Receipt (hardcopy) Return Receipt (electronic) Certified Mail Restricted Delivery Adult Signature Restricted Delivery Stage 1836 ROYALTY PA 306 W WALL ST	Postmark Here
	MIDLAND, TX	79701

2547	U.S. Postal Service' CERTIFIED MAIL® REC Domestic Mail Only	EIPT
L 1	For delivery information, visit our website	at www.usps.com®.
Ę,	OFFICIAL Certified Mail Fee	USE
180	\$ Extra Services & Fees (check box, add fee as appropriate)	
2000	Return Receipt (hardcopy) \$ Return Receipt (electronic) Certified Mail Restricted Delivery Adult Signature Required \$	Postmark Here
2 8 0	Adult Signature Restricted Delivery \$ Postage \$ Total Postage and	
П	STEPHEN FRANK	WILLIAMS JR
7019	Sent To 4927 HIGH	WAY 5
7	Street and Apt. No HARTVILLE, N	10 65667
	City, State, ZIP+41	
	, PS Form 3800, April 2015 PSN 7530-02-000-9047	See Reverse for Instructions

554	Domestic Mail C	D MAIL® RECEIPT	
Пí	For delivery inform	nation, visit our website at www.usps.com®.	25.23
£ † 6	Certified Mail Fee	FICIAL USE	
0.8	S Extra Sandone & Ecos (a)	eck box, add fee as appropriate)	
n.	Return Receipt (hardcopy	/) \$	
0005	Return Receipt (electronic	P California	
	Certified Mail Restricted D		
	Adult Signature Restricted		
9	Postage	d benedity 4	
ш	\$ Total Postage	LANORA ALLOMONG	
ш	A	14-644 CO RD 8	
1.1	Sent To		
⊒	OLIN 10	MONTPELIER, OH 43543	
2	Street and Apt.		
	City, State, ZIF		
		115 PSN 7530-02-000-9047 See Reverse for Instru	



U.S. POSTAL SERVICE CERTIFIED MAIL® REC Domestic Mail Only For delivery information, visit our website OFFICIAL	
Certified Mail Fee \$ Extra Services & Fees (check box, add fee as appropriate) Return Receipt (hardcopy) \$ Return Receipt (electronic) \$ Certified Mail Restricted Delivery \$ Adult Signature Required \$ Adult Signature Restricted Delivery \$ Postage	Postmark Here
Morris Schertz P. O. Box 2588 Roswell, NM 88201	
PS Form 3800, Ăpril 2015 PSN 7530-02-000-9047	See Reverse for Instructions
U.S. Postal Service™ CERTIFIED MAIL® RECE Domestic Mail Only For delivery information, visit our website at	
Certified Mail Fee \$ Extra Services & Fees (check box, add fee as appropriate) Return Receipt (hardcopy) \$ Return Receipt (electronic) \$ Certified Mail Restricted Delivery \$ Adult Signature Required \$ Adult Signature Restricted Delivery \$ Postage	Postmark Here
Trustee	
Trustee 1400 West 4th Street Roswell, NM 88201	
PS Form 3800, April 2015 PSN 7530-02-000-8047	See Reverse for Instructions
U.S. Postal Service™ CERTIFIED MAIL® RECE Domestic Mail Only For delivery information, visit our website at	
Certified Mail Fee \$ Extra Services & Fees (check box, add fee as appropriate) Return Receipt (hardcopy) \$ Return Receipt (electronic) \$ Certified Mail Restricted Delivery \$ Adult Signature Required \$ Adult Signature Restricted Delivery \$ Postage	Postmark Here
1345 N. Greenfield Rd Gilbert, AZ 85234	
	See Reverse for Instructions

U.S. Postal Service™ CERTIFIED MAIL® RECEIP Domestic Mail Only For delivery information, visit our website at windows.	РΤ
For delivery information, visit our website at we continue to the first our website at we can always and first our websit at we can always and first our website at well as a support of	USE
Certifled Mail Fee \$ Extra Services & Fees (check box, add fee as appropriate) Return Receipt (hardcopy) Return Receipt (electronic) Certifled Mail Restricted Delivery \$ Adult Signature Required Adult Signature Restricted Delivery \$ Postage Harvard Energy Partners	ww.usps.come.
P. O. Box 936 Roswell, NM 88201	Reverse for Instructions

7647	U.S. Postal Service [™] CERTIFIED MAIL [®] RECEIPT Domestic Mail Only For delivery information, visit our website at www.usps.com [®] .		
2			
0001 2270	Certified Mail Fee \$ Extra Services & Fees (check box, add fee as appropriate) Return Receipt (hardcopy) Return Receipt (electronic) Certified Mail Restricted Delivery	Postmark St.	
7PHO OC	Adult Signature Required \$	Postmark Here 27:42 BM	
<u> </u>	P. O. Box 50938	3	
707	Midland, TX 79710	Imaging:	
		mag	
	PS Form 3800, April 2015 PSN 7530-02-000-9047		
		See Reverse for Instructions Refeased to	

U.S. Postal Service™ CERTIFIED MAIL® RECEING	PΤ
For delivery information, visit our website at wi	ww.usps.com®.
SEXTRA Services & Fees (check box, add fee as appropriate) Return Receipt (hardcopy)	Postmark Here
THOMAS B STRIBLING SR TRUST 520 RANCHITOS RD NW ALBUQUERQUE, NM 87110	
Ť.	*************
PS Form 3800, April 2015 PSN 7530-02-000-9047 See U.S. Postal Service™ CERTIFIED MAIL® RECEIF Domestic Mail Only	Reverse for Instructions
For delivery information, visit our website at www.	vw.üsps.com®.
Certified Mail Fee \$ Extra Services & Fees (check box, add fee as appropriate) Return Recelpt (flardcopy) \$ Return Recelpt (electronic) \$ Certified Mail Restricted Delivery \$ Adult Signature Required \$ Adult Signature Restricted Delivery \$ Postage	Postmark Here
John Michael and Marion Richardsor 3660 Highway 41 Stanley, NM 87506	
PS Form 3800, April 2015 PSN 7530-02-000-9047 See	Reverse for Instructions
U.S. Postal Service™ CERTIFIED MAIL® RECEI Domestic Mail Only For delivery information, visit our website at w	Control of the second
Certified Mail Fee \$ Extra Services & Fees (check box, add fee as appropriate) Return Receipt (hardcopy) \$ Return Receipt (electronic) \$ Certified Mail Restricted Delivery \$ Adult Signature Required \$ Adult Signature Restricted Delivery \$ Postage	Postmark Here
그 Tierra Oil Company, LLC P. O. Box 700968	
San Antonio, TX 78270-0968	
PS Form 3800, April 2015 PSN 7530-02-000-9047 S	ee Reverse for Instructions

CERTIFIED MAIL® REC Domestic Mail Only For delivery information, visit our website Certified Mail Fee S Extra Services & Fees (check box, add fee as appropriate) Return Receipt (hardcopy) Return Receipt (electronic) Certified Mail Restricted Delivery \$ Adult Signature Required Adult Signature Restricted Delivery \$ Postage KATHLEEN A PHILLIPS	
片 KATHLEEN A PHILLIPS PO BOX 11313 MIDLAND, TX 79702	
	See Revérse for Instructions
U.S. Postal Service [™] CERTIFIED MAIL [®] RECE Domestic Mail Only For delivery information, visit our website a	
Certified Mail Fee	USE
Return Receipt (hardcopy) \$ Return Receipt (electronic) \$ Adult Signature Required \$ Adult Signature Required \$ Adult Signature Required Return Receipt (electronic) Return	Postmark Here
Postage Jack Austin Richardson P. O. Box 20100	
P. O. Box 20100 Albuquerque, NM 87154	
PS Form 3800, April 2015 PSN 7530-02-000-9047 ' S	See Reverse for Instructions

U.S. Postal Service™ CERTIFIED MAIL® RECEIPT Domestic Mail Only For delivery information, visit our website at www.us

Certified Mail Fee

| Extra Services & Fees (check box, add fee as appropriate) |
| Return Receipt (hardcopy) |
| Return Receipt (electronic) |
| Certified Mail Restricted Delivery |
| Adult Signature Required |
| Adult Signature Restricted Delivery |
| Postage |
| Chalcolm Exploration, LLC |
| 403 Tierra Berrenda |
| Roswell, NM 88201 |
| PS Form 3800, April 2015 PSN 7530-02-000-9047 |
| See Reverse for Instructions |
| See Reverse |
| See R

ריאק בואט 2000 ספפר 1207	Domestic Mail Only For delivery information, visit our websit OFFICIAL Certified Mail Fee \$		
	DC Farm 2000		
	PS Form 3800, April 2015 PSN 7530-02-000:9047	See Reverse for Instructions	
U.S. Postal Service™ CERTIFIED MAIL® RECEIPT Domestic Mail Only For delivery information, visit our website at www.usps.com®. Certifled Mail Fee \$ Extra Services & Fees (check bax, add fee as appropriate) □ Return Receipt (hardcopy)			
1000 0491 6102	Postage THE JOHN CHARLES MAJOR TRU		
7			
	PS Form 3800, April 2015 PSN 7530-02-000-9047	See Reverse for Instructions	
7531	U.S. Postal Service™ CERTIFIED MAIL® REC Domestic Mail Only		
70	For delivery information, visit our website. Certified Mail Fee	USE	
1 40 0001 22	\$ Extra Services & Fees (check box, add fee as appropriate) Return Receipt (hardcopy) \$ Return Receipt (electronic) \$ Certified Mail Restricted Delivery \$ Adult Signature Required \$ Adult Signature Restricted Delivery \$ Postage	Postmark Here	
_	Tundra AD3, LP		
	2100 Ross Ave, Suite 1870 Dallas, TX 75201		
ŗ	Dulias, 17 / 3201		
	700 F	1	
	PS Form 3800, April 2015 PSN 7530-02-000-9047	See Reverse for Instructions	

80 0002 0843 2844	U.S. Postal Service CERTIFIED MAIL® REC Domestic Mail Only For delivery information, visit our websit OFFICIAL Certified Mail Fee \$ Extra Services & Fees (check box, add fee as appropriate) Return Receipt (hardcopy) Return Receipt (electronic) Certified Mail Restricted Delivery Adult Signature Required Adult Signature Restricted Delivery \$ Adult Signature Restricted Delivery \$ Postage	
7019 22	SONJA S LOPEZ 4006 SAN ANDRES NE ALBUQUERQUE, NM 87110	
	PS Form 3800, April 2015; PSN 7550-02-000-9047 U.S. Postal Service™	See Reverse for Instructions

2 0843 2868	For delivery information, visit our websit Certified Mail Fee Stra Services & Fees (check box, add fee as appropriate)	e at www.usps.com®.
2280 0002	Adult Signature Restricted Delivery \$Postage	Postmark Here
7019	2014 1302 W THIRD ST CHANUTE, KS 66720	
54	U.S. Postal Service™ CERTIFIED MAIL® REC	See Reverse for Instructions
270 7524	For delivery information, visit our website Certified Mail Fee	e at'www.usps.com°.
1.540 0001. 2	SExtra Services & Fees (check box, add fee as appropriate) Return Receipt (hardcopy) Return Receipt (electronic) Certifled Mail Restricted Delivery Adult Signature Required Adult Signature Restricted Delivery S Postage	Postmark Here 2021 3:45:45
711.9 1.14	TIM & TANISHA LILLEY 4873 RAINTREE CIR PARKER, CO 80134	ng: 3/2/2021

U.S. Postal Service [™] CERTIFIED MAIL [®] RECEIPT Domestic Mail Only		
For delivery information, visit our website	at¹www.usps.com®.	
Certified Mail Fee	USE	
\$ Extra Services & Fees (check box, add fee as appropriate) Return Receipt (hardcopy) Return Receipt (electronic) Certifled Mail Restricted Delivery Adult Signature Required Adult Signature Restricted Delivery \$ Postage	Postmark Here Postmark Here	
TIM & TANISHA LILLEY	021	
4873 RAINTREE CIR	2/2	
PARKER, CO 80134	3	
	we with	
PS Form 3800, April 2015 PSN 7530-02-000-9047	See Reverse for Instructions	
	. Released to	

CERTIFIED MAIL® REC	CEIPT
For delivery information, visit our websit	e at www.usps.com*.
Certified Mail Fee Extra Services & Fees (check box, add fee as appropriate)	Postmark Here
MONUMENT CO 80132-00 UNITED STATES	
PS Form 3800, April 2015 RSN 7530-02-000-9047	See Reverse for Instructions
U.S. Postal Service™ CERTIFIED MAIL® REC Domestic Mail Only For delivery information, visit our website Certified Mail Fee	
Extra Services & Fees (check box, add fee as appropriate) Return Receipt (hardcopy) \$ Return Receipt (electronic) \$ Certified Mail Restricted Delivery \$ Adult Signature Required \$ Adult Signature Restricted Delivery \$ Postage	Postmark Here
ru	
PO BOX 572260 HOUSTON, TX 77257	-
- 1100310N, 1X 7/25/	
T	***************************************
PS Form 3800, April 2015 PSN 7530-02-000-9047	See Reverse for Instructions
U.S. Postal Service™ CERTIFIED MAIL® RECI	
For delivery information, visit our website a	USE
Certified Mail Fee \$ Extra Services & Fees (check box, add fee as appropriate) Return Receipt (hardcopy) Return Receipt (electronic) Certified Mail Restricted Delivery Adult Signature Required Adult Signature Restricted Delivery Postage	Postmark Here '
T SOLOMON VALLEY COMMUNITY	
F PO BOX 2876	
SALINA, KS 67402	
PS Form 3800, April 2015;PSN 7530-02-000-9047	See Reverse for Instructions

E e	U.S. Postal Service [™] CERTIFIED MAIL [®] REC Domestic Mail Only	EIPT
43 E7	For delivery information, visit our website OFFICIAL Certified Mall Fee	at www.usps.com*.
80 0005 08	Adult Signature Restricted Delivery \$	Postmark Here
7019 228	DDINCESS DEODEDTIES LLC	
	PS:Form 3800, April 2015 PSN 7530-02-000-9047	See Reverse for Instructions
0843 2806	U.S. Postal Service [™] CERTIFIED MAIL® REC Domestic Mail Only For delivery information, visit our website OFFICIAL Certified Mail Fee	
80 000z	Extra Services & Fees (check box, add fee as appropriate) Return Receipt (hardcopy) \$ Return Receipt (electronic) \$ Certified Mail Restricted Delivery \$ Adult Signature Restricted Delivery \$ Postage	Postmark Here
7019 28	oy G. Barton, Jr. and Claudia R. Ba (JTWROS) 1919 NORTH TURNER ST HOBBS, NM 88240	arton
k	PS Form 3800, April 2015 PSN 7530-02-000-9047	See Reverse for Instructions
2820	U.S. Postal Service™ CERTIFIED MAIL® REC Domestic Mail Only For delivery information, visit our website	EIPT
40	Certified Mail Fee \$ Extra Services & Fees (check box, edd fee as appropriate) Return Receipt (hardcopy) \$ Return Receipt (electronic) \$ Certified Mail Restricted Delivery \$ Adult Signature Required \$ Adult Signature Restricted Delivery \$ P e	C C C C C C C C C C C C C C C C C C C
7019 22	SHARON K FENTON 3447 SE 35TH ST TOPEKA, KS 66605	ng: 3/2/2021 3:
	PS Form 3800, April 2015 PSN 7530-02-000-9047	Released to Imaging: 3/2/2021 3:42:45 PM

CERTIFIED MAIL® RECEIPT Domestic Mail Only For delivery information, visit our website at www.usps.com®. Certified Mail Fee S Extra Services & Fees (check box, add fee as appropriate) Return Receipt (hardcopy) Return Receipt (hardcopy) Adult Signature Required Adult Signature Required Adult Signature Required Adult Signature Restricted Delivery \$ Postage Total Postage Cols M LUNDBLAND DURLAND 527 E CLACKAMAS CIR WOODBURN, OR 97071 City, State, 2i. PS Form 3800, April 2015 PSN 7530-02-000-9047 See Reverse for Instructions	CERTIFIED MAIL® RECEIPT Domestic Mail Only For delivery information, visit our website at www.usps.com®. Certified Mail Fee Extra Services & Fees (check box, add fee as appropriate) Return Receipt (hardcopy) Return Receipt (hardcopy) Return Receipt (electronic) Adult Signature Required Adult Signature Required Adult Signature Restricted Delivery \$ Total Posta; KORAY ALI CAGLIERGIN Sent To TO SOUTH ARMENIA AVE, UNIT #922 TAMPA, FL 33609 City, State, 2 PS Form 3800, April 2015 PSN 7530-02-000-9047 See Reverse for Instructions
U.S. Postal Service MAIL® RECEIPT Domestic Mail Only For delivery information, visit our website at www.usps.com®. FFCALUSE Certified Mail Fee \$ Extra Services & Fees (check box, add fee as appropriate) Return Receipt (nardcopy) Return Receipt (electronic) Certified Mail Restricted Delivery \$ Adult Signature Required Adult Signature Restricted Delivery \$ Postage \$ Total Postage an MARK & PAULA MCCLELLAN Sent To Sireet and Apt. N City, State, ZiP4- PS Form 3800, April 2015 PSN 7530-02-000-9047 See Reverse for Instructions	U.S. Postal Service MCERTIFIED MAIL® RECEIPT Domestic Mail Only For delivery information, visit our website at www.usps.com®. Certified Mail Fee \$ Extra Services & Fees (check bax, add fee as appropriate) Return Receipt (hardcopy) Return Receipt (electronic) Certified Mail Restricted Delivery \$ Adult Signature Required Adult Signature Restricted Delivery \$ Postage Total Postage MARC & LISA LILLE Sent To 19008 N 98TH WA Street and Ap Scotts DALE, AZ 85 City, State, Zi. PS Form 3800, April 2015 PSN 7520-02-000-9047 See Reverse for Instructions
U.S. Postal Service TM CERTIFIED MAIL® RECEIPT Domestic Mail Only For delivery information, visit our website at www.usps.com®. Certified Mail Fee S Extra Services & Fees (check box, add fee as appropriate) Return Receipt (hardcopy) \$	U.S. Postal Service CERTIFIED MAIL® RECEIPT Domestic Mail Only For delivery information, visit our website at www.usps.com Certified Mail Fee \$ Extra Services & Fees (check box, add fee as appropriate) Return Receipt (hardcopy) Return Receipt (electronic) Adult Signature Required Adult Signature Required Adult Signature Restricted Delivery \$ Postage Total Postage: MARTHA J STRIBLING 918 PARKLAND CIRCLE SE ALBUQUERQUE, NM 87108 Sineet and Apt. City, State, 2IF PS Form 3800, April 2015 PSN 7530-02-000-9047 See Reverse for Instruction

2270 91.84	CERTIFIED MAIL® REC Domestic Mail Only For delivery information, visit our website OFFICIAL Certifled Mail Fee \$ Extra Services & Fees (check box, add fee as appropriate)	
1640 0001	Return Receipt (hardcopy) \$ Return Receipt (electronic) \$ Certified Mail Restricted Delivery \$ Adult Signature Restricted Delivery \$ Postage \$	Postmark Here
7019 l	Total Posti \$ Sent To Street and GRANT ALLEN SWE \$ 209 S ASHLEY I WICHITA, KS 6	PARK
	:PS Form 3800, April 2015 PSN 7530-02-000-9047	See Reverse for Instructions
9207	U.S. Postal Service™ CERTIFIED MAIL® REC	EIPT
70	For delivery information, visit our website	at www.usps.com®.
1640 0001 227	\$ Extra Services & Fees (check box, add fee as appropriate) Return Receipt (leardcopy) \$ Return Receipt (electronic) \$ Certified Mail Restricted Delivery \$ Adult Signature Required \$ Adult Signature Restricted Delivery \$ Postage	Postmark Here
7019 16	Total Post Sent To Sent To Sireel and Sireel and Oity, State,	INE
	PS Form 3800, April 2015 PSN 7530-02-000-9047	See Reverse for Instructions
7227	U.S. Postal Service™ CERTIFIED MAIL® REC Domestic Mail Only For delivery information, visit our website	
270 -	Certified Mail Fee	at www.usps.com*.
1640 0001 2i	\$ Extra Services & Fees (check box, add fee as appropriate) Return Receipt (hardcopy) \$ Return Receipt (electronic) \$ Certified Mail Restricted Delivery \$ Adult Signature Required \$ Adult Signature Restricted Delivery \$ Postage	Postmark Here '
	Total Postage JUSTIN & SAR	
7019	Sent To 1900 LARKSF	
70	Street and Apt. GOLDEN, CO	80401
	PS Form 3800, April 2015 PSN 7530-02-000-9047	See Reverse for Instructions

For deli	very info	rmation	ı. visit	our wel	asite at	www.usps.com*.	To built
Certified Ma) F	F	C	A	L	USE	ild it is
Extra Service Return Re Return Re Certified N Adult Sign Adult Sign Postage	ceipt (nardo ceipt (electro Mail Restricto nature Requir	opy) onic) of Delivery ed	\$ \$ \$		ate)	Postmark Here	
S Total Posta	ort -			IINER. N ST S		MPANY LLC	
Sent To Street and A	pi			DRTH,			
City, State, 2	řīt						

U.S. Postal Service™
CERTIFIED MAIL® RECEIPT
Domestic Mail Only 9191 For delivery information, visit our website at www.usps.com®. 2270 Certified Mail Fee | S | Extra Services & Fees (check box, add fee as appropriate) | Return Receipt (hardcopy) | S | Return Receipt (electronic) | Certified Meil Restricted Delivery | Adult Signature Required | \$ 0001 Adult Signature Restricted Delivery \$ 1640 Postage \$ Total Postag JAMES A COLLIER 7019 PO BOX 63 Sent To **ELGIN, OK 73538** Street and Ap City, State, Z PS Form 3800, April 2015 PSN:7530-02-000-9047 See Reverse for Instructions

7 C L 4	U.S. Postal Service [™] CERTIFIED MAIL® RECEIPT Domestic Mail Only	
חוחת החחח	For delivery information, visit our website at www.usps.com®. Certified Mail Fee Extra Services & Fees (check box, add fee as appropriate) Return Receipt (hardcopy) Return Receipt (electronic) Certified Mail Restricted Delivery Adult Signature Required Adult Signature Restricted Delivery \$ Sostage	3:42:45 PM
	2500	ging: 3/2/2021 5:42
3	Jee neverse for instructions	Ima

Released to

91,22

CERTIFIED MAIL® RECEIPT

Domestic Mail Only

Domestic Mail Only	Domestic Mail Only
For delivery information, visit our website at www.usps.com ^o .	
OFFICIAL USE	OFFICIAL USE
Certified Mail Fee	Certified Mail Fee
Extra Services & Fees (check box, add fee as appropriate) Return Receipt (hardcopy)	LXTra Services & Fees (check box, add fee as appropriate)
Return Receipt (electronic) \$ Postmark	☐ Return Receipt (hardcopy) \$ ☐ Return Receipt (electronic) \$ ☐
Adult Signature Required \$	☐ ☐ Certified Mail Restricted Delivery \$
Adult Signature Restricted Delivery \$ Postage	Adult Signature Restricted Delivery \$
\$ SARNEGIE ENERGY II G	<u> </u>
Total Posts CARNEGIE ENERGY LLC	Total Postage a WOODS DICKENS RANCH LP
4925 GREENVILLE AVE STE 200	\$ 4610 8TH ST -
DALLAS, TX 75206	Street and Ant 1
City, State,	City, State, ZIP1
PS Form 3800, April 2015 PSN 7530-02-000-9047 See Reverse for Instru	
II C. Postal Carrias III	PS FUTITI SOUD, April 2013 PSN 7530-02-000-9047
U.S. Postal Service™	U.S. Postal Service™
CERTIFIED MAIL® RECEIPT Domestic Mail Only	CERTIFIED MAIL® RECEIPT
For delivery information, visit our website at www.usps.com ^o .	Domestic Mail Only
OFF CALUE	For delivery information, visit our website at www.usps.com°.
Certified Mall Fee	Certified Mail Fee
Extra Services & Fees (check box, add fee as appropriate)	CI S
Return Receipt (hardcopy) \$ Postmark	Extra Services & Fees (check box, add fee as appropriate) Return Receipt (hardcopy) \$
Certified Mail Restricted Delivery \$ Here Adult Signature Required \$	☐ Return Receipt (electronic) \$
Adult Signature Restricted Delivery \$	☐ Adult Signature Required \$ ☐ Adult Signature Restricted Delivery \$ ☐
Postage	Postage
Total Posta; DIANA PEACE	口 S CRAIG COLLINS
Sent To 12512 MONARCH DR NE	\$ 3242 NW 43RD ST
Street and A ALBUQUERQUE, NM 87110	TOPEKA, KS 66618
City, State, 2	C Ollost and Apt. No.
PS Form 3800, April 2015 PSN 7530-02-000-9047 See Reverse for Instru	City, State, ZIP+4*
	PS Form 3800, April 2015 PSN 7530-02-000-9047 See Reverse for Instructions
U.S. Postal Service™	U.S. Postal Service™
CERTIFIED MAIL® RECEIPT	CERTIFIED MAIL® RECEIPT
Domestic Mail Only	Domestic Mail Only
For delivery information, visit our website at www.usps.com®.	For delivery information, visit our website at www.usps.com®.
Certified Mail Fee	OFFICIAL USE
п	Certified Mail Fee
Extra Services & Fees (check box, add fee as appropriate) Return Receipt (hardcopy) \$	Extra Services & Fees (check box, add fee as appropriate)
Return Receipt (electronic) \$ Postmark Certified Mail Restricted Delivery \$ Here	☐ Return Receipt (hardcopy) \$
Adult Signature Required \$	Certified Mail Restricted Delivery \$ Here
Postage	☐ ☐ Adult Signatura Required \$
\$ Total Postage: VALYN SWEARINGEN TRSTAMENTARY	S Total Postage ENCORE PERMIAN HOLDINGS LP
\\$ TRUST	Total Postage ENCORE PERMIAN HOLDINGS LP
☐ 1362 N 80TH RD	PO BOX 1113
CONCORDIA, KS 66901	MIDLAND, TX 79702
City, State, 21F	City, State, Zi
PS Form 3800, April 2015 PSN 7530-02-000-9047 See Reverse for Instruction	PS Form 3800, April 2015 PSN 7530-02-000-9047 See Reverse for Instruction
	Fostage Total Postage PO BOX 1113 MIDLAND, TX 79702 City State, 2) PS Form 3800, April 2015 PSN 7530-02-000-9047 See Reverse for Instruction 1980
*	0 II
	ed t
	in the second se
	Rei
	·

CERTIFIED MAIL® RECEIPT

Domestic Mail Only

CERTIFIED MAIL® RECEIPT Domestic Mail Only	CI Do
For delivery information, visit our website at www.usps.com*.	For
Certified Mail Fee	□ Certifie
TU \$ Extra Services & Fees (check box, add fee as appropriate) Return Receipt (hardcopy) \$	TU \$
Return Receipt (hardcopy) S Postmark Return Receipt (electronic) Postmark Certified Mail Restricted Delivery S Here Adult Signature Required S	☐ ☐ Ret
Adult Signature Restricted Delivery \$	Cer
Postage S Total Postage VIRGINIA NEVILL HOFF MANAGEMENT	Postag
e TDUCT	Total P
Sent To 2601 LAKEWOOD CIR Street and Ap TUSCALOOSA, AL 35405	Sent To
	Street
City, State, Zi PS Form 3800. April 2015 PSN7530-02-000-9047 See Reverse for Instructions	City, Si
PS Form 3800, April 2015 PSN 7530-02-000-9047 See Reverse for Instructions	PS For
U.S. Postal Service [™] CERTIFIED MAIL [®] RECEIPT	U.S
Domestic Mail Only	Don
For delivery information; visit our website at www.usps.com*.	For
Certified Mail Fee	Certifie
Extra Services & Fees (check box, add fee as appropriate) Return Receipt (hardcopy) Return Receipt (electronic) Postmark	Extra S
Return Receipt (nectronic) \$ Postmark Return Receipt (electronic) \$ Here Aduit Signature Required \$ Here	Cerl
Adult Signature Restricted Delivery \$	Adu Adu
Postage s Total Postag WENDE WITHERSPOON MORGAN	Postag Total P
s 1720 SOLITHWICKE	\$
Sent To FLOWERMOUND, TX 75022	Street
City, State, 2	City, S
PS Form 3800, April 2015 PSN 7530-02-000-9047 See Reverse for Instructions	PS Fo
U.S. Postal Service™ CERTIFIED MAIL® RECEIPT Domestic Mail Only	U.
For delivery information, visit our website at www.usps.com®.	Ly Do
Certified Mail Fee	
Certified Wall 100 S Extra Services & Fees (check box, add fee as appropriate)	Certifi
Return Receipt (hardcopy)	Extra
Certified Mail Restricted Delivery \$	□ □ Re
Adult Signature Restricted Delivery 4	□ □ Ac
Postage \$ Total Postage WHITTEN GUITAR WITHERSPOON	Posta
	\$ Sent
Sireet and Apt. FORT WORTH, TX 76133	Siree
City, State, ZIF	City,
PS Form 3800, April 2015 PSN 7530-02-000-9047 See Reverse for Instructions	PS F

7019 1640 0001 2270 9030	CERTIFIED MAIL® RECEIPT Domestic Mail Only For delivery information, visit our website at www.usps.com®. OF CAL Certifled Mail Fee \$ Extra Services & Fees (check box, add fee as appropriate) Return Receipt (hardcopy) \$ Return Receipt (electronic) \$ Adult Signature Required \$ Adult Signature Restricted Delivery \$ Postage \$ Total Postage a SANTA ELENA MINERALS LP \$ Sent To MIDLAND, TX 79702 Street and Apt. City, State, ZiPi
740F 0755 1000 047 F107	U.S. Postal Service CERTIFIED MAIL® RECEIPT Domestic Mail Only For delivery information, visit our website at www.usps.com®. Certified Mail Fee \$ Extra Services & Fees (check box, add fee as appropriate) Return Receipt (hardcopy) Return Receipt (electronic) Certified Mail Restricted Delivery Adult Signature Required Adult Signature Required See Reverse for Instructions Sineet and Api City, State, Zii PS Form 3800, April 2015 PSN 7530-02-000-9047 See Reverse for Instructions
4506 025	For delivery information, visit our website at www.usps.com®.

For delivery informatio	n, visit our website at	www
OFF	CIAL	
Certified Mail Fee		
s		
Extra Services & Fees (check bo	x, add fee as appropriate)	
Return Receipt (hardcopy)	\$	
Return Receipt (electronic)	\$	
Certified Mail Restricted Deliver	, \$	
Adult Signature Required	\$	
Adult Signature Restricted Deliv	ery \$	
Postage		
s		
Total Postage	TRUCHAS PEAKS	S LL

TRUCHAS PEAKS LLC 110 LOUISIANA ST, STE 500 MIDLAND, TX 79701

and Apt.

State, ZIP

Released to Imageng: 3/2/2021 3:42:45 PM

CERTIFIED MAIL® RECEIPT

..... rusiai service

CERTIFIED MAIL® RECEIPT

Postmark

Here

CERTIFIED MAIL® RECEIPT Domestic Mail Only	CERTIFIED MAIL® RECEIPT Domestic Mail Only
For delivery information, visit our website at www.usps.com [®] .	For delivery information, visit our website at www.usps.com®.
Certified Mail Fee	Certified Mail Fee
SExtra Services & Fees (check box, add fee as appropriate) Return Receipt (hardcopy) \$ Return Receipt (electronic) \$ Postmark	Extra Services & Fees (check box, add fee as appropriate) Return Receipt (hardcopy)
S Total Postage KELLY WOODS LEACH	当 STATE OF NEW MEXICO
\$ 4610 8TH ST	PO BOX 1148
LUBBOCK, TX 79416	SANTA FE, NM 87504
City, State, Zl.	1
PS Form 3800, April 2015 PSN 7530-02-000-9047 See Reverse for instructions	PS Form 3800, April 2015 PSN 7530-02-000-9047 See Reverse for Instructions
U.S. Postal Service™ CERTIFIED MAIL® RECEIPT Domestic Mail Only For delivery in ferroals	U.S. Postal Service [™] CERTIFIED MAIL [®] RECEIPT Domestic Mail Only
For delivery information, visit our website at www.usps.com°.	For delivery information, visit our website at www.usps.com [®] .
Certified Mail Fee	Certified Mail Fee
Extra Services & Fees (check box, add fee as appropriate) Return Receipt (hardcopy) Return Receipt (electronic) Certifled Mail Restricted Delivery Adult Signature Required Adult Signature Restricted Delivery Postage	SExtra Services & Fees (check box, add fee as appropriate) Return Receipt (hardcopy) \$ Return Receipt (electronic) \$ Certified Mail Restricted Delivery \$ Adult Signature Required Adult Signature Restricted Delivery \$ Postage
LAURA JEAN HOFER TRUST	크 F DANIELLE LEVINE-BAUM
\$ 11248 S TURNER AVE	3908 OLEANDER COURT #P
ONTARIO, CA 91761	CALABASAS, CA 91302
City, State, ZIP+-	-
PS Form 3800, April 2015 PSN 7530-02-000-9047 See Reverse for Instructions	PS Form 3800, April 2015 PSN:7530-02-000-9047 See Reverse for Instructions
U.S. Postal Service™ CERTIFIED MAIL® RECEIPT Domestic Mail Only For delivery information, visit our website at www.usps.com®.*	U.S. Postal Service™ CERTIFIED MAIL® RECEIPT Domestic Mail Only For delivery information, visit our website at www.usps.com®.
Certified Mail Fee S Extra Services & Fees (check box, add fee as appropriate) GReturn Receipt (hardcopy) S Control of the	Certified Mail Fee \$ Extra Services & Fees (check box, add fee as appropriate) □ Return Receipt (hardcopy) \$
Geturn Receipt (electronic)	☐ Return Receipt (electronic) \$ ☐ Certified Mail Restricted Delivery \$ ☐ Adult Signature Required \$ ☐ Adult Signature Restricted Delivery \$
s LESLI GUITAR NICHOLS	28
\$ PO BOX 327	JUDY GUITAR UHEY LLC Sent To PO BOX 632
BIG SPRINGS, TX 79721	Sireet and Ap ELIZABETHTOWN, KY 42702
City, State, Zli	City, State, Z
PS Form 3800, April 2015 PSN 7530-02-000-9047 See Reverse for Instructions	PS Form 3800, April 2015 PSN 7530-02-000-9047 See Reverse for Instructions
	JUDY GUITAR UHEY LLC Sent To PO BOX 632 ELIZABETHTOWN, KY 42702 City, State, Z PS Form 3800, April 2015 PSN 7530-02-000-9047 See Reverse for Instruction and PSS PSS PSS PSS PSS PSS PSS PSS PSS PS
*	Ima
	d to
	ease
	Rel

Received by OCD: 10/15/2020 1:51:08 PM

Owner	Address	State & Zip	Tracking Number
Joe T. Milavec and Cella B. Milavec Revocable Trust, dated 7/15/94	P.O. Box 22	Peralta, NM 87042	7019 1640 0001 2270 8422
Robert Duncan Cain, Jr. a.k.a. Burly Cain	12004 Zia NE Rd., Apt. E1	Albuquerque, NM 87123	7019 1640 0001 2270 8439
Salem Pecos Stribling a.k.a. Sam Stribling	9300 Mabry Avenue NE	Albuquerque, NM 87109	7019 1640 0001 2270 8446
Terry Lee Williams	14 644 CR #8	Montpelier, OH 43543	7019 1640 0001 2270 8453
GB Williams Properties, LLC	3166 County Line Rd.	Mountain Grove, MO 65711	7019 1640 0001 2270 8460
Melissa McCarthy fka Melissa Breaux fka Lisa Williams	1820 S. Skipworth	Spokane, WA 99206	7019 1640 0001 2270 8477
Alex Rey Cardona	201 W Rose	Carlsbad, NM 88220	7019 1640 0001 2270 8484
Frances S. Cardona	201 W Rose	Carlsbad, NM 88220	7019 1640 0001 2270 8491
Patricia Ann Armedariz	192 Murray St. #1	Newark, NJ 07114	7019 1640 0001 2270 8507
Veronica Marie Nieto	5717 Bonneville	El Paso, TX 79912	7019 1640 0001 2270 8514
Billy Frank Hill	307 Iowa Ave	Holton, KS 66436	7019 1640 0001 2270 8521
Dale M. Richardson	5824 E 15th Ter	Kansas City, MO 64126	7019 1640 0001 2270 8538
Dale M. Richardson	5093 E US Highway 82	Gainesville, TX 76240	7019 1640 0001 2270 8545
FlatRock Royalties, LLC	PO Box 1287	Artesia, NM 88211	7019 1640 0001 2270 8552
George E. Richardson	4288 American Legion Rd	Abbeville, GA 31001	7019 1640 0001 2270 8569
Gregory A. Collier	3336 NW 12th St. Apt. #1	Oklahoma City, OK 73107	7019 1640 0001 2270 8576
Harry J. Richardson	13363 E Asbury Dr #104	Aurora, CO 80014	7019 1640 0001 2270 8583
Hope Royalties, LLC	P.O. Box 1326	Artesia, NM 88211	7019 1640 0001 2270 8590
Liana Darlene Pearson	2706 Fort St.	Hays, KS 7601	7019 1640 0001 2270 8606
Linda Sue Richardson	4 Sagebrush Trail	Artesia, NM 88210	7019 1640 0001 2270 8613
Margaret L. Mehl	702 NE Cambridge Dr.	Lee Summit, MO 64086	7019 1640 0001 2270 8620
Phoenix Four, LLC	400 W Illinios Suite 1400	Midland, TX 79701	7019 1640 0001 2270 8637
Robert D. Richardson	13363 E Asbury Dr #104	Aurora, CO 80014	7019 1640 0001 2270 8644
	3242 NW 43rd St.		7019 1640 0001 2270 8565
Sheryl A. (Swearingen Johnson Collins) Gilchrist		Topeka, KS 66618	
Tularosa Oil Company	P.O. Box 471349	Fort Worth, TX 76147	7019 1640 0001 2270 8668
Mark L. Hensley	602 W. Riverside Dr.	Carlsbad, NM 88220	7019 1640 0001 2270 8675
Mark L. Hensley	56 Giovengo Rd.	Loving, NM 88256	7019 1640 0001 2270 0000
Pearl F. Giovengo	P.O. Box 416	Loving, NM 88256	7019 1640 0001 2270 8699
Estate of Lawrence P. Williams	P.O. Box 1021	Princeton, Texas 75407	7019 1640 0001 2270 8705
John Michael & Marion Richardson	3660 Highway 41	Stanley, NM 87056	7019 1640 0001 2270 9290
Leslie B. Einstein Trust	17017 Avenida de Santa Ynez	Pacific Palisades, CA 90272	7019 1640 0001 2270 9306
Roy A. Howard	6005 Brow Road	Dunster, BC, Canada	7019 1640 0001 2270 9313
William M. Baker and Francine L. Baker Family Trust	488 W. 6th Street	Claremont, CA 91711	7019 1640 0001 2270 9320
Marion Jane Gordon	P.O. Box 952	Carlsbad, NM 88220	7019 1640 0001 2270 9337
Belinda Sue Williams aka Belinda Raines	13260 W 42ND ST	ODESSA, TX 79764	7019 2280 0002 0843 2905
George O. Stribling, Trustee for Margaret Stribling, Robert Cain and Salem Stribling	61 AVENIDA DEL SOL	CEDAR CREST, NM 87008	7019 2280 0002 0843 2912
James Clay Williams	743 N OAK ST	KERMIT, TX 79745	7019 2280 0002 0843 2929
James W. Williams	7985 HIGHWAY 38	MOUNTAIN GROVE, MO 65711	7019 2280 0002 0843 2936
John D. Stribling	P O BOX 10204	ALBUQUERQUE, NM 87184	7019 2280 0002 0843 2943
Margaret L. Fate	615 WINDMILL RANCH RD	ENCINTAS, CA 92024	7019 2280 0002 0843 2516
Margaret M. Stribling	61 AVIENDA DEL SOL	CEDAR CREST, NM 87008	7019 2280 0002 0843 2523
MRC Permian Company	5400 LBJ FREEWAY, STE 1500	DALLAS, TX 75240	7019 2280 0002 0843 2530
Stephen Frank Williams, Jr.	4927 HIGHWAY 5	HARTVILLE, MO 65667	7019 2280 0002 0843 2547
Lanora Sue Williams Allomong	14-644 CO RD 8	MONTPELIER, OH 43543	7019 2280 0002 0843 2554
Linda Williams Militello	`	WATSON, LA 70786	7019 2280 0002 0843 2561
Lovella Kilman	8425 JAMES AVE NE	ALBUQUERQUE, NM 87111	7019 2280 0002 0843 2578
Williams Living Trust dated March 18, 2008	1323 WILLOW LN	FARMERSVILLE, TX 75442	7019 2280 0002 0843 2585
1836 Royalty Partners, LLC	306 W WALL ST, STE 620	MIDLAND, TX 79701	7019 2280 0002 0843 2592
Beatrice C. Barrera	3652 BURMITE COURT	LAS CRUCES, NM 88012	7019 2280 0002 0843 2608
Christina Elizabeth Guerrero	4211 E PHILLIPS PL	CENTENNIAL, CO 80122	7019 2280 0002 0843 2615
Ranchito AD4, LP	2100 ROSS AVE	DALLAS, TX 75201	7019 2280 0002 0843 2622
Uplift Energy LLC	PO Box 10702	Midland, TX 79702	7019 2280 0002 0843 2639
Barbara Lee Backman, Inc.	510 W RIVERSIDE AVE STE 400	SPOKANE, WA 99201	7019 2280 0002 0843 2646
Brett Guitar Witherspoon	3833 ARROYO RD	FORT WORTH, TX 76109	7019 2280 0002 0843 2653
Caki Family Limited Partnership	5851 ROYAL CREST DR	DALLAS, TX 75230	7019 2280 0002 0843 2660
Caren G. Machell	174 WATERCOLOR WY STE 103 PMP 340	SANTA ROSA BEACH, FL 32459	7019 2280 0002 0843 2677
Caren Gall Machell Exempt Trust	174 WATERCOLOR WY STE 103 PMP 340	SANTA ROSA BEACH, FL 32459	7019 2280 0002 0043 2684
•		•	
Carol Gibson Trust	PO BOX 701	ABILENE, TX 79604	7019 2280 0002 0843 2691

CrownRock Minerals, L.P. PO BOX 51933 MIDLAND, TX 79710 7019 2280 0002 0843 2707 Cynthia Rhodes Trust PO BOX 701 ABILENE, TX 79604 7019 2280 0002 0843 2714 Earl B. Guitar, Jr. Bypass Trust PO BOX 56429 HOUSTON, TX 77256 7019 2280 0002 0843 2721 ABILENE, TX 79604 Guitar Galusha, L.P. PO BOX 1438 7019 2280 0002 0843 2738 Guitar Land & Cattle Company, L.P. PO BOX 2213 ABILENE, TX 79604 7019 2280 0002 0843 2745 Guy Witherspoon, III PO BOX 100403 FORT WORTH, TX 76185 7019 2280 0002 0843 2752 Jack G. Woods, Jr. PO BOX 341342 AUSTIN, TX 78734 7019 2280 0002 0843 0000 JMA Oil Properties, LTD. PO BOX 58 ABILENE, TX 79604 7019 1640 0001 2270 8040 John Guitar Witherspoon, Jr. 7404 LEMONWOOD FORT WORTH, TX 76133 7019 1640 0001 2270 8057 John Kelly Guitar PO BOX 1121 **CLYDE, TX 79510** 7019 1640 0001 2270 8064 JPH Holdings, L.P. 4400 ARCADY AVE DALLAS, TX 75205 7019 1640 0001 2270 0000 Judy Guitar Uhey, LLC **PO BOX 632** ELIZABETHTOWN, KY 42702 7019 1640 0001 2270 0000 Kelly Woods Leach 4610 8TH ST LUBBOCK, TX 79416 7019 1640 0001 2270 8941 Laura Jean Hofer Trust 11248 S TURNER AVE ONTARIO, CA 91761 7019 1640 0001 2270 8958 BIG SPRINGS, TX 79721 Lesli Guitar Nichols **PO BOX 327** 7019 1640 0001 2270 8965 Melissa McGee **6 WOODHAVEN** ABILENE, TX 79605 7019 1640 0001 2270 8972 RED BLUFF, CA 96080 Murchison-Guitar Family, LP PO BOX 712 7019 1640 0001 2270 8989 Pardue Limited Company PO BOX 2018 CARLSBAD, NM 88221 7019 1640 0001 2270 8996 Polk Land & Minerals, LP 1101 BUTTERNUT ABILENE, TX 79602 7019 1640 0001 2270 9009 Presslev H. Guitar PO BOX 5383 ABILENE, TX 79608 7019 1640 0001 2270 9016 Sally Guitar 10 WOODHAVEN CIR ABILENE, TX 79605 7019 1640 0001 2270 9023 Santa Elena Minerals, LP PO BOX 2063 MIDLAND, TX 79702 7019 1640 0001 2270 9030 Sharon Guitar Ellis, LLC **PO BOX 469** VALLEYFORD, WA 99036 7019 1640 0001 2270 9047 Truchas Peaks, LLC 110 LOUISIANA ST, STE 500 MIDLAND, TX 79701 7019 1640 0001 2270 9054 Virginia Nevill Hoff Management Trust 2601 LAKEWOOD CIR TUSCALOOSA, AL 35405 7019 1640 0001 2270 9061 Wende Witherspoon Morgan 1720 SOUTHWICKE FLOWERMOUND, TX 75022 7019 1640 0001 2270 9078 Whitten Guitar Witherspoon 7524 PEAR TREEE LN FORT WORTH, TX 76133 7019 1640 0001 2270 9108 Woods Dickens Ranch, L.P. 4610 8TH ST LUBBOCK, TX 79416 7019 1640 0001 2270 9115 Carnegie Energy, LLC 4925 GREENVILLE AVE STE 200 **DALLAS, TX 75206** 7019 1640 0001 2270 9122 Craig Collins 3242 NW 43RD ST **TOPEKA, KS 66618** 7019 1640 0001 2270 9139 Diana Lee Peace 12512 MONARCH DR NE ALBUQUERQUE, NM 87110 7019 1640 0001 2270 9146 EnCore Permian Holding LP PO BOX 1113 MIDLAND, TX 79702 7019 1640 0001 2270 9153 **Evalyn Swearingen Testamentary Trust** CONCORDIA, KS 66901 7019 1640 0001 2270 9160 1362 N 80TH RD Fort Worth Mineral Company, LLC 500 MAIN ST SUITE 1200 FORT WORTH, TX 76102 7019 1640 0001 2270 9177 Grant Allen Swearingen 209 S ASHLEY PARK WICHITA, KS 67209 7019 1640 0001 2270 9184 James A. Collier, III PO BOX 63 ELGIN, OK 73538 7019 1640 0001 2270 9191 Jesma Roberta Hopper 2926 COLUMBINE WICHITA, KS 67204 7019 1640 0001 2270 9207 Joyce Ann Sasse 2500 LONGVIEW DR COLUMBIA, MO 65203 7019 1640 0001 2270 9214 7019 1640 0001 2270 9221 Justin Nine & Sara Nine **GOLDEN, CO 80401** 1900 LARKSPUR DR 410 SOUTH ARMENIA AVE, UNIT #922 Koray Ali Cagliergin TAMPA, FL 33609 7019 1640 0001 2270 9238 Lois M. Lundbland Durland WOODBURN, OR 97071 527 E CLACKAMAS CIR 7019 1640 0001 2270 9245 Marc Lilley & Lisa Lilley 19008 N 98TH WAY SCOTTSDALE, AZ 85255 7019 1640 0001 2270 9252 Mark McClellan & Paula McClellan 8580 WOODWAY DR HOUSTON, TX 77063 7019 1640 0001 2270 9269 Martha Jov Stribling 918 PARKLAND CIRCLE SE ALBUQUERQUE, NM 87108 7019 1640 0001 2270 9276 Meredith E. Hardgrave and Helen Joyce Hardgrave Revocable Living Trust 6012 EAST 114TH ST **TULSA, OK 74137** 7019 1640 0001 2270 9283 PetroLima, LLC PO BOX 1113 MIDLAND, TX 79702 7019 2280 0002 0843 2776 ROSWELL, NM 88201 Princess Properties, LLC 7019 2280 0002 0843 2783 1213 WEST THIRD ST Ronald Melvin Rogers 19955 INDIAN SUMMER LANE MONUMENT CO 80132-0000 7019 2280 0002 0843 2790 Roy G. Barton, Jr. and Claudia R. Barton (JTWROS) 1919 NORTH TURNER ST HOBBS, NM 88240 7019 2280 0002 0843 2806 Russell T. Rudy LTD. PO BOX 572260 HOUSTON, TX 77257 7019 2280 0002 0843 2813 3447 SE 35TH ST Sharon K. Fenton **TOPEKA, KS 66605** 7019 2280 0002 0843 2820 Solomon Valley Community Foundation PO BOX 2876 **SALINA, KS 67402** 7019 2280 0002 0843 2837 Sonja S. Lopez 4006 SAN ANDRES NE ALBUQUERQUE, NM 87110 7019 2280 0002 0843 2844 Susan M. Hinkle 70 RIVERSIDE DR ROSWELL, NM 88210 7019 2280 0002 0843 2851 Terry and Carla White Trust dated May 7, 2014 1302 W THIRD ST CHANUTE, KS 66720 7019 2280 0002 0843 2868 The John Charles Major Trust 7751 S MEMORIAL DR APT 5209 **TULSA, OK 74133** 7019 1640 0001 2270 7517 Tim Lilley & Tashina Lilley 4873 RAINTREE CIR PARKER, CO 80134 7019 1640 0001 2270 7524 Tundra AD3, LP 2100 Ross Ave, Suite 1870 Dallas, TX 75201 7019 1640 0001 2270 7531 Kathleen A. Phillips PO BOX 11313 MIDLAND, TX 79702 7019 1640 0001 2270 7548

Thomas B. Stribling Sr. Trust 520 RANCHITOS RD NW ALBUQUERQUE, NM 87110 7019 1640 0001 2270 7555 PO BOX 1148 SANTA FE, NM 87504 State of New Mexico 7019 1640 0001 2270 7562 Jack Austin Richardson P. O. Box 20100 Albuquerque, NM 87154 7019 1640 0001 2270 7579 John Michael and Marion Richardson 3660 Highway 41 Stanley, NM 87506 7019 1640 0001 2270 7586 Chalcolm Exploration, LLC 403 Tierra Berrenda Roswell, NM 88201 7019 1640 0001 2270 7593 Tierra Oil Company, LLC P. O. Box 700968 San Antonio, TX 78270-0968 7019 1640 0001 2270 7609 Richardson Mineral and Royalty LLC P. O. Box 2423 Roswell, NM 88202 7019 1640 0001 2270 7616 Morris Schertz P. O. Box 2588 Roswell, NM 88201 7019 1640 0001 2270 7623 Harvard Energy Partners P. O. Box 936 Roswell, NM 88201 7019 1640 0001 2270 7630 Tumbler Energy Partners, LLC P. O. Box 50938 Midland, TX 79710 7019 1640 0001 2270 7647 The Cress Family Trust, Robert H. Cress Trustee 1400 West 4th Street Roswell, NM 88201 7019 1640 0001 2270 7654 Linville D. Williams 1345 N. Greenfield Rd 7019 2280 0002 0843 2950 Gilbert, AZ 85234 GB Williams Properties, LLC 3166 County Line Rd Mountain Grove, MO 65711 7019 1640 0001 2270 7678 James and Trovce Williams 7985 Highway 38. Mountain Grove MO 65711 7019 1640 0001 2270 7685 James A. Brown Family Trust Dated April 6, 2011 P. O. Box 928 Elk City, OK 73648 7019 1640 0001 2270 7692 Browne Family Revocable LivingTrust u/a dated August 7, 2013 CAMERON PARK, CA 95682 3473 KIMBERLY RD 7019 1640 0001 2270 7708 Watt Living Trust u/a dated January 16, 2009 Folsom, CA 95630 128 Dyrell WaY 7019 1640 0001 2270 7715 Charlotte E. Wells and Kaiulani L. Bumpus (JT) Pflugerville, TX 78660 900 Broken Feather Trail, Trailer 219 7019 1640 0001 2270 7722 Tundra AD3, LP 2100 Ross Ave, Suite 1870 Dallas, TX 75201 7019 1640 0001 2270 7739 Stanico Energy Corporation P. O. Box 32467 Oklahoma City, OK 73123 7019 1640 0001 2270 7746 Hillier Oil & Gas Ltd. Dallas, TX 75209 4620 Livingston Ave 7019 1640 0001 2270 7753 Highland (Texas) Energyy Company 7557 Rambler Rd, #918 Dallas, TX 75231 7019 1640 0001 2270 7760 Tulsa, OK 74121 Kaiser Francis Oil Company P. O. Box 21468 7019 1640 0001 2270 7777 B. Craig Duke P. O. Box 10403 Midland, TX 79702 7019 1640 0001 2270 7784 **ROCKEWELL ENERGY RESOURCES LLC** PO BOX 5484 OKLAHOMA CITY, OK 73112 7019 1640 0001 2270 7791 Read & Stevens, Inc. 400 N. Pennsylvania Ave Roswell, NM 88201 7019 1640 0001 2270 7807 Desert States Energy, Inc. 230 S. River St. Wimberley, TX 78676 7019 1640 0001 2270 0000 **OXY USA WTP Limited Partnership** 5 Greenway Plaza, Suite 110 Houston, TX 77046-0521 7019 1640 0001 2270 7821 Marathon Oil Permian, LLC 5555 San Felipe St. 7019 1640 0001 2270 7838 Houston, TX 77056 P O BOX 460 DEXTER. NM 88230 7019 1640 0001 2270 0000 Bogle Oil, Inc, BX4, LLC 21915 E SILVER CREEK CT QUEEN CREEK, AZ 85142 7019 1640 0001 2270 7852 1229 SASEBO NE ALBUQUERQUE, NM 87112 7019 1640 0001 2270 7869 Cheryl Beck Concepcion C. Onsurez Revocable Trust P O BOX 393 LOVING. NM 88256-0393 7019 1640 0001 2270 0000 Crystal A. Howard 1563 SOLANA AVE BERKELEY, CA 94707 7019 1640 0001 2270 7883 Danielle Levine-Baum 3908 OLEANDER COURT #P CALABASAS, CA 91302 7019 1640 0001 2270 7890 Darrin M. Margulies Trust 5502 MURIETTA AVE SHERMAN OAKS, CA 91401 7019 1640 0001 2270 7906 David L. Margulies and Gloria S. Margulies Trust 5502 MURIETTA AVE SHERMAN OAKS, CA 91401 7019 1640 0001 2270 7415 CHANDLER, AZ 85244 El Rojo, L.L.C. P O BOX 514 7019 1640 0001 2270 7920 **Emil Berger Trust** 12211 IDAHO AVE #104 LOS ANGELES, CA 90025 7019 1640 0001 2270 7937 Estate of Cella B. Milavec 119 TIERRA DEL SOL LOOP 7019 1640 0001 2270 7944 BELEN, NM 87002 Greg Martinez ARVADA, CO 80003 8270 CHASE WAY 7019 1640 0001 2270 7951 3216 W BELMONT AVE Harvey R. Hicks, Jr. PHOENIX, AZ 85051 7019 1640 0001 2270 7968 Heather Holesapple Oil, Gas and Mineral Management P O BOX 5383 **DENVER, CO 80217** 7019 1640 0001 2270 7975 PORTLAND, OR 97281 Howard Family Resources, LLC 7019 1640 0001 2270 7982 P O BOX 230222 Joan W. Clem 1033 NEWCASTLE DR WEATHERFORD, TX 76086 7019 1640 0001 2270 7999 P O BOX 1402 Joe A. Clem **EAGAR, AZ 85925** 7019 1640 0001 2270 8002 CARLSBAD, NM 88220 7019 1640 0001 2270 8019 John Draper Brantley, Jr. 706 W RIVERSIDE RD Johnny L. Reid, husband of, & Jackie L. Reid, as JTS 245 E LONDON RD **LOVING, NM 88256** 7019 1640 0001 2270 8026 Judith Clem Hamilton 5136 N 31ST PL #627 PHOENIX, AZ 85016 7019 1640 0001 2270 8033 Julee Marguiles-Metz 4534 RADFORD AVE STUDIO CITY, CA 91607 7007 2680 0001 1234 4548 Linda Sue Williams Militello 7007 2680 0001 1234 4555 P O BOX 305 WATSON, LA 70786 Margaret Stribling 61 AVIENDA DEL SOL CEDAR CREST, NM 87008 7007 2680 0001 1234 4562 Mark D. Howard PALM HARBOR, FL 34685 7007 2680 0001 1234 4579 4590 HALKIRK CT Marsha Sue Kantor 75 STONE RUN RD BEDMINSTER, NJ 07921 7007 2680 0001 1234 0000 Melinda Thompson P O BOX 740362 ARVADA, CO 80003 7007 2680 0001 1234 4494 Merland, Inc. P O BOX 548 CARLSBAD, NM 88221 7007 2680 0001 1234 4500 Pegasus Resources, LLC P O BOX 733980 **DALLAS, TX 75373** 7019 1640 0001 2270 8088 Renee Ann Levine-Blonder 21234 PROVIDENCIA ST WOODLAND HILLS, CA 91364 7019 1640 0001 2270 8095 Richard Holesapple Revocable Trust P O BOX 40909 AUSTIN, TX 78704 7019 1640 0001 2270 8101

Received by OCD: 10/15/2020 1:51:08 PM

Ross Duncan Properties, LLC Sammy King Price Shavna Levine-Hoffman Solomon N. Grover Trust Stennis Family Trust H Tommy Lee Pierce Tundra AD3, PL Urquidez Family Living Trust Valdez Family 2006 Irrevocable Trust Brady Lynn Raindl Brandi Blair Raindl **Brent Mitchell Raindl** Cynthia Fay Lee Debra Kav Primera George McBeath Tracy Mittie Beth Hayes Morris E. Schertz Ricky D. Raindl Robert Mitchell Raindl Susie Belle Bindel Thunder Moon Resources, LLC CapRock Resources, LLC Glasgow Oil & Gas Company Kerry Lynn Paape Stroube Energy Corporation William Robert Paape McMullen Minerals, LLC **BK Exploration Corporation**

TLW Investments, LLC

Alpha Energy Partners

Alpha Permian Resources, LLC

P O BOX 647 4905 W PINE LODGE RD 22405 KEARNY ST 5502 MURIETTA AVE 200 MICHELLE DR 681 ELKINS LANE 2100 ROSS AVE, STE 1870 LB-9 9021 N 63RD DR 8844 ECHO LN PO BOX 65043 PO BOX 853 3315 LANCELOT DR 416 N LAKE ST PO BOX 28504 10504 LEXINGTON AVE 116 W PEACH LANE P O DRAWER 2588 PO BOX 142454 **PO BOX 853** 1212 WEST URAL DR P. O. Box 180573 P. O. Box 670581 P. O. Box 849 6859 Riverbrook Trace 17194 Preston Rd.No. 102 LB 249 1110 Kennan Rd. P. O. Box 670857 10159 E. 11th Street, Suite 401 1001 Fannin, Suite 2020 P. O. Box 10701 508 W WALL ST, STE 1200

Carlsbad Current Argus.

Affidavit of Publication Ad # 0004584861 This is not an invoice

DAVID WASHINGTON 110 NORTH GUADALUPE, SUITE 1 P

SANTA FE, NM 87504

I, a legal clerk of the Carlsbad Current Argus, a newspaper published daily at the City of Carlsbad, in said county of Eddy, state of New Mexico and of general paid circulation in said county; that the same is a duly qualified newspaper under the laws of the State wherein legal notices and advertisements may be published; that the printed notice attached hereto was published in the regular and entire edition of said newspaper and not in supplement thereof on the date as follows, to wit:

02/03/2021

Legal Clerk

Subscribed and sworn before me this February 3,

State of WI County of Brown

NOTARY PUBLIC V

My commission expires

VICKY FELTY Notary Public State of Wisconsin

Ad # 0004584861 PO #: Chevron CB CAL & CB BERU PLC-711 # of Affidavits1

This is not an invoice

To: Melissa McCarthy fka Melissa Breaux fka Lisa Williams, her heirs and devisees; Alex Rey Cardona, his/her heirs and devisees; Frances S. Cardona, his/her heirs and devisees; Patricia Ann Armedariz, her heirs and devisees; Billy Frank Hill, his heirs and devisees; Dale M. Richardson, his heirs and devisees; George E. Richardson, his heirs and devisees; Harry J. Richardson, his heirs and devisees; Harry J. Richardson, his heirs and devisees; Harry J. Richardson, his heirs and devisees; Robert D. Richardson, his heirs and devisees; Sheryl A. (Swearingen Johnson Collins) Gilchrist, her heirs and devisees; Mark L. Hensley, his heirs and devisees; Pearl F. Giovengo, her heirs and devisees; Roy A. Howard, his heirs and devisees; Marion Jane Gordon, her heirs and devisees; Belinda Sue Williams aka Belinda Raines, her heirs and devisees; James Clay Williams, his heirs and devisees; Stephen Frank Williams, Jr., his heirs and devisees; Beatrice C. Barrera, her heirs and devisees; Ranchito ADA, LP; Guy Witherspoon, Ill, his heirs and devisees; John Guitar Witherspoon, Jr., his heirs and devisees; John Guitar Witherspoon Morgan, her heirs and devisees; Carnegie Energy, LLC; Diana Lee Peace, her heirs and devisees; James A. Collier, Ill, his heirs and devisees; Lois M. Lundbland Durland, her heirs and devisees; Mark McClellan & Paula McClellan, their heirs and devisees; Meredith E. Hardgrave and Helen Joyce Hardgrave Revocable Living Trust; Sharon K. Fenton, her heirs and devisees; Wattliving Trust u/a dated January 16, 2009; Tundra AD3, LP; Hillier Oil & Gas Ltd.; Desert States Energy, Inc.; Bogle Oil, Inc.; Concepcion C. Onsurez Revocable Trust; David L. Margulies and Gloria S. Margulies Trust; Estate of Cella B. Milavec; Greg Martinez, his heirs and devisees; Judith Clem Hamilton, her heirs and devisees; Melinda Thompson, her heirs and devisees; Melinda Thompson, her heirs and devisees; Melinda Thompson, her heirs and devisees; Merland, Inc.; Valdez Family 2006 Irrevocable Trust; Kerry Lynn Paape, her heirs and devisee

Application of Chevron U.S.A. Inc. to authorize pool and lease commingling, off-lease storage, off lease measurement, and off-lease marketing at the Culebra Bluff 23 Central Tank Battery located in the SE/4 SE/4 (Unit P) of Section 23, Township 23 South, Range 28 East, NMPM, Eddy County, New Mexico. Pursuant to 19.15.12.7 NMAC, Chevron U.S.A. Inc. (OGRID No. 324932) seeks administrative approval for pool and lease commingling, off-lease storage, off-lease measurement, and off-lease marketing at the Culebra Bluff 23 Central Tank Battery of production from the Purple Sage; Wolfcamp Pool (Pool Code 98220), and the Culebra Bluff, Bone Spring, South Pool (Pool Code 15011), from all existing and future wells drilled in the following spacing units:

- (a) The 320-acre, more or less, spacing unit in the Culebra Bluff; Bone Spring, South Pool (Pool Code 15011) underlying the W/2 W/2 of Sections 25 and 36, Township 23 South, Range 28 East. The spacing unit is currently dedicated to the CB CAL 25 36 State Com 08 #302H Well (API No. 30-015-46634).
- (b) The 320-acre, more or less, spacing unit in the Culebra Bluff; Bone Spring, South Pool (Pool Code 15011) underlying the E/2 W/2 of Sections 25 and 36, Township 23 South, Range 28 East. The spacing unit is currently dedicated to the CB CAL 25 36 State Com 08 #303H Well (API No. 30-015-46635)
- (c) The 640-acre, more or less, spacing unit in the Purple Sage; Wolfcamp Pool (Pool Code 98220) underlying the W/2 of Sections 25 and 36, Township 23 South, Range 28 East. The spacing unit is currently dedicated to the CB CAL 25 36 State Com 08 #401H Well (API No. 30-015-46631), the CB CAL 25 36 State Com 08 #402H Well (API No. 30-015-46636); and the CB CAL 25 36 State Com 08 #403H Well (API No. 30-015-46636);
- (d) The 240-acre, more or less, spacing unit in the Culebra Bluff; Bone Spring, South Pool (Pool Code 15011) underlying the W/2 E/2 of Section 23 and the W/2 SE/4 of Section 14, Township 23 South, Range 28 East. The spacing unit is currently dedicated to the CB BERU 23 14 FEE 06 #301H Well (API No. 30-015-46926);
- (e) The 240-acre, more or less, spacing unit in the Culebra Bluff; Bone Spring, South Pool (Pool Code 15011) underlying the E/2 E/2 of Section 23 and the E/2 SE/4 of Section 14, Township 23 South, Range 28 East. The spacing unit is currently dedicated to the CB BERU 23 14 FEE 06 #302H Well (API No. 30-015-46927); and

(f) The 480-acre, more or less, spacing unit in the Purple Sage; Wolfcamp Pool (Pool Code 98220), underlying the E/2 of Section 23 and the SE/4 of Section 14, Township 23 South, Range 28 East. The spacing unit is currently dedicated to the CB BERU 23 14 FEE 06 #401H Well (API No. 30-015-46928), the CB BERU 23 14 FEE 06 #402H Well (API No. 30-015-46929), and the CB BERU 23 14 FEE 06 #403H Well (API No. 30-015-46930).

Any objection to this application must be filed in writing within twenty days from date of publication with the New Mexico Oil Conservation Division, 1220 South St. Francis Drive, Santa Fe, New Mexico, 87505. If no objection is received within this twenty-day period, this application may be approved administratively by the Division. If you have any questions about this application, please contact Kelly Rau, Chevron U.S.A. Inc, (713) 372-7411, Kelly Rau@chevron.com.

February 3, 2021

NM State Land Office Oil, Gas, & Minerals Division

STATE/FEDERAL OR STATE/FEDERAL/FEE

Revised Feb. 2013

1

ONLINE Version COMMUNITIZATION AGREEMENT

Contract No.	

THIS AGREEMENT, entered into as of the date shown in Section 10 hereof by and between the parties subscribing, ratifying, or consenting hereto, such parties being hereinafter referred to as "parties hereto,"

WITNESSETH:

WHEREAS, the Act of February 25, 1920, 41 Stat. 437, as amended and supplemented, authorizes communitization or drilling agreements communitizing or pooling a federal oil and gas lease, or any portions thereof, with other lands, whether or not owned by the United States, when separate tracts under such federal lease cannot be independently developed and operated in conformity with an established well-spacing program for the field or area, and such communitization or pooling is determined to be in the public interest; and,

WHEREAS, the Commissioner of Public Lands of the State of New Mexico, herein called "the Commissioner", is authorized to consent to and approve agreements pooling state oil and gas leases or any portion thereof, when separate tracts under such state leases cannot be independently developed and operated economically in conformity with well-spacing and gas proration rules and regulations established for the field or area and such pooling is determined to be in the public interest; and,

WHEREAS, the parties hereto own working, royalty, or other leasehold interests, or operating rights under the oil and gas leases and land subject to this agreement which cannot be independently developed and operated in conformity with the well-spacing program established for the field or area in which said lands are located; and,

WHEREAS, the parties hereto desire to communitize and pool their respective mineral interests in lands subject to this agreement for the purpose of developing and producing communitized substances in accordance with the terms and conditions of the agreement;

NOW, THEREFORE, in consideration of the premises and the mutual advantages to the parties hereto, it is mutually covenanted and agreed by and between the parties hereto as follows:

1. The lands covered b	y this agreement (hereinafter referred to as "commun	nitized area") are described as follows:
Subdivisions W2		
Sect 25, 36, T 23S, R	28E, NMPM <u>Eddy</u>	County NM
containing 640	acres, more or less, and this agreemen	nt shall include only the
Bone Springs an	d Wolfcamp	Formations
underlying said land	s and the Oil and Gas	(hereinafter
referred to as "comm	unitized substances") producible from such for	mation.

ONLINE version State/Fed/Fee
February 2013

- 2. Attached hereto, and made a part of this agreement for all purposes, is Exhibit "B" designating the operator of the communitized area and showing the acreage, percentage, and ownership of oil and gas interests in all lands within the communitized area, and the authorization, if any, for communitizing or pooling any patented or fee lands within the communitized area.
- 3. All matters of operation shall be governed by the operator under and pursuant to the terms and provisions of this agreement. A successor operator may be designated by the owners of the working interest in the communitized area and three (3) executed copies of a designation of successor operator shall be filed with the Authorized Officer and three (3) additional executed copies thereof shall be filed with the Commissioner.
- 4. Operator shall furnish the Secretary of the Interior, or his authorized representative, and the Commissioner, or his authorized representative, with a log and history of any well drilled on the communitized area, monthly reports of operations, statements of oil and gas sales and royalties, and such other reports as are deemed necessary to compute monthly the royalty due the United States and the State of New Mexico, as specified in the applicable oil and gas operating regulations.
- 5. The communitized area shall be developed and operated as an entirety with the understanding and agreement between the parties hereto that all communitized substances produced therefrom shall be allocated among the leaseholds comprising said area in the proportion that the acreage interest of leasehold bears to the entire acreage interest committed to this agreement.
- 6. The royalties payable on communitized substances allocated to the individual leases comprising the communitized area and the rentals provided for in said leases shall be determined and paid on the basis prescribed in each of the individual leases. Payments of rentals under the terms of leases subject to this agreement shall not be affected by this agreement except as provided for under the terms and provisions of said leases or as may herein be otherwise provided. Except as herein modified and changed, the oil and gas leases subject to this agreement shall remain in full force and effect as originally made and issued. It is agreed that for any federal lease bearing a sliding-or step-scale rate of royalty, such rate shall be determined separately as to production from each communitization agreement to which such lease may be committed, and separately as to any noncommunitized lease production, provided, however, as to leases where the rate of royalty for gas is based on total lease production per day such rate shall be determined by the sum of all communitized production allocated to such a lease plus any noncommunitized lease production.
- 7. There shall be no obligation on the lessees to offset any well or wells completed in the same formation as covered by this agreement on separate component tracts into which the communitized area is now or may hereafter be divided, nor shall any lessee be required to measure separately communitized substances by reason of the diverse ownership thereof, but the lessees hereto shall not be released from their obligation to protect said communitized area from drainage of communitized substances by a well or wells which may be drilled offsetting said area.

ONLINE version State/Fed/Fee 2

- 8. The commencement, completion, continued operation or production of a well or wells for communitized substances on the communitized area shall be construed and considered as the commencement, completion, continued operation or production on each and all of the lands within and comprising said communitized area, and operations or production pursuant to this agreement shall be deemed to be operations or production as to each lease committed hereto.
- 9. Production of communitized substances and disposal thereof shall be in conformity with allocation, allotments, and quotas made or fixed by any duly authorized person or regulatory body under applicable Federal or State statutes. This agreement shall be subject to all applicable Federal and State laws or executive orders, rules, and regulations, and no party hereto shall suffer a forfeiture or be liable in damages for failure to comply with any of the provisions of this agreement if such compliance is prevented by, or is such failure results from, compliance with any such laws, orders, rules or regulations.
- 10. The date of this agreement is Month Day, Year, and it shall become effective as of this date or from the onset of production of communitized substances, whichever is earlier upon execution of the necessary parties, notwithstanding the date of execution, and upon approval by the Secretary of Interior, or his duly authorized representative, and by the Commissioner or his duly authorized representative, and shall remain in force and effect for a period of two (2) years and so long thereafter as communitized substances are produced or can be produced from the communitized area in paying quantities; provided, that the two-year term of this agreement will not in itself serve to extend the term of any Federal lease which would otherwise expire during said period; provided further that prior to production in paying quantities from the communitized area and upon fulfillment of all requirements of the Secretary of Interior, or his duly authorized representative, and all requirements of the Commissioner, with respect to any dry hole or abandoned well, this agreement may be terminated at any time by mutual agreement of the parties hereto. This agreement shall not terminate upon cessation of the capability of production if, within sixty (60) days thereafter, reworking or drilling operations on the communitized area are commenced and are thereafter conducted and prosecuted with reasonable diligence. As to lands owned by the State of New Mexico, written notice of intention to commence such operations shall be filed with the Commissioner within thirty (30) days after the cessation of such capability of production, and a report of the status of such operations shall be made by the Operator to the Commissioner every thirty (30) days, and the cessation of such operations for more than twenty (20) consecutive days shall be considered as an abandonment of such operations as to any lease from the State of New Mexico included in this agreement.
- 11. The covenants herein shall be construed to be covenants running with the land with respect to the communitized interests of the parties hereto and their successors in interest until this agreement terminates, and any grant, transfer, or conveyance of any such land or interest subject hereto, whether voluntary or not, shall be and hereby is conditioned upon the assumption of all obligations hereunder by the grantee, transferee, or other successor in interest, and as to Federal lands shall be subject to approval by the Secretary of the Interior, and as to State of New Mexico lands shall be subject to approval by the Commissioner.

ONLINE version February 2013

- 12. It is agreed by the parties hereto that the Secretary of the Interior, or his duly authorized representative, shall have the right of supervision over all operations within the communitized area to the same extent and degree as provided in the oil and gas leases under which the United States of America is lessor, and in the applicable oil and gas operating regulations of the Department of the Interior. It is further agreed between the parties hereto that the Commissioner shall have the right of supervision over all operations to the same extent and degree as provided in the oil and gas leases under which the State of New Mexico is lessor and in the applicable oil and gas statutes and regulations of the State of New Mexico.
- 13. The agreement shall be binding upon the parties hereto and shall extend to and be binding upon their respective heirs, executors, administrators, successors and assigns.
- 14. This agreement may be executed in any number of counterparts, no one of which needs to be executed by all parties, or may be ratified or consented to by separate instrument, in writing, specifically referring hereto and shall be binding upon all parties who have executed such a counterpart, ratification or consent hereto with the same force and effect as if all parties had signed the same document.
- Nondiscrimination: In connection with the performance of work under this agreement, the Operator agrees to comply with all of the provisions of Section 202 (1) to (7) inclusive, of Executive Order 11246 (30 F. R. 12319), as amended which are hereby incorporated by reference in this agreement.

IN WITNESS WHEREOF, the parties hereto have executed this agreement as of the day and year first written and have set opposite their respective names the date of execution.

Operator Chevron U.S.A. Inc.	Lessees of Record	See following page
ByPrint name of person		
Type of authority	_	

Attach additional page(s) if needed.

ONLINE version February 2013

State/Fed/Fee

Additional Page Communitization Agreement dated MM /DD/YYYY

Lessees of Records:

- Desert States Energy, Inc.
- Jeanna Beth Foust, separate property
- Marathon Oil Permian LLC
- James H. Isbell, separate property
- Linda Cowden Isbell, separate property
- B. Craig Duke
- Kaiser-Francis Oil Company
- Oxy USA WTP Limited Partnership
- Read & Stevens, Inc.
- Highland (Texas) Energy Company
- Hillier, LLC
- Stanico Energy Corporation
- Charlotte E. Wells and Kaiulani L. Bumpus, joint tenants
- James A. Brown, Trustee of the James A. Brown Family Trust dated 4/6/11
- Marshall Levan Brown and Sharon Ann Brown, Trustees of the Brown Family Revocable Living Trust dated 8/7/13
- James David Watt and Carol Diane Watt, Trustees of the Watt Living Trust dated 1/16/09
- Tundra AD3, LP
- Linville Williams, separate property
- Stephen Frank Williams, Jr., separate property
- James W. Williams, separate property
- Linda Sue Willams, separate property
- James C. Williams, separate property
- Terry L. Williams, separate property
- Belinda S. Williams, separate property
- Lanora Sue Williams Allomong, separate property
- Margaret L. Fate, separate property
- Martha J. Stribling, separate property
- John D. Stribling, separate property
- Margaret M. Stribling, separate property
- Milavec Minerals LLC
- Poetwork, LLC
- Scone LLC
- Goethe Minerals LLC
- GB Williams Properties, LLC

[Acknowledgments are on following page.]

ONLINE version State/Fed/Fee 5

6

Acknowledgment in an Individual Capacity

State of)	
County of	_) ^{S S)}	
This instrument was acknowledged before	me on	
		DATE
Ву		
Name(s) of Person(s)		
(Seal)		Signature of Notarial Officer
		My commission expires:
Ackno	wledgment	t in a Representative Capacity
State of	_)	
County of) ^{SS)}	
This instrument was acknowledged before	me on	
		DATE
By		
Name(s) of Person(s)		
as	of	
Type of authority, e.g., officer, trustee, etc		Name of party on behalf of whom instrument was executed
(Seal)		Signature of Notarial Officer
(Seal)		My commission expires:

ONLINE version State/Fed/Fee February 2013

EXHIBIT A

То	Communitization Agreement dated	, 20	

Plat of communitized area covering the W/2 of Sect. 25& 36, T23S, R28E, NMPM, Eddy County, NM.

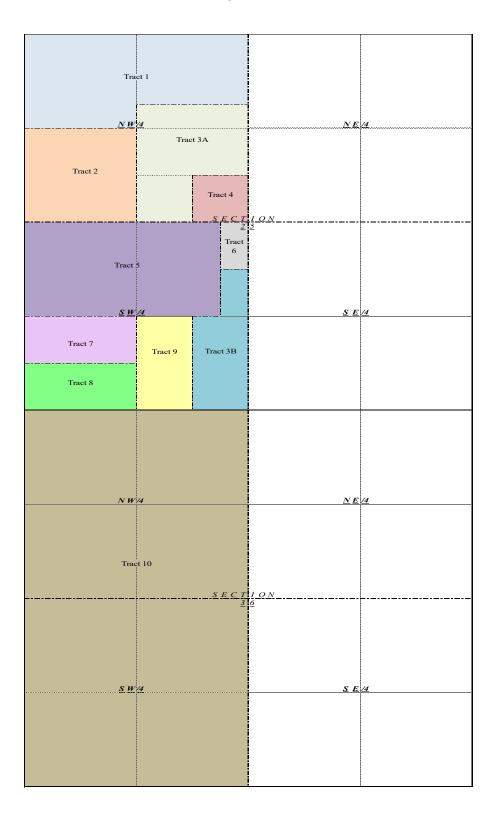


EXHIBIT B
To Communitization Agreement dated20, embracing the
Subdivisions limited to the Bone Springs and Wolfcamp formations of the W/2
of Sections 25 & 36, T23S, R28E, N.M.P.M., Eddy County, NM
Operator of Communitized Area: Chevron U.S.A. Inc.
<u>DESCRIPTION OF LEASES COMMITTED</u> <u>TRACT NO. 1</u>
Lease Serial No.: Fee Lease
Lease Date: April 3, 1973
Lease Term: Five (5) years
Lessor: S. F. Williams, aka Stephen Frank Williams, a single man
Original Lessee: Clifton Wilderspin
Present Lessee: Chevron U.S.A. Inc.
Description of Land Committed:

NMPM, Eddy County, NM

Number of Acres: <u>35.000000 acres</u>

Royalty Rate: 3/16

Name and Percent ORRI Owners: N/A

Name and Percent WIOwners: <u>Chevron U.S.A. Inc. – 100%</u>

ONLINE version State/Fed/Fee Pebruary 2013

TRACT NO. 2

Lease Serial No.: Fee Lease

Lease Date: March 2, 1978

Lease Term: Three (3) years

Lessor: Antonio Cardona and Josefa Cardona, husband and wife

Original Lessee: Amoco Production Company

Present Lessee: Chevron U.S.A. Inc

Description of Land Committed: SW/4NW/4, Sect 25, Twp. 23S, Rng. 28E, NMPM, Eddy County, NM

Number of Acres: 40.000000 acres

Royalty Rate: 3/16

Name and Percent ORRI Owners: N/A

Name and Percent WIOwners: <u>Chevron U.S.A. Inc. – 100%</u>

TRACT NO. 3A

Lease Serial No.: Fee Lease

Lease Date: January 9, 1978

Lease Term: Four (4) years

Lessor: Earl B. Guitar et al.

Original Lessee: Maddox Energy Corporation

Present Lessee: Chevron U.S.A. Inc

Description of Land Committed: E/2SE/4SW/4, E/2SE/4NE/4SW/4, SW/4SE/4NW/4, N/2SE/4NW/4 and

S/2S/2NE/4NW/4, Sect 25, Twp. 23S, Rng. 28E, NMPM, Eddy County, NM

Number of Acres: 40.000000 acres

Royalty Rate: 1/4

Name and Percent ORRI Owners: Debra Ward Kunkel (0.25%); James H Isbell et ux (0.0625%); C. Ray Allen et ux (0.0625%); Bird Creek Resources, Inc (0.08438%); Lawrence Robinette et ux (0.00938%); Sylvite Corporation (0.01041%); BK Exploration Corporation (0.02084%); Debra Kay Primera, separate property (0.16665%); Robert

Mitchell Raindl, separate property (0.09170%); Brent Mitchell Raindl, separate property (0.025%); Brady Lynn

Raindl, separate property (0.025%); Brandi Blair Raindl, separate property (0.025%); Ricky D. Raindl, separate

property (0.16665%)

Name and Percent WIOwners: Chevron U.S.A. Inc (56.25%); Desert States Energy, Inc (25%); Jeanna Beth Foust (18.75%)

ONLINE version State/Fed/Fee 9

Lease Serial No.: Fee Lease

Lease Date: January 9, 1978

Lease Term: Four (4) years

Lessor: Pardue Farms

Original Lessee: Maddox Energy Corporation

Present Lessee: Chevron U.S.A. Inc

Description of Land Committed: E/2SE/4SW/4, E/2SE/4NW/4, SW/4SE/4NW/4, N/2SE/4NW/4 and

S/2S/2NE/4NW/4, Sect 25, Twp. 23S, Rng.28E, NMPM, Eddy County, NM

Number of Acres: 40.000000 acres

Royalty Rate: 1/4

Name and Percent ORRI Owners: <u>Debra Ward Kunkel (0.25%)</u>; James H Isbell et ux (0.0625%); C. Ray Allen et ux (0.0625%); Bird Creek Resources, Inc (0.08438%); Lawrence Robinette et ux (0.00938%); Sylvite Corporation (0.01041%); BK Exploration Corporation (0.02084%); Debra Kay Primera, separate property (0.16665%); Robert Mitchell Raindl, separate property (0.09170%); Brent Mitchell Raindl, separate property (0.025%); Brady Lynn Raindl, separate property (0.025%); Brandi Blair Raindl, separate property (0.025%); Ricky D. Raindl, separate property (0.16665%)

Name and Percent WIOwners: Chevron U.S.A. Inc (56.25%); Desert States Energy, Inc (25%); Jeanna Beth Foust (18.75%)

TRACT NO. 3B

Lease Serial No.: Fee Lease

Lease Date: April 11, 1990

Lease Term: Three (3) years

Lessor: Pardue Farms

Original Lessee: Bird Creek Resources, Inc

Present Lessee: Chevron U.S.A. Inc

Description of Land Committed: <u>E/2SE/4NE/4SW/4</u> and <u>E/2SE/4SW/4</u>, insofar and only insofar as said lands cover from

the surface of the earth down to the stratigraphic equivalent of the base of the Bone

Springs formation, Sect 25, Twp. 23S, Rng. 28E, NMPM, Eddy County, NM

Number of Acres: 12.500000 acres

Royalty Rate: 1/4

Name and Percent ORRI Owners: N/A

Name and Percent WIOwners: Chevron U.S.A. Inc (81.25%); Marathon Oil Permian LLC (18.75%)

Lease Serial No.: Fee Lease

ONLINE version State/Fed/Fee 1(February 2013

Lease Date: April 11, 1990

Lease Term: Three (3) years

Lessor: Gayle Nevill Trust and Virginia Nevill Trust

Original Lessee: <u>Bird Creek Resources</u>, Inc

Present Lessee: Chevron U.S.A. Inc

Description of Land Committed: <u>E/2SE/4NE/4SW/4</u> and <u>E/2SE/4SW/4</u>, insofar and only insofar as said lands cover from

the surface of the earth down to the stratigraphic equivalent of the base of the Bone

Springs formation, Sect 25, Twp. 23S, Rng. 28E, NMPM, Eddy County, NM

Number of Acres: 0.390625 acres

Royalty Rate: <u>1/4</u>

Name and Percent ORRI Owners: N/A

Name and Percent WIOwners: Chevron U.S.A. Inc (81.25%); Marathon Oil Permian LLC (18.75%)

Lease Serial No.: Fee Lease

Lease Date: April 11, 1990

Lease Term: Three (3) years

Lessor: <u>Jack G. Woods</u>

Original Lessee: <u>Bird Creek Resources</u>, Inc

Present Lessee: Chevron U.S.A. Inc

Description of Land Committed: E/2SE/4NE/4SW/4 and E/2SE/4SW/4, insofar and only insofar as said lands cover from

the surface of the earth down to the stratigraphic equivalent of the base of the Bone

Springs formation, Sect 25, Twp. 23S, Rng. 28E, NMPM, Eddy County, NM

Number of Acres: 0.520833 acres

Royalty Rate: 1/4

Name and Percent ORRI Owners: N/A

Name and Percent WIOwners: Chevron U.S.A. Inc (81.25%); Marathon Oil Permian LLC (18.75%)

Lease Serial No.: Fee Lease

Lease Date: April 11, 1990

Lease Term: Three (3) years

Lessor: Jan Witherspoon Carsey

Original Lessee: Bird Creek Resources, Inc

Present Lessee: Chevron U.S.A. Inc

Description of Land Committed: <u>E/2SE/4NE/4SW/4</u> and <u>E/2SE/4SW/4</u>, insofar and only insofar as said lands cover from

the surface of the earth down to the stratigraphic equivalent of the base of the Bone

ONLINE version February 2013

State/Fed/Fee

Springs formation, Sect 25, Twp. 23S, Rng. 28E, NMPM, Eddy County, NM

Number of Acres: 0.195313 acres

Royalty Rate: <u>1/4</u>

Name and Percent ORRI Owners: N/A

Name and Percent WIOwners: Chevron U.S.A. Inc (81.25%); Marathon Oil Permian LLC (18.75%)

Lease Serial No.: Fee Lease

Lease Date: April 11, 1990

Lease Term: Three (3) years

Lessor: Marilyn J. G. Galusha

Original Lessee: Bird Creek Resources, Inc

Present Lessee: Chevron U.S.A. Inc

Description of Land Committed: E/2SE/4NE/4SW/4 and E/2SE/4SW/4, insofar and only insofar as said lands cover from

the surface of the earth down to the stratigraphic equivalent of the base of the Bone

Springs formation, Sect 25, Twp. 23S, Rng. 28E, NMPM, Eddy County, NM

Number of Acres: 0.390625 acres

Royalty Rate: 1/4

Name and Percent ORRI Owners: N/A

Name and Percent WIOwners: Chevron U.S.A. Inc (81.25%); Marathon Oil Permian LLC (18.75%)

Lease Serial No.: Fee Lease

Lease Date: April 11, 1990

Lease Term: Three (3) years

Lessor: <u>Leslie D. Guitar</u>

Original Lessee: Bird Creek Resources, Inc

Present Lessee: Chevron U.S.A. Inc

Description of Land Committed: <u>E/2SE/4NE/4SW/4</u> and <u>E/2SE/4SW/4</u>, insofar and only insofar as said lands cover from

the surface of the earth down to the stratigraphic equivalent of the base of the Bone

Springs formation, Sect 25, Twp. 23S, Rng. 28E, NMPM, Eddy County, NM

Number of Acres: <u>0.390625 acres</u>

Royalty Rate: 1/4

Name and Percent ORRI Owners: N/A

Name and Percent WIOwners: Chevron U.S.A. Inc (81.25%); Marathon Oil Permian LLC (18.75%)

ONLINE version State/Fed/Fee 12 February 2013

Lease Serial No.: Fee Lease Lease Date: April 11, 1990 Lease Term: Three (3) years Lessor: Repps B. Guitar, Jr. Original Lessee: Bird Creek Resources, Inc Present Lessee: Chevron U.S.A. Inc Description of Land Committed: E/2SE/4NE/4SW/4 and E/2SE/4SW/4, insofar and only insofar as said lands cover from the surface of the earth down to the stratigraphic equivalent of the base of the Bone Springs formation, Sect 25, Twp. 23S, Rng. 28E, NMPM, Eddy County, NM Number of Acres: 0.390625 acres Royalty Rate: 1/4 Name and Percent ORRI Owners: N/A Name and Percent WIOwners: Chevron U.S.A. Inc (81.25%); Marathon Oil Permian LLC (18.75%) Lease Serial No.: Fee Lease Lease Date: April 11, 1990 Lease Term: Three (3) years Lessor: John Guitar, III Original Lessee: Bird Creek Resources, Inc Present Lessee: Chevron U.S.A. Inc E/2SE/4NE/4SW/4 and E/2SE/4SW/4, insofar and only insofar as said lands cover from Description of Land Committed: the surface of the earth down to the stratigraphic equivalent of the base of the Bone Springs formation, Sect 25, Twp. 23S, Rng. 28E, NMPM, Eddy County, NM Number of Acres: 1.562500 acres Royalty Rate: 1/4 Name and Percent ORRI Owners: N/A Name and Percent WIOwners: Chevron U.S.A. Inc (81.25%); Marathon Oil Permian LLC (18.75%) Lease Serial No.: Fee Lease Lease Date: April 11, 1990 Lease Term: Three (3) years Lessor: Barbara Lee Backman Original Lessee: <u>Bird Creek Resources, Inc.</u> Chevron U.S.A. Inc Present Lessee:

Description of Land Committed: <u>E/2SE/4NE/4SW/4</u> and E/2SE/4SW/4, insofar and only insofar as said lands cover from

ONLINE version February 2013

the surface of the earth down to the stratigraphic equivalent of the base of the Bone Springs formation, Sect 25, Twp. 23S, Rng. 28E, NMPM, Eddy County, NM

Number of Acres: <u>0.520833 acres</u>

Royalty Rate: 1/4

Name and Percent ORRI Owners: N/A

Name and Percent WIOwners: Chevron U.S.A. Inc (81.25%); Marathon Oil Permian LLC (18.75%)

Lease Serial No.: Fee Lease

Lease Date: April 11, 1990

Lease Term: Three (3) years

Lessor: Ruth Guitar Murchison

Original Lessee: <u>Bird Creek Resources</u>, Inc

Present Lessee: Chevron U.S.A. Inc

Description of Land Committed: <u>E/2SE/4NE/4SW/4</u> and <u>E/2SE/4SW/4</u>, insofar and only insofar as said lands cover from

the surface of the earth down to the stratigraphic equivalent of the base of the Bone

Springs formation, Sect 25, Twp. 23S, Rng. 28E, NMPM, Eddy County, NM

Number of Acres: 0.520833 acres

Royalty Rate: 1/4

Name and Percent ORRI Owners: N/A

Name and Percent WIOwners: Chevron U.S.A. Inc (81.25%); Marathon Oil Permian LLC (18.75%)

Lease Serial No.: Fee Lease

Lease Date: April 11, 1990

Lease Term: Three (3) years

Lessor: Earl Guitar, Jr.

Original Lessee: Bird Creek Resources, Inc

Present Lessee: Chevron U.S.A. Inc

Description of Land Committed: E/2SE/4NE/4SW/4 and E/2SE/4SW/4, insofar and only insofar as said lands cover from

the surface of the earth down to the stratigraphic equivalent of the base of the Bone

Springs formation, Sect 25, Twp. 23S, Rng. 28E, NMPM, Eddy County, NM

Number of Acres: 0.390625 acres

Royalty Rate: 1/4

Name and Percent ORRI Owners: <u>N/A</u>

Name and Percent WIOwners: Chevron U.S.A. Inc (81.25%); Marathon Oil Permian LLC (18.75%)

Lease Serial No.: Fee Lease

ONLINE version State/Fed/Fee 14

Lease Date: April 11, 1990

Lease Term: Three (3) years

Lessor: Earl Guitar

Original Lessee: <u>Bird Creek Resources, Inc</u>

Present Lessee: Chevron U.S.A. Inc

Description of Land Committed: <u>E/2SE/4NE/4SW/4</u> and <u>E/2SE/4SW/4</u>, insofar and only insofar as said lands cover from

the surface of the earth down to the stratigraphic equivalent of the base of the Bone

Springs formation, Sect 25, Twp. 23S, Rng. 28E, NMPM, Eddy County, NM

Number of Acres: 0.781250 acres

Royalty Rate: 1/4

Name and Percent ORRI Owners: N/A

Name and Percent WIOwners: Chevron U.S.A. Inc (81.25%); Marathon Oil Permian LLC (18.75%)

Lease Serial No.: Fee Lease

Lease Date: April 11, 1990

Lease Term: Three (3) years

Lessor: Phillip E. Guitar.

Original Lessee: Bird Creek Resources, Inc

Present Lessee: Chevron U.S.A. Inc

Description of Land Committed: E/2SE/4NE/4SW/4 and E/2SE/4SW/4, insofar and only insofar as said lands cover from

the surface of the earth down to the stratigraphic equivalent of the base of the Bone

Springs formation, Sect 25, Twp. 23S, Rng. 28E, NMPM, Eddy County, NM

Number of Acres: 0.390625 acres

Royalty Rate: 1/4

Name and Percent ORRI Owners: <u>N/A</u>

Name and Percent WIOwners: Chevron U.S.A. Inc (81.25%); Marathon Oil Permian LLC (18.75%)

Lease Serial No.: Fee Lease

Lease Date: April 11, 1990

Lease Term: Three (3) years

Lessor: James Minor Alexander

Original Lessee: <u>Bird Creek Resources</u>, Inc

Present Lessee: Chevron U.S.A. Inc

Description of Land Committed: <u>E/2SE/4NE/4SW/4</u> and <u>E/2SE/4SW/4</u>, insofar and only insofar as said lands cover from

the surface of the earth down to the stratigraphic equivalent of the base of the Bone

Springs formation, Sect 25, Twp. 23S, Rng. 28E, NMPM, Eddy County, NM

ONLINE version February 2013

Number of Acres: 0.520833 acres

Royalty Rate: 1/4

Name and Percent ORRI Owners: N/A

Name and Percent WIOwners: Chevron U.S.A. Inc (81.25%); Marathon Oil Permian LLC (18.75%)

Lease Serial No.: Fee Lease

Lease Date: April 11, 1990

Lease Term: Three (3) years

Lessor: Martha Jane Alexander Rhodes

Original Lessee: <u>Bird Creek Resources, Inc</u>

Present Lessee: Chevron U.S.A. Inc

Description of Land Committed: E/2SE/4NE/4SW/4 and E/2SE/4SW/4, insofar and only insofar as said lands cover from

the surface of the earth down to the stratigraphic equivalent of the base of the Bone

Springs formation, Sect 25, Twp. 23S, Rng. 28E, NMPM, Eddy County, NM

Number of Acres: 0.520833 acres

Royalty Rate: <u>1/4</u>

Name and Percent ORRI Owners: N/A

Name and Percent WIOwners: Chevron U.S.A. Inc (81.25%); Marathon Oil Permian LLC (18.75%)

Lease Serial No.: Fee Lease

Lease Date: April 11, 1990

Lease Term: Three (3) years

Lessor: Laura Woods Gall

Original Lessee: Bird Creek Resources, Inc

Present Lessee: Chevron U.S.A. Inc

Description of Land Committed: E/2SE/4NE/4SW/4 and E/2SE/4SW/4, insofar and only insofar as said lands cover from

the surface of the earth down to the stratigraphic equivalent of the base of the Bone

Springs formation, Sect 25, Twp. 23S, Rng. 28E, NMPM, Eddy County, NM

Number of Acres: 0.520833 acres

Royalty Rate: 1/4

Name and Percent ORRI Owners: <u>N/A</u>

Name and Percent WIOwners: Chevron U.S.A. Inc (81.25%); Marathon Oil Permian LLC (18.75%)

Lease Serial No.: Fee Lease

Lease Date: April 11, 1990

ONLINE version State/Fed/Fee 16
February 2013

Lease Term: Three (3) years

Lessor: Jeri Alexander Lott

Original Lessee: <u>Bird Creek Resources</u>, Inc

Present Lessee: Chevron U.S.A. Inc

Description of Land Committed: E/2SE/4NE/4SW/4 and E/2SE/4SW/4, insofar and only insofar as said lands cover from

the surface of the earth down to the stratigraphic equivalent of the base of the Bone

Springs formation, Sect 25, Twp. 23S, Rng. 28E, NMPM, Eddy County, NM

Number of Acres: 0.520833 acres

Royalty Rate: <u>1/4</u>

Name and Percent ORRI Owners: N/A

Name and Percent WIOwners: Chevron U.S.A. Inc (81.25%); Marathon Oil Permian LLC (18.75%)

Lease Serial No.: Fee Lease

Lease Date: April 11, 1990

Lease Term: Three (3) years

Lessor: Guy P. Witherspoon, III

Original Lessee: Bird Creek Resources, Inc

Present Lessee: Chevron U.S.A. Inc

Description of Land Committed: <u>E/2SE/4NE/4SW/4</u> and <u>E/2SE/4SW/4</u>, insofar and only insofar as said lands cover from

the surface of the earth down to the stratigraphic equivalent of the base of the Bone

Springs formation, Sect 25, Twp. 23S, Rng. 28E, NMPM, Eddy County, NM

Number of Acres: 0.195313 acres

Royalty Rate: 1/4

Name and Percent ORRI Owners: N/A

Name and Percent WIOwners: Chevron U.S.A. Inc (81.25%); Marathon Oil Permian LLC (18.75%)

Lease Serial No.: Fee Lease

Lease Date: April 11, 1990

Lease Term: Three (3) years

Lessor: Estate of Mary Guitar Polk

Original Lessee: <u>Bird Creek Resources</u>, Inc

Present Lessee: Chevron U.S.A. Inc

Description of Land Committed: E/2SE/4NE/4SW/4 and E/2SE/4SW/4, insofar and only insofar as said lands cover from

the surface of the earth down to the stratigraphic equivalent of the base of the Bone

Springs formation, Sect 25, Twp. 23S, Rng. 28E, NMPM, Eddy County, NM

Number of Acres: 1.5625 acres

Royalty Rate: 1/4

ONLINE version State/Fed/Fee 17 February 2013

Name and Percent ORRI Owners: N/A

Name and Percent WIOwners: Chevron U.S.A. Inc (81.25%); Marathon Oil Permian LLC (18.75%)

Lease Serial No.: Fee Lease

Lease Date: April 11, 1990

Lease Term: Three (3) years

Lessor: <u>Laura Jean Hofer</u>

Original Lessee: Bird Creek Resources, Inc

Present Lessee: Chevron U.S.A. Inc

Description of Land Committed: E/2SE/4NE/4SW/4 and E/2SE/4SW/4, insofar and only insofar as said lands cover from

the surface of the earth down to the stratigraphic equivalent of the base of the Bone

Springs formation, Sect 25, Twp. 23S, Rng. 28E, NMPM, Eddy County, NM

Number of Acres: 0.520833 acres

Royalty Rate: 1/4

Name and Percent ORRI Owners: <u>N/A</u>

Name and Percent WIOwners: Chevron U.S.A. Inc (81.25%); Marathon Oil Permian LLC (18.75%)

Lease Serial No.: Fee Lease

Lease Date: April 11, 1990

Lease Term: Three (3) years

Lessor: Dennis Woods, Jr.

Original Lessee: <u>Bird Creek Resources</u>, Inc

Present Lessee: Chevron U.S.A. Inc

Description of Land Committed: E/2SE/4NE/4SW/4 and E/2SE/4SW/4, insofar and only insofar as said lands cover from

the surface of the earth down to the stratigraphic equivalent of the base of the Bone

Springs formation, Sect 25, Twp. 23S, Rng. 28E, NMPM, Eddy County, NM

Number of Acres: <u>0.520833 acres</u>

Royalty Rate: 1/4

Name and Percent ORRI Owners: N/A

Name and Percent WIOwners: Chevron U.S.A. Inc (81.25%); Marathon Oil Permian LLC (18.75%)

Lease Serial No.: Fee Lease

Lease Date: April 11, 1990

Lease Term: Three (3) years

Lessor: <u>Pressley H. Guitar</u>

Original Lessee: Bird Creek Resources, Inc

ONLINE version February 2013

Present Lessee: Chevron U.S.A. Inc

Description of Land Committed: <u>E/2SE/4NE/4SW/4</u> and <u>E/2SE/4SW/4</u>, insofar and only insofar as said lands cover from

the surface of the earth down to the stratigraphic equivalent of the base of the Bone

Springs formation, Sect 25, Twp. 23S, Rng. 28E, NMPM, Eddy County, NM

Number of Acres: 0.390625 acres

Royalty Rate: 1/4

Name and Percent ORRI Owners: N/A

Name and Percent WIOwners: Chevron U.S.A. Inc (81.25%); Marathon Oil Permian LLC (18.75%)

Lease Serial No.: Fee Lease

Lease Date: April 11, 1990

Lease Term: Three (3) years

Lessor: John Guitar Witherspoon, Jr. Trust

Original Lessee: <u>Bird Creek Resources</u>, Inc

Present Lessee: <u>Chevron U.S.A. Inc</u>

Description of Land Committed: <u>E/2SE/4NE/4SW/4</u> and <u>E/2SE/4SW/4</u>, insofar and only insofar as said lands cover from

the surface of the earth down to the stratigraphic equivalent of the base of the Bone

Springs formation, Sect 25, Twp. 23S, Rng. 28E, NMPM, Eddy County, NM

Number of Acres: 0.195313 acres

Royalty Rate: 1/4

Name and Percent ORRI Owners: N/A

Name and Percent WIOwners: Chevron U.S.A. Inc (81.25%); Marathon Oil Permian LLC (18.75%)

Lease Serial No.: Fee Lease

Lease Date: April 11, 1990

Lease Term: Three (3) years

Lessor: Whitten Guitar Witherspoon Trust

Original Lessee: Bird Creek Resources, Inc

Present Lessee: Chevron U.S.A. Inc

Description of Land Committed: E/2SE/4NE/4SW/4 and E/2SE/4SW/4, insofar and only insofar as said lands cover from

the surface of the earth down to the stratigraphic equivalent of the base of the Bone

Springs formation, Sect 25, Twp. 23S, Rng. 28E, NMPM, Eddy County, NM

Number of Acres: 0.195313 acres

Royalty Rate: 1/4

Name and Percent ORRI Owners: N/A

Name and Percent WIOwners: Chevron U.S.A. Inc (81.25%); Marathon Oil Permian LLC (18.75%)

ONLINE version February 2013

Lease Serial No.: Fee Lease

Lease Date: April 11, 1990

Lease Term: Three (3) years

Lessor: <u>Brett Guitar Witherspoon Trust</u>

Original Lessee: Bird Creek Resources, Inc

Present Lessee: Chevron U.S.A. Inc

Description of Land Committed: <u>E/2SE/4NE/4SW/4</u> and <u>E/2SE/4SW/4</u>, insofar and only insofar as said lands cover from

the surface of the earth down to the stratigraphic equivalent of the base of the Bone

Springs formation, Sect 25, Twp. 23S, Rng. 28E, NMPM, Eddy County, NM

Number of Acres: 0.195313 acres

Royalty Rate: 1/4

Name and Percent ORRI Owners: <u>N/A</u>

Name and Percent WIOwners: Chevron U.S.A. Inc (81.25%); Marathon Oil Permian LLC (18.75%)

Lease Serial No.: Fee Lease

Lease Date: April 11, 1990

Lease Term: Three (3) years

Lessor: Wende Guitar Witherspoon Trust

Original Lessee: Bird Creek Resources, Inc

Present Lessee: Chevron U.S.A. Inc

Description of Land Committed: <u>E/2SE/4NE/4SW/4</u> and <u>E/2SE/4SW/4</u>, insofar and only insofar as said lands cover from

the surface of the earth down to the stratigraphic equivalent of the base of the Bone

Springs formation, Sect 25, Twp. 23S, Rng. 28E, NMPM, Eddy County, NM

Number of Acres: <u>0.195313 acres</u>

Royalty Rate: 1/4

Name and Percent ORRI Owners: N/A

Name and Percent WI Owners: Chevron U.S.A. Inc (81.25%); Marathon Oil Permian LLC (18.75%)

Lease Serial No.: Fee Lease

Lease Date: April 11, 1990

Lease Term: Three (3) years

Lessor: Pardue Farms

Original Lessee: Bird Creek Resources, Inc

Present Lessee: Chevron U.S.A. Inc

Description of Land Committed: <u>E/2SE/4NE/4SW/4</u> and <u>E/2SE/4SW/4</u>, insofar and only insofar as said lands cover all

depths below the stratigraphic equivalent of the base of the Bone Springs formation, Sect

ONLINE version February 2013

25, Twp. 23S, Rng. 28E, NMPM, Eddy County, NM

Number of Acres: <u>0.000000 acres</u>

Royalty Rate: <u>1/4</u>

Name and Percent ORRI Owners: N/A

Name and Percent WIOwners: Chevron U.S.A. Inc (81.25%); Marathon Oil Permian LLC (18.75%)

Lease Serial No.: Fee Lease

Lease Date: April 11, 1990

Lease Term: Three (3) years

Lessor: Gayle Nevill Trust and Virginia Nevill Trust

Original Lessee: Bird Creek Resources, Inc

Present Lessee: Chevron U.S.A. Inc

Description of Land Committed: <u>E/2SE/4NE/4SW/4</u> and <u>E/2SE/4SW/4</u>, insofar and only insofar as said lands cover all

depths below the stratigraphic equivalent of the base of the Bone Springs formation, Sect

25, Twp. 23S, Rng. 28E, Twp. 23S, Rng. 28E, NMPM, Eddy County, NM

Number of Acres: 0.000000 acres

Royalty Rate: 1/4

Name and Percent ORRI Owners: N/A

Name and Percent WIOwners: Chevron U.S.A. Inc (81.25%); Marathon Oil Permian LLC (18.75%)

Lease Serial No.: Fee Lease

Lease Date: April 11, 1990

Lease Term: Three (3) years

Lessor: Jack G. Woods

Original Lessee: Bird Creek Resources, Inc

Present Lessee: Chevron U.S.A. Inc

Description of Land Committed: <u>E/2SE/4NE/4SW/4 and E/2SE/4SW/4</u>, insofar and only insofar as said lands cover all

depths below the stratigraphic equivalent of the base of the Bone Springs formation, Sect

25, Twp. 23S, Rng. 28E, Twp. 23S, Rng. 28E, NMPM, Eddy County, NM

Number of Acres: <u>0.000000</u> acres

Royalty Rate: 1/4

Name and Percent ORRI Owners: N/A

Name and Percent WIOwners: Chevron U.S.A. Inc (81.25%); Marathon Oil Permian LLC (18.75%)

ONLINE version State/Fed/Fee 21 February 2013

Lease Serial No.: Fee Lease

Lease Date: April 11, 1990

Lease Term: Three (3) years

Lessor: Jan Witherspoon Carsey

Original Lessee: Bird Creek Resources, Inc

Present Lessee: <u>Chevron U.S.A. Inc</u>

Description of Land Committed: E/2SE/4NE/4SW/4 and E/2SE/4SW/4, insofar and only insofar as said lands cover all

depths below the stratigraphic equivalent of the base of the Bone Springs formation, Sect

25, Twp. 23S, Rng. 28E, Twp. 23S, Rng. 28E, NMPM, Eddy County, NM

Number of Acres: 0.000000 acres

Royalty Rate: 1/4

Name and Percent ORRI Owners: <u>N/A</u>

Name and Percent WIOwners: Chevron U.S.A. Inc (81.25%); Marathon Oil Permian LLC (18.75%)

Lease Serial No.: Fee Lease

Lease Date: April 11, 1990

Lease Term: Three (3) years

Lessor: Marilyn J. G. Galusha

Original Lessee: Bird Creek Resources, Inc

Present Lessee: Chevron U.S.A. Inc

Description of Land Committed: E/2SE/4NE/4SW/4 and E/2SE/4SW/4, insofar and only insofar as said lands cover all

depths below the stratigraphic equivalent of the base of the Bone Springs formation, Sect

25, Twp. 23S, Rng. 28E, Twp. 23S, Rng. 28E, NMPM, Eddy County, NM

Number of Acres: 0.000000 acres

Royalty Rate: 1/4

Name and Percent ORRI Owners: N/A

Name and Percent WIOwners: Chevron U.S.A. Inc (81.25%); Marathon Oil Permian LLC (18.75%)

Lease Serial No.: Fee Lease

Lease Date: April 11, 1990

Lease Term: Three (3) years

Lessor: Leslie D. Guitar

Original Lessee: <u>Bird Creek Resources, Inc</u>

Present Lessee: Chevron U.S.A. Inc

ONLINE version State/Fed/Fee

February 2013

Description of Land Committed: E/2SE/4NE/4SW/4 and E/2SE/4SW/4, insofar and only insofar as said lands cover all

depths below the stratigraphic equivalent of the base of the Bone Springs formation, Sect

25, Twp. 23S, Rng. 28E, Twp. 23S, Rng. 28E, NMPM, Eddy County, NM

Number of Acres: <u>0.000000</u> acres

Royalty Rate: <u>1/4</u>

Name and Percent ORRI Owners: N/A

Name and Percent WIOwners: Chevron U.S.A. Inc (81.25%); Marathon Oil Permian LLC (18.75%)

Lease Serial No.: Fee Lease

Lease Date: April 11, 1990

Lease Term: Three (3) years

Lessor: Repps B. Guitar, Jr.

Original Lessee: Bird Creek Resources, Inc

Present Lessee: Chevron U.S.A. Inc

Description of Land Committed: <u>E/2SE/4NE/4SW/4</u> and <u>E/2SE/4SW/4</u>, insofar and only insofar as said lands cover all

depths below the stratigraphic equivalent of the base of the Bone Springs formation, Sect

25, Twp. 23S, Rng. 28E, Twp. 23S, Rng. 28E, NMPM, Eddy County, NM

Number of Acres: <u>0.000000</u> acres

Royalty Rate: <u>1/4</u>

Name and Percent ORRI Owners: N/A

Name and Percent WIOwners: Chevron U.S.A. Inc (81.25%); Marathon Oil Permian LLC (18.75%)

Lease Serial No.: Fee Lease

Lease Date: April 11, 1990

Lease Term: Three (3) years

Lessor: John Guitar, III

Original Lessee: Bird Creek Resources, Inc

Present Lessee: Chevron U.S.A. Inc

Description of Land Committed: <u>E/2SE/4NE/4SW/4</u> and <u>E/2SE/4SW/4</u>, insofar and only insofar as said lands cover all

depths below the stratigraphic equivalent of the base of the Bone Springs formation, Sect

25, Twp. 23S, Rng. 28E, Twp. 23S, Rng. 28E, NMPM, Eddy County, NM

Number of Acres: 0.000000 acres

Royalty Rate: 1/4

Name and Percent ORRI Owners: N/A

Name and Percent WIOwners: Chevron U.S.A. Inc (81.25%); Marathon Oil Permian LLC (18.75%)

ONLINE version February 2013

Lease Serial No.: Fee Lease

Lease Date: April 11, 1990

Lease Term: Three (3) years

Lessor: Barbara Lee Backman

Original Lessee: Bird Creek Resources, Inc

Present Lessee: <u>Chevron U.S.A. Inc</u>

Description of Land Committed: <u>E/2SE/4NE/4SW/4</u> and E/2SE/4SW/4, insofar and only insofar as said lands cover all

depths below the stratigraphic equivalent of the base of the Bone Springs formation, Sect

25, Twp. 23S, Rng. 28E, Twp. 23S, Rng. 28E, NMPM, Eddy County, NM

Number of Acres: <u>0.000000 acres</u>

Royalty Rate: 1/4

Name and Percent ORRI Owners: N/A

Name and Percent WIOwners: Chevron U.S.A. Inc (81.25%); Marathon Oil Permian LLC (18.75%)

Lease Serial No.: Fee Lease

Lease Date: April 11, 1990

Lease Term: Three (3) years

Lessor: Ruth Guitar Murchison

Original Lessee: Bird Creek Resources, Inc

Present Lessee: Chevron U.S.A. Inc

Description of Land Committed: E/2SE/4NE/4SW/4 and E/2SE/4SW/4, insofar and only insofar as said lands cover all

depths below the stratigraphic equivalent of the base of the Bone Springs formation, Sect

25, Twp. 23S, Rng. 28E, Twp. 23S, Rng. 28E, NMPM, Eddy County, NM

Number of Acres: <u>0.000000 acres</u>

Royalty Rate: 1/4

Name and Percent ORRI Owners: N/A

Name and Percent WIOwners: Chevron U.S.A. Inc (81.25%); Marathon Oil Permian LLC (18.75%)

Lease Serial No.: <u>Fee Lease</u>

Lease Date: April 11, 1990

Lease Term: Three (3) years

Lessor: Earl Guitar, Jr.

Original Lessee: <u>Bird Creek Resources, Inc</u>

Present Lessee: Chevron U.S.A. Inc

ONLINE version February 2013

Description of Land Committed: <u>E/2SE/4NE/4SW/4</u> and <u>E/2SE/4SW/4</u>, insofar and only insofar as said lands cover all

depths below the stratigraphic equivalent of the base of the Bone Springs formation, Sect

25, Twp. 23S, Rng. 28E, Twp. 23S, Rng. 28E, NMPM, Eddy County, NM

Number of Acres: 0.000000 acres

Royalty Rate: 1/4

Name and Percent ORRI Owners: N/A

Name and Percent WIOwners: Chevron U.S.A. Inc (81.25%); Marathon Oil Permian LLC (18.75%)

Lease Serial No.: Fee Lease

Lease Date: April 11, 1990

Lease Term: Three (3) years

Lessor: <u>Earl Guitar</u>

Original Lessee: <u>Bird Creek Resources</u>, Inc

Present Lessee: Chevron U.S.A. Inc

depths below the stratigraphic equivalent of the base of the Bone Springs formation, Sect

25, Twp. 23S, Rng. 28E, Twp. 23S, Rng. 28E, NMPM, Eddy County, NM

Number of Acres: <u>0.000000 acres</u>

Royalty Rate: 1/4

Name and Percent ORRI Owners: N/A

Name and Percent WIOwners: Chevron U.S.A. Inc (81.25%); Marathon Oil Permian LLC (18.75%)

Lease Serial No.: Fee Lease

Lease Date: April 11, 1990

Lease Term: Three (3) years

Lessor: Phillip E. Guitar.

Original Lessee: <u>Bird Creek Resources</u>, Inc

Present Lessee: Chevron U.S.A. Inc

Description of Land Committed: E/2SE/4NE/4SW/4 and E/2SE/4SW/4, insofar and only insofar as said lands cover all

depths below the stratigraphic equivalent of the base of the Bone Springs formation, Sect

25, Twp. 23S, Rng. 28E, Twp. 23S, Rng. 28E, NMPM, Eddy County, NM

Number of Acres: <u>0.000000 acres</u>

Royalty Rate: 1/4

Name and Percent ORRI Owners: N/A

Name and Percent WIOwners: Chevron U.S.A. Inc (81.25%); Marathon Oil Permian LLC (18.75%)

ONLINE version February 2013

Lease Serial No.: Fee Lease

Lease Date: April 11, 1990

Lease Term: Three (3) years

Lessor: <u>James Minor Alexander</u>

Original Lessee: <u>Bird Creek Resources, Inc</u>

Present Lessee: Chevron U.S.A. Inc

Description of Land Committed: <u>E/2SE/4NE/4SW/4</u> and <u>E/2SE/4SW/4</u>, insofar and only insofar as said lands cover all

depths below the stratigraphic equivalent of the base of the Bone Springs formation, Sect

25, Twp. 23S, Rng. 28E, Twp. 23S, Rng. 28E, NMPM, Eddy County, NM

Number of Acres: <u>0.000000</u> acres

Royalty Rate: 1/4

Name and Percent ORRI Owners: N/A

Name and Percent WIOwners: Chevron U.S.A. Inc (81.25%); Marathon Oil Permian LLC (18.75%)

Lease Serial No.: Fee Lease

Lease Date: April 11, 1990

Lease Term: Three (3) years

Lessor: Martha Jane Alexander Rhodes

Original Lessee: Bird Creek Resources, Inc

Present Lessee: Chevron U.S.A. Inc

Description of Land Committed: <u>E/2SE/4NE/4SW/4 and E/2SE/4SW/4, insofar and only insofar as said lands cover all</u>

depths below the stratigraphic equivalent of the base of the Bone Springs formation, Sect

25, Twp. 23S, Rng. 28E, Twp. 23S, Rng. 28E, NMPM, Eddy County, NM

Number of Acres: <u>0.000000 acres</u>

Royalty Rate: 1/4

Name and Percent ORRI Owners: N/A

Name and Percent WIOwners: Chevron U.S.A. Inc (81.25%); Marathon Oil Permian LLC (18.75%)

Lease Serial No.: Fee Lease

Lease Date: April 11, 1990

Lease Term: Three (3) years

Lessor: <u>Laura Woods Gall</u>

Original Lessee: Bird Creek Resources, Inc

Present Lessee: Chevron U.S.A. Inc

ONLINE version February 2013

2

Description of Land Committed: <u>E/2SE/4NE/4SW/4</u> and <u>E/2SE/4SW/4</u>, insofar and only insofar as said lands cover all

depths below the stratigraphic equivalent of the base of the Bone Springs formation, Sect

25, Twp. 23S, Rng. 28E, Twp. 23S, Rng. 28E, NMPM, Eddy County, NM

Number of Acres: 0.000000 acres

Royalty Rate: <u>1/4</u>

Name and Percent ORRI Owners: N/A

Name and Percent WIOwners: Chevron U.S.A. Inc (81.25%); Marathon Oil Permian LLC (18.75%)

Lease Serial No.: Fee Lease

Lease Date: April 11, 1990

Lease Term: Three (3) years

Lessor: Jeri Alexander Lott

Original Lessee: <u>Bird Creek Resources, Inc</u>

Present Lessee: Chevron U.S.A. Inc

Description of Land Committed: <u>E/2SE/4NE/4SW/4</u> and E/2SE/4SW/4, insofar and only insofar as said lands cover all

depths below the stratigraphic equivalent of the base of the Bone Springs formation, Sect

25, Twp. 23S, Rng. 28E, Twp. 23S, Rng. 28E, NMPM, Eddy County, NM

Number of Acres: 0.000000 acres

Royalty Rate: 1/4

Name and Percent ORRI Owners: N/A

Name and Percent WIOwners: Chevron U.S.A. Inc (81.25%); Marathon Oil Permian LLC (18.75%)

Lease Serial No.: Fee Lease

Lease Date: April 11, 1990

Lease Term: Three (3) years

Lessor: Guy P. Witherspoon, III

Original Lessee: Bird Creek Resources, Inc

Present Lessee: Chevron U.S.A. Inc

Description of Land Committed: E/2SE/4NE/4SW/4 and E/2SE/4SW/4, insofar and only insofar as said lands cover all

depths below the stratigraphic equivalent of the base of the Bone Springs formation, Sect

25, Twp. 23S, Rng. 28E, Twp. 23S, Rng. 28E, NMPM, Eddy County, NM

Number of Acres: <u>0.000000 acres</u>

Royalty Rate: <u>1/4</u>

Name and Percent ORRI Owners: N/A

Name and Percent WIOwners: Chevron U.S.A. Inc (81.25%); Marathon Oil Permian LLC (18.75%)

ONLINE version State/Fed/Fee
February 2013

Lease Serial No.: Fee Lease

Lease Date: April 11, 1990

Lease Term: Three (3) years

Lessor: Estate of Mary Guitar Polk

Original Lessee: <u>Bird Creek Resources, Inc</u>

Present Lessee: Chevron U.S.A. Inc

Description of Land Committed: E/2SE/4NE/4SW/4 and E/2SE/4SW/4, insofar and only insofar as said lands cover all

depths below the stratigraphic equivalent of the base of the Bone Springs formation, Sect

25, Twp. 23S, Rng. 28E, Twp. 23S, Rng. 28E, NMPM, Eddy County, NM

Number of Acres: 0.000000 acres

Royalty Rate: <u>1/4</u>

Name and Percent ORRI Owners: N/A

Name and Percent WIOwners: Chevron U.S.A. Inc (81.25%); Marathon Oil Permian LLC (18.75%)

Lease Serial No.: Fee Lease

Lease Date: April 11, 1990

Lease Term: Three (3) years

Lessor: <u>Laura Jean Hofer</u>

Original Lessee: Bird Creek Resources, Inc

Present Lessee: Chevron U.S.A. Inc

Description of Land Committed: <u>E/2SE/4NE/4SW/4</u> and E/2SE/4SW/4, insofar and only insofar as said lands cover all

depths below the stratigraphic equivalent of the base of the Bone Springs formation, Sect

25, Twp. 23S, Rng. 28E, Twp. 23S, Rng. 28E, NMPM, Eddy County, NM

Number of Acres: 0.000000 acres

Royalty Rate: 1/4

Name and Percent ORRI Owners: N/A

Name and Percent WIOwners: Chevron U.S.A. Inc (81.25%); Marathon Oil Permian LLC (18.75%)

Lease Serial No.: Fee Lease

Lease Date: April 11, 1990

Lease Term: Three (3) years

Lessor: Dennis Woods, Jr.

Original Lessee: Bird Creek Resources, Inc

Present Lessee: Chevron U.S.A. Inc

Description of Land Committed: E/2SE/4NE/4SW/4 and E/2SE/4SW/4, insofar and only insofar as said lands cover all

depths below the stratigraphic equivalent of the base of the Bone Springs formation, Sect

25, Twp. 23S, Rng. 28E, Twp. 23S, Rng. 28E, NMPM, Eddy County, NM

ONLINE version February 2013

Number of Acres: 0.000000 acres

Royalty Rate: 1/4

Name and Percent ORRI Owners: N/A

Name and Percent WIOwners: Chevron U.S.A. Inc (81.25%); Marathon Oil Permian LLC (18.75%)

Lease Serial No.: Fee Lease

Lease Date: April 11, 1990

Lease Term: Three (3) years

Lessor: Pressley H. Guitar

Original Lessee: <u>Bird Creek Resources</u>, Inc

Present Lessee: Chevron U.S.A. Inc

Description of Land Committed: E/2SE/4NE/4SW/4 and E/2SE/4SW/4, insofar and only insofar as said lands cover all

depths below the stratigraphic equivalent of the base of the Bone Springs formation, Sect

25, Twp. 23S, Rng. 28E, Twp. 23S, Rng. 28E, NMPM, Eddy County, NM

Number of Acres: 0.000000 acres

Royalty Rate: 1/4

Name and Percent ORRI Owners: N/A

Name and Percent WIOwners: Chevron U.S.A. Inc (81.25%); Marathon Oil Permian LLC (18.75%)

Lease Serial No.: Fee Lease

Lease Date: April 11, 1990

Lease Term: Three (3) years

Lessor: John Guitar Witherspoon, Jr. Trust

Original Lessee: Bird Creek Resources, Inc

Present Lessee: Chevron U.S.A. Inc

Description of Land Committed: E/2SE/4NE/4SW/4 and E/2SE/4SW/4, insofar and only insofar as said lands cover all

depths below the stratigraphic equivalent of the base of the Bone Springs formation, Sect

25, Twp. 23S, Rng. 28E, Twp. 23S, Rng. 28E, NMPM, Eddy County, NM

Number of Acres: 0.000000 acres

Royalty Rate: 1/4

Name and Percent ORRI Owners: N/A

Name and Percent WIOwners: Chevron U.S.A. Inc (81.25%); Marathon Oil Permian LLC (18.75%)

Lease Serial No.: Fee Lease

Lease Date: April 11, 1990

ONLINE version State/Fed/Fee 25 February 2013

Lease Term: Three (3) years

Lessor: Whitten Guitar Witherspoon Trust

Original Lessee: Bird Creek Resources, Inc

Present Lessee: Chevron U.S.A. Inc

Description of Land Committed: <u>E/2SE/4NE/4SW/4</u> and <u>E/2SE/4SW/4</u>, insofar and only insofar as said lands cover all

depths below the stratigraphic equivalent of the base of the Bone Springs formation, Sect

25, Twp. 23S, Rng. 28E, Twp. 23S, Rng. 28E, NMPM, Eddy County, NM

Number of Acres: 0.000000 acres

Royalty Rate: <u>1/4</u>

Name and Percent ORRI Owners: N/A

Name and Percent WIOwners: Chevron U.S.A. Inc (81.25%); Marathon Oil Permian LLC (18.75%)

Lease Serial No.: Fee Lease

Lease Date: April 11, 1990

Lease Term: Three (3) years

Lessor: <u>Brett Guitar Witherspoon Trust</u>

Original Lessee: Bird Creek Resources, Inc

Present Lessee: Chevron U.S.A. Inc

Description of Land Committed: <u>E/2SE/4NE/4SW/4</u> and <u>E/2SE/4SW/4</u>, insofar and only insofar as said lands cover all

depths below the stratigraphic equivalent of the base of the Bone Springs formation, Sect

25, Twp. 23S, Rng. 28E, Twp. 23S, Rng. 28E, NMPM, Eddy County, NM

Number of Acres: <u>0.000000 acres</u>

Royalty Rate: 1/4

Name and Percent ORRI Owners: N/A

Name and Percent WIOwners: Chevron U.S.A. Inc (81.25%); Marathon Oil Permian LLC (18.75%)

Lease Serial No.: Fee Lease

Lease Date: April 11, 1990

Lease Term: Three (3) years

Lessor: Wende Guitar Witherspoon Trust

Original Lessee: Bird Creek Resources, Inc

Present Lessee: Chevron U.S.A. Inc

Description of Land Committed: E/2SE/4NE/4SW/4 and E/2SE/4SW/4, insofar and only insofar as said lands cover all

depths below the stratigraphic equivalent of the base of the Bone Springs formation, Sect

25, Twp. 23S, Rng. 28E, Twp. 23S, Rng. 28E, NMPM, Eddy County, NM

Number of Acres: 0.000000 acres

Royalty Rate: 1/4

ONLINE version State/Fed/Fee 3(February 2013

Name and Percent ORRI Owners: <u>N/A</u>

Name and Percent WIOwners: Chevron U.S.A. Inc (81.25%); Marathon Oil Permian LLC (18.75%)

TRACT NO. 4

Lease Serial No.: Fee Lease

Lease Date: August 10, 1978

Lease Term: One (1) year

Lessor: Addie Swearingen

Original Lessee: <u>James H. Isbell</u>

Present Lessee: Chevron U.S.A. Inc.

Description of Land Committed: SE/4SE/4NW/4, Sect 25, Twp. 23S, Rng. 28E, NMPM, Eddy County, NM

Number of Acres: <u>5.000000</u> acres

Royalty Rate: 1/4

Name and Percent ORRI Owners: N/A

Name and Percent WIOwners: Chevron U.S.A. Inc. (50%); Linda Cowden Isbell (25%); James H. Isbell (25%)

Lease Serial No.: Fee Lease

Lease Date: August 17, 1978

Lease Term: One (1) year

Lessor: Rita J. Evert Trust

Original Lessee: Robert B. Coleman

Present Lessee: Chevron U.S.A. Inc.

Description of Land Committed: SE/4SE/4NW/4, Sect 25, Twp. 23S, Rng. 28E, NMPM, Eddy County, NM

Number of Acres: <u>0.104167 acres</u>

Royalty Rate: 1/4

Name and Percent ORRI Owners: N/A

Name and Percent WIOwners: Chevron U.S.A. Inc. (50%); Linda Cowden Isbell (25%); James H. Isbell (25%)

Lease Serial No.: Fee Lease

Lease Date: August 17, 1978

Lease Term: One (1) year

Lessor: <u>James A. Collier</u>

Original Lessee: Robert B. Coleman

Present Lessee: Chevron U.S.A. Inc.

Description of Land Committed: SE/4SE/4NW/4, Sect 25, Twp. 23S, Rng. 28E, NMPM, Eddy County, NM

Number of Acres: 0.125000 acres

ONLINE version State/Fed/Fee 31

Royalty Rate: 1/4

Name and Percent ORRI Owners: N/A

Name and Percent WIOwners: Chevron U.S.A. Inc. (50%); Linda Cowden Isbell (25%); James H. Isbell (25%)

Lease Serial No.: Fee Lease

Lease Date: August 17, 1978

Lease Term: One (1) year

Lessor: Ruby Rogers

Original Lessee: Robert B. Coleman

Present Lessee: Chevron U.S.A. Inc.

Description of Land Committed: SE/4SE/4NW/4, Sect 25, Twp. 23S, Rng. 28E, NMPM, Eddy County, NM

Number of Acres: 0.156250 acres

Royalty Rate: 1/4

Name and Percent ORRI Owners: N/A

Name and Percent WIOwners: <u>Chevron U.S.A. Inc. (50%); Linda Cowden Isbell (25%); James H. Isbell (25%)</u>

Lease Serial No.: Fee Lease

Lease Date: August 17, 1978

Lease Term: One (1) year

Lessor: Louise M. Richardson

Original Lessee: Robert B. Coleman

Present Lessee: Chevron U.S.A. Inc.

Description of Land Committed: SE/4SE/4NW/4, Sect 25, Twp. 23S, Rng. 28E, NMPM, Eddy County, NM

Number of Acres: 0.156250 acres

Royalty Rate: 1/4

Name and Percent ORRI Owners: N/A

Name and Percent WIOwners: Chevron U.S.A. Inc. (50%); Linda Cowden Isbell (25%); James H. Isbell (25%)

Lease Serial No.: Fee Lease

Lease Date: August 22, 1978

Lease Term: One (1) year

Lessor: Homer Swearingen

Original Lessee: Amoco Production Company

Present Lessee: <u>Chevron U.S.A. Inc.</u>

Description of Land Committed: SE/4SE/4NW/4, Sect 25, Twp. 23S, Rng. 28E, NMPM, Eddy County, NM

ONLINE version February 2013

State/Fed/Fee

32

Number of Acres: <u>0.468750 acres</u>

Royalty Rate: 3/16

Name and Percent ORRI Owners: <u>N/A</u>

Name and Percent WIOwners: <u>Chevron U.S.A. Inc. - 100%</u>

Lease Serial No.: Fee Lease

Lease Date: August 22, 1978

Lease Term: One (1) year

Lessor: Marion L. Swearingen and Lenora Swearingen

Original Lessee: Amoco Production Company

Present Lessee: Chevron U.S.A. Inc.

Description of Land Committed: SE/4SE/4NW/4, Sect 25, Twp. 23S, Rng. 28E, NMPM, Eddy County, NM

Number of Acres: <u>0.1563250 acres</u>

Royalty Rate: 3/16

Name and Percent ORRI Owners: N/A

Name and Percent WIOwners: <u>Chevron U.S.A. Inc. - 100%</u>

Lease Serial No.: Fee Lease

Lease Date: August 22, 1978

Lease Term: One (1) year

Lessor: Pauline R. Swearingen

Original Lessee: Amoco Production Company

Present Lessee: Chevron U.S.A. Inc.

Description of Land Committed: SE/4SE/4NW/4, Sect 25, Twp. 23S, Rng. 28E, NMPM, Eddy County, NM

Number of Acres: 0.1563250 acres

Royalty Rate: 3/16

Name and Percent ORRI Owners: N/A

Name and Percent WIOwners: <u>Chevron U.S.A. Inc. - 100%</u>

Lease Serial No.: Fee Lease

Lease Date: August 22, 1978

Lease Term: One (1) year

Lessor: Ernest L. Redford and Fern Redford, husband and wife

Original Lessee: Amoco Production Company

Present Lessee: Chevron U.S.A. Inc.

Description of Land Committed: SE/4SE/4NW/4, Sect 25, Twp. 23S, Rng. 28E, NMPM, Eddy County, NM

ONLINE version February 2013

State/Fed/Fee

33

Number of Acres: <u>0.156250 acres</u>

Royalty Rate: 3/16

Name and Percent ORRI Owners: N/A

Name and Percent WIOwners: <u>Chevron U.S.A. Inc. - 100%</u>

Lease Serial No.: Fee Lease

Lease Date: August 22, 1978

Lease Term: One (1) year

Lessor: <u>Vera Hadsell</u>

Original Lessee: Amoco Production Company

Present Lessee: Chevron U.S.A. Inc.

Description of Land Committed: <u>SE/4SE/4NW/4, Sect 25, Twp. 23S, Rng. 28E, NMPM, Eddy County, NM</u>

Number of Acres: <u>0.104167 acres</u>

Royalty Rate: 3/16

Name and Percent ORRI Owners: N/A

Name and Percent WIOwners: <u>Chevron U.S.A. Inc. (100%)</u>

Lease Serial No.: Fee Lease

Lease Date: August 22, 1978

Lease Term: One (1) year

Lessor: <u>Elizabeth Major and John Major, wife and husband</u>

Original Lessee: Amoco Production Company

Present Lessee: Chevron U.S.A. Inc.

Description of Land Committed: <u>SE/4SE/4NW/4, Sect 25, Twp. 23S, Rng. 28E, NMPM, Eddy County, NM</u>

Number of Acres: 0.125000 acres

Royalty Rate: 3/16

Name and Percent ORRI Owners: N/A

Name and Percent WIOwners: <u>Chevron U.S.A. Inc. - 100%</u>

Lease Serial No.: Fee Lease

Lease Date: August 22, 1978

Lease Term: One (1) year

Lessor: Birdie F. Coryell

Original Lessee: Amoco Production Company

Present Lessee: Chevron U.S.A. Inc.

Description of Land Committed: SE/4SE/4NW/4, Sect 25, Twp. 23S, Rng. 28E, NMPM, Eddy County, NM

ONLINE version February 2013

Number of Acres: <u>0.125000 acres</u>

Royalty Rate: 3/16

Name and Percent ORRI Owners: <u>N/A</u>

Name and Percent WIOwners: <u>Chevron U.S.A. Inc. - 100%</u>

Lease Serial No.: Fee Lease

Lease Date: August 22, 1978

Lease Term: One (1) year

Lessor: Charline Watson and Harry A. Watson, wife and husband

Original Lessee: Amoco Production Company

Present Lessee: Chevron U.S.A. Inc.

Description of Land Committed: SE/4SE/4NW/4, Sect 25, Twp. 23S, Rng. 28E, NMPM, Eddy County, NM

Number of Acres: <u>0.208333 acres</u>

Royalty Rate: 3/16

Name and Percent ORRI Owners: N/A

Name and Percent WIOwners: <u>Chevron U.S.A. Inc. - 100%</u>

Lease Serial No.: Fee Lease

Lease Date: November 22, 1991

Lease Term: Five (5) years from January 8, 1992

Lessor: Anna Pauline Swearingen

Original Lessee: B. Craig Duke

Present Lessee:

Description of Land Committed: SE/4SE/4NW/4, Sect 25, Twp. 23S, Rng. 28E, NMPM, Eddy County, NM

Number of Acres: 0.104167 acres

Royalty Rate: <u>1/6</u>

Name and Percent ORRI Owners: N/A

Name and Percent WIOwners: B. Craig Duke - 100%

Lease Serial No.: Fee Lease

Lease Date: December 4, 1991

Lease Term: Five (5) years from January 8, 1992

Lessor: Sheryl S. Collins and Craig E. Collins

Original Lessee: B. Craig Duke

Present Lessee:

Description of Land Committed: SE/4SE/4NW/4, Sect 25, Twp. 23S, Rng. 28E, NMPM, Eddy County, NM

ONLINE version February 2013

36

Number of Acres: <u>0.104167 acres</u>

Royalty Rate: 1/6

Name and Percent ORRI Owners: <u>N/A</u>

Name and Percent WIOwners: <u>B. Craig Duke - 100%</u>

Lease Serial No.: Fee Lease

Lease Date: December 4, 1991

Lease Term: Five (5) years from January 8, 1992

Lessor: M. D. Vandaveer and Lois Vandaveer, husband and wife

Original Lessee: B. Craig Duke

Present Lessee:

Description of Land Committed: SE/4SE/4NW/4, Sect 25, Twp. 23S, Rng. 28E, NMPM, Eddy County, NM

Number of Acres: <u>0.156250 acres</u>

Royalty Rate: 1/6

Name and Percent ORRI Owners: N/A

Name and Percent WIOwners: B. Craig Duke - 100%

Lease Serial No.: Fee Lease

Lease Date: February 17, 1992

Lease Term: Five (5) years

Lessor: Jonathan J. Peden

Original Lessee: B. Craig Duke

Present Lessee:

Description of Land Committed: SE/4SE/4NW/4, Sect 25, Twp. 23S, Rng. 28E, NMPM, Eddy County, NM

Number of Acres: 0.062500 acres

Royalty Rate: <u>1/6</u>

Name and Percent ORRI Owners: N/A

Name and Percent WIOwners: B. Craig Duke - 100%

Lease Serial No.: Fee Lease

Lease Date: November 22, 1991

Lease Term: Five (5) years from January 8, 1992

Lessor: <u>Howard Swearingen</u>

Original Lessee: B. Craig Duke

Present Lessee:

Description of Land Committed: SE/4SE/4NW/4, Sect 25, Twp. 23S, Rng. 28E, NMPM, Eddy County, NM

ONLINE version February 2013

Number of Acres: <u>0.104167 acres</u>

Royalty Rate: 1/6

Name and Percent ORRI Owners: <u>N/A</u>

Name and Percent WIOwners: B. Craig Duke- 100%

Lease Serial No.: Fee Lease

Lease Date: November 22, 1991

Lease Term: Five (5) years from January 8, 1992

Lessor: <u>Florence Swearingen</u>

Original Lessee: B. Craig Duke

Present Lessee:

Description of Land Committed: <u>SE/4SE/4NW/4, Sect 25, Twp. 23S, Rng. 28E, NMPM, Eddy County, NM</u>

Number of Acres: <u>0.312500 acres</u>

Royalty Rate: 1/6

Name and Percent ORRI Owners: N/A

Name and Percent WIOwners: B. Craig Duke - 100%

Lease Serial No.: Fee Lease

Lease Date: November 22, 1991

Lease Term: Five (5) years from January 8, 1992

Lessor: Glen Swearingen

Original Lessee: B. Craig Duke

Present Lessee:

Description of Land Committed: SE/4SE/4NW/4, Sect 25, Twp. 23S, Rng. 28E, NMPM, Eddy County, NM

Number of Acres: 0.104167 acres

Royalty Rate: <u>1/6</u>

Name and Percent ORRI Owners: N/A

Name and Percent WIOwners: B. Craig Duke - 100%

Lease Serial No.: Fee Lease

Lease Date: August 11, 2008

Lease Term: Three (3) years

Lessor: M. D. Vandaveer and Lois Vandaveer, husband and wife

Original Lessee: Chesapeake Exploration, L.L.C.

Present Lessee: Chevron U.S.A. Inc.

Description of Land Committed: SE/4SE/4NW/4, Sect 25, Twp. 23S, Rng. 28E, NMPM, Eddy County, NM

ONLINE version February 2013

Number of Acres: <u>0.00000 acres</u>

Royalty Rate: 3/16

Name and Percent ORRI Owners: <u>N/A</u>

Name and Percent WIOwners: <u>Chevron U.S.A. Inc. - 100%</u>

Lease Serial No.: Fee Lease

Lease Date: August 20, 2008

Lease Term: Three (3) years

Lessor: Landa M. Harrel and Dan Harrel, wife and husband

Original Lessee: <u>Chesapeake Exploration</u>, L.L.C.

Present Lessee: Chevron U.S.A. Inc.

Description of Land Committed: SE/4SE/4NW/4, Sect 25, Twp. 23S, Rng. 28E, NMPM, Eddy County, NM

Number of Acres: <u>0.062500 acres</u>

Royalty Rate: 3/16

Name and Percent ORRI Owners: N/A

Name and Percent WIOwners: <u>Chevron U.S.A. Inc. - 100%</u>

Lease Serial No.: Fee Lease

Lease Date: July 21, 2008

Lease Term: Three (3) years

Lessor: Kenneth W. Brown and Christine Brown, husband and wife

Original Lessee: Chesapeake Exploration, L.L.C.

Present Lessee: Chevron U.S.A. Inc.

Description of Land Committed: SE/4SE/4NW/4, Sect 25, Twp. 23S, Rng. 28E, NMPM, Eddy County, NM

Number of Acres: 0.031250 acres

Royalty Rate: 3/16

Name and Percent ORRI Owners: <u>N/A</u>

Name and Percent WIOwners: <u>Chevron U.S.A. Inc. - 100%</u>

Lease Serial No.: Fee Lease

Lease Date: August 20, 2008

Lease Term: <u>Three (3) years</u>

Lessor: Peggie Sue Lawson

Original Lessee: Chesapeake Exploration, L.L.C.

Present Lessee: Chevron U.S.A. Inc.

ONLINE version February 2013

Description of Land Committed: SE/4SE/4NW/4, Sect 25, Twp. 23S, Rng. 28E, NMPM, Eddy County, NM

Number of Acres: <u>0.031250 acres</u>

Royalty Rate: 1/5

Name and Percent ORRI Owners: N/A

Name and Percent WIOwners: <u>Chevron U.S.A. Inc. - 100%</u>

Lease Serial No.: Fee Lease

Lease Date: December 27, 2017

Lease Term: Three (3) years

Lessor: Brett A. Biery, Trustee of the Meredith E. Hardgrave and Helen Joyce Hardgrave Revocable Living

Trust dated May 12, 1995

Original Lessee: <u>Kaiser-Francis Oil Company.</u>

Present Lessee:

Description of Land Committed: SE/4SE/4NW/4, Sect 25, Twp. 23S, Rng. 28E, NMPM, Eddy County, NM

Number of Acres: <u>0.625000 acres</u>

Royalty Rate: 1/5

Name and Percent ORRI Owners: N/A

Name and Percent WIOwners: <u>Kaiser-Francis Oil Company - 100%</u>

Lease Serial No.: Fee Lease

Lease Date: September 20, 2018

Lease Term: Three (3) years

Lessor: Carla K. White, Trustee of the Terry & Carla White Trust Trust dated May 7, 2014

Original Lessee: Kaiser-Francis Oil Company.

Present Lessee:

Description of Land Committed: SE/4SE/4NW/4, Sect 25, Twp. 23S, Rng. 28E, NMPM, Eddy County, NM

Number of Acres: 0.208333 acres

Royalty Rate: 1/5

Name and Percent ORRI Owners: N/A

Name and Percent WIOwners: <u>Kaiser-Francis Oil Company - 100%</u>

TRACT NO. 5

Lease Serial No.: Fee Lease

Lease Date: September 15, 1988

Lease Term: Three (3) years

Lessor: Johnnie Giovengo, Jr. and Pearl F. Giovengo, husband and wife; and Ronnie G. Carroll and Joan G. Carroll, husband

ONLINE version February 2013

4(

and wife

Original Lessee: T. Verne Dwyer

Present Lessee: Chevron U.S.A. Inc.

Description of Land Committed: NW/4SW/4, W/2NE/4SW/4 and W/2E/2NE/4SW/4, Sect 25, Twp. 23S, Rng. 28E,

NMPM., Eddy County, NM

Number of Acres: 50.000000 acres

Royalty Rate: 3/16

Name and Percent ORRI Owners: N/A

Name and Percent WIOwners: Chevron U.S.A. Inc. (75%%); Oxy USA WTP Limited Partnership (25%)

Lease Serial No.: Fee Lease

Lease Date: March 15, 1990

Lease Term: Three (3) years

Lessor: <u>Farmer's Home Administration</u>

Original Lessee: Craig Hubbard

Present Lessee: Chevron U.S.A. Inc.

Description of Land Committed: NW/4SW/4, W/2NE/4SW/4 and W/2E/2NE/4SW/4, Sect 25, Twp. 23S, Rng. 28E,

NMPM., Eddy County, NM

Number of Acres: 20.000000 acres

Royalty Rate: 3/16

Name and Percent ORRI Owners: N/A

Name and Percent WIOwners: <u>Chevron U.S.A. Inc. - 100%</u>

TRACT NO. 6

Lease Serial No.: Fee Lease

Lease Date: June 28, 1991

Lease Term: Six (6) months

Lessor: <u>Kerr-McGee Corporation</u>

Original Lessee: Read & Stevens, Inc.

Present Lessee: Chevron U.S.A. Inc.

Description of Land Committed: E/2NE/4NE/4SW/4, Sect 25, Twp. 23S, Rng. 28E, NMPM, Eddy County, NM

Number of Acres: 5.000000 acres

Royalty Rate: 1/4

Name and Percent ORRI Owners: N/A

Name and Percent WI Owners: Chevron U.S.A. Inc. (35.31035%); Highland (Texas) Energy Company

(10.55172%); Hillier, LLC (1.17241%); Read & Stevens, Inc. (52.96552%)

ONLINE version State/Fed/Fee February 2013

TRACT NO. 7

Lease Serial No.: Fee Lease

Lease Date: April 5, 1990

Lease Term: Three (3) years

Lessor: Linda Williams Harris (aka Linda Williams)

Original Lessee: <u>Bird Creek Resources, Inc.</u>

Present Lessee: Chevron U.S.A. Inc.

Description of Land Committed: N/2SW/4SW/4, Sect 25, Twp. 23S, Rng. 28E, NMPM, Eddy County, NM

Number of Acres: 4.000000 acres

Royalty Rate: <u>1/5</u>

Name and Percent ORRI Owners: N/A

Name and Percent WIOwners: Chevron U.S.A. Inc. (81.25%); Marathon Oil Permian LLC (18.75%)

Lease Serial No.: Fee Lease

Lease Date: April 5, 1990

Lease Term: Three (3) years

Lessor: Lanora Sue Allomong

Original Lessee: Bird Creek Resources, Inc.

Present Lessee: Chevron U.S.A. Inc.

Description of Land Committed: N/2SW/4SW/4, Sect 25, Twp. 23S, Rng. 28E, NMPM, Eddy County, NM

Number of Acres: 4.000000 acres

Royalty Rate: 1/5

Name and Percent ORRI Owners: N/A

Name and Percent WIOwners: Chevron U.S.A. Inc. (81.25%); Marathon Oil Permian LLC (18.75%)

Lease Serial No.: Fee Lease

Lease Date: April 5, 1990

Lease Term: Three (3) years

Lessor: <u>Belinda Sue Williams and Terry Lee Williams</u>

Original Lessee: Bird Creek Resources, Inc.

Present Lessee: Chevron U.S.A. Inc.

Description of Land Committed: N/2SW/4SW/4, Sect 25, Twp. 23S, Rng. 28E, NMPM, Eddy County, NM

Number of Acres: 8.000000 acres

Royalty Rate: 1/5

ONLINE version State/Fed/Fee 4:

Name and Percent ORRI Owners: N/A

Name and Percent WIOwners: Chevron U.S.A. Inc. (81.25%); Marathon Oil Permian LLC (18.75%)

Lease Serial No.: Fee Lease

Lease Date: April 5, 1990

Lease Term: Three (3) years

Lessor: <u>James Clay Williams</u>

Original Lessee: Bird Creek Resources, Inc.

Present Lessee: Chevron U.S.A. Inc.

Description of Land Committed: N/2SW/4SW/4, Sect 25, Twp. 23S, Rng. 28E, NMPM, Eddy County, NM

Number of Acres: 4.000000 acres

Royalty Rate: 1/5

Name and Percent ORRI Owners: N/A

Name and Percent WIOwners: Chevron U.S.A. Inc. (81.25%); Marathon Oil Permian LLC (18.75%)

TRACT NO. 8

Lease Serial No.: Fee Lease

Lease Date: April 5, 1990

Lease Term: Three (3) years

Lessor: Glen Brady Williams

Original Lessee: Bird Creek Resources, Inc.

Present Lessee: Chevron U.S.A. Inc.

Description of Land Committed: S/2SW/4SW/4, Sect 25, Twp. 23S, Rng. 28E, NMPM, Eddy County, NM

Number of Acres: 20.000000 acres

Royalty Rate: 1/5

Name and Percent ORRI Owners: N/A

Name and Percent WIOwners: Chevron U.S.A. Inc. (81.25%); Marathon Oil Permian LLC (18.75%)

TRACT NO. 9

Lease Serial No.: Fee Lease

Lease Date: August 14, 1990

Lease Term: Three (3) years

Lessor: Martha Joy Stribling, Family Trustee, and Barbara L. McKee, Substitute Independent Trust U/T/A dated

June 4, 1976

Original Lessee: BK Energy Company

ONLINE version February 2013

Present Lessee: Chevron U.S.A. Inc.

Description of Land Committed: W/2SE/4SW/4, Sect 25, Twp. 23S, Rng. 28E, NMPM, Eddy County, NM

Number of Acres: <u>6.000000 acres</u>

Royalty Rate: 1/4

Name and Percent ORRI Owners: N/A

Name and Percent WIOwners: <u>Chevron U.S.A. Inc. (83.5%); Marathon Oil Permian LLC (16.5%)</u>

Lease Serial No.: Fee Lease

Lease Date: August 14, 1990

Lease Term: Three (3) years

Lessor: L. P. Williams and Doris Williams, husband and wife

Original Lessee: BK Energy Company

Present Lessee: Chevron U.S.A. Inc.

Description of Land Committed: W/2SE/4SW/4, Sect 25, Twp. 23S, Rng. 28E, NMPM, Eddy County, NM

Number of Acres: 4.500000 acres

Royalty Rate: 1/4

Name and Percent ORRI Owners: N/A

Name and Percent WIOwners: Chevron U.S.A. Inc. (83.5%); Marathon Oil Permian LLC (16.5%)

Lease Serial No.: Fee Lease

Lease Date: August 14, 1990

Lease Term: Three (3) years

Lessor: Lovella Kilman and Lisa Breaux (aka (Lisa Williams)

Original Lessee: BK Energy Company

Present Lessee: Chevron U.S.A. Inc.

Description of Land Committed: W/2SE/4SW/4, Sect 25, Twp. 23S, Rng. 28E, NMPM, Eddy County, NM

Number of Acres: 1.500000 acres

Royalty Rate: 1/4

Name and Percent ORRI Owners: N/A

Name and Percent WIOwners: Chevron U.S.A. Inc. (83.5%); Marathon Oil Permian LLC (16.5%)

TRACT NO. 10

Lease Serial No.: State of New Mexico (L-5364)

Lease Date: April 1, 1971

Lease Term: Five (5) years with option to extend an additional five (5) years

Lessor: <u>State of New Mexico</u>

Original Lessee: L. D. Williams and Glen B. Williams

Present Lessee: Chevron U.S.A. Inc.

ONLINE version February 2013

Description of Land Committed: All of Sect 36, Twp. 23S, Rng. 28E, NMPM, Eddy County, NM

Number of Acres: 320.000000 acres

Royalty Rate: 1/8

Name and Percent ORRI Owners: Harvard Exploration, Ltd - Series 7 (0.25%); Alma Granberry, separate property (0.03125%); L. D. Williams and Shirley Williams, husband and wife (1.16667%); James W. Williams and Troyce Williams, husband and wife (1.16667%); Walter E. Granberry, Jr., separate property (0.03125%); Morris E. Schertz (0.18750%); The R-N Limited Partnership (0.03125%); Holsum, Inc. (0.03125%); Richardson Mineral & Royalty, LLC (0.06250%); Jack Austin Richardson, separate property (0.02083%); John Michael Richardson and Marion Richardson, joint tenants (0.02083%); Tierra Oil Company, LLC (0.04167%); Chalcam Exploration, LLC (0.04167%); GB Williams Properties, LLC (1.16667%); Joshua R. Cress, Successor Trustee of the Cress Family Trust dated 4/15/93 (0.025%); TD Minerals LLC (0.25%).

Name and Percent WIOwners: Chevron U.S.A. Inc. - 100%

RECAPITULATION

Tract numbers	Number of Acres Committed	Percentage of Interest in Communitized Area		
Tract No.1	70.000000	10.93750%		
Tract No.2	40.000000	6.25000%		
Tract No.3A	40.000000	6.25000%		
Tract No.3B	25.000000	3.90625%		
Tract No. 4	10.000000	1.56250%		
Tract No. 5	70.000000	10.93750%		
Tract No. 6	5.000000	0.78125%		
Tract No. 7	20.000000	3.12500%		
Tract No. 8	20.000000	3.12500%		
Tract No. 9	20.000000	3.12500%		
Tract No. 10	320.000000	50.0000%		
Total	640.000000	100.00000%		

DECLARATION OF UNIT

CB BERU 23 14 FEE 06

State of New Mexico

County of Eddy County

The undersigned, being the owners of or having the contractual right to acquire all of the working interest in and to the oil, gas, and mineral leases listed on Exhibit A—Pooled Leases ("Leases") do, by virtue of the authority conferred in the Leases hereby pool, consolidate, combine, and unitize the Leases, insofar as the Leases cover production from the land described in Exhibit B—Unit Acreage ("Unit Acreage") and do pool, consolidate, combine, and unitize the royalties, working interests, overriding royalties, production payments, and all other interests pertaining to the Leases and the Unit Acreage and production therefrom, insofar and only insofar as the Leases and other interests cover and include all oil, gas, and other related hydrocarbons produced from a well on the Unit ("Unitized Substances"), in and under the Unit Acreage from the subsurface interval known as the Wolfcamp and Bone Spring beneath the Unit Acreage ("Unitized Interval"), so as to form a single operating production unit known as the CB BERU 23 14 FEE, Unit No. 06 ("Unit") for the production of Unitized Substances. As used herein, the words "include(s)" and "including" are not limiting, but are terms of enlargement so other items or components are includable although not specifically expressed.

The production of Unitized Substances from any part of the Unit Acreage, insofar as the Unit Acreage covers the Unitized Interval, will constitute production of such Unitized Substances from all of the Leases contained in the Unit. Drilling or reworking operations or other operations conducted on the Unit for the production of Unitized Substances, will constitute operations for the production of Unitized Substances on all of the Leases and Unit Acreage.

All Unitized Substances produced from any well on the Unit must be allocated proportionately among all of the tracts within the Unit in the proportion that the number of acres in each tract included in the Unit bears to the total number of acres in the Unit. All working interests, royalties, overriding royalties, production payments, and all other interests in the Leases must be computed on the basis of the respective interests in the production allocated to the tract or tracts in which those interests are owned.

All parties owning any interest in the oil, gas, and other related hydrocarbons in and under the Unit Acreage who execute this instrument or a counterpart thereof, or who ratify the same, or who hereafter acquire an interest in the Unit Acreage subject to the terms hereof, herby adopt and confirm the creation of the Unit and agree to all of the terms hereof, and covenant that any leases or assignments affecting their interests are amended to the extent necessary to authorize the formation of the Unit and conform to all of the terms hereof. In the event the owners of the Leases, or their respective heirs, successors, or assigns, own any lease or interest in a lease covering lands within the Unit Acreage other than those listed on Exhibit A, or any unleased interest in the Unit Acreage, the same is hereby pooled into the Unit without the necessity of specifically enumerating that lease or interest and the specific land it covers. Notwithstanding anything to the contrary herein, this instrument does not cause or intend to cause any cross-assignment or cross-conveyance of any lease or interest covered hereby.

The Unit is effective as of the date this instrument is executed by all parties or from the date of first production from the Unitized Interval, whichever first occurs, and will remain in effect for a term of 3 years and so long thereafter as Unitized Substances are produced from the Unit or as long as drilling, reworking, plugging back, or sidetracking operations are conducted on any well on Unit Acreage completed in or targeted for the Unitized Interval, with no cessation of more than 60 consecutive days, and if any such operations result in the production of Unitized Substances, for so long thereafter as the same are produced, or such operations are again commenced within 60 days from the cessation of production. It will be considered that Unitized Substances are being produced in paying quantities while a well is shut-in on the Unit and the lessees of the Leases pay or tender shut-in rentals or royalties in accordance with the terms of the Leases or otherwise perpetuate the Leases pursuant to each of their respective terms and conditions.

The undersigned reserve the continuing right to amend, correct, or alter this instrument and the Unit including increasing, decreasing, or changing the configuration of the unit acreage, and relocating or changing the Unitized Interval, at any time and from time to time after the original formation hereof. Any such amendment must be in writing, signed by the parties bound hereby and filed for record in the Eddy County, New Mexico.

For convenience, this instrument may be executed in multiple counterparts, with each separate counterpart constituting a valid and binding instrument. Each of the undersigned agree that for recording purposes their respective signature pages and acknowledgements may be removed from their respective counterpart and attached to a single Declaration of Unit.

IN WITNESS WHEREOF, this Declaration of Unit is executed by the undersigned on the respective dates set opposite their names below, but is effective as of the date hereinabove provided.

OPERATOR:		
		Chevron U.S.A. Inc.
		Ву:
	Date	Operator/Attorney-in-Fact

ACKNOWLEDGEMENT

STATE OF TEXAS)				
) ss.				
COUNTY OF HARRIS)				
On thisday of appeared the corporation that executed the same.	, l	known to me to b	e the Attorney-In-Fa	act of Chevron U.S.A.	Inc
(SEAL)					
My Commission Expires		_	Notary Public		

NON-OPERATORS:

	BK Exploration Corporation
Dated:	By: Name: Title:
	TLW Investments, LLC
Dated:	Ву:
	Name:
	Title:
	Alpha Permian Resources, LLC
Dated:	Alpha Permian Resources, LLC By:
Dated:	
Dated:	Ву:
Dated:	By:
Dated:	By: Name: Title:
	By: Name: Title: Uplift Energy, LLC

ACKNOWLEDGEMENTS

STATE OF	§						
	§						
COUNTY OF	§						
The foregoing instrument w	vas acknowledge	ed before n	ne on	this	day of		2020
by					,		as
		of	ВК	Exp	loration	Corporation,	а
			,	on	behalf	of	said
	·						
My Commission Expires:							
			Not	Notary Public,			
STATE OF	§						
	§						
COUNTY OF	§						
The foregoing instrument w	vas acknowledge	ed before n	ne on	this	day of		2020
					,		as
		_	TL	W on	Investment behalf	of	a said
			,				
My Commission Expires:							
iviy Commission Expires.			Not	ary Pub	olic,		
STATE OF	§ s						
COLINITY OF	§ s						
COUNTY OF	§						
The foregoing instrument w	vas acknowledge	ed before n	ne on	this	day of		
							as

		_ of	Alpha	Permian	Resour	ces, LLC	, a
				on	behalf	of	saic
	·						
My Commission Expires:							
			Not	ary Public,			
STATE OF	§						
	§						
COUNTY OF	§						
The foregoing instrument v	vas acknowledge	d before	e me on	this	_ day of		, 2020
by							as
		_ (of	Uplift	Energy,	LLC.,	а
			,	on	behalf	of	saic
	•						
My Commission Expires:							
			Not	ary Public,			

EXHIBIT A—POOLED LEASES

Attached to and made a part of that certain Declaration of Unit covering the SE/4 of Section 14, Township 23 South, Range 28 East, and the E/2 of Section 23, Township 23 South, Range 28 East, N.M.P.M., Eddy County, New Mexico, containing 480.000 acres more or less. This agreement shall include only the wolfcamp and Bone Spring Formations

Oil and Gas Leases subject to this Agreement:

Tract 1

Lease Date: 10/24/1977

Recorded: Book 151, Page 789, Eddy County, New Mexico

Lessor: Saul Baker, et ux

Original Lessee: Amoco Production Company

Description of

Land Pooled: N/2 of SE/4 of Section 14, T23S, R28E of N.M.P.M., Eddy County, NM

Number of Acres: 20.000 Acres

Lease Date: 10/24/1977

Recorded: Book 151, Page 831, Eddy County, New Mexico

Lessor: Crocker National Bank, as Trustee, et al

Original Lessee: Amoco Production Company

Description of

Land Pooled: N/2 of SE/4 of Section 14, T23S, R28E of N.M.P.M., Eddy County, NM

Number of Acres: 20.000 Acres

Lease Date: 11/1/1977

Recorded: Book 152, Page 388, Eddy County, New Mexico

Lessor: Aquila Cattle Co., Inc.
Original Lessee: Clifton Wilderspin

Description of

Land Pooled: N/2 of SE/4 of Section 14, T23S, R28E of N.M.P.M., Eddy County, NM

Number of Acres: 20.000 Acres

Lease Date: 01/18/1978

Recorded: Book 153, Page 442, Eddy County, New Mexico

Lessor: Conrad Carrasco

Original Lessee: Amoco Production Company

Description of

Land Pooled: N/2 of SE/4 of Section 14, T23S, R28E of N.M.P.M., Eddy County, NM

Number of Acres: 20,000 Acres

Tract 2

Lease Date: 07/16/1989

Recorded: Book 50, Page 349, Eddy County, New Mexico

Lessor: Sammy King Price, et ux

Original Lessee: CAMPETCO

Description of

Land Pooled: S/2 of SE/4 of Section 14, T23S, R28E of N.M.P.M., Eddy County, NM

Number of Acres: 10.000 Acres

Lease Date: 07/16/1989

Recorded: Book 50, Page 353, Eddy County, New Mexico

Lessor: The Hicks Revocable Trust #1

Original Lessee: CAMPETCO

Description of

Land Pooled: S/2 of SE/4 of Section 14, T23S, R28E of N.M.P.M., Eddy County, NM

Number of Acres: 20.000 Acres

Lease Date: 07/16/1989

Recorded: Book 51, Page 396, Eddy County, New Mexico

Lessor: Charlotte Pierce Roark

Original Lessee: CAMPETCO

Description of

Land Pooled: S/2 of SE/4 of Section 14, T23S, R28E of N.M.P.M., Eddy County, NM

Number of Acres: 10.000 Acres

Lease Date: 02/05/1990

Recorded: Book 62, Page 744, Eddy County, New Mexico

Lessor: Jared F. Howard
Original Lessee: Charles W. Mussett

Description of

Land Pooled: SW/4 of SE/4 of Section 14, T23S, R28E of N.M.P.M., Eddy County, NM

Number of Acres: 5.000 Acres

Lease Date: 02/05/1990

Recorded: Book 62, Page 746, Eddy County, New Mexico

Lessor: Jared F. Howard
Original Lessee: Charles W. Mussett

Description of

Land Pooled: SE/4 of Section 14, T23S, R28E of N.M.P.M., Eddy County, NM

Number of Acres: 5.000 Acres

Lease Date: 02/05/1990

Recorded: Book 63, Page 67, Eddy County, New Mexico

Lessor: David R. Howard
Original Lessee: Charles W. Mussett

Description of

Land Pooled: SE/4 of SE/4 of Section 14, T23S, R28E of N.M.P.M., Eddy County, NM

Number of Acres: 5.000 Acres

Lease Date: 02/05/1990

Recorded: Book 63, Page 69, Eddy County, New Mexico

Lessor: David R. Howard
Original Lessee: Charles W. Mussett

Description of

Land Pooled: SW/4 of SE/4 of Section 14, T23S, R28E of N.M.P.M., Eddy County, NM

Number of Acres: 5.000 Acres

Lease Date: 02/05/1990

Recorded: Book 63, Page 480, Eddy County, New Mexico

Lessor: Phoebe R. Howard aka Betty Howard

Original Lessee: Charles W. Mussett

Description of

Land Pooled: SE/4 of SE/4 of Section 14, T23S, R28E of N.M.P.M., Eddy County, NM

Number of Acres: 10.000 Acres

Lease Date: 02/05/1990

Recorded: Book 63, Page 482, Eddy County, New Mexico

Lessor: Phoebe R. Howard aka Betty Howard

Original Lessee: Charles W. Mussett

Description of

Land Pooled: SW/4 of SE/4 of Section 14, T23S, R28E of N.M.P.M., Eddy County, NM

Number of Acres: 10.000 Acres

Tract 3

Lease Date: 03/22/1973

Recorded: Book 98, Page 34, Eddy County, New Mexico **Lessor:** Johnny L. Reid, and Jackie Reid, husband and wife

Original Lessee: Clifton Wilderspin

Description of

Land Pooled: NW/4 of NE/4 less and except the SE/4 of NW/4 of NE/4 of Section 23, T23S,

R28E of N.M.P.M., Eddy County, NM

Number of Acres: 30.000 Acres

Tract 4

Lease Date: 03/22/1973

Recorded: Book 98, Page 34, Eddy County, New Mexico **Lessor:** Johnny L. Reid, and Jackie Reid, husband and wife

Original Lessee: Clifton Wilderspin

Description of

Land Pooled: SE/4 of NW/4 of NE/4 of Section 23, T23S, R28E of N.M.P.M., Eddy County, NM

Number of Acres: 10.000 Acres

Tract 5

Lease Date: 03/27/1973

Recorded: Book 98, Page 52, Eddy County, New Mexico

Lessor: Arthur R. Donaldson aka Richard Donaldson and wife Brooksie Mae

Donaldson

Original Lessee: Clifton Wilderspin

Description of

Land Pooled: SW/4 of NE/4 less and except the NE/4 of SW/4 of NE/4 of Section 23, T23S,

R28E of N.M.P.M., Eddy County, NM

Number of Acres: 30.000 Acres

Tract 6

Lease Date: 03/27/1973

Recorded: Book 98, Page 52, Eddy County, New Mexico

Lessor: Arthur R. Donaldson aka Richard Donaldson and wife Brooksie Mae

Donaldson

Original Lessee: Clifton Wilderspin

Description of

Land Pooled: NE/4 of SW/4 of NE/4 of Section 23, T23S, R28E of N.M.P.M., Eddy County, NM

Number of Acres: 10.000 Acres

Tract 7

Lease Date: 05/22/2019

Recorded: Book 1123, Page 802, Eddy County, New Mexico **Lessor:** Maria T. Stennis, Trustee of the Stennis Family Trust H

Original Lessee: Uplift Energy LLC

Description of

Land Pooled: E/2 of NE/4 of Section 23, T23S, R28E of N.M.P.M., Eddy County, NM

Number of Acres: 60.000 Acres

Lease Date: 02/13/2019

Recorded: Book 1123, Page 904, Eddy County, New Mexico

Lessor: Pegasus Resources, LLC

Original Lessee: Alpha Permian Resources, LLC

Description of

Land Pooled: E/2 of NE/4 of Section 23, T23S, R28E of N.M.P.M., Eddy County, NM

Number of Acres: 18.400 Acres

Unleased Mineral Owner: McMullen Minerals, LLC (P.O. Box 470857, Fort Worth, TX 76147)

Description of

Land Pooled: E/2 of NE/4 of Section 23, T23S, R28E of N.M.P.M., Eddy County, NM

Number of Acres: 1.600 Acres

Tract 8

Lease Date: 03/30/1973

Recorded: Book 99, Page 149, Eddy County, New Mexico

Lessor: Draper Brantley, Jr Original Lessee: Clifton Wilderspin

Description of

Land Pooled: NW/4 of SE/4 of Section 23, T23S, R28E of N.M.P.M., Eddy County, NM

Number of Acres: 36.053 Acres

Lease Date: 03/31/1978

Recorded: Book 156, Page 418, Eddy County, New Mexico

Lessor: Merland Incorporated

Original Lessee: Amoco Production Company

Description of

Land Pooled: NW/4 of SE/4 of Section 23, T23S, R28E of N.M.P.M., Eddy County, NM

Number of Acres: 3.947 Acres

Tract 9

Lease Date: 03/30/1973

Recorded: Book 99, Page 149, Eddy County, New Mexico

Lessor: Draper Brantley, Jr **Original Lessee:** Clifton Wilderspin

Description of

Land Pooled: NE/4 of SE/4 of Section 23, T23S, R28E of N.M.P.M., Eddy County, NM

Number of Acres: 36.053 Acres

Lease Date: 03/31/1978

Recorded: Book 156, Page 418, Eddy County, New Mexico

Lessor: Merland Incorporated

Original Lessee: Amoco Production Company

Description of

Land Pooled: NE/4 of SE/4 of Section 23, T23S, R28E of N.M.P.M., Eddy County, NM

Number of Acres: 3.947 Acres

<u>Tract 10</u>

Lease Date: 04/03/1973

Recorded: Book 98, Page 62, Eddy County, New Mexico

Lessor: S. F. Williams
Original Lessee: Clifton Wilderspin

Description of

Land Pooled: SW/4 of SE/4 of Section 23, T23S, R28E of N.M.P.M., Eddy County, NM

Number of Acres: 20.000 Acres

Lease Date: 04/03/1973

Recorded: Book 99, Page 127, Eddy County, New Mexico

Lessor: Roxie L. Williams
Original Lessee: Clifton Wilderspin

Description of

Land Pooled: S/4 of SE/4 of Section 23, T23S, R28E of N.M.P.M., Eddy County, NM

Number of Acres: 20.000 Acres

Tract 11

Lease Date: 04/03/1973

Recorded: Book 98, Page 62, Eddy County, New Mexico

Lessor: S. F. Williams
Original Lessee: Clifton Wilderspin

Description of

Land Pooled: SE/4 of SE/4 of Section 23, T23S, R28E of N.M.P.M., Eddy County, NM

Number of Acres: 20.000 Acres

Lease Date: 04/03/1973

Recorded: Book 99, Page 127, Eddy County, New Mexico

Lessor: Roxie L. Williams
Original Lessee: Clifton Wilderspin

Description of

Land Pooled: SE/4 of SE/4 of Section 23, T23S, R28E of N.M.P.M., Eddy County, NM

Number of Acres: 20.000 Acres

EXHIBIT B—UNIT ACREAGE

Township 23 South, Range 28 East:

Section 14: SE/4

AND

Township 23 South, Range 28 East:

Section 23: E/2

Eddy County, New Mexico

SENW	SWNE	SENE
40 Ac	40 Ac	40 Ac
NESW	NWSE	NESE
40 Ac	40 Ac	40 Ac
SESW	SWSE	SESE
40 Ac	40 Ac	40 Ac
NENW	NWNE	NENE
40 Ac	40 Ac	40 Ac
SENW 40 Ac 23	SW NE 40 Ac	SENE 40 Ac
NESW	NWSE	NESE
40 Ac	40 Ac	40 Ac
SESW	SWSE	SESE
40 Ac	40 Ac	40 Ac

RECAPITULATION

Tract No.	No. of Acres Committed	Percentage of Interest in Communitized Area
1	80.000	16.66666667%
2	80.000	16.66666667%
3	30.000	6.25000000%
4	10.000	2.08333333%
5	30.000	6.25000000%
6	10.000	2.08333333%
7	80.000	16.66666667%
8	40.000	8.33333333%
9	40.000	8.33333333%
10	40.000	8.33333333%
11	40.000	8.33333333%
Total	480.000	100.0000%

From: McConnell, Kayla

To: McClure, Dean, EMNRD

Subject: [EXT] RE: surface commingling application PLC-711

Date: Monday, January 18, 2021 11:42:35 AM

Attachments: Master List of Owners, Addresses, & Tracking Numbers.xlsx

CB BERU 23 14 FEE 06- Declaration of Unit.docx

State Comm CB CAL 25 36 State Com 08 #302, #303, #401, #402, and #403H..pdf

Good afternoon Dean,

We have had some major changes here at Chevron and Laura no longer works for our department. I am catching up on everything she was working, so apologies on the late response.

Below, I have addressed your questions in red and have attached additional documentation.

Please let me know if you have any questions.

Thank you.

Kayla

Kayla McConnell | SNR Regulatory Affairs Coordinator | kaylamcconnell@chevron.com Chevron North America E&P Co. | 6301 Deauville Blvd. | Midland, TX 79706 | 432-687-7375

_

From: McClure, Dean, EMNRD < Dean. McClure@state.nm.us >

Sent: Friday, October 23, 2020 2:27 PM

To: Becerra, Laura < <u>LBecerra@chevron.com</u>>

Subject: [**EXTERNAL**] surface commingling application PLC-711

Hello Ms. Becerra,

I am reviewing the surface commingling application for the Culebra Bluff Sec 23 CTB (PLC-711) operated by Chevron USA, Inc. (4323).

Please submit the CA packets for the W/2 of Sec 25 and 36.

Document attached.

Please confirm that pooling agreements are either in place or unneeded for the SE/4 of sec 14 and E/2 of Sec 23.

Document attached.

Please provide an estimated BTU value of the gas from these pools.

Estimated BTU Value: 1350-1500 BTU/ft3

Please provide the quarter quarter that the Culebra Bluff 26 Compressor Station is located in.

Quarter: SW ¼ of NE ¼ of Section: S26 T23S R28E

Please provide the quarter quarter that the gas custody transfer meters are located in.

Quarter: SW ¼ of NE ¼ of Section: S26 T23S R28E

Please provide a table with the noticed persons and the tracking numbers for each notice in an excel format.

Excel Form Attached.

Dean McClure
Petroleum Engineer, Oil Conservation Division
New Mexico Energy, Minerals and Natural Resources Department
(505) 469-8211

From: Engineer, OCD, EMNRD
To: McConnell, Kayla

Cc: McClure, Dean, EMNRD; Bratcher, Mike, EMNRD; lisa@rwbyram.com; Holm, Anchor E.; Dawson, Scott

Subject: Approved Administrative Order PLC-711

Date: Tuesday, March 2, 2021 3:32:55 PM

Attachments: PLC711 Order.pdf

NMOCD has issued Administrative Order PLC-711 which authorizes Chevron USA, Inc. (4323) to surface commingle or off-lease measure, as applicable, the following wells:

Well API	Well Name	Location (NMPM)	Pool Code
30-015-46926	CB BERU 23 14 Fee 06 #301H	P-23-23S-28E	15011
30-015-46927	CB BERU 23 14 Fee 06 #302H	P-23-23S-28E	15011
30-015-46928	CB BERU 23 14 Fee 06 #401H	P-23-23S-28E	98220
30-015-46929	CB BERU 23 14 Fee 06 #402H	P-23-23S-28E	98220
30-015-46930	CB BERU 23 14 Fee 06 #403H	P-23-23S-28E	98220
30-015-46634	CB CAL 25 36 State Com 08 #302H	D-25-23S-28E	15011
30-015-46635	CB CAL 25 36 State Com 08 #303H	D-25-23S-28E	15011
30-015-46631	CB CAL 25 36 State Com 08 #401H	D-25-23S-28E	98220
30-015-46632	CB CAL 25 36 State Com 08 #402H	D-25-23S-28E	98220
30-015-46636	CB CAL 25 36 State Com 08 #403H	D-25-23S-28E	98220

The administrative order is attached to this email and can also be found online at OCD Imaging.

Please review the content of the order to ensure you are familiar with the authorities granted and any conditions of approval.

Dean McClure
Petroleum Engineer, Oil Conservation Division
New Mexico Energy, Minerals and Natural Resources Department
(505) 469-8211

State of New Mexico Energy, Minerals and Natural Resources Department

Notice

Order: PLC-711

Operator: Chevron USA, Inc. (4323)

Publication Date: 2/3/2021

Date Sent:

	Noticed Persons			
Date	Person	Certified Tracking Number	Status	
	Melissa McCarthy fka Melissa Breaux fka Lisa Will	7019 1640 0001 2270 8477	Alert	
10/7/2020	Alex Rey Cardona	7019 1640 0001 2270 8484	In-Transit	
10/7/2020	Frances S. Cardona	7019 1640 0001 2270 8491	In-Transit	
	Patricia Ann Armedariz	7019 1640 0001 2270 8507	Attempt	
10/17/2020	Billy Frank Hill	7019 1640 0001 2270 8521	In-Transit	
	Dale M. Richardson	7019 1640 0001 2270 8538	Alert	
10/19/2020	Dale M. Richardson	7019 1640 0001 2270 8545	Out for Delivery	
10/13/2020	George E. Richardson	7019 1640 0001 2270 8569	In-Transit	
10/18/2020	Harry J. Richardson	7019 1640 0001 2270 8583	In-Transit	
10/9/2020	Liana Darlene Pearson	7019 1640 0001 2270 8606	In-Transit	
10/25/2020	Robert D. Richardson	7019 1640 0001 2270 8644	In-Transit	
	Sheryl A. (Swearingen Johnson Collins) Gilchrist	7019 1640 0001 2270 8565	Unknown	
	Mark L. Hensley	7019 1640 0001 2270 0000	Unknown	
11/4/2020	Pearl F. Giovengo	7019 1640 0001 2270 8699	Returned	
11/12/2020	Estate of Lawrence P. Williams	7019 1640 0001 2270 8705	In-Transit	
9/30/2020	Roy A. Howard	7019 1640 0001 2270 9313	In-Transit	
10/24/2020	Marion Jane Gordon	7019 1640 0001 2270 9337	In-Transit	
11/2/2020	Belinda Sue Williams aka Belinda Raines	7019 2280 0002 0843 2905	In-Transit	
10/1/2020	James Clay Williams	7019 2280 0002 0843 2929	In-Transit	
10/15/2020	Stephen Frank Williams, Jr.	7019 2280 0002 0843 2547	Returned	
10/14/2020	Beatrice C. Barrera	7019 2280 0002 0843 2608	In-Transit	
11/16/2020	Ranchito AD4, LP	7019 2280 0002 0843 2622	In-Transit	
10/1/2020	Guy Witherspoon, III	7019 2280 0002 0843 2752	In-Transit	
	Jack G. Woods, Jr.	7019 2280 0002 0843 0000	Unknown	
9/29/2020	John Guitar Witherspoon, Jr.	7019 1640 0001 2270 8057	In-Transit	
	JPH Holdings, L.P.	7019 1640 0001 2270 0000	Unknown	
	Judy Guitar Uhey, LLC	7019 1640 0001 2270 0000	Unknown	
10/1/2020	Pardue Limited Company	7019 1640 0001 2270 8996	In-Transit	
9/30/2020	Wende Witherspoon Morgan	7019 1640 0001 2270 9078	In-Transit	
9/30/2020	Carnegie Energy, LLC	7019 1640 0001 2270 9122	In-Transit	
11/3/2020	Diana Lee Peace	7019 1640 0001 2270 9146	Returned	
11/1/2020	James A. Collier, III	7019 1640 0001 2270 9191	In-Transit	
12/22/2020	Justin Nine & Sara Nine	7019 1640 0001 2270 9221	In-Transit	
10/19/2020	Koray Ali Cagliergin	7019 1640 0001 2270 9238	Out for Delivery	
	Lois M. Lundbland Durland	7019 1640 0001 2270 9245	In-Transit	
11/7/2020	Marc Lilley & Lisa Lilley	7019 1640 0001 2270 9252	Out for Delivery	
	Mark McClellan & Paula McClellan	7019 1640 0001 2270 9269	In-Transit	
10/19/2020	Meredith E. Hardgrave and Helen Joyce Hardgrave	7019 1640 0001 2270 9283	In-Transit	
	Sharon K. Fenton	7019 2280 0002 0843 2820	Alert	
	Sonja S. Lopez	7019 2280 0002 0843 2844	Returned	

9/28/2020 The John Charles Major Trust	7019 1640 0001 2270 7517	Alert
12/28/2020 Jack Austin Richardson	7019 1640 0001 2270 7579	In-Transit
10/5/2020 Watt Living Trust u/a dated January 16, 2009	7019 1640 0001 2270 7715	Returned
9/30/2020 Tundra AD3, LP	7019 1640 0001 2270 7739	In-Transit
10/31/2020 Hillier Oil & Gas Ltd.	7019 1640 0001 2270 7753	Out for Delivery
Desert States Energy, Inc.	7019 1640 0001 2270 0000	Unknown
Bogle Oil, Inc,	7019 1640 0001 2270 0000	Unknown
1/19/2021 Concepcion C. Onsurez Revocable Trust	7019 1640 0001 2270 0000	Returned
David L. Margulies and Gloria S. Margulies Trust	7019 1640 0001 2270 7415	Unknown
10/16/2020 Estate of Cella B. Milavec	7019 1640 0001 2270 7944	In-Transit
9/29/2020 Greg Martinez	7019 1640 0001 2270 7951	Alert
11/12/2020 Judith Clem Hamilton	7019 1640 0001 2270 8033	In-Transit
Marsha Sue Kantor	7007 2680 0001 1234 0000	Unknown
12/1/2020 Melinda Thompson	7007 2680 0001 1234 4494	In-Transit
11/4/2020 Merland, Inc.	7007 2680 0001 1234 4500	Returned
10/6/2020 Valdez Family 2006 Irrevocable Trust	7019 1640 0001 2270 8194	In-Transit
10/31/2020 Kerry Lynn Paape	7019 1640 0001 2270 8347	In-Transit
10/13/2020 Stroube Energy Corporation	7019 1640 0001 2270 8354	In-Transit
9/28/2020 Joe T. Milavec and Cella B. Milavec Revocable Tru	7019 1640 0001 2270 8422	Delivered
10/15/2020 Robert Duncan Cain, Jr. a.k.a. Burly Cain	7019 1640 0001 2270 8439	Delivered
10/6/2020 Salem Pecos Stribling a.k.a. Sam Stribling	7019 1640 0001 2270 8446	Delivered
9/29/2020 Terry Lee Williams	7019 1640 0001 2270 8453	Delivered
9/28/2020 GB Williams Properties, LLC	7019 1640 0001 2270 8460	Delivered
9/28/2020 Veronica Marie Nieto	7019 1640 0001 2270 8514	Delivered
10/5/2020 FlatRock Royalties, LLC	7019 1640 0001 2270 8552	Delivered
10/8/2020 Gregory A. Collier	7019 1640 0001 2270 8576	Delivered
9/30/2020 Hope Royalties, LLC	7019 1640 0001 2270 8590	Delivered
9/28/2020 Linda Sue Richardson	7019 1640 0001 2270 8613	Delivered
9/29/2020 Margaret L. Mehl	7019 1640 0001 2270 8620	Delivered
9/28/2020 Phoenix Four, LLC	7019 1640 0001 2270 8637	Delivered
9/28/2020 Tularosa Oil Company	7019 1640 0001 2270 8668	Delivered
9/28/2020 Mark L. Hensley	7019 1640 0001 2270 8675	Delivered
9/28/2020 John Michael & Marion Richardson	7019 1640 0001 2270 9290	Delivered
10/6/2020 Leslie B. Einstein Trust	7019 1640 0001 2270 9306	Delivered
9/28/2020 William M. Baker and Francine L. Baker Family Tru	7019 1640 0001 2270 9320	Delivered
10/2/2020 George O. Stribling, Trustee for Margaret Stribling	7019 2280 0002 0843 2912	Delivered
9/29/2020 James W. Williams	7019 2280 0002 0843 2936	Delivered
9/29/2020 John D. Stribling	7019 2280 0002 0843 2943	Delivered
9/28/2020 Margaret L. Fate	7019 2280 0002 0843 2516	Delivered
10/2/2020 Margaret M. Stribling	7019 2280 0002 0843 2523	Delivered
9/26/2020 MRC Permian Company	7019 2280 0002 0843 2530	Delivered
9/29/2020 Lanora Sue Williams Allomong	7019 2280 0002 0843 2554	Delivered
9/29/2020 Linda Williams Militello	7019 2280 0002 0843 2561	Delivered
9/28/2020 Lovella Kilman	7019 2280 0002 0843 2578	Delivered
9/26/2020 Williams Living Trust dated March 18, 2008	7019 2280 0002 0843 2585	Delivered
9/26/2020 1836 Royalty Partners, LLC	7019 2280 0002 0843 2592	Delivered
9/28/2020 Christina Elizabeth Guerrero	7019 2280 0002 0843 2615	Delivered
9/29/2020 Uplift Energy LLC	7019 2280 0002 0843 2639	Delivered
9/28/2020 Barbara Lee Backman, Inc.	7019 2280 0002 0843 2646	Delivered
9/29/2020 Brett Guitar Witherspoon	7019 2280 0002 0843 2653	Delivered
•		

9/28/2020 Caki Family Limited Partnership	7019 2280 0002 0843 2660	Delivered
9/28/2020 Caren G. Machell	7019 2280 0002 0843 2677	Delivered
9/28/2020 Caren Gall Machell Exempt Trust	7019 2280 0002 0843 2684	Delivered
9/28/2020 Carol Gibson Trust	7019 2280 0002 0843 2691	Delivered
9/29/2020 CrownRock Minerals, L.P.	7019 2280 0002 0843 2707	Delivered
9/28/2020 Cynthia Rhodes Trust	7019 2280 0002 0843 2714	Delivered
9/30/2020 Earl B. Guitar, Jr. Bypass Trust	7019 2280 0002 0843 2721	Delivered
9/30/2020 Guitar Galusha, L.P.	7019 2280 0002 0843 2738	Delivered
10/1/2020 Guitar Land & Cattle Company, L.P.	7019 2280 0002 0843 2745	Delivered
9/28/2020 JMA Oil Properties, LTD.	7019 1640 0001 2270 8040	Delivered
9/28/2020 John Kelly Guitar	7019 1640 0001 2270 8064	Delivered
9/28/2020 Kelly Woods Leach	7019 1640 0001 2270 8941	Delivered
9/28/2020 Laura Jean Hofer Trust	7019 1640 0001 2270 8958	Delivered
10/2/2020 Lesli Guitar Nichols	7019 1640 0001 2270 8965	Delivered
9/30/2020 Melissa McGee	7019 1640 0001 2270 8972	Delivered
9/29/2020 Murchison-Guitar Family, LP	7019 1640 0001 2270 8989	Delivered
9/28/2020 Polk Land & Minerals, LP	7019 1640 0001 2270 9009	Delivered
9/29/2020 Pressley H. Guitar	7019 1640 0001 2270 9016	Delivered
9/28/2020 Sally Guitar	7019 1640 0001 2270 9023	Delivered
10/1/2020 Santa Elena Minerals, LP	7019 1640 0001 2270 9030	Delivered
9/28/2020 Sharon Guitar Ellis, LLC	7019 1640 0001 2270 9047	Delivered
9/26/2020 Truchas Peaks, LLC	7019 1640 0001 2270 9054	Delivered
9/28/2020 Virginia Nevill Hoff Management Trust	7019 1640 0001 2270 9061	Delivered
10/8/2020 Whitten Guitar Witherspoon	7019 1640 0001 2270 9108	Delivered
9/28/2020 Woods Dickens Ranch, L.P.	7019 1640 0001 2270 9115	Delivered
9/28/2020 Craig Collins	7019 1640 0001 2270 9139	Delivered
9/30/2020 EnCore Permian Holding LP	7019 1640 0001 2270 9153	Delivered
9/28/2020 Evalyn Swearingen Testamentary Trust	7019 1640 0001 2270 9160	Delivered
9/26/2020 Fort Worth Mineral Company, LLC	7019 1640 0001 2270 9177	Delivered
9/28/2020 Grant Allen Swearingen	7019 1640 0001 2270 9184	Delivered
9/28/2020 Jesma Roberta Hopper	7019 1640 0001 2270 9207	Delivered
9/30/2020 Joyce Ann Sasse	7019 1640 0001 2270 9214	Delivered
9/28/2020 Martha Joy Stribling	7019 1640 0001 2270 9276	Delivered
9/30/2020 PetroLima, LLC	7019 2280 0002 0843 2776	Delivered
9/28/2020 Princess Properties, LLC	7019 2280 0002 0843 2783	Delivered
9/28/2020 Ronald Melvin Rogers	7019 2280 0002 0843 2790	Delivered
9/28/2020 Roy G. Barton, Jr. and Claudia R. Barton (JTWROS)	7019 2280 0002 0843 2806	Delivered
9/30/2020 Russell T. Rudy LTD.	7019 2280 0002 0843 2813	Delivered
9/29/2020 Solomon Valley Community Foundation	7019 2280 0002 0843 2837	Delivered
9/29/2020 Susan M. Hinkle	7019 2280 0002 0843 2851	Delivered
9/28/2020 Terry and Carla White Trust dated May 7, 2014	7019 2280 0002 0843 2868	Delivered
9/28/2020 Tim Lilley & Tashina Lilley	7019 1640 0001 2270 7524	Delivered
10/13/2020 Tundra AD3, LP	7019 1640 0001 2270 7531	Delivered
9/29/2020 Kathleen A. Phillips	7019 1640 0001 2270 7548	Delivered
9/28/2020 Thomas B. Stribling Sr. Trust	7019 1640 0001 2270 7555	Delivered
9/28/2020 State of New Mexico	7019 1640 0001 2270 7562	Delivered
9/28/2020 John Michael and Marion Richardson	7019 1640 0001 2270 7586	Delivered
9/28/2020 Chalcolm Exploration, LLC	7019 1640 0001 2270 7593	Delivered
10/16/2020 Tierra Oil Company, LLC	7019 1640 0001 2270 7609	Delivered
9/28/2020 Richardson Mineral and Royalty LLC	7019 1640 0001 2270 7616	Delivered
-,,	1 3 2 2 2 1 3 0 0 0 1 2 2 7 0 7 0 2 0	

9/28/2020 Morris Schertz	7019 1640 0001 2270 7623	Delivered
9/28/2020 Harvard Energy Partners	7019 1640 0001 2270 7630	Delivered
10/5/2020 Tumbler Energy Partners, LLC	7019 1640 0001 2270 7647	Delivered
9/28/2020 The Cress Family Trust, Robert H. Cress Trustee	7019 1640 0001 2270 7654	Delivered
9/29/2020 Linville D. Williams	7019 2280 0002 0843 2950	Delivered
9/28/2020 GB Williams Properties, LLC	7019 1640 0001 2270 7678	Delivered
9/29/2020 James and Troyce Williams	7019 1640 0001 2270 7685	Delivered
9/28/2020 James A. Brown Family Trust Dated April 6, 2011	7019 1640 0001 2270 7692	Delivered
9/28/2020 Browne Family Revocable LivingTrust u/a dated A	7019 1640 0001 2270 7708	Delivered
9/26/2020 Charlotte E. Wells and Kaiulani L. Bumpus (JT)	7019 1640 0001 2270 7722	Delivered
10/3/2020 Stanico Energy Corporation	7019 1640 0001 2270 7746	Delivered
10/3/2020 Highland (Texas) Energyy Company	7019 1640 0001 2270 7760	Delivered
9/29/2020 Kaiser Francis Oil Company	7019 1640 0001 2270 7777	Delivered
9/30/2020 B. Craig Duke	7019 1640 0001 2270 7784	Delivered
11/4/2020 ROCKEWELL ENERGY RESOURCES LLC	7019 1640 0001 2270 7791	Delivered
9/28/2020 Read & Stevens, Inc.	7019 1640 0001 2270 7807	Delivered
9/29/2020 OXY USA WTP Limited Partnership	7019 1640 0001 2270 7821	Delivered
9/26/2020 Marathon Oil Permian, LLC	7019 1640 0001 2270 7838	Delivered
9/28/2020 BX4, LLC	7019 1640 0001 2270 7852	Delivered
9/28/2020 Cheryl Beck	7019 1640 0001 2270 7869	Delivered
9/29/2020 Crystal A. Howard	7019 1640 0001 2270 7883	Delivered
10/8/2020 Danielle Levine-Baum	7019 1640 0001 2270 7890	Delivered
10/8/2020 Darrin M. Margulies Trust	7019 1640 0001 2270 7906	Delivered
10/1/2020 El Rojo, L.L.C.	7019 1640 0001 2270 7920	Delivered
9/28/2020 Emil Berger Trust	7019 1640 0001 2270 7937	Delivered
9/28/2020 Harvey R. Hicks, Jr.	7019 1640 0001 2270 7968	Delivered
9/29/2020 Heather Holesapple Oil, Gas and Mineral Manage	7019 1640 0001 2270 7975	Delivered
10/5/2020 Howard Family Resources, LLC	7019 1640 0001 2270 7982	Delivered
9/26/2020 Joan W. Clem	7019 1640 0001 2270 7999	Delivered
10/5/2020 Joe A. Clem	7019 1640 0001 2270 8002	Delivered
9/28/2020 John Draper Brantley, Jr.	7019 1640 0001 2270 8019	Delivered
9/29/2020 Johnny L. Reid, husband of, & Jackie L. Reid, as JT	7019 1640 0001 2270 8026	Delivered
9/28/2020 Julee Marguiles-Metz	7007 2680 0001 1234 4548	Delivered
10/14/2020 Linda Sue Williams Militello	7007 2680 0001 1234 4555	Delivered
10/2/2020 Margaret Stribling	7007 2680 0001 1234 4562	Delivered
9/28/2020 Mark D. Howard	7007 2680 0001 1234 4579	Delivered
9/27/2020 Pegasus Resources, LLC	7019 1640 0001 2270 8088	Delivered
9/28/2020 Renee Ann Levine-Blonder	7019 1640 0001 2270 8095	Delivered
9/28/2020 Richard Holesapple Revocable Trust	7019 1640 0001 2270 8101	Delivered
10/2/2020 Ross Duncan Properties, LLC	7019 1640 0001 2270 8118	Delivered
9/28/2020 Sammy King Price	7019 1640 0001 2270 8125	Delivered
9/29/2020 Shayna Levine-Hoffman	7019 1640 0001 2270 8132	Delivered
10/8/2020 Solomon N. Grover Trust	7019 1640 0001 2270 8149	Delivered
9/29/2020 Stennis Family Trust H	7019 1640 0001 2270 8156	Delivered
9/26/2020 Tommy Lee Pierce	7019 1640 0001 2270 8163	Delivered
9/26/2020 Tundra AD3, PL	7019 1640 0001 2270 8170	Delivered
9/28/2020 Urquidez Family Living Trust	7019 1640 0001 2270 8187	Delivered
9/29/2020 Brady Lynn Raindl	7019 1640 0001 2270 8187	Delivered
9/28/2020 Brandi Blair Raindl	7019 1640 0001 2270 8200	Delivered
9/26/2020 Brent Mitchell Raindl	7019 1640 0001 2270 8217	Delivered
5/20/2020 DIEHL WHICHEH KAHIUI	1013 1040 0001 22/0 8224	Delivered

9/28/2020 Cynthia Fay Lee	7019 1640 0001 2270 8231	Delivered
9/29/2020 Debra Kay Primera	7019 1640 0001 2270 8248	Delivered
9/28/2020 George McBeath Tracy	7019 1640 0001 2270 8255	Delivered
9/28/2020 Mittie Beth Hayes	7019 1640 0001 2270 8262	Delivered
9/28/2020 Morris E. Schertz	7019 1640 0001 2270 8279	Delivered
9/28/2020 Ricky D. Raindl	7019 1640 0001 2270 8286	Delivered
9/28/2020 Robert Mitchell Raindl	7019 1640 0001 2270 8293	Delivered
9/28/2020 Susie Belle Bindel	7019 1640 0001 2270 8309	Delivered
9/29/2020 Thunder Moon Resources, LLC	7019 1640 0001 2270 8316	Delivered
9/29/2020 CapRock Resources, LLC	7019 1640 0001 2270 8323	Delivered
9/28/2020 Glasgow Oil & Gas Company	7019 1640 0001 2270 8330	Delivered
9/26/2020 William Robert Paape	7019 1640 0001 2270 8361	Delivered
9/28/2020 McMullen Minerals, LLC	7019 1640 0001 2270 8378	Delivered
9/28/2020 BK Exploration Corporation	7019 1640 0001 2270 8385	Delivered
9/26/2020 TLW Investments, LLC	7019 1640 0001 2270 8392	Delivered
9/29/2020 Alpha Permian Resources, LLC	7019 1640 0001 2270 8408	Delivered
9/26/2020 Alpha Energy Partners	7019 1640 0001 2270 8415	Delivered

STATE OF NEW MEXICO ENERGY, MINERALS AND NATURAL RESOURCES DEPARTMENT OIL CONSERVATION DIVISION

APPLICATION FOR SURFACE COMMINGLING SUBMITTED BY CHEVRON USA, INC.

ORDER NO. PLC-711

ORDER

The Director of the New Mexico Oil Conservation Division ("OCD"), having considered the application and the recommendation of the OCD Engineering Bureau, issues the following Order.

FINDINGS OF FACT

- 1. Chevron USA, Inc. ("Operator") submitted a complete application to surface commingle and off-lease measure the oil and gas production ("Application") from the pools, leases, and wells identified in Exhibit A.
- 2. To the extent that ownership is identical, Operator submitted a certification by a licensed attorney or qualified petroleum landman that the ownership in the pools, leases, and wells to be commingled is identical as defined in 19.15.12.7(B) NMAC.
- 3. Operator proposed a method to allocate the oil and gas production to the pools, leases, and wells to be commingled.
- 4. To the extent that ownership is diverse, Operator provided notice of the Application to all persons owning an interest in the oil and gas production to be commingled, including the owners of royalty and overriding royalty interests, regardless of whether they have a right or option to take their interests in kind, and those persons either submitted a written waiver or did not file an objection to the Application.
- 5. Operator provided notice of the Application to the Bureau of Land Management ("BLM") or New Mexico State Land Office ("NMSLO"), as applicable.
- 6. Operator certified the commingling of oil and gas production from the pools, leases, and wells will not in reasonable probability reduce the value of the oil and gas production to less than if it had remained segregated.
- 7. Operator in the notice for the Application stated that it sought authorization to add additional pools, leases, and wells and identified the parameters to make such additions.
- 8. Operator stated that it sought authorization to surface commingle and off-lease measure, as applicable, oil and gas production from an infill well which produces from a pool and spacing unit dedicated to a well identified in Exhibit A.
- 9. Operator submitted or intends to submit one or more proposed communitization agreement(s) ("Proposed Agreement(s)") to the BLM or NMSLO, as applicable, identifying

Order No. PLC-711 Page 1 of 4

the leases to be consolidated into a single pooled area ("Pooled Area"), as described in Exhibit B.

CONCLUSIONS OF LAW

- 10. OCD has jurisdiction to issue this Order pursuant to the Oil and Gas Act, NMSA 1978, §§ 70-2-6, 70-2-11, 70-2-12, 70-2-16, and 70-2-17, and 19.15.12 NMAC.
- 11. Operator satisfied the notice requirements for the Application in accordance with 19.15.12.10(A)(2), (C)(4)(c), and (C)(4)(e) NMAC, as applicable.
- 12. Operator's proposed method of allocation, as modified herein, complies with 19.15.12.10(B)(1) or (C)(1) NMAC, as applicable.
- 13. Commingling of oil and gas production from state, federal, or tribal leases shall not commence until approved by the BLM or NMSLO, as applicable, in accordance with 19.15.12.10(B)(3) and (C)(4)(h) NMAC.
- 14. Operator satisfied the notice requirements for the subsequent addition of pools, leases, and wells in the notice for the Application, in accordance with 19.15.12.10(C)(4)(g) NMAC. Subsequent additions of pools, leases, and wells within Operator's defined parameters, as modified herein, will not, in reasonable probability, reduce the commingled production's value or otherwise adversely affect the interest owners in the production to be added.
- 15. By granting the Application with the conditions specified below, this Order prevents waste and protects correlative rights, public health, and the environment.

<u>ORDER</u>

- 1. Operator is authorized to surface commingle and off-lease measure oil and gas production from the pools, leases, and wells identified in Exhibit A.
 - Operator is authorized to surface commingle and off-lease measure, as applicable, oil and gas production from an infill well producing from the same pool and spacing unit dedicated to a well identified in Exhibit A.
- 2. For each Pooled Area described in Exhibit B, Operator shall submit a Proposed Agreement to the BLM or NMSLO, as applicable, prior to commencing oil and gas production. If Operator fails to submit the Proposed Agreement, this Order shall terminate on the following day.
- 3. No later than sixty (60) days after the BLM or NMSLO approves or denies a Proposed Agreement, Operator shall submit Form C-103 to OCD with a copy of the decision and a description of the approved lands, as applicable. If Operator withdraws or the BLM or NMSLO denies a Proposed Agreement, this Order shall terminate on the date of such action, and Operator shall cease commingling the production from the Pooled Area. If the BLM or NMSLO approves but modifies the Proposed Agreement(s), Operator shall comply with the approved Agreement(s), and no later than sixty (60) days after such decision, Operator shall submit a new surface commingle application to OCD to conform this Order with the

Order No. PLC-711 Page 2 of 4

approved Agreement(s). If OCD denies the new surface commingle application, this Order shall terminate on the date of such action.

- 4. Operator shall allocate the oil and gas production to each lease within a Pooled Area in proportion to the acreage that each lease bears to the entire acreage of the Pooled Area described in Exhibit B.
- 5. The allocation of oil and gas production to an infill well shall be determined in the same manner as oil and gas production to the well dedicated to the pool and spacing unit.
- 6. The allocation of oil and gas production shall be based on the production life of each well as measured for three periods: (a) the initial production period shall be measured from the first production until the earlier of either the peak production rate or thirty (30) days after the first production; (b) the plateau period shall be measured from the end of the initial production period to the peak decline rate; and (c) the decline period shall be measured from the end of the plateau period until the well is plugged and abandoned.

During the initial production period, the oil and gas production for each well identified in Exhibit A shall be allocated using a production curve calculated from a minimum of ten (10) well tests per month, except that any day in which a well test cannot achieve an accurate result due to a temporary change in oil and gas production shall not be included in the computation of time determining the well test schedule. The production curve shall be calculated by interpolating daily production for each day using the known daily production obtained by well tests and shall use a method of interpolation that is at minimum as accurate as maintaining a constant rate of change for each day's production between the known daily production values.

During the plateau period, the oil and gas production for each well identified in Exhibit A shall be allocated using a minimum of three (3) well tests per month.

During the decline period, the oil and gas production for each well identified in Exhibit A shall be allocated as follows: (a) a minimum of three (3) well tests per month when the decline rate is greater than twenty-two percent (22%) per month; (b) a minimum of two (2) well tests per month when the decline rate is between twenty-two percent (22%) and ten percent (10%) per month; and (c) a minimum of one (1) well test per month when the decline rate is less than ten percent (10%) per month.

Upon OCD's request, Operator shall submit a Form C-103 to the OCD Engineering Bureau that contains the decline rate curve and other relevant information demonstrating the production life of a well.

Operator shall conduct a well test by separating and metering the oil and gas production from that well for either (a) a minimum of twenty-four (24) consecutive hours; or (b) a combination of nonconsecutive periods that meet the following conditions: (i) each period shall be a minimum of six (6) hours; and (ii) the total duration of the nonconsecutive periods shall be a minimum of eighteen (18) hours.

Order No. PLC-711 Page 3 of 4

The well test requirements of this Order shall be suspended for any well shut-in for a period that continues for more than fifteen (15) days until the well commences production.

- 7. Operator shall measure the commingled oil at a central tank battery described in Exhibit A in accordance with 19.15.18.15 NMAC or 19.15.23.8 NMAC.
- 8. Operator shall measure the commingled gas at a central delivery point or central tank battery described in Exhibit A in accordance with 19.15.19.9 NMAC, provided however that if the gas is flared, and regardless of whether OCD has granted an exception pursuant to 19.15.18.12(B) NMAC, Operator shall report the gas in accordance with 19.15.18.12(F) NMAC.
- 9. Operator shall calibrate the meters used to measure or allocate oil and gas production in accordance with 19.15.12.10(C)(2) NMAC.
- 10. If the commingling of oil and gas production from any pool, lease, or well reduces the value of the commingled oil and gas production to less than if it had remained segregated, no later than sixty (60) days after the decrease in value has occurred Operator shall submit a new surface commingling application to OCD to amend this Order to remove the pool, lease, or well whose oil and gas production caused the decrease in value. If Operator fails to submit a new application, this Order shall terminate on the following day, and if OCD denies the application, this Order shall terminate on the date of such action.
- 11. Operator may submit an application to amend this Order to add pools, leases, and subsequently drilled wells with spacing units adjacent to or within the tracts commingled by this Order by submitting a Form C-107-B via the OCD Fee Portal in accordance with 19.15.12.10(C)(4)(g) NMAC.
- 12. Operator shall submit Forms C-102 and C-103 to the OCD Engineering Bureau identifying an infill well prior to commingling and off-lease measuring, as applicable, oil and gas production from an infill well with the production from another well.
- 13. Operator shall not commence commingling oil or gas production from state, federal, or tribal leases until approved by the BLM or NMSLO, as applicable.
- 14. OCD retains jurisdiction and reserves the right to modify or revoke this Order as it deems necessary to prevent waste or protect correlative rights, public health, or the environment.

STATE OF NEW MEXICO OIL CONSERVATION DIVISION

RINL	DATE:	3/02/2021	
ADRIENNE SANDOVAL			
DIRECTOR			

Order No. PLC-711 Page 4 of 4

AS/dm

State of New Mexico Energy, Minerals and Natural Resources Department

Exhibit A

Order: PLC-711

Operator: Chevron USA, Inc. (4323)

Central Tank Battery: Culebra Bluff Sec 23 Central Tank Battery

Central Tank Battery Location (NMPM): S/2 SE/4, Section 23, Township 23 South, Range 28 East

Central Tank Battery: Culebra Bluff 26 Compressor Station

Central Tank Battery Location (NMPM): Unit G, Section 26, Township 23 South, Range 28 East Gas Custody Transfer Meter Location (NMPM): Unit G, Section 26, Township 23 South, Range 28 East

Pools Pool Name Pool Code PURPLE SAGE; WOLFCAMP (GAS) 98220 CULEBRA BLUFF; BONE SPRING, SOUTH 15011

	Leases as defined in 19.15.12.7(C) NMAC	
Lease	Location (NMPM)	
Fee	NW/4 NW/4, N/2 NE/4 NW/4, N/2 S/2 NE/4 NW/4	Sec 25-T23S-R28E
Fee	SW/4 NW/4	Sec 25-T23S-R28E
Fee	E/2 SE/4 SW/4, E/2 SE/4 NE/4 SW/4, SW/4 SE/4 NW/4, N/2 SE/4 NW/4, S/2 S/2 NE/4 NW/4	Sec 25-T23S-R28E
Fee	SE/4 SE/4 NW/4	Sec 25-T23S-R28E
Fee	NW/4 SW/4, W/2 NE/4 SW/4, W/2 E/2 NE/4 SW/4	Sec 25-T23S-R28E
Fee	E/2 NE/4 NE/4 SW/4	Sec 25-T23S-R28E
Fee	N/2 SW/4 SW/4	Sec 25-T23S-R28E
Fee	S/2 SW/4 SW/4	Sec 25-T23S-R28E
Fee	W/2 SE/4 SW/4	Sec 25-T23S-R28E
LO 53645	W/2	Sec 36-T23S-R28E
Fee	N/2 SE/4	Sec 14-T23S-R28E
Fee	S/2 SE/4	Sec 14-T23S-R28E
Fee	N/2 NW/4 NE/4, SW/4 NW/4 NE/4	Sec 23-T23S-R28E
Fee	SE/4 NW/4 NE/4	Sec 23-T23S-R28E
Fee	S/2 SW/4 NE/4, NW/4 SW/4 NE/4	Sec 23-T23S-R28E
Fee	NE/4 SW/4 NE/4	Sec 23-T23S-R28E
Fee	E/2 NE/4	Sec 23-T23S-R28E
Fee	NW/4 SE/4	Sec 23-T23S-R28E
Fee	NE/4 SE/4	Sec 23-T23S-R28E
Fee	SW/4 SE/4	Sec 23-T23S-R28E
Fee	SE/4 SE/4	Sec 23-T23S-R28E

Wells				
Well API	Well Name	Location (NMPM)	Pool Code	Train
30-015-46926	CB BERU 23 14 Fee 06 #301H	P-23-23S-28E	15011	
30-015-46927	CB BERU 23 14 Fee 06 #302H	P-23-23S-28E	15011	
30-015-46928	CB BERU 23 14 Fee 06 #401H	P-23-23S-28E	98220	
30-015-46929	CB BERU 23 14 Fee 06 #402H	P-23-23S-28E	98220	
30-015-46930	CB BERU 23 14 Fee 06 #403H	P-23-23S-28E	98220	
30-015-46634	CB CAL 25 36 State Com 08 #302H	D-25-23S-28E	15011	
30-015-46635	CB CAL 25 36 State Com 08 #303H	D-25-23S-28E	15011	
30-015-46631	CB CAL 25 36 State Com 08 #401H	D-25-23S-28E	98220	
30-015-46632	CB CAL 25 36 State Com 08 #402H	D-25-23S-28E	98220	
30-015-46636	CB CAL 25 36 State Com 08 #403H	D-25-23S-28E	98220	

State of New Mexico Energy, Minerals and Natural Resources Department

Exhibit B

Order: PLC-711

Operator: Chevron USA, Inc. (4323)

Pooled Areas

Pooled Area	Location (NMPM)			Pooled Area ID
CA BS NMSLO	W/2 Sec 25 & 36	T23S-R28E	640	Α
CA WC NMSLO	W/2 Sec 25 & 36	T23S-R28E	640	В
Pooled BS WC	E/2 Sec 23, SE/4 Sec 14	T23S-R28E	480	С

Leases Comprising Pooled Areas

Lease	ease Location (NMPM)		Acres	Pooled Area ID
Fee	NW/4 NW/4, N/2 NE/4 NW/4, N/2 S/2 NE/4 NW/4	Sec 25-T23S-R28E	70	Α
Fee	SW/4 NW/4	Sec 25-T23S-R28E	40	Α
Fee	E/2 SE/4 SW/4, E/2 SE/4 NE/4 SW/4, SW/4 SE/4 NW/4, N/2 SE/4 NW/4, S/2 S/2 NE/4 NW/4	Sec 25-T23S-R28E	65	Α
Fee	SE/4 SE/4 NW/4	Sec 25-T23S-R28E	10	Α
Fee	NW/4 SW/4, W/2 NE/4 SW/4, W/2 E/2 NE/4 SW/4 Sec 25-T23S-R28E		70	А
Fee	E/2 NE/4 NE/4 SW/4	Sec 25-T23S-R28E	5	Α
Fee	N/2 SW/4 SW/4	Sec 25-T23S-R28E	20	Α
Fee	S/2 SW/4 SW/4	Sec 25-T23S-R28E	20	Α
Fee	W/2 SE/4 SW/4	Sec 25-T23S-R28E	20	Α
LO 53645	W/2	Sec 36-T23S-R28E	320	Α
Fee	NW/4 NW/4, N/2 NE/4 NW/4, N/2 S/2 NE/4 NW/4	Sec 25-T23S-R28E	70	В
Fee	SW/4 NW/4	Sec 25-T23S-R28E	40	В
Fee	E/2 SE/4 SW/4, E/2 SE/4 NE/4 SW/4, SW/4 SE/4 NW/4, N/2 SE/4 NW/4, S/2 S/2 NE/4 NW/4	Sec 25-T23S-R28E	65	В
Fee	SE/4 SE/4 NW/4	Sec 25-T23S-R28E	10	В
Fee	NW/4 SW/4, W/2 NE/4 SW/4, W/2 E/2 NE/4 SW/4	Sec 25-T23S-R28E	70	В
Fee	E/2 NE/4 NE/4 SW/4	Sec 25-T23S-R28E	5	В
Fee	N/2 SW/4 SW/4	Sec 25-T23S-R28E	20	В
Fee	S/2 SW/4 SW/4	Sec 25-T23S-R28E	20	В
Fee	W/2 SE/4 SW/4	Sec 25-T23S-R28E	20	В
LO 53645	W/2	Sec 36-T23S-R28E	320	В
Fee	N/2 SE/4	Sec 14-T23S-R28E	80	С

Fee	S/2 SE/4	Sec 14-T23S-R28E	80	C
Fee	N/2 NW/4 NE/4, SW/4 NW/4 NE/4	Sec 23-T23S-R28E	30	С
Fee	SE/4 NW/4 NE/4	Sec 23-T23S-R28E	10	С
Fee	S/2 SW/4 NE/4, NW/4 SW/4 NE/4	Sec 23-T23S-R28E	30	С
Fee	NE/4 SW/4 NE/4	Sec 23-T23S-R28E	10	С
Fee	E/2 NE/4	Sec 23-T23S-R28E	80	С
Fee	NW/4 SE/4	Sec 23-T23S-R28E	40	С
Fee	NE/4 SE/4	Sec 23-T23S-R28E	40	С
Fee	SW/4 SE/4	Sec 23-T23S-R28E	40	С
Fee	SE/4 SE/4	Sec 23-T23S-R28E	40	С

<u>District I</u> 1625 N. French Dr., Hobbs, NM 88240 Phone:(575) 393-6161 Fax:(575) 393-0720

811 S. First St., Artesia, NM 88210 Phone:(575) 748-1283 Fax:(575) 748-9720 District III
1000 Rio Brazos Rd., Aztec, NM 87410

Phone:(505) 334-6178 Fax:(505) 334-6170

1220 S. St Francis Dr., Santa Fe, NM 87505 Phone:(505) 476-3470 Fax:(505) 476-3462

State of New Mexico Energy, Minerals and Natural Resources Oil Conservation Division 1220 S. St Francis Dr. **Santa Fe, NM 87505**

CONDITIONS

Action 10665

CONDITIONS OF APPROVAL

Operator:			OGRID:	Action Number:	Action Type:
CHEVRON USA INC	6301 Deauville Blvd	Midland, TX79706	4323	10665	C-107B

OCD Reviewer	Condition
dmcclure	Please review the content of the order to ensure you are familiar with the authorities granted and any conditions of approval.