

January 28, 2021

Attn: Dean McClure NM Oil Conservation Division 1220 South Saint Francis Drive Santa Fe, New Mexico 87505

Re:

Application for Administrative Approval

Off-lease Measurement - Oil only

Dear Mr. McClure,

COG Production LLC respectfully requests approval for off-lease measurement - Oil only for the following well:

Brutus 12 Federal 1H API# 30-015-42609 Red Bluff; Bone Spring, South Ut. P, Sec. 12-T26S-R28E Eddy County, NM

Oil Production:

The oil production from this well may be transported by truck to either the Red Hills Offload Station, located in Unit O, Section 4-T26S-R32E, or the Jal Offload Station, located in Unit D, Section 4-T26S-R37E, Lea County in the event the CTB on lease is over capacity or in the case of battery or pipeline repairs. Oil will remain segregated and will be measured by lact meter when offloading at the Offload Stations.

Notifications have been sent to Working Interest Owners

Please see the enclosed Administrative Application Checklist, C-107-B Application for Off Lease Measurement, plats for referenced wells, site facility diagram, maps with lease boundaries showing wells and facility locations.

Thank you for your attention to this matter. If you have questions or need further information, please email me at <u>jbarron@concho.com</u> or call 575.748.6974.

Sincerely,

Jeanette Barron

Regulatory Technician II

Released to Imaging: 5/3/2021 5:45:14 PM

	_	
	6	1
	_	ú
		٠,
	•	
	-	
		7
		ı
	V	
	c.	į
	$\overline{}$	a
		3
		١
	V	3
	-	١
	٠	
		¢
	4	k
	- ^	
	-	
		1
	0	Ì
	_	٦
	Ġ	١,
	_	۰
		3
	•	١
	લ	,
	œ	٦
	Ξ,	•
	0	
	`	٦
		•
	-	٩
	٠	
		•
	_	۱
		١
	- 1	7
		٦
		ø
	\sim	L
		3
	•	ř
	_	
	-	١
	Ē	
		2
		۰
- 1		s
	7	
	0	
	- 14	u
	001	ĺ
	•	è
	0	ę
	~	٥
	-	1
	- 4	ď
	Roco	ú
	-	
		1

RECEIVED:	REVIEWER:	TYPE:	APP NO:	
		ABOVE THIS TABLE FOR OCD DIVI	SION USE ONLY	
	NEW MEXIC	O OIL CONSERVA	TION DIVISION	
		cal & Engineering		
	1220 South St. Fre	ancis Drive, Santa	Fe, NM 87505	
	A DAAINIICTD	ATIVE APPLICATIO	N CHECKHET	
THIS	CHECKLIST IS MANDATORY FOR AL			IVISION RULES AND
	REGULATIONS WHICH RE	QUIRE PROCESSING AT THE D	IVISION LEVEL IN SANTA FE	
Applicant: COG Pro	oduction, LLC		OGRID	Number: 217955
Well Name: Brutus			API: 30-01	
Pool: Red Bluff; Bone				de: 51010
		· · ·		
SUBMIT ACCUR	ATE AND COMPLETE INF	_		TYPE OF APPLICATION
		INDICATED BELOV	V	
	ICATION: Check those			
	n – Spacing Unit – Simult			
	NSL □ NSP _{(PR}	OJECT AREA) LNSP	(PRORATION UNIT) SD	
B. Check o	one only for [1] or [1]			
	nmingling – Storage – M	easurement		
]dhc □ctb □pl	.C □PC □OL		
	ction – Disposal – Pressu		•	
L]WFX □PMX □SV	VD IPI EO	R PPR	FOR OCD ONLY
2) NOTIFICATION	N REQUIRED TO: Check t	those which apply		FOR OCD ONLI
•	t operators or lease hold			Notice Complete
	lty, overriding royalty ov		ers	Application
	cation requires publishe			Content
	cation and/or concurre			Complete
	cation and/or concurre ce owner	eni approvai by bliv	1	·
	Il of the above, proof of	notification or pub	lication is attached	d, and/or,
_	otice required .	·		
	N: I hereby certify that to e approval is accurate of			
	nat no action will be tak			
	are submitted to the Div		on on a no roquire	a momanon and
N	ote: Statement must be complet	ed by an individual with m	annagerial and/or supervi	sow canacity
.,	oral orale ment and complete	ou by an marriadal will in	ianagenarano, or supervi	sory capacity.
			01/28/21	
Jeanette Barron			Date	·-
Print or Type Name	·			
-			575-746-6974	
			Phone Number	
Mentte Kon	M			
Sanature	<u> </u>		jbarron@concho.com e-mail Address	
y granale			G-IIIGII AUGI 633	

Received by OCD: 1/28/2021 4:16:26 PM

E-MAIL ADDRESS: jbarron@concho.com

District I 1625 N. French Drive, Hobbs, NM 88240 District II 811 S. First St., Artesia, NM 88210 <u>District III</u> 1000 Rio Brazos Road, Aztec, NM 87410 District IV 1220 S. St Francis Dr. Santa Fe, NM 87505

State of New Mexico Energy, Minerals and Natural Resources Department

OIL CONSERVATION DIVISION

1220 S. St Francis Drive Santa Fe, New Mexico 87505

Form C-107-B Revised August 1, 2011

Released to Imaging: 5/3/2021 5:45:14 PM

Submit the original application to the Santa Fe office with one copy to the appropriate District Office.

APPLICA	TION I	OR SURFACE	COMMINGLING	(DIVERSE	OWNERSHIP)	
OPERATOR NAME:	COG Pro	duction LLC	8400 I		y 216	
OPERATOR ADDRESS:	2208 W N	1ain Street, Artesia, N	ew Mexico 88210			
APPLICATION TYPE:			· · ·			
☐ Pool Commingling ☐ Lease C	omminglin	g Pool and Lease Cor	nmingling SOff-Lease	Storage and Measur	ement (Only if not Surfac	e Commingled)
LEASE TYPE:		State	ral			
Is this an Amendment to exist						
Have the Bureau of Land Man	agement ((BLM) and State Land	office (SLO) been not	tified in writing o	of the proposed comm	ingling
☐Yes ☐No				_		
			L COMMINGLIN s with the following in			
(1) Pool Names and Codes		Gravities / BTU of Non-Commingled Production	Calculated Gravities / BTU of Commingled Production		Calculated Value of Commingled Production	Volumes
	i					
(2) Are any wells producing at t						
 Pool Name and Code. Is all production from same 	source of s	Please attach sheets	SE COMMINGLIN s with the following in			
(3) Has all interest owners been r (4) Measurement type:	_	certified mail of the prop Other (Specify)	osed commingling?	□Yes □N	0	
			LEASE COMMIN s with the following in			
(1) Complete Sections A and E.						
	(D		ORAGE and MEA			
 Is all production from same Include proof of notice to all 		upply? ⊠Yes □No				
	(E) AD		RMATION (for all swith the following in		pes)	
(1) A schematic diagram of faci		ing legal location.				
(2) A plat with lease boundaries(3) Lease Names, Lease and We			ons. Include lease numbe	ers if Federal or Sta	te lands are involved.	
I hereby certify that the information	n above is	true and complete to the	best of my knowledge an	d belief		
SIGNATURE: Jegalte E)	-	TLE: Regulatory Technic		DATE:/&	18/21
TYPE OR PRIMT NAME Jeanette	e Barron	TELEPHONE NO.:	<u>575.748.6974</u>		•	

District I
1625 N. French Dr., Hobbs, NM 88240
Phone: (575) 393-6161 Fax (575) 393-0720
District II
811 S. First St., Artesia, NM 88210
Phone: (575) 748-1283 Fax (575) 748-9720
District III
1000 Rio Brazos Road, Aztec, NM 87410
Phone: (505) 334-6178 Fax (505) 334-6170
District IV
1220 S. St. Francis Dr., Santa Fe, NM 87505
Phone: (505) 476-3460 Fax (505) 476-3462

State of New Mexico Energy, Minerals & Natural Resources Department OIL CONSERVATION DIVISION 1220 South St. Francis Dr. Santa Fe, NM 87505

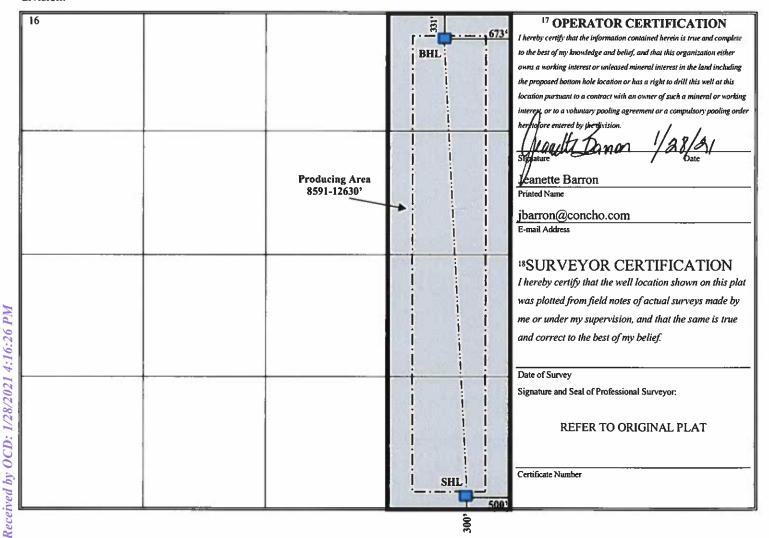
Form C-102 Revised August 1, 2011 Submit one copy to appropriate District Office

AMENDED REPORT
(As Drilled)

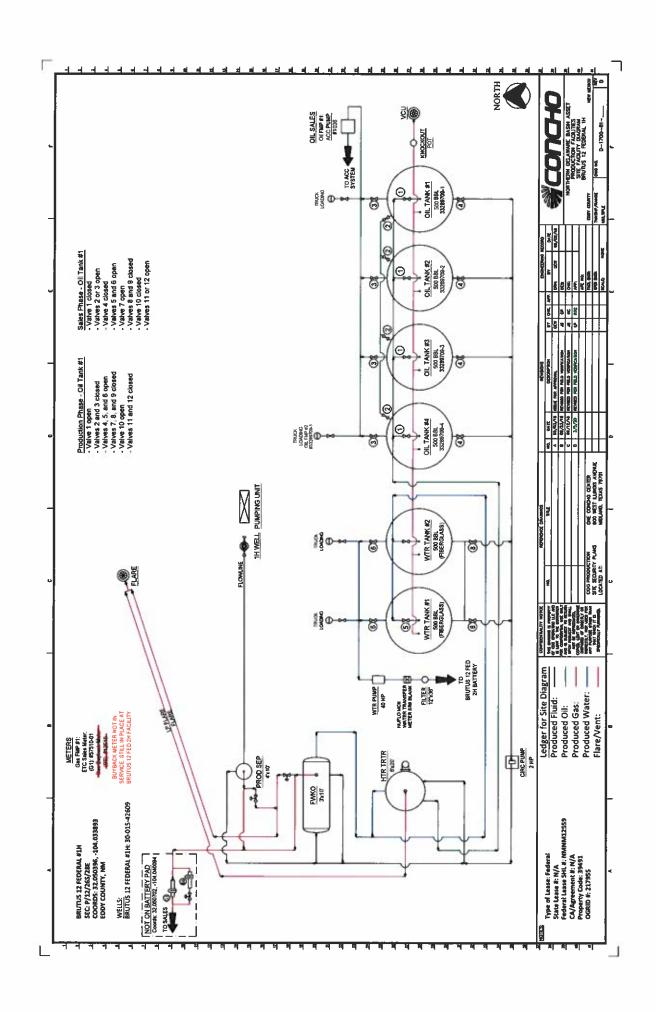
WELL LOCATION AND ACREAGE DEDICATION PLAT

1,	API Numbei	r		² Pool Code			³ Pool Na	me		
30-	015-4260	09		51010		Red Bluff; Bone Spring, South				
⁴ Property C	ode				5 Property	Name			⁶ Well Number	
39491	j				Brutus 12 l	Federal		[1H	
⁷ OGRID N	Vo.				⁸ Operator	Name			⁹ Elevation	
21795	5			COG Production LLC 2936' GR				2936' GR		
					10 Surface	Location		•		
UL or lot no.	Section	Township	Range	Lot Idn	Feet from the	North/South line	Feet from the	East/West line County		
P	12	26S	28E		300	South 500 East Eddy				
			11 Bo	ottom Ho	le Location I	f Different From	m Surface		<u> </u>	
UL or lot no.	Section	Township	Range	Lot Idn	Feet from the	North/South line	Feet from the	East/West line	County	
A	12	26S	28E		331	North	673	East Eddy		
Dedicated Acres	13 Joint or	Infill It Co	onsolidation	Code 15 Ore	der No.	1			•	
160										

No allowable will be assigned to this completion until all interests have been consolidated or a non-standard unit has been approved by the division.

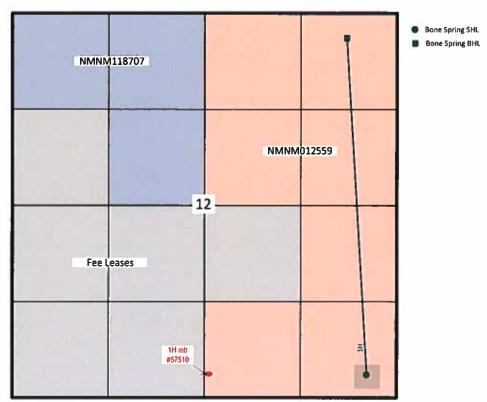


Received by OCD: 1/28/2021 4:16:26 PM

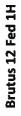


Released to Imaging: 5/3/2021 5:45:14 PM

Brutus 12 Fed Wells



Sec. 12-T26S-R28E Eddy County, NM

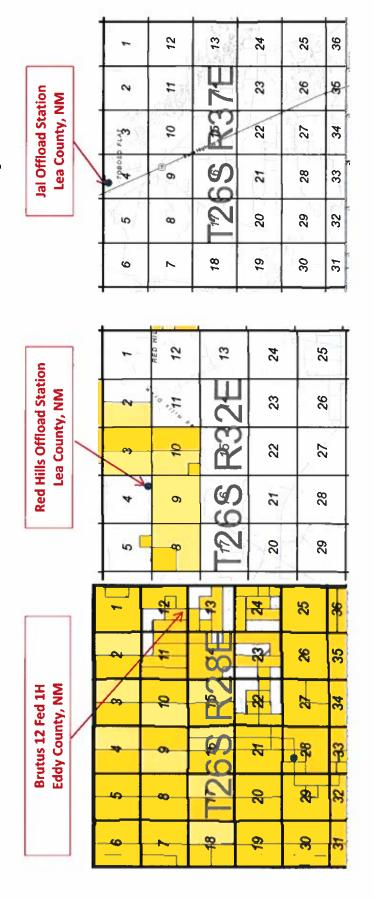




Brutus 12 Federal #1H

Ø

Red Hills and Jal Offload Station Map



			BRUTUS FED 1H					
Date Sent	Initials	Name	Address	City	State	State ZipCode	Certified Return Receipt No.	Delivered
01.28.21	18	B OXY USA INC	5 Greenway Plaza, Suite 110	Houston TX 77046	ř		7017 3040 0000 1206 4715	
01.28.21	JB	BLM	620 E. Green Street	Carlsbad NM 88220	NM		7017 3040 0000 1206 4722	

			BRUTUS FED 1H					
Date Sent	Initiais	Name	Address	City	State	State ZipCode	Certified Return Receipt No.	Delivered
04.12.21	86	OXY USA INC	5 Greenway Plaza, Suite 110	Houston	¥	TX 77046	7017 3040 0000 1205 1326	

From: Barron, Jeanette
To: McClure, Dean, EMNRD

Subject: [EXT] RE: [EXTERNAL]RE: off-lease measurement application OLM-230

Date:Monday, April 12, 2021 3:34:38 PMAttachments:Brutus 12 Fed 1H Certified Mail 04.12.21.pdf

Hello Dean,

Please see attached certified letter info mailed out 04.12.21.

Thank you,

Jeanette Barron | Regulatory Technician II, Delaware Basin NM Regulatory | ConocoPhillips

O: 575-748-6974 | **C**: 575-703-7411 | 2208 W. Main Street, Artesia, New Mexico

From: McClure, Dean, EMNRD < Dean. McClure@state.nm.us>

Sent: Monday, February 22, 2021 9:03 AM

To: Barron, Jeanette < Jeanette. Barron@conocophillips.com >

Subject: [EXTERNAL]RE: off-lease measurement application OLM-230

Hello Jeanette.

If Oxy has not received notice, then you will need to resend it; however, this will restart the notice period. Diversely if the notice period is of concern, then you could ask Oxy to supply you with a written statement indicating they have no objections to the application which will make there be no notice period.

Dean McClure

Petroleum Engineer, Oil Conservation Division New Mexico Energy, Minerals and Natural Resources Department (505) 469-8211

From: Barron, Jeanette < <u>Jeanette.Barron@conocophillips.com</u>>

Sent: Monday, February 22, 2021 7:03 AM

To: McClure, Dean, EMNRD < <u>Dean.McClure@state.nm.us</u>> **Subject:** [EXT] RE: off-lease measurement application OLM-230

Good morning Dean,

I am here at the office today and I do not have a green card for OXY. ② I have reached out to owner relations to get a phone number, I will try and contact someone to see if they can verify they have received the information.

Should I not get an answer what would you prefer us to do?

Thank you,

Jeanette Barron | Regulatory Technician II, Delaware Basin NM Regulatory | ConocoPhillips

O: 575-748-6974 | **C**: 575-703-7411 | 2208 W. Main Street, Artesia, New Mexico

From: McClure, Dean, EMNRD < Dean.McClure@state.nm.us>

Sent: Wednesday, February 17, 2021 5:07 PM **To:** Jeanette Barron < <u>JBarron@concho.com</u>>

Subject: [External] off-lease measurement application OLM-230

CAUTION: This email originated from outside of the organization. Do not click links or open attachments unless you recognize the sender and know the content is safe.

**** External email. Use caution. ****

Ms. Barron,

I am reviewing off-lease measurement application OLM-230 which involves the Brutus 12 Federal 1H Battery operated by COG Production, LLC (217955).

Please confirm that the following person has received notice of this application:

2/5/2021 OXYUSAINC

7017 3040 0000 1206 4715

In-Transit

Dean McClure
Petroleum Engineer, Oil Conservation Division
New Mexico Energy, Minerals and Natural Resources Department
(505) 469-8211

From: Engineer, OCD, EMNRD
To: Barron, Jeanette

Cc: McClure, Dean, EMNRD; Simmons, Kurt, EMNRD; Hawkins, James, EMNRD; Bratcher, Mike, EMNRD; Powell,

Brandon, EMNRD; lisa@rwbyram.com; Glover, James; Paradis, Kyle O; Walls, Christopher

Subject: Approved Administrative Order OLM-230 **Date:** Monday, May 3, 2021 5:31:57 PM

Attachments: OLM230 Order.pdf

NMOCD has issued Administrative Order OLM-230 which authorizes COG Production, LLC (217955) to surface commingle or off-lease measure, as applicable, the following wells:

Well API	Well Name	Location (NMPM)	Pool Code
30-015-42609	Brutus 12 Federal #1H	P-12-26S-28E	51010

The administrative order is attached to this email and can also be found online at OCD Imaging.

Please review the content of the order to ensure you are familiar with the authorities granted and any conditions of approval.

Dean McClure
Petroleum Engineer, Oil Conservation Division
New Mexico Energy, Minerals and Natural Resources Department
(505) 469-8211

State of New Mexico Energy, Minerals and Natural Resources Department

Notice

Order: OLM-230

Operator: COG Production, LLC (217955)

Publication Date:

Date Sent: 1/28/2021

		Noticed Pers	ons	
Date		Person	Certified Tracking Number	Status
2/5/2021	OXYUSAINC		7017 3040 0000 1206 4715	In-Transit
2/1/2021	BLM		7017 3040 0000 1206 4722	Delivered
		Notice sent on 4/1	2/2021	
4/15/2021	Oxy USA, Inc.		7017 3040 0000 1205 1326	Delivered
			_	
			_	

STATE OF NEW MEXICO ENERGY, MINERALS AND NATURAL RESOURCES DEPARTMENT OIL CONSERVATION DIVISION

APPLICATION FOR OFF-LEASE MEASUREMENT SUBMITTED BY COG PRODUCTION, LLC

ORDER NO. OLM-230

ORDER

The Director of the New Mexico Oil Conservation Division ("OCD"), having considered the application and the recommendation of the Engineering Bureau, issues the following Order.

FINDINGS OF FACT

- 1. COG Production, LLC ("Applicant") submitted a complete application to off-lease measure the oil production ("Application") from the wells, pool, and lease identified in Exhibit A.
- 2. Applicant provided notice of the Application to all persons owning a working interest in the oil production to be off-lease measured in accordance with 19.15.23.9(A)(5) NMAC, and those persons either submitted a written waiver or did not file an objection to the Application.
- 3. Applicant provided notice of the Application to the Bureau of Land Management or New Mexico State Land Office, as applicable.

CONCLUSIONS OF LAW

- 4. OCD has jurisdiction to issue this Order pursuant to the Oil and Gas Act, NMSA 1978, §§ 70-2-6, 70-2-11, 70-2-12, and 19.15.23 NMAC.
- 5. Applicant satisfied the notice requirements for the Application in accordance with 19.15.23.9(A)(5) NMAC.
- 6. By granting the Application with the conditions specified below, this Order prevents waste and protects correlative rights, public health, and the environment.

ORDER

- 1. Applicant is authorized to off-lease measure oil production from the wells, pool, and lease identified in Exhibit A.
- 2. The oil production from the wells identified in Exhibit A shall be physically separated from the oil production from other wells and no commingling of production from different leases shall occur in accordance with 19.15.23.9(A)(3) NMAC and 19.15.23.9(A)(4) NMAC, except as otherwise provided in order(s) issued by OCD.
- 3. Applicant shall measure the commingled oil at a central tank battery described in Exhibit A in accordance with 19.15.18.15 NMAC or 19.15.23.8 NMAC.

Order No. OLM-230 Page 1 of 2

- 4. Applicant shall calibrate the meters used to measure or allocate oil production in accordance with 19.15.12.10(C)(2) NMAC.
- 5. OCD retains jurisdiction and reserves the right to modify or revoke this Order if it is deemed necessary to prevent waste or protect correlative rights, public health, or the environment.

STATE OF NEW MEXICO OIL CONSERVATION DIVISION

DATE: 5/03/2021
ADRIENNE SANDOVAL

AS/dm

DIRECTOR

Order No. OLM-230 Page 2 of 2

State of New Mexico Energy, Minerals and Natural Resources Department

Exhibit A

Order: OLM-230

Operator: COG Production, LLC (217955)

Central Tank Battery: Brutus 12 Federal 1H Battery

Central Tank Battery Location (NMPM): Unit P, Section 12, Township 26 South, Range 28 East

Central Tank Battery: Red Hills Offload Station

Central Tank Battery Location (NMPM): Unit O, Section 4, Township 26 South, Range 32 East

Central Tank Battery: Jal Offload Station

Central Tank Battery Location (NMPM): Unit D, Section 4, Township 26 South, Range 37 East

Gas Custody Transfer Meter Location (NMPM):

	Pools			
	Pool Name	Pool Code		
	RED BLUFF; BONE SPRING, SOUT	H 51010		
	Leases as defined in 19.1	5.12.7(C) NMAC		
Lease		Location (NMPM)		
NMNM 012559 E/2 E/2			Sec 12-T2	6S-R28E
Well API	Wells Well Name	Location (NMPM)	Pool Code	Train
30-015-42609	Brutus 12 Federal #1H	P-12-26S-28E	51010	

<u>District I</u> 1625 N. French Dr., Hobbs, NM 88240 Phone:(575) 393-6161 Fax:(575) 393-0720

811 S. First St., Artesia, NM 88210 Phone:(575) 748-1283 Fax:(575) 748-9720

District III
1000 Rio Brazos Rd., Aztec, NM 87410 Phone:(505) 334-6178 Fax:(505) 334-6170

1220 S. St Francis Dr., Santa Fe, NM 87505 Phone:(505) 476-3470 Fax:(505) 476-3462

State of New Mexico Energy, Minerals and Natural Resources Oil Conservation Division 1220 S. St Francis Dr. **Santa Fe, NM 87505**

CONDITIONS

Action 16122

CONDITIONS OF APPROVAL

Operator:			OGRID:	Action Number:	Action Type:
COG OPERATING LLC	600 W Illinois Ave	Midland, TX79701	229137	16122	C-107B

OCD Reviewer	Condition
dmcclure	Please review the content of the order to ensure you are familiar with the authorities granted and any conditions of approval.