# NSL

## Initial

# Application

RECEIVED: 04/20	/21 REVIEWER: I	LRL	TYPE: NSL	APP NO: pLE	L2112533653				
ABOVE THIS TABLE FOR OCD DIVISION USE ONLY NEW MEXICO OIL CONSERVATION DIVISION - Geological & Engineering Bureau – 1220 South St. Francis Drive, Santa Fe, NM 87505									
	ADMINISTRATIVE APPLICATION CHECKLIST								
THIS			TRATIVE APPLICATIONS FO CESSING AT THE DIVISION		DIVISION RULES AND				
Applicant: EOG Res	sources, Inc.			OGRID	Number: <u>7377</u>				
Vell Name: Heartt	nrob 17 State Com #205H	[ well		API: 30-02	25-47141				
<b>OOI:</b> Triple X; Bone Sp	oring, West			Pool Co	ode: 96674				
A. Location	ICATION: Check - Spacing Unit - NSL	- Simultaneous NSP(project area)	Dedication						
[   ] Com ]	mingling – Stora	ge – Measurer PLC - Pressure Incre	ment  PC	□OLM Oil Recovery □PPR	FOR OCD ONLY				
A. Offse B. Roya C. Appli D. Notifi E. Notifi F. Surfa G. For a	N REQUIRED TO: ( t operators or lead ty, overriding roy cation requires p cation and/or co cation and/or co cation and/or co ce owner l of the above, p otice required	ase holders yalty owners, re published notic oncurrent app oncurrent app	evenue owners ce roval by SLO	ion is attache	<ul> <li>Notice Complete</li> <li>Application Content Complete</li> <li>d, and/or,</li> </ul>				
administrative	e approval is <b>acc</b>	urate and co	rmation submitte <b>mplete</b> to the be this application u	st of my know	•				

notifications are submitted to the Division.

Note: Statement must be completed by an individual with managerial and/or supervisory capacity.

Kaitlyn A. Luck

Print or Type Name

tophell

Signature

4/20/2021 Date

505-954-7286

Phone Number

kaluck@hollandhart.com e-mail Address

Released to Imaging: 5/19/2021 3:17:09 PM



Kaitlyn A. Luck Phone (505) 954-7286 kaluck@hollandhart.com

April 20, 2021

#### VIA ONLINE FILING

Adrienne Sandoval Oil Conservation Division New Mexico Department of Energy, Minerals and Natural Resources 1220 South Saint Francis Drive Santa Fe, New Mexico 87505

### Re: Application of EOG Resources, Inc. for administrative approval of an unorthodox well location for its Heartthrob 17 State Com #205H well in the E/2 of Section 17, Township 24 South, Range 33 East, N.M.P.M., Lea County, New Mexico.

Dear Ms. Sandoval:

EOG Resources, Inc. (OGRID No. 7377) seeks administrative approval of an unorthodox well location for its **Heartthrob 17 State Com #205H well** (API No. 30-025-47141) to be completed within the Triple X; Bone Spring, West Pool [96674], underlying the E/2 Sections 17 and 14, Township 24 South, Range 33 East, N.M.P.M., Lea County, New Mexico.

This well is to be drilled and completed at a <u>surface location</u> 680 feet from the north line and 1,354 feet from the east line (Unit B) of Section 17. The <u>first take point</u> is located 100 feet from the north line and 2,313 feet from the east line (Unit B) of Section 17, and the <u>last take point</u> is located 100 feet from the south line and 2,313 feet from the east line (Unit C) of Section 17.

Since this acreage is governed by the Division's statewide rules, the completed interval for this well will be unorthodox because it is closer than the standard offsets to the western boundary of the spacing unit. Approval of the unorthodox completed interval will allow EOG to use their preferred well spacing plan for horizontal wells in this area and thereby prevent waste.

**Exhibit A** is a Form C-102, together with an as-drilled plat, showing the completed interval of the proposed **Heartthrob 17 State Com #205H well** encroaches on the spacing unit/tracts to the west in the W/2 of said Section 17.

T 505.988.4421 F 505.983.6043 110 North Guadalupe, Suite 1, Santa Fe, NM 87501-1849 Mail to: P.O. Box 2208, Santa Fe, NM 87504-2208 www.hollandhart.com

Alaska Montana Utah Colorado Nevada Washington, D.C. Idaho New Mexico Wyoming **Exhibit B** is a plat for Section 17 that shows the proposed **Heartthrob 17 State Com #205H well** in relation to adjoining spacing unit/tracts to the west.

Ownership is diverse between the subject spacing unit and the affected spacing unit/tracts to the west. **Exhibit** C is a list of the "affected parties" to this application and proof that a copy of this application with all attachments has been sent by certified mail to each affected party advising that any objections must be filed in writing with the Division within 20 days from the date the Division receives the application.

**Exhibit D** is a statement from a petroleum engineer providing justification for the needed exception.

Your attention to this matter is appreciated.

Sincerely,

Kaitlyn A. Luck ATTORNEY FOR EOG RESOURCES, INC.

T 505.988.4421 F 505.983.6043 110 North Guadalupe, Suite 1, Santa Fe, NM 87501-1849 Mail to: P.O. Box 2208, Santa Fe, NM 87504-2208 www.hollandhart.com

Alaska

Montana Nevada New Mexico

Utah

Wyoming

Washington, D.C.

Received by OCD: 4/20/2021 4:46:05 PM

1625 N. French Dr., Hobbs, NM 88240 Phone: (575) 393-6161 Fax: (575) 393-0720

Phone: (575) 748-1283 Fax: (575) 748-9720

1220 S. St. Francis Dr., Santa Fe, NM 87505

Phone: (505) 476-3460 Fax: (505) 476-3462

1000 Rio Brazos Road, Aztec, NM 87410 Phone: (505) 334-6178 Fax: (505) 334-6170

811 S. First St., Artesia, NM 88210

District I

District II

District III

District IV

#### EXHIBIT A

Page 5 of 12

FORM C-102 Revised August 1, 2011 Submit one copy to appropriate

District Office

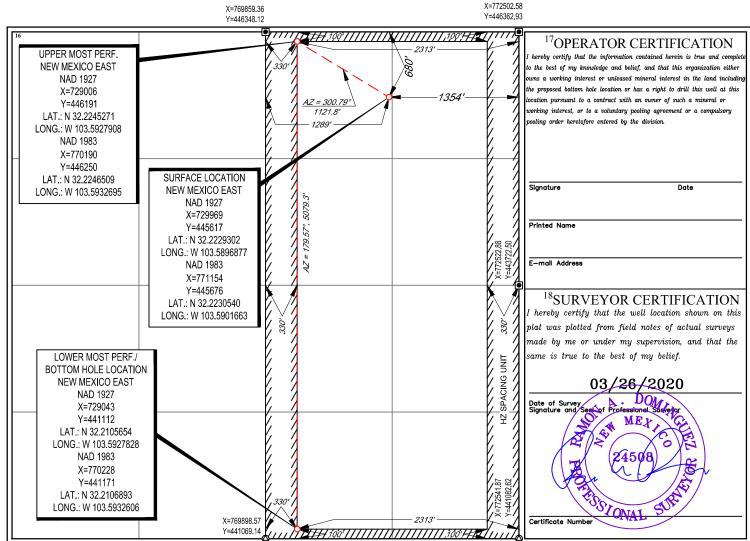
AMENDED REPORT

#### State of New Mexico Energy, Minerals & Natural Resources Department OIL CONSERVATION DIVISION 1220 South St. Francis Dr. Santa Fe, NM 87505

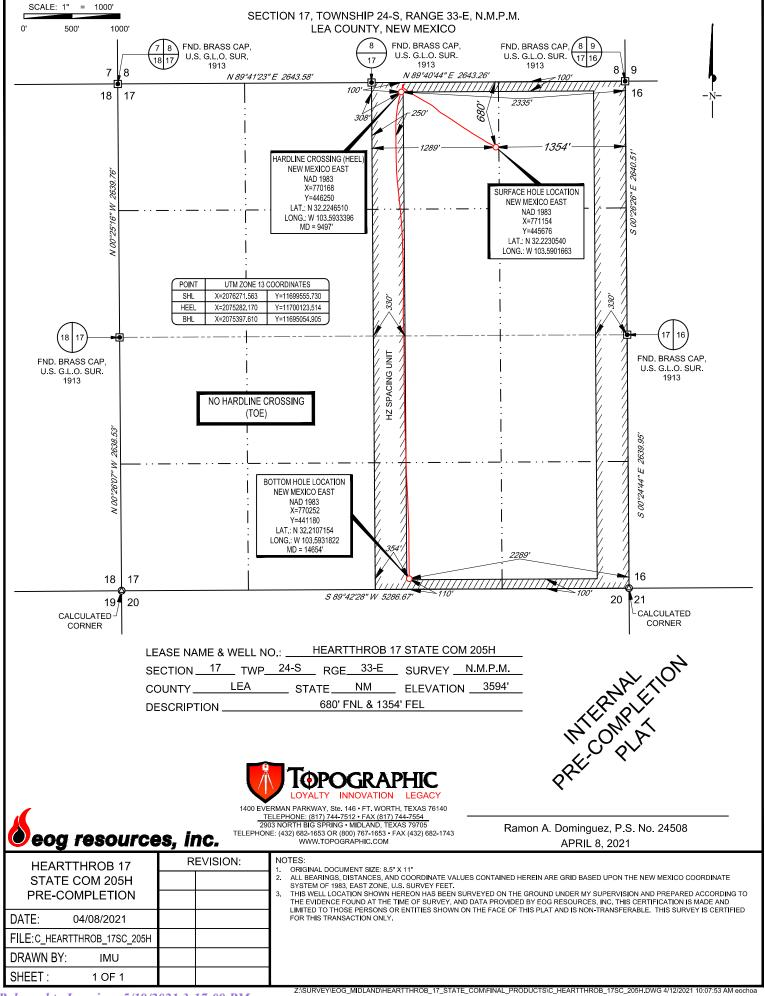
#### WELL LOCATION AND ACREAGE DEDICATION PLAT

Ari Number				Pool Code			Pool Ina	me			
<sup>4</sup> Property Code					<sup>5</sup> Property N	6,	<sup>6</sup> Well Number				
HE.					TTHROB 17		#205H				
<sup>7</sup> OGRID No.					<sup>8</sup> Operator N		<sup>9</sup> Elevation				
	EOG RESOURCES, INC. 3593'								3593'		
	<sup>10</sup> Surface Location										
UL or lot no.	Section	Township	Range	Range Lot Idn Feet from the North/South line Feet from the East/West line							
B	17	24-S	33-E	—	680'	NORTH	1354'	EAST	LEA		
<sup>11</sup> Bottom Hole Location If Different From Surface											
UL or lot no.	Section	Township	Range	Lot Idn	Feet from the	North/South line	Feet from the	East/West line	County		
0	17	24-S	33-E	-	100'	SOUTH	2313'	EAST	LEA		
<sup>12</sup> Dedicated Acres 320.00	<sup>13</sup> Joint or I	Infill <sup>14</sup> Co	nsolidation Co	de <sup>15</sup> Ord	er No.						

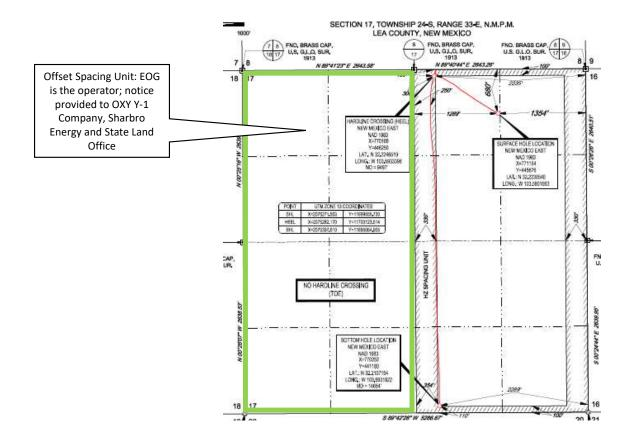
No allowable will be assigned to this completion until all interests have been consolidated or a non-standard unit has been approved by the division.



Released to Imaging: 5/19/2021 3:17:09 PM SISURVEYLEOG\_MIDLAND/HEARTTHROB\_17\_STATE\_COM/FINAL\_PRODUCTS/LO\_HEARTTHROB\_17SC\_205H\_REV2.DWG 4/14/2020 9:55:32 AM rdomingue



Released to Imaging: 5/19/2021 3:17:09 PM



#### **EXHIBIT B**



April 5, 2020

#### **Certification of Ownership**

I have reviewed the ownership of the oil and gas leasehold in Section 17-24S-33E, Lea County, New Mexico, for purposes of the unorthodox location for EOG's Heartthrob 17 State Com #205H well located in the NW/4NE/4 of Section 17-24S-33E. As of the date of this letter, the affected parties are:

- EOG Resources, Inc. 5509 Champions Dr. Midland, TX 79706
- 2. Sharbro Energy, LLC P.O. Box 840 Artesia, NM 88211
- OXY Y-1 Company
   5 Greenway Plaza. Suite 110 Houston, TX 77046
- New Mexico State Land Office P.O. Box 1148 Santa Fe, NM 87504

Sincerely,

EOG Resources, Inc.

ILY-

Reece Cook Senior Landman

#### **EXHIBIT C**



Kaitlyn A. Luck Phone (505) 954-7286 kaluck@hollandhart.com

April 20, 2021

#### <u>VIA CERTIFIED MAIL</u> <u>RETURN RECEIPT REQUESTED</u>

#### **TO: ALL AFFECTED PERSONS**

Re: Application of EOG Resources, Inc. for administrative approval of an unorthodox well location for its Heartthrob 17 State Com #205H well in the E/2 of Section 17, Township 24 South, Range 33 East, N.M.P.M., Lea County, New Mexico.

Ladies and Gentlemen:

Enclosed is a copy of the above-referenced application which was filed with the New Mexico Oil Conservation Division on this date. Any objection to this application must be filed in writing within twenty days from this date with the applicant and the New Mexico Oil Conservation Division, 1220 South St. Francis Drive, Santa Fe, New Mexico, 87505. If no objection is received within this twenty-day period, this application may be approved administratively by the Division.

If you have any questions about this application, please contact the following:

Reece Cook EOG Resources, Inc. (432) 848-9216 Reece\_Cook@eogresources.com

Sincerely,

Kaitlyn A. Luck ATTORNEY FOR EOG RESOURCES, INC.

T 505.988.4421 F 505.983.6043 110 North Guadalupe, Suite 1, Santa Fe, NM 87501-1849 Mail to: P.O. Box 2208, Santa Fe, NM 87504-2208 www.hollandhart.com

Alaska Colorado Idaho Montana Nevada New Mexico

Utah

Wyoming

Washington, D.C.

Released to Imaging: 5/19/2021 3:17:09 PM

Parentl	Mail	Name	DeliveryAddress	City	ST	Zip	MailClass	TrackingNo	Well
D	Date								
31309	04/20	Sharbro Energy, LLC	PO Box 840	Artesia	NM	88211-	Certified with Return	94148118987	70359 - EOG - Heartthrob 205H NSL -
	/2021					0840	Receipt (Signature)	65896702704	notice list - 1
31309	04/20	OXY Y-1 Company	5 Greenway Plz	Houston	ΤХ	77046-	Certified with Return	94148118987	70359 - EOG - Heartthrob 205H NSL -
	/2021		Ste 110			0521	Receipt (Signature)	65896702797	notice list - 2
31309	04/20	New Mexico State Land	PO Box 1148	Santa Fe	NM	87504-	Certified with Return	94148118987	70359 - EOG - Heartthrob 205H NSL -
	/2021	Office				1148	Receipt (Signature)	65896702742	notice list - 3



April 5, 2021

Re: EOG Resources NSL Application Heartthrob 17 State Com #205H

To whom it may concern:

A non-standard location is necessary to develop the Leonard formation in this section in an efficient and economic manner. A non-standard location optimizes pressures related to the completion and production drawdown of the wells and is expected to yield a higher ultimate recovery than a standard location, thereby preventing waste and protecting correlative rights.

Sincerely,

EOG Resources Tim Davis Reservoir Engineer

avia

#### **EXHIBIT D**

District I 1625 N. French Dr., Hobbs, NM 88240

District II

District IV

Phone:(575) 393-6161 Fax:(575) 393-0720

811 S. First St., Artesia, NM 88210 Phone:(575) 748-1283 Fax:(575) 748-9720

Phone:(505) 334-6178 Fax:(505) 334-6170

1220 S. St Francis Dr., Santa Fe, NM 87505 Phone:(505) 476-3470 Fax:(505) 476-3462

District III 1000 Rio Brazos Rd., Aztec, NM 87410 CONDITIONS

Action 24896

#### State of New Mexico Energy, Minerals and Natural Resources Oil Conservation Division 1220 S. St Francis Dr. Santa Fe, NM 87505

#### CONDITIONS OF APPROVAL

Operator:	D.O. D			OGRID:	Action Number:	Action Type:
EOG RESOURCES INC	P.O. Box 2267	Midland, TX79702		7377	24896	NSL
OCD Reviewer			Condition			
llowe			None			