RECEIVED:	REVIEWER:	TYPE:	APP NO:	
		ABOVE THIS TABLE FOR OCD DIVISIO	DN USE ONLY	
	- Geologic 1220 South St. Fra	D OIL CONSERVAT al & Engineering E Incis Drive, Santa	8ureau - Fe, NM 87505	PROVIDENCE OFFICE
	THIS CHECKLIST IS MANDATORY FOR ALL REGULATIONS WHICH REC	ATIVE APPLICATION ADMINISTRATIVE APPLICATION DURE PROCESSING AT THE DIV	ONS FOR EXCEPTIONS TO DIVIS	SION RULES AND
pplicant:	EOG Resources, Inc.		OGRID Nu	umber: 7377
	Lakewood 28 Fed Com 701H & O	thers	API: <u>30-02</u>	
ool: Bobcat	Draw; Upper Wolfcamp		Pool Cod	e: <u>98094</u>
1) TYPE OF / A. Loca B. Che	CURATE AND COMPLETE INFO	INDICATED BELOW which apply for [A] aneous Dedication Ject AREA)		
[] 2) NOTIFICA A C B F C A D N E N F S	Commingling – Storage – Me DHC CTB XPLO Injection – Disposal – Pressur WFX PMX SW ATION REQUIRED TO: Check the organ state operators or lease hold oyalty, overriding royalty ow Application requires published lotification and/or concurrent lotification and/or concurrent urface owner or all of the above, proof of	C PC OLS e Increase – Enhan /D IPI EOF nose which apply. lers mers, revenue owne d notice nt approval by SLO nt approval by BLM	ced Oil Recovery R PPR	FOR OCD ONLY Notice Complete Application Content Complete and/or,
	lo notice required ATION: I hereby certify that th	ne information subn	nitted with this appli	cation for

3) CERTIFICATION: I hereby certify that the information submitted with this application for administrative approval is accurate and complete to the best of my knowledge. I also understand that no action will be taken on this application until the required information and notifications are submitted to the Division.

Note: Statement must be completed by an individual with managerial and/or supervisory capacity.

Lisa Trascher

Print or Type Name

Lisa Trascher

Signature

02/09/2020

Date

432-247-6331

Phone Number

lisa_trascher@eogresources.com

e-mail Address

Form C-107-B Revised August 1, 2011

<u>District I</u> 1625 N. French Drive, Hobbs, NM 88240 <u>District II</u> 811 S. First St., Artesia, NM 88210 <u>District III</u> 1000 Rio Brazos Road, Aztec, NM 87410 <u>District IV</u> 1220 S. St Francis Dr, Santa Fe, NM 87505 State of New Mexico Energy, Minerals and Natural Resources Department

OIL CONSERVATION DIVISION 1220 S. St Francis Drive Santa Fe, New Mexico 87505

Submit the original application to the Santa Fe office with one copy to the appropriate District Office.

APPLICATION FOR SURFACE COMMINGLING (DIVERSE OWNERSHIP)

OPERATOR NAME: EOG Resources, Inc.								
OPERATOR ADDRESS: P.O. Box 2267 Midland, Texas 79702								
APPLICATION TYPE:								
Pool Commingling Lease Commingling Pool and Lease Commingling Off-Lease Storage and Measurement (Only if not Surface Commingled)								
LEASE TYPE: Fee	State X Fede	ral						
Is this an Amendment to existing Order								
Have the Bureau of Land Management	(BLM) and State Land	d office (SLO) been not	tified in writing of	of the proposed comm	ingling			
XYes No								
		OL COMMINGLIN						
Please attach sheets with the following information								
(1) Pool Names and Codes Gravities / BTU of Non-Commingled Production Calculated Gravities / BTU of Commingled Production Calculated Value of Commingled Production Calculated Value of Commingled Production								
Please see attached								
		-						
		-						
		-						
		-						
(2) Are any wells producing at top allowal	oles? Yes XNo							
(3) Has all interest owners been notified by	y certified mail of the pro	oposed commingling?	XYes No.					
	Other (Specify)							
(5) Will commingling decrease the value of	of production? If Yes	XINO II yes, descri	be why comminging	ng snould be approved				
(B) LEASE COMMINGLING								
(1) Paol Name and Cada	Please attach sheet	s with the following in	nformation					
 Pool Name and Code. Is all production from same source of s 	supply? Yes N	Ío						
(3) Has all interest owners been notified by			□Yes □N	0				
(4) Measurement type: Metering								
	(C) DOOL and							
	· · ·	LEASE COMMIN s with the following in						
(1) Complete Sections A and E.								
	Please attached shee	ORAGE and MEA ets with the following						
(1) Is all production from same source of s		ю						
(2) Include proof of notice to all interest o	wners.							
	DITIONAL INFO	RMATION (for all	application to	mas				
		s with the following in		(pes)				
(1) A schematic diagram of facility, includ								
(2) A plat with lease boundaries showing a		ions. Include lease numbe	ers if Federal or Sta	te lands are involved.				
(3) Lease Names, Lease and Well Numbers, and API Numbers.								
I hereby certify that the information above is true and complete to the best of my knowledge and belief.								
SIGNATURE: Lisa Trasche	<u>د</u> T	TLE: Regulatory Spec	cialist	DATE: 02/09	/2021			
TYPE OR PRINT NAME Lisa Trascher			TEL	EPHONE NO.: 432-34	7-6331			
E-MAIL ADDRESS:_lisa_trascher@eogresources.com								

Bureau of Land Management Carlsbad Field Office 620 East Greene Street Carlsbad, New Mexico 88220 575-234-5972

Conditions of Approval Off-Lease Storage and Lease/CA/PA Commingling of Measurement and Sales of Oil and Gas Production

- 1. This approval is subject to like approval by the New Mexico Oil Conservation Division.
 - a. All well tests for allocation shall be performed per NMOCD requirements.
- 2. This agency reserves the right to modify or rescind approval whenever it determines continued use of the approved method may adversely affect the public's interest (surface and/or subsurface).
 - a. Any changes to the allocation methodology will require the submittal of a new CAA sundry
- 3. If new surface disturbance on BLM managed land is proposed, the operator shall submit appropriate surface use plan of operations and right-of-way grant applications to the Carlsbad Field Office for approval prior to any construction.
- 4. Off-lease measurement, storage, and sales from sources in this package are approved.
- 5. Allocation meters will meet the standards the operator proposed in the sundry.
- 6. Within 30 days of implementing the allocation methodology in this application, the operator shall submit a new site facility diagram via Sundry Notice (Form 3160-5) which meets the requirements of **43 CFR 3173.11**. Include the effective date for the allocation methodology with the sundry notice.
 - a. In lieu of FMP numbers on the site facility diagram, include all meter serial numbers or assign unique meter ID numbers that are reflected and identifiable in the field. This is to include allocation meters.
- 7. This approval does not allow for a variance from 43 CFR 3170.4. This approval does not authorize bypasses around any approved measurement point, nor does it approve the use of headers capable of acting as a bypass.
- 8. This approval does not authorize royalty-free fuel usage at the compressor station downstream of the CTB's FMPs; it must be an additional request separate from this application:
 - a. Submit an additional Form 3160-5 Sundry Notice containing the information required under **43 CFR 3178.9**. Note: A variance to 43 CFR 3178.7(b)(2) may be granted as long as the fuel gas is being metered and is allocable back to the participating wells.

Received by UCD: \$9/2021 7:52:27 AM

U.S. Department of the Interior BUREAU OF LAND MANAGEMENT

Well Name	Well Number	US Well Number	Lease Number	Case Number	Operator
LAKEWOOD 28	712H	3002546687	NMNM094115	NMNM094115	EOG
LAKEWOOD 28	705H	3002546850	NMNM094115	NMNM094115	EOG
LAKEWOOD 28	702H	3002546848	NMNM094115	NMNM094115	EOG
LAKEWOOD 28	302H	3002547078	NMNM094115	NMNM094115	EOG
LAKEWOOD 28	713H	3002546652	NMNM094115	NMNM094115	EOG
LAKEWOOD 28	708H	3002546853	NMNM094115	NMNM094115	EOG
LAKEWOOD 28	304H	3002546911	NMNM094115	NMNM094115	EOG
LAKEWOOD 28	709H	3002546854	NMNM094115	NMNM094115	EOG
LAKEWOOD 28	706H	3002546851	NMNM094115	NMNM094115	EOG
LAKEWOOD 28	711H	3002546651	NMNM094115	NMNM094115	EOG
LAKEWOOD 28	305H	3002546846	NMNM094115	NMNM094115	EOG
LAKEWOOD 28	703H	3002546849	NMNM094115	NMNM094115	EOG
LAKEWOOD 28	701H	3002546847	NMNM094115	NMNM094115	EOG
LAKEWOOD 28	303H	3002546824	NMNM094115	NMNM094115	EOG
LAKEWOOD 28	710H	3002546650	NMNM094115	NMNM094115	EOG
LAKEWOOD 28	306H	3002547120	NMNM094115	NMNM094115	EOG
LAKEWOOD 28	301H	3002546845	NMNM094109	NMNM094109	EOG
LAKEWOOD 28	715H	3002546653	NMNM094115	NMNM094115	EOG
LAKEWOOD 28	714H	3002546855	NMNM094115	NMNM094115	EOG
LAKEWOOD 28	707H	3002546852	NMNM094115	NMNM094115	EOG
LAKEWOOD 28	704H	3002546825	NMNM094115	NMNM094115	EOG
Condi	tions of Appro	oval			

Specialist Review

Surface_Commingling_COA_20210129141955.docx

Sundry Print Report 01/29/2021

Received by OCD: 2/9/2021 7:52:27 AM

Page 5 of 114

Well Name	Well Number	US Well Number	Lease Number	Case Number	Operator
LAKEWOOD 28	712H	3002546687	NMNM094115	NMNM094115	EOG
LAKEWOOD 28	705H	3002546850	NMNM094115	NMNM094115	EOG
LAKEWOOD 28	702H	3002546848	NMNM094115	NMNM094115	EOG
LAKEWOOD 28	302H	3002547078	NMNM094115	NMNM094115	EOG
LAKEWOOD 28	713H	3002546652	NMNM094115	NMNM094115	EOG
LAKEWOOD 28	708H	3002546853	NMNM094115	NMNM094115	EOG
LAKEWOOD 28	304H	3002546911	NMNM094115	NMNM094115	EOG
LAKEWOOD 28	709H	3002546854	NMNM094115	NMNM094115	EOG
LAKEWOOD 28	706H	3002546851	NMNM094115	NMNM094115	EOG
LAKEWOOD 28	711H	3002546651	NMNM094115	NMNM094115	EOG
LAKEWOOD 28	305H	3002546846	NMNM094115	NMNM094115	EOG
LAKEWOOD 28	703H	3002546849	NMNM094115	NMNM094115	EOG
LAKEWOOD 28	701H	3002546847	NMNM094115	NMNM094115	EOG
LAKEWOOD 28	303H	3002546824	NMNM094115	NMNM094115	EOG
LAKEWOOD 28	710H	3002546650	NMNM094115	NMNM094115	EOG
LAKEWOOD 28	306H	3002547120	NMNM094115	NMNM094115	EOG
LAKEWOOD 28	301H	3002546845	NMNM094109	NMNM094109	EOG
LAKEWOOD 28	715H	3002546653	NMNM094115	NMNM094115	EOG
LAKEWOOD 28	714H	3002546855	NMNM094115	NMNM094115	EOG
LAKEWOOD 28	707H	3002546852	NMNM094115	NMNM094115	EOG
LAKEWOOD 28	704H	3002546825	NMNM094115	NMNM094115	EOG
BLM Point o	f Contact				

BLM POC Name: Jonathon W Shepard BLM POC Phone: 5752345972 Disposition: Approved Signature: Jonathon Shepard BLM POC Title: Petroleum Engineer BLM POC Email Address: jshepard@blm.gov Disposition Date: 01/29/2021

APPLICATION FOR SURFACE POOL/LEASE COMMINGLING

EOG Resources, Inc. ("EOG") respectfully requests approval to surface pool/lease commingle oil & gas from all existing and future wells in Section 28 & 21 in Township 25 South, Range 34 East within the Bone Spring and Wolfcamp pools listed below, for Leases NM NM 094115, NM NM 094109, NM NM 122625 and NM NM 136222. This Commingle and Allocation Approval (CAA) will not negatively affect the royalty of the federal government. Any allocation meters (non-FMPs) will meet API measurement standard 14.1. All leases, unit PAs, or CAs in the proposed CAA are capable of production in paying quantities, defined as 1 bbl/day of oil or 10 MCF/day of gas. The location of the FMP is on the lease. There is no new surface disturbance included as part of the proposed CAA. These spacing units are initially dedicated to the following wells:

Well Name	Location	API #	Pool	Oil BPD	Gravities	MSCFPD	BTU
LAKEWOOD 28 FED COM #701H	P-28-25S-34E	30-025-43477	[98094] BOBCAT DRAW; UPPER WOLFCAMP	2200	*43	3400	*1275
LAKEWOOD 28 FED COM #702H	P-28-25S-34E	30-025-43478	[98094] BOBCAT DRAW; UPPER WOLFCAMP	2200	*43	3400	*1275
LAKEWOOD 28 FED COM #703H	P-28-25S-34E	30-025-43479	[98094] BOBCAT DRAW; UPPER WOLFCAMP	2200	*43	3400	*1275
LAKEWOOD 28 FED COM #704H	P-28-25S-34E	30-025-43480	[98094] BOBCAT DRAW; UPPER WOLFCAMP	2200	*43	3400	*1275
LAKEWOOD 28 FED COM #705H	O-28-25S-34E	30-025-44347	[98094] BOBCAT DRAW; UPPER WOLFCAMP	2200	*43	3400	*1275
LAKEWOOD 28 FED COM #706H	O-28-25S-34E	30-025-44348	[98094] BOBCAT DRAW; UPPER WOLFCAMP	2200	*43	3400	*1275
LAKEWOOD 28 FED COM #707H	O-28-25S-34E	30-025-44349	[98094] BOBCAT DRAW; UPPER WOLFCAMP	2200	*43	3400	*1275
LAKEWOOD 28 FED COM #708H	P-28-25S-34E	30-025-44351	[98094] BOBCAT DRAW; UPPER WOLFCAMP	2200	*43	3400	*1275
LAKEWOOD 28 FED COM #709H	N-28-25S-34E	30-025-44352	[98094] BOBCAT DRAW; UPPER WOLFCAMP	2200	*43	3400	*1275
LAKEWOOD 28 FED COM #710H	N-28-25S-34E	30-025-44353	[98094] BOBCAT DRAW; UPPER WOLFCAMP	2200	*43	3400	*1275
LAKEWOOD 28 FED COM #711H	N-28-25S-34E	30-025-45476	[98094] BOBCAT DRAW; UPPER WOLFCAMP	2200	*43	3400	*1275
LAKEWOOD 28 FED COM #712H	N-28-25S-34E	30-025-45477	[98094] BOBCAT DRAW; UPPER WOLFCAMP	2200	*43	3400	*1275
LAKEWOOD 28 FED COM #713H	M-28-25S-34E	30-025-45478	[98094] BOBCAT DRAW; UPPER WOLFCAMP	2200	*43	3400	*1275
LAKEWOOD 28 FED COM #714H	M-28-25S-34E	30-025-47370	[98094] BOBCAT DRAW; UPPER WOLFCAMP	2200	*43	3400	*1275
LAKEWOOD 28 FED COM #715H	M-28-25S-34E	30-025-47786	[98094] BOBCAT DRAW; UPPER WOLFCAMP	2200	*43	3400	*1275
LAKEWOOD 28 FED COM #301H	P-28-25S-34E	30-025-46845	[96661] HARDIN TANK; BONE SPRING	2200	*43	3400	*1275
LAKEWOOD 28 FED COM #302H	P-28-25S-34E	30-025-47078	[96661] HARDIN TANK; BONE SPRING	2200	*43	3400	*1275
LAKEWOOD 28 FED COM #303H	O-28-25S-34E	30-025-46824	[96661] HARDIN TANK; BONE SPRING	2200	*43	3400	*1275
LAKEWOOD 28 FED COM #304H	N-28-25S-34E	30-025-46911	[96661] HARDIN TANK; BONE SPRING	2200	*43	3400	*1275
LAKEWOOD 28 FED COM #305H	N-28-25S-34E	30-025-46846	[96661] HARDIN TANK; BONE SPRING	2200	*43	3400	*1275
LAKEWOOD 28 FED COM #306H	M-28-25S-34E	30-025-47120	[97369] RED HILLS; BONE SPRING, EAST	2200	*43	3400	*1275

*projected, pending completion

GENERAL INFORMATION :

- Federal lease NM NM 094115 covers 640 acres Section 28 in Township 25 South, Range 34 East, Lea County, New Mexico.
- Federal lease NM NM 094109 covers 560 acres including Section 21 in Township 25 South, Range 34 East, Lea County, New Mexico.
- Federal lease NM NM 136222 covers 40 acres including Section 21 in Township 25 South, Range 34 East, Lea County, New Mexico.
- Federal lease NM NM 122625 covers 40 acres including Section 21 in Township 25 South, Range 34 East, Lea County, New Mexico.
- The central tank battery to service the subject wells is located in the S/2 of Section 28 in Township 25 South, Range 34 East, Lea County, New Mexico on Federal lease NM NM 094115.
- Notification to commingle production from the subject wells is being submitted to the BLM.
- Enclosed herewith is (1) a map that displays the leases, the location of the subject wells, and the proposed CTB, (2) a process flow diagram, (3) and the C-102 plat for each of the wells.

FUTURE ADDITIONS

Pursuant to Statewide rule $\underline{19.15.12.10}$ (C)(4)(g) EOG Resources, Inc. respectfully requests the option to include additional pools or leases within the following parameters:

• EOG may add additional production from the Bone Spring and Wolfcamp Pools (Bobcat Draw; Upper Wolfcamp [98094], Hardin Tank; Bone Spring [96661] and Red Hills; Bone Spring, East [97369]) from Lease's NM NM 094115, NM NM 094109, NM NM 136222 and NM NM 122625

EOG respectfully requests authority to add additional wells contained within the spacing units identified and approved in this application by filing a Sundry Notice C-103 and C-102 Plats to the Engineering Bureau in Santa Fe for Federal and filing an Amendment with the NMOCD. Notice to owners shall not be required when amending the application to add wells contained within spacing units previously approved for commingling authority.

PROCESS AND FLOW DESCRIPTIONS:

The production from each well will flow into a dedicated 3-phase separator. The production stream will be separated into 3 independent streams (gas, oil, and water) by the separator and each stream will be measured individually after it exits the separator. The gas will be measured using a senior orifice meter and used to allocate total volume

measured at the facility check meter, high pressure flare meter, and low pressure flare meter.

Lakewood 28 Fed Com #301H gas allocation meter is (S/N *1111111) Lakewood 28 Fed Com #302H gas allocation meter is (S/N *1111111) Lakewood 28 Fed Com #303H gas allocation meter is (S/N *1111111) Lakewood 28 Fed Com #304H gas allocation meter is (S/N *1111111) Lakewood 28 Fed Com #305H gas allocation meter is (S/N *1111111) Lakewood 28 Fed Com #306H gas allocation meter is (S/N *1111111) Lakewood 28 Fed Com #701H gas allocation meter is (S/N *1111111) Lakewood 28 Fed Com #702H gas allocation meter is (S/N *1111111) Lakewood 28 Fed Com #703H gas allocation meter is (S/N *1111111) Lakewood 28 Fed Com #704H gas allocation meter is (S/N *1111111) Lakewood 28 Fed Com #705H gas allocation meter is (S/N *1111111) Lakewood 28 Fed Com #706H gas allocation meter is (S/N *1111111) Lakewood 28 Fed Com #707H gas allocation meter is (S/N *1111111) Lakewood 28 Fed Com #708H gas allocation meter is (S/N *1111111) Lakewood 28 Fed Com #709H gas allocation meter is (S/N *1111111) Lakewood 28 Fed Com #710H gas allocation meter is (S/N *1111111) Lakewood 28 Fed Com #711H gas allocation meter is (S/N *1111111) Lakewood 28 Fed Com #712H gas allocation meter is (S/N *1111111) LAKEWOOD 28 FED COM #713H gas allocation meter is (S/N *1111111) Lakewood 28 Fed Com #714H gas allocation meter is (S/N *1111111) Lakewood 28 Fed Com #715H gas allocation meter is (S/N *1111111)

The oil from the separators will be measured using a Coriolis meter. Lakewood 28 Fed Com #301H oil allocation meter is (S/N *1111111) Lakewood 28 Fed Com #302H oil allocation meter is (S/N *1111111) Lakewood 28 Fed Com #303H oil allocation meter is (S/N *1111111) Lakewood 28 Fed Com #304H oil allocation meter is (S/N *1111111) Lakewood 28 Fed Com #305H oil allocation meter is (S/N *1111111) Lakewood 28 Fed Com #306H oil allocation meter is (S/N *1111111) Lakewood 28 Fed Com #701H oil allocation meter is (S/N *1111111) Lakewood 28 Fed Com #702H oil allocation meter is (S/N *1111111) Lakewood 28 Fed Com #703H oil allocation meter is (S/N *1111111) Lakewood 28 Fed Com #704H oil allocation meter is (S/N *1111111) Lakewood 28 Fed Com #705H oil allocation meter is (S/N *1111111) Lakewood 28 Fed Com #706H oil allocation meter is (S/N *1111111) Lakewood 28 Fed Com #707H oil allocation meter is (S/N *1111111) Lakewood 28 Fed Com #708H oil allocation meter is (S/N *1111111) Lakewood 28 Fed Com #709H oil allocation meter is (S/N *1111111) Lakewood 28 Fed Com #710H oil allocation meter is (S/N *1111111) Lakewood 28 Fed Com #711H oil allocation meter is (S/N *1111111) Lakewood 28 Fed Com #712H oil allocation meter is (S/N *1111111) Lakewood 28 Fed Com #713H oil allocation meter is (S/N *1111111) Lakewood 28 Fed Com #714H oil allocation meter is (S/N *1111111) Lakewood 28 Fed Com #715H oil allocation meter is (S/N *1111111)

The water will be measured using a turbine meter. The water from each separator is combined in a common header and flows into (2) 750 barrel coated steel tanks. Guided wave radar is used to measure water volumes in these tanks. The oil from each separator will be combined into a common header and flow into a heated horizontal separator (HHS) to aid separation of water entrained in the oil. Water from the heated separator flows into the common water header connected to the (2) 750 barrel water tanks. The water is then pumped and/or trucked to a salt water disposal well. The oil from the heated separator flows through a vapor recovery tower (VRT) where gas is allowed to breakout at a lower pressure, and then the oil flows into (4) 750 barrel coated steel tanks. Guided wave radar is used to measure water and oil volumes in these tanks. Oil is pumped out of the tanks through a Coriolis meter into a truck or a pipeline. Every tank utilizes a guided wave radar to determine the volume of product in each. After the gas from each separator is measured it is combined into a common header. The gas from the heated separator also flows into this header. The gas flows through the header to a custody transfer orifice meter (#*1111111) that serves as our lease production meter. If

the pipeline is experiencing problems and cannot take any gas, the gas will flow through the high pressure flare meter (#*1111111) to the flare. If an individual well needed to be flared for any operation reason it will be manually routed through the individual well flare meter (#*1111111) to the flare. The overhead gas from the vapor recovery tower is compressed by a vapor recovery compressor and then measured by a custody transfer orifice meter (#*1111111). The gas from the vapor recovery system combines with the gas from the lease production meter and flows into our gas gathering pipeline system downstream of the lease production meter.

*Meter numbers will be provided upon installation of meters and completion of the facility.



P.O. Box 2267, Midland, Texas 79702 Phone: (432) 686-3684 Fax: (432) 686-3773

Date: December 5, 2020

To: New Mexico State Land Office State of New Mexico Oil Conservation Division

Re: Surface Pool/Lease Commingling Application; Lakewood 28 Fed Com 701H-715H, 301H-306H

To whom it may concern

This letter serves to notice you that the ownership in the production of the following wells is Diverse as defined in 19.15.12.7 A. NMAC:

API	Well Name	Well#	Location	Pool Code/name	Status
30-025-43477	LAKEWOOD 28 FED COM	701H	P-28-25S-34E	[98094] BOBCAT DRAW; UPPER WOLFCAMP	PERMITTED
30-025-43478	LAKEWOOD 28 FED COM	702H	P-28-25S-34E	[98094] BOBCAT DRAW; UPPER WOLFCAMP	PERMITTED
30-025-43479	LAKEWOOD 28 FED COM	703H	P-28-25S-34E	[98094] BOBCAT DRAW; UPPER WOLFCAMP	PERMITTED
30-025-43480	LAKEWOOD 28 FED COM	704H	P-28-25S-34E	[98094] BOBCAT DRAW; UPPER WOLFCAMP	PERMITTED
30-025-44347	LAKEWOOD 28 FED COM	705H	O-28-25S-34E	[98094] BOBCAT DRAW; UPPER WOLFCAMP	PERMITTED
30-025-44348	LAKEWOOD 28 FED COM	706H	O-28-25S-34E	[98094] BOBCAT DRAW; UPPER WOLFCAMP	PERMITTED
30-025-44349	LAKEWOOD 28 FED COM	707H	0-28-25S-34E	[98094] BOBCAT DRAW; UPPER WOLFCAMP	PERMITTED
30-025-44351	LAKEWOOD 28 FED COM	708H	P-28-25S-34E	[98094] BOBCAT DRAW; UPPER WOLFCAMP	PERMITTED
30-025-44352	LAKEWOOD 28 FED COM	709H	N-28-25S-34E	[98094] BOBCAT DRAW; UPPER WOLFCAMP	PERMITTED
30-025-44353	LAKEWOOD 28 FED COM	710H	N-28-25S-34E	[98094] BOBCAT DRAW; UPPER WOLFCAMP	PERMITTED
30-025-45476	LAKEWOOD 28 FED COM	711H	N-28-25S-34E	[98094] BOBCAT DRAW; UPPER WOLFCAMP	PERMITTED
30-025-45477	LAKEWOOD 28 FED COM	712H	N-28-25S-34E	[98094] BOBCAT DRAW; UPPER WOLFCAMP	PERMITTED
30-025-45478	LAKEWOOD 28 FED COM	713H	M-28-25S-34E	[98094] BOBCAT DRAW; UPPER WOLFCAMP	PERMITTED
30-025-47370	LAKEWOOD 28 FED COM	714H	M-28-25S-34E	[98094] BOBCAT DRAW; UPPER WOLFCAMP	PERMITTED
30-025-47786	LAKEWOOD 28 FED COM	715H	M-28-25S-34E	[98094] BOBCAT DRAW; UPPER WOLFCAMP	PERMITTED
30-025-46845	LAKEWOOD 28 FED COM	301H	P-28-25S-34E	[96661] HARDIN TANK; BONE SPRING	PERMITTED
30-025-47078	LAKEWOOD 28 FED COM	302H	P-28-25S-34E	[96661] HARDIN TANK; BONE SPRING	PERMITTED
30-025-46824	LAKEWOOD 28 FED COM	303H	O-28-25S-34E	[96661] HARDIN TANK; BONE SPRING	PERMITTED
30-025-46911	LAKEWOOD 28 FED COM	304H	N-28-25S-34E	[96661] HARDIN TANK; BONE SPRING	PERMITTED
30-025-46846	LAKEWOOD 28 FED COM	305H	N-28-25S-34E	[96661] HARDIN TANK; BONE SPRING	PERMITTED
30-025-47120	LAKEWOOD 28 FED COM	306H	M-28-25S-34E	[97369] RED HILLS; BONE SPRING, EAST	PERMITTED

The royalty, overrides and working interest are diverse on a well by well basis. All owners are listed on Exhibit A, attached hereto .I certify that this information is true and correct to the best of my knowledge.

Sincerely,

EOG Resources Inc. By Riker Everet Senior Landman

Commingling Application for Lakewood 28 Fed Com CTB EOG Resources, Inc. EXHIBIT A- Notice List

Commissioner of Public Lands Attn: Scott Dawson PO Box 1148 Santa Fe, NM 87504-1148 7019 1640 0001 1667 4726

CEP Minerals, LLC P.O. Box 50820 Midland, TX 79710 7019 1640 0001 1667 4740

Post Oak Crown IV-B, LLC 34 S. Wynden Drive Houston, TX 77056 7019 1640 0001 1667 4788

Crown Oil Partners IV Management, LP P.O. Box 50820 Midland, TX 79710 7019 1640 0001 1667 4825

H. Jason Wacker 5601 Hillcrest Midland, TX 79707 7019 1640 0001 1667 4863 New Mexico Oil Conservation Division Attn: Mr. Paul Kautz 1625 N. French Drive Hobbs, New Mexico 88240 Via OCD

Zunis Energy, LLC 15 E. 5th Street, Suite 3300 Tulsa, OK 74103 7019 1640 0001 1667 4757

Russell T. Rudy Energy, LLC 5701 Woodway, Suite 346 Houston, TX 77057 7019 1640 0001 1667 4795

Collins & Jones Investments, LLC P.O. Box 50820 Midland, TX 79710 7019 1640 0001 1667 4832

David W. Cromwell P.O. Box 50820 Midland, TX 79710 7019 1640 0001 1667 4870 Bureau of Land Management Attn: Mr. Dylan Rossmango 620 E. Green Street Carlsbad, NM 88220 Via BLM WIS

Crown Oil Partners, LP P.O. Box 50820 Midland, TX 79710 7019 1640 0001 1667 4764

Post Oak Crown IV, LLC 34 S. Wynden Drive Houston, TX 77056 7019 1640 0001 1667 4801

Crown Ventures III, LLC P.O. Box 50820 Midland, TX 79710 7019 1640 0001 1667 4849

EOG Resources, Inc. P.O. Box 2267 Midland, Texas 79702 Crown Oil Partners IV Employees Holdings, LLC P.O. Box 50820 Midland, TX 79710 7019 1640 0001 1667 4733

Gerard G. Vavrek P.O. Box 50820 Midland, TX 79710 7019 1640 0001 1667 4771

MCT Energy, Ltd. 550 W. Texas Ave., Suite 945 Midland, TX 79710 7019 1640 0001 1667 4818

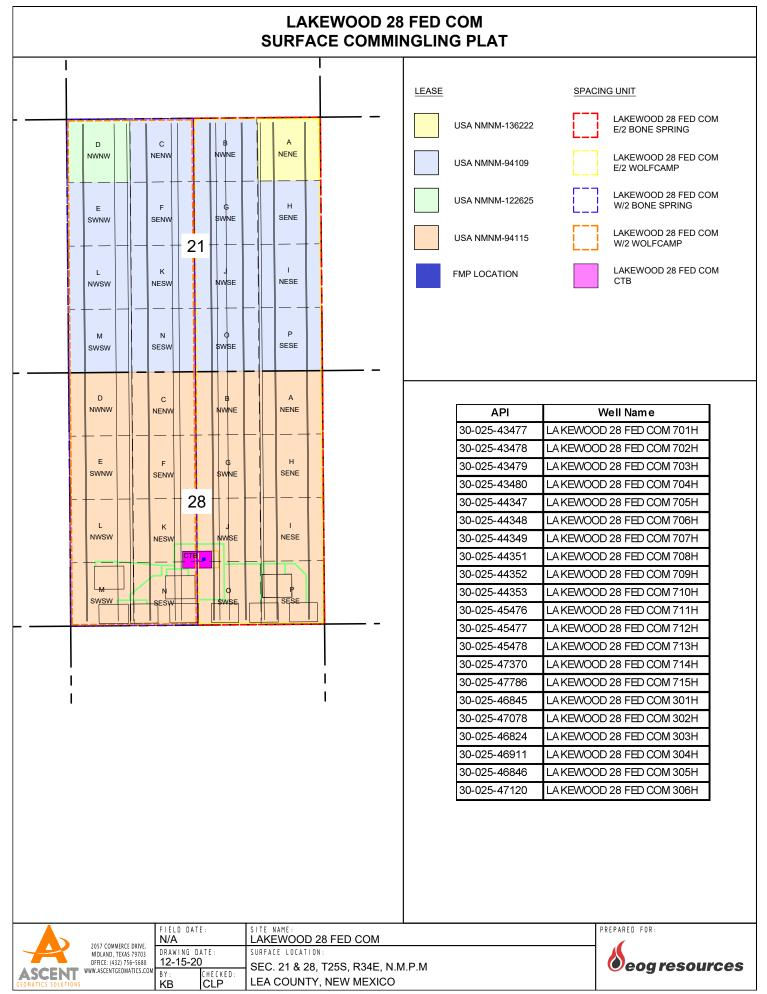
Jesse A. Faught, Jr. P.O. Box 52603 Midland, TX 79710 7019 1640 0001 1667 4856

Copies of this application were mailed to the following individuals, companies, and organizations on or before <u>December 14th.</u>, 2020.

isa Trascher Lisa Trascher

EOG Resources, Inc.

Received by OCD: 2/9/2021 7:52:27 AM





P.O. Box 2267, Midland, Texas 79702 Phone: (432) 848-9133

Certified Mail-Return Receipt

Date: February 9, 2021

Re: Surface/Pool Lease Commingling Application; Lakewood 28 Fed Com 701H-715H, 301H-306H

Dear Sir/Madam:

Enclosed please find EOG Resources, Inc.'s application to commingle production at its Lakewood 28 Fed Com Central Tank Battery located in Lea County, New Mexico, filed this date with the Bureau of Land Management (BLM) and notification to the New Mexico Oil Conservation Division (NMOCD).

Any objections or requests for a hearing regarding this application must be submitted to the New Mexico Oil Conservation Division Santa Fe Office within 20 Days from the date the Division received this application.

Pursuant to Statewide rule $\underline{19.15.12.10}$ (C)(4)(g) EOG Resources, Inc. respectfully requests the option to include additional pools or leases within the following parameters:

EOG may add additional production from the Bone Spring and Wolfcamp Pools (Bobcat Draw; Upper Wolfcamp [98094], Hardin Tank; Bone Spring [96661] and Red Hills; Bone Spring, East [97369]) from Lease's NM NM 094115, NM NM 094109, NM NM 136222 and NM NM 122625

EOG respectfully requests authority to add additional wells contained within the spacing units identified and approved in this application by filing a Sundry Notice C-103 and C-102 Plats to the Engineering Bureau in Santa Fe for Federal and filing an Amendment with the BLM and NMOCD. Notice to owners shall not be required when amending the application to add wells contained within spacing units previously approved for commingling authority.

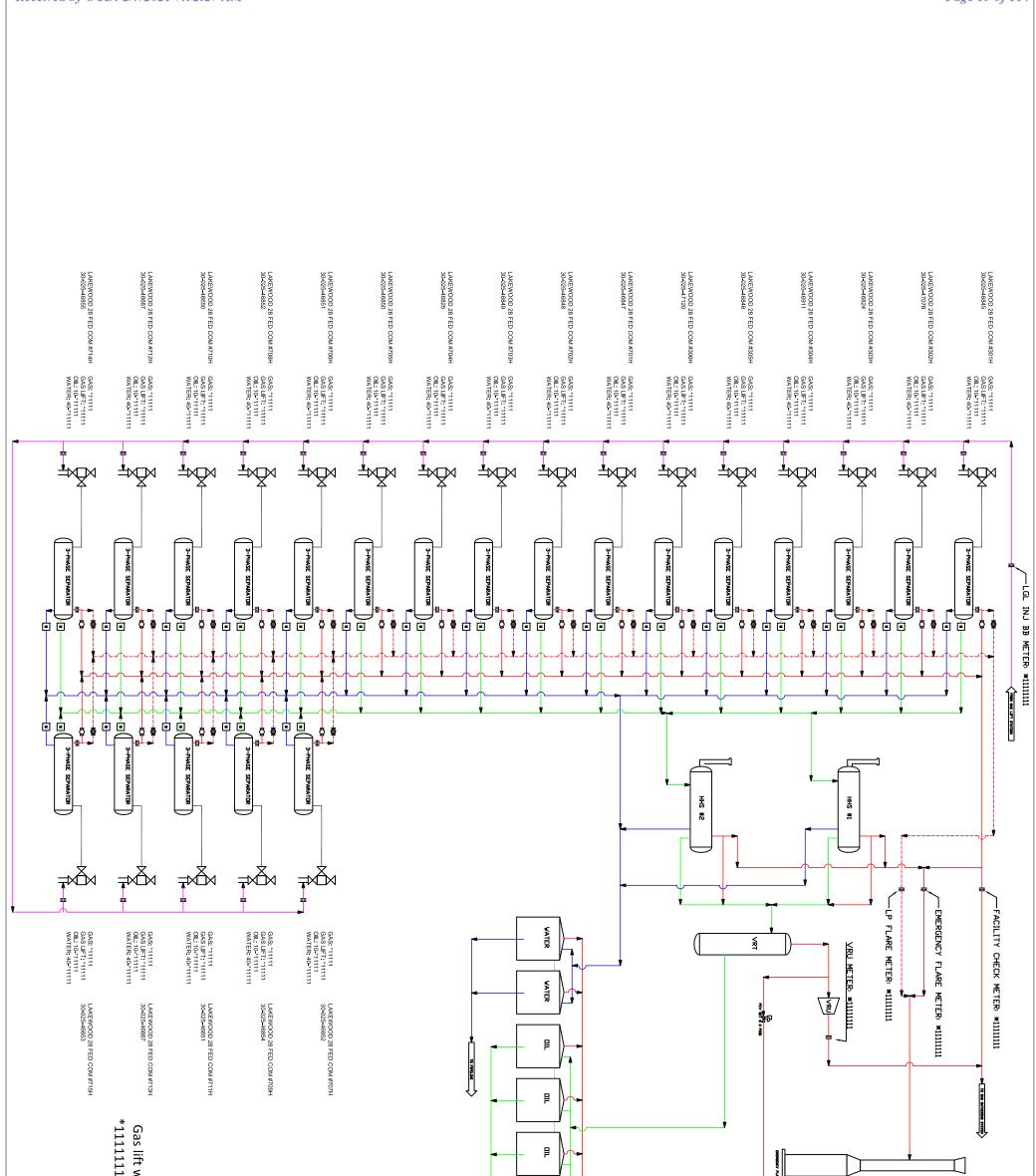
For questions regarding this application, please contact me at 432-247-6331 or lisa trascher@eogresources.com

Kind regards,

EOG Resources, Inc.

By: Lisa Trascher

Lisa Trascher Regulatory Specialist



IJ

LAKEWOOD 28 FE PROCESS FLOW EOG RESOURCES MIDLAND DIVISION	will come from the Snake Localized Gas Lift Station offsite. .11 Meter Numbers will be provided after the facility has b	¦ Gas Drifice Meter M Liquid Meter	
ED COM CTB	will come from the Snake Localized Gas Lift Station offsite. .11 Meter Numbers will be provided after the facility has been built. .aging: 10/13/2021 3:06:23 PM		

APPLICATION FOR, COMMINGLING AT A COMMON CENTRAL TANK BATTERY Proposal for LAKEWOOD 28 FED COM CTB:

EOG Resources, Inc. is requesting approval to commingle the following wells in a common central tank battery:

Well Name	Location	API #	Pool	Oil BPD	Gravities	MSCFPD	BTU
LAKEWOOD 28 FED COM #301H	P-28-25S-34E	30-025-46845	[96661] HARDIN TANK; BONE SPRING	2200	*43	3400	*1275
LAKEWOOD 28 FED COM #302H	P-28-25S-34E	30-025-47078	[96661] HARDIN TANK; BONE SPRING	2200	*43	3400	*1275
LAKEWOOD 28 FED COM #303H	O-28-25S-34E	30-025-46824	[96661] HARDIN TANK; BONE SPRING	2200	*43	3400	*1275
LAKEWOOD 28 FED COM #304H	N-28-25S-34E	30-025-46911	[96661] HARDIN TANK; BONE SPRING	2200	*43	3400	*1275
LAKEWOOD 28 FED COM #305H	N-28-25S-34E	30-025-46846	[96661] HARDIN TANK; BONE SPRING	2200	*43	3400	*1275
LAKEWOOD 28 FED COM #306H	M-28-25S-34E	30-025-47120	[97369] RED HILLS; BONE SPRING, EAST	2200	*43	3400	*1275
LAKEWOOD 28 FED COM #701H	P-28-25S-34E	30-025-46847	[98094] BOBCAT DRAW; UPPER WOLFCAMP	2200	*43	3400	*1275
LAKEWOOD 28 FED COM #702H	P-28-25S-34E	30-025-46848	[98094] BOBCAT DRAW; UPPER WOLFCAMP	2200	*43	3400	*1275
LAKEWOOD 28 FED COM #703H	P-28-25S-34E	30-025-46849	[98094] BOBCAT DRAW; UPPER WOLFCAMP	2200	*43	3400	*1275
LAKEWOOD 28 FED COM #704H	P-28-25S-34E	30-025-46825	[98094] BOBCAT DRAW; UPPER WOLFCAMP	2200	*43	3400	*1275
LAKEWOOD 28 FED COM #705H	O-28-25S-34E	30-025-46850	[98094] BOBCAT DRAW; UPPER WOLFCAMP	2200	*43	3400	*1275
LAKEWOOD 28 FED COM #706H	O-28-25S-34E	30-025-46851	[98094] BOBCAT DRAW; UPPER WOLFCAMP	2200	*43	3400	*1275
LAKEWOOD 28 FED COM #707H	O-28-25S-34E	30-025-46852	[98094] BOBCAT DRAW; UPPER WOLFCAMP	2200	*43	3400	*1275
LAKEWOOD 28 FED COM #708H	P-28-25S-34E	30-025-46853	[98094] BOBCAT DRAW; UPPER WOLFCAMP	2200	*43	3400	*1275
LAKEWOOD 28 FED COM #709H	N-28-25S-34E	30-025-46854	[98094] BOBCAT DRAW; UPPER WOLFCAMP	2200	*43	3400	*1275
LAKEWOOD 28 FED COM #710H	N-28-25S-34E	30-025-46650	[98094] BOBCAT DRAW; UPPER WOLFCAMP	2200	*43	3400	*1275
LAKEWOOD 28 FED COM #711H	N-28-25S-34E	30-025-46651	[98094] BOBCAT DRAW; UPPER WOLFCAMP	2200	*43	3400	*1275
LAKEWOOD 28 FED COM #712H	N-28-25S-34E	30-025-46687	[98094] BOBCAT DRAW; UPPER WOLFCAMP	2200	*43	3400	*1275
LAKEWOOD 28 FED COM #713H	M-28-25S-34E	30-025-46652	[98094] BOBCAT DRAW; UPPER WOLFCAMP	2200	*43	3400	*1275
LAKEWOOD 28 FED COM #714H	M-28-25S-34E	30-025-46855	[98094] BOBCAT DRAW; UPPER WOLFCAMP	2200	*43	3400	*1275
LAKEWOOD 28 FED COM #715H	M-28-25S-34E	30-025-46653	[98094] BOBCAT DRAW; UPPER WOLFCAMP	2200	*43	3400	*1275

*Estimated numbers for these wells; will provide actual numbers once these wells are producing.

ved by OCD.	: 2/9/202	1 7:52:27	AM						Page 17
								0;	Page 17 BLM/F/F
District I 625 N. French Dr., H		40			State of Nev	w Mexico			FORM C-102
Phone: (575) 393-616 District II			²⁰ Energy, Minerals & Natural Resources BBS						Revised August 1, 2011
1 3.1 ma bu, Antona, 100 00210					Depart	ment •		Submit 0	ne copy to appropriate
District III 000 Rio Brazos Road	• •			OIL C	ONSERVAT	TION DIVISIO	N 0421	12 1 1	District Office
hone: (505) 334-617				12	220 South St.	Francis Dr.			
District IV 220 S. St. Francis Dr					Santa Fe, N	M 87505	RECEI		AMENDED REPORT
'hone: (505) 476-346	0 Fax: (505) 4	76-3462					RECEN		
		W	VELL LO		N AND ACR	EAGE DEDIC	ATION PLAT	Г	
	API Numbe	r		² Pool Code			³ Pool Nan		
30-025-	468	47	9809	4	Bobo	cat Draw; Upper	Wolfcamp		
⁴ Property (⁵ Property N				⁶ Well Number
70676	7			LA	KEWOOD 28	FED COM			#701H
⁷ OGRID	Ňo.				⁸ Operator N				⁹ Elevation
7377				EC	G RESOUR				3323'
					¹⁰ Surface Lo	ocation			
UL or lot no.		1 Township	Range	Lot Idn	Feet from the	North/South line	Feet from the	East/West li	
Р	28	25-S	34-E	-	200'	SOUTH	484'	EAST	LEA
			¹¹ B	ottom Ho	le Location If D	ifferent From Sur	face		
UL or lot no.	Section	n Township	Range	Lot Idn	Feet from the	North/South line	Feet from the	East/West li	ne County
A	21	25-S	34-E	-	100'	NORTH	330'	EAST	LEA
¹² Dedicated Acres	¹³ Joint or	Infill ¹⁴ Ce	onsolidation Code	15Ord	er No.	L	· · · · · · · · · · · · · · · · · · ·		
640.00									

No allowable will be assigned to this completion until all interests have been consolidated or a non-standard unit has been approved by the division.

	X=807098.27 Y=409641.26	X=809732.21 Y=409661.04	
16	LAST TAKE POINT/ BOTTOM HOLE LOCATION NEW MEXICO EAST NAD 1983 X=809403 Y=409559 LAT.: N 32,1229944 LONG.: W 103,4674291	FED PERF POINT NEW MEXICO EAST NAD 1983 X=809413 Y=408339 LAT.: N 32.1196420 LONG.: W 103.4674274	l complete n eilher including al this or
	FED PERF POINT NEW MEXICO EAST NAD 1983 X=809447 Y=404378 LAT.: N 32.1087553 LONG.: W 103.4674220	Lisa Trascher 9/24/11 Signature Dete Lisa Trascher Printed Name lisa_trascher@eogresources.cc	
20	21	22 x=809775.92	
29	28 SURFACE LOCATION NEW MEXICO EAST NAD 1983 X=809336 Y=399297	27 ^{Ye2(04381.47} 27 27 27 27 27 27 27 27 27 27	n this veys
	LAT.: N 32.0947913 LONG.: W 103.4679115 AZ = 122.54* 183.4' X=807177.58 Y=399078.42 100* 200*	LAT.: N 32.0945167 LONG.: W 103.4674148 330' 100' X=80982' 52 100' Y=399101.38 LAT.: N 32.0945167 Certificate Number	

Received by QCD: 2/9/2021 7:52:27 AM

 District I

 1625 N. French Dr., Hobbs, NM 88240

 Phone: (575) 393-6161

 Phone: (575) 393-6161

 Pistrict II

 811 S. First St., Artesia, NM 88210

 Phone: (575) 748-1283

 Phone: (575) 748-1283

 Phone: (575) 748-1283

 Phone: (575) 748-1283

 Phone: (505) 334-6178

 District IV

 1220 S. St. Francis Dr., Santa Fe, NM 87505

 Phone: (505) 476-3460

State of New Mexico Energy, Minerals & Natural Reso HOBBS OCD Department OIL CONSERVATION DIVISION FEB 0 4 2020 1220 South St. Francis Dr. Santa Fe, NM 87505 RECEIVED

FORM C-102 Revised August 1, 2011 Submit one copy to appropriate

BLM/F

District Office

AMENDED REPORT

		W	ELL LO	CATIO	N AND ACF	REAGE DEDICA	TION PLA	Γ	
API Number			² Pool Code			³ Pool Nar	ne		
30-025-	468	48	9809	94	Bob	cat Draw; Upper	Wolfcamp		
⁴ Property C					5Property	Name		6W	/ell Number
3267	67			LAF	EWOOD 28	B FED COM		f.	4702H
⁷ OGRID I	No.				⁸ Operator	Name			Elevation
7377				EO	G RESOUR	RCES, INC.			3323'
	¹⁰ Surface Location								
UL or lot no.	Section	Township	Range	Lot Idn	Feet from the	North/South line	Feet from the	East/West line	County
Р	28	25–S	34-E	-	200'	SOUTH	517'	EAST	LEA
	A		¹¹ B	ottom Ho	le Location If I	Different From Surf	ace	•	
UL or lot no.	Section	Township	Range	Lot Idn	Feet from the	North/South line	Feet from the	East/West line	County
A	21	25-S	34-E	-	100'	NORTH	660'	EAST	LEA
¹² Dedicated Acres 640.00	¹³ Joint or 1	infill ¹⁴ Co	asolidation Code	e ¹⁵ Orde	er No.				

No allowable will be assigned to this completion until all interests have been consolidated or a non-standard unit has been approved by the division.

	X=80705 Y=40964		X=809732.21 Y=409661.04	
	LAST TAKE POINT BOTTOM HOLE LOCATION NEW MEXICO EAST NAD 1983 X=809073 Y=409556 LAT.: N 32.1229949 LONG.: W 103.4684948 FED PERF POINT NEW MEXICO EAST NAD 1983 X=809117 Y=404375 LAT.: N 32.1087543 LONG.: W 103.4684876		FED PERF POINT NEW MEXICO EAST NAD 1983 X=809083 Y=408336 LAT.: N 32.1196415 LONG:: W 103.4684931 X=809753.23 Y=407022.62	17OPERATOR CERTIFICATION I hereby certify that the information contained herein is true and complete to the best of my knowledge and bettiff, and that this organisation either rans a working thirrest or unleased mineral inferent in the land enchalting the proposed bottom hole location or has a right to drill this well at this location permant to a combrast with an owner of such a mineral or working interest, or to a contrast with an owner of such a mineral or working interest, or to a contrast with an owner of such a mineral or working interest, or to a contrast with an owner of such a mineral or working interest, or to a contrast with an owner of such a mineral or working interest, or to a contrast with an owner of guest a computancy pooling order hereinform entered by the division. Lisa Trascher Printad Name lisa_trascher@eogresources.com
20	21 28		22 _{x-809775.92} Y ^{-40/381.47} 27	E-mail Address ¹⁸ SURVEYOR CERTIFICATION / hereby certify that the well location shown on this plat was plotted from field notes of actual surveys
	UPPER MOST PERF. NEW MEXICO EAST NAD 1983 X=809161 Y=399196 LAT.: N 32.0945164 LONG.: W 103.4684803	PRODUCING AREA	SURFACE LOCATION NEW MEXICO EAST NAD 1983 X=809303 Y=399297 LAT.: N 32.0947913 LONG.: W 103.4680180	made by me or under my supervision, and that the same is true to the best of my belief. 06/07/2018 Dote of Survey Sprature and Sea Professional Survey MEX 24508
	X=807177.58 Y=339079.42	AZ=231.61' 174.6' 100' 100'	5177 200' X=809821.52 Y=399101.38	Certificate Number

BLM/F/F

 District I

 1625 N. French Dr., Hobbs, NM 88240

 Phone: (575) 393-6161

 Phone: (575) 393-6161

 Fax: (575) 393-0720

 District III

 Bill S. First St., Artesia, NM 88210

 Phone: (575) 748-1283

 Phone: (505) 334-6178

 Phone: (505) 334-6178

 Phone: (505) 334-6178

 Phone: (505) 476-3460

 Phone: (505) 476-3460

State of New Mexico Energy, Minerals & Natural Resources Department OIL CONSERVATION DIVISION 1220 South St. Francis Dr. Santa Fe, NM 87505

WELL LOCATION AND ACREAGE DEDICATION PLAT

FORM C-102 Revised August 1, 2011 Submit one copy to appropriate District Office

AMENDED REPORT

20	API Number	r		² Pool Code		³ Pool Name						
20-025	46	849		98094	per Wolfcamp							
⁴ Property C	ode				⁵ Property N	ame		۴۷ ۱	Vell Number			
32676	57			LA	KEWOOD 28	FED COM		i	# 703H			
⁷ OGRID N	ia.				⁸ Operator N				⁹ Elevation			
7377				EC	OG RESOUR	CES, INC.			3321'			
					¹⁰ Surface Lo	ocation						
UL or lot no.	Section	Township	Range	Lot Idn	Feet from the	North/South line	Feet from the	East/West line	County			
P	28	25–S	34-E	-	200'	SOUTH	EAST	LEA				
		L	11	Bottom Ho	le Location If D	ifferent From Sur	face					
UL or lot no.	Section	Township	Range	Lot Idn	Feet from the	North/South line	Feet from the	East/West line	County			
A	21	25–S	34-E	-	100'	NORTH	990'	EAST	LEA			
¹² Dedicated Acres 640.00	¹³ Joint or I	infill ¹⁴ Co	nsolidation Co	de ¹⁵ Ord	ler No.							

No allowable will be assigned to this completion until all interests have been consolidated or a non-standard unit has been approved by the division.

			7098.27	r a			=8097 =4096			
	LAST TAK BOTTOM HOLI NEW MEXI NAD 1 X=808 Y=409 LAT.: N 32. LONG.: W 10	E LOCATION CO EAST 1983 743 554 1229954		100'-		990'		FED PERF NEW MEXIO NAD 1 X=808 Y=408 LAT.: N 32. LONG.: W 10	CO EAST 983 753 333 1196409	¹⁷ OPERATOR CERTIFICATION I hereby certify that the information contained herein is true and complete to the best of my knowledge and belief, and that this organization either owns a working interest or unleased internal interest in the land including the proposed bottom hole location or has a right to drill this well at this location pursuant to a contract with an owner of such a unterest or working interest, or to a cohuntary pooling agreement or a computary pooling arder heretafore entered by the division.
	FED PERF NEW MEXIC NAD 19 X=808; Y=404; LAT.: N 32.1 LONG.: W 103	POINT 20 EAST 283 787 372 087533		2201	Z = 359.52° 10360.9'			X=809753.23 Y=407022.62		Tina Huerta 9/16/19 Sepreture Dote Tina Huerta Printed Norne tina_huerta@eogresources.com
20	21		ť	330	74	 	21	22 _{X=809775.92}		E-mail Address
29	28					REA	REA	¥=404381.47 27		¹⁸ SURVEYOR CERTIFICATION I hereby certify that the well location shown on this plat was plotted from field notes of actual surveys made by me or under my supervision, and that the
	NEW ME NAI X=8 Y=3	E LOCATION XICO EAST D 1983 308535 399291					PROJECT AF	UPPER MO NEW MEX NAD X=80 	ICO EAST 1983 98831 99193 —	same is true to the best of my belief. 08/07/2918 Date of Survey Syncture and control Survey MEL
		32.0947909 103.4704986		<u>AZ = 108.20</u> 311.5' 100'		1285' 1990'		LONG.: W1	03.4695459	THE PARTY CHAIN
		X=807177,58 Y=399079.42	ά/Δ	200'		100		X=809821.52 Y=399101,38		Certificate Number

Page 20 of 114 RLM / F / F

District I 1623 N. French Dr., H Phone (575) 393-616 <u>District II</u> 811 S. First St., Artesi Phone (575) 748-128. <u>District III</u> 1000 Rin Birazos Road Phone: (505) 334-617: <u>District IV</u> 1220 S. St. Francis Dr. Phone: (505) 476-3460	1 Fax (575) 3 a, NM 88210 3 Fax (575) 7 l, Aztec, NM 8 8 Fax: (505) 3 ., Santa Fe, NM	93-0720 18-9720 1410 14-6170 1 87505 76-3462		OIL C 1	, Minerals Depa CONSERV 220 South Santa Fe	New Mexico & Natural Reson artment ATION DIVISI St. Francis Dr. , NM 87505 CREAGE DEDIC	RECEIV	020 Submit o 'ED	FORM C-10 Revised August 1, 201 one copy to appropriat District Offic AMENDED REPORT
	API Numbe	r		Pool Code		<u>^</u>	Pool Na	me	
		4682	5	<u>96994</u>		POBLAT D	RAW; UP	RWOLF	EAMP
Property C 7267				LA		ty Name 28 FED COM			Well Number #704H
⁷ OGRID N 7377	vo.			E		JRCES, INC.			'Elevation 3322'
•					¹⁰ Surface	Location			
UL or lot no. P	Section 28	Towaship 25-S	Range 34–E	, Lot Ida	•		Feet from the 1318'	East/West li EAST	ne County LEA
			11	Bottom H	ole Location I	f Different From Su	rface		
UL or lot no.		Towaship	Range	Lot Ida	Feet from	the North/South line	Feet from the	East/West I	
A	21	25-S	34-E	-	100'	NORTH	1307'	EAST	LEA
¹² Dedicated Acres 1280.00	¹³ Joint or 1	nfill ^{pu} C	onsolidation Co	de ¹³ Ori	der No.				

No allowable will be assigned to this completion until all interests have been consolidated or a non-standard unit has been approved by the division.

X=804444,87 Y=409621,34			DWER MOST PEF TOM HOLE LOCA IEW MEXICO EAS NAD 1983 X=808426 Y=409551 AT.: N 32.122995	RFJ ATTION ST	1307		X = 80973221 Y = 409551.04	17OPERATOR CERTIFICATION / kereby certify that the information contained herein is true and complete to the leaf of my knowledge and being, and that this expendentian either more a working information and watered information is the leaf technology the program bettem here knowledge and watered information with an outline of such a subset location personal to a contract with an ouncer of such a subset of or working information is a contract with an ouncer of such a subset of working information when the subset of period a generated or a compulsery positive order hereinform eatered by the division.
		10	NG.: W 103,4705	44-10361.2			X=809753.23 Y=407022.62	Jayna K. Holly. 3/13/19 Jayna K. Hobby
20	2	X=804488.80 Y=404319.87		765E = 279			330 [.] 22	Printied Nome Jayna_Hobby@eogresources.com E-mail Addrese
29	28				5	AREA	27 X=809775.92 Y=404381.47	¹⁸ SURVEYOR CERTIFICATION I hereby certify that the well location shown on this plat was plotted from field nates of actual surveys made by me or under my supervision, and that the
X=804514.41 Y=401695.58			NEW ME NAC X=8	ELOCATION XICO EAST) 1983 08502 99290	PRODUCING /	PROJECT AF	FIRST TAKE POINT NEW MEXICO EAST NAD 1983 X=808509 Y=399190	same is true to the best of my belief.
			LAT.: N3	12.0947908 103.4706051	1318*		LAT.: N 32.0945158 LONG.: W 103.4705855	
X=804533.62 Y=399057.16		100"	100.3* X=807177.58 Y=399079.42	202	1312		X=809821.52 Y=399101.38	Certificada Number

eceived by OCD: 2/9/2021 7:52:27	AM		Page 21 of 114
6		HOBBS OCI	Page 21 of 114 <i>ALM</i> / F / F
District I 1625 N. French Dr., Hobbs, NM 88240 Phone: (575) 393-6161 Fax: (575) 393-0720 District II 811 S. First St., Artesia, NM 88210 Phone: (575) 748-1283 Fax: (575) 748-9720 District III	Energy, Minerals & Natural Resources Department	FEB 0 4 2020	Revised August 1, 2011 it one copy to appropriate
1000 Rio Brazos Road, Aztec, NM 87410 Phone: (505) 334-6178 Fax: (505) 334-6170 <u>District IV</u> 1220 S. St. Francis Dr., Santa Fe, NM 87505 Phone: (505) 476-3460 Fax: (505) 476-3462	OIL CONSERVATION DIVISION 1220 South St. Francis Dr. Santa Fe, NM 87505		AMENDED REPORT
	ELL LOCATION AND ACREAGE DEDICATIO	ON PLAT	

- <u> </u>	API Numbe	\sim		² Pool Code		³ Pool Name						
70-02	-46	690		98094		Bobcat Draw; Upper Wolfcamp						
⁴ Property	Code		•		6W	Well Number						
3267	326367 LAKEWOOD 28 FED COM #705H											
⁷ OGRID No. ⁸ Operator Name ⁹ Elevation												
7377 EOG RESOURCES, INC.												
					¹⁰ Surface Lo	ocation	<u> </u>	-				
UL or lot no.	Section	Township	Range	Lot Idn	Feet from the	North/South line	Feet from the	East/West line	County			
0	28	25-S	34-E	-	200'	SOUTH	1351'	EAST	LEA			
	•	-	¹¹ B	ottom Ho	le Location If D	ifferent From Sur	face					
UL or lot no.	Section	Township	Range	Lot Idn	Feet from the	North/South line	Feet from the	East/West line	County			
B	21	25–S	34-E	-	100'	NORTH	1650'	EAST	LEA			
¹² Dedicated Acres	¹³ Joint or	Infill ¹⁴ Co	nsolidation Code	e ¹⁵ Orde	er No.							
640.00												
L												

No allowable will be assigned to this completion until all interests have been consolidated or a non-standard unit has been approved by the division.

	X=807098.27 Y=409641.26	X=809732.21 Y=409661.04
16	IO0" IO1" LAST TAKE POINT/ 1050" BOTTOM HOLE LOCATION 1 NEW MEXICO EAST 1 NAD 1983 X=808426 Y=409551 1 LAT:: N 32.1229958 1 LONG:: W 103.4705848 1	1 ⁷ OPERATOR CERTIFICATION 1 hereby certify that the information contained herein is true and complete to the best of my knowledge and belief, and that this organization either murs a working interest or unleased means in the land including the proposed bottom hole location or hose a right to drill this well at this location pursuant to a contract with an owner of such a vident at this location pursuant is a contract with an owner of such a videnter or warting interest, or to a voluntary pooling agreement or a compulsory pooling order heretofore entered by the division.
	FED PERF POINT NEW MEXICO EAST NAD 1983 X=808127 Y=404366 LAT.: N 32.1087513 LONG.: W 103.4716848	Tina Huerta 9/16/19 Signature Date Tina Huerta Printed Name tina_huerta@eogresources.com E-mail Address
20	21	21 22 x=809775.92
29	28	¹⁸ SURVEYOR CERTIFICATION ¹⁸ SURVEYOR CERTIFICATION ¹ hereby certify that the well location shown on this plat was plotted from field notes of actual surveys made by me or under my supervision, and that the same is true to the best of my belief.
	UPPER MOST PERF. NEW MEXICO EAST NAD 1983 X=808171 Y=399188 LAT.: N 32.0945154 LONG.: W 103.4716770 Az = 251.07 315.3' 1000	SURFACE LOCATION NEW MEXICO EAST NAD 1983 X=808469 Y=399290 LAT:: N 32.0947908 LONG:: W 103.4707117
	X=807177.58 Y=399079.42	X=809821.52 Y=399101.38

District I 1625 N. French Dr., Hobbs, NM 88240 Phone: (575) 393-6161 Fax: (575) 393-0720 District II 811 S. First St., Artesia, NM 88210 Phone: (575) 748-1283 Fax: (575) 748-9720 District III FORM C-102 State of New Mexico Energy, Minerals & Natural Resource HOBBS OCD Revised August 1, 2011 Submit one copy to appropriate Department FEB 04 2020 **District Office OIL CONSERVATION DIVISION** 1220 South St. Francis Dr. District IV 1220 S. St. Francis Dr., Santa Fe, NM 87505 Phone: (505) 476-3460 Fax: (505) 476-3462 RECEIVED AMENDED REPORT Santa Fe, NM 87505

		W	ELL LO	CATIO	N AND AC	REAGE DEDIC.	ATION PLA	Т				
1	API Numbe	r		² Pool Code		-	³ Pool Na	me				
30-025-	468	351	980	94	Bo	Bobcat Draw; Upper Wolfcamp						
⁴ Property C	ode				5Property	⁵ Property Name ⁶ Well Numb						
多て.6767 LAKEWOOD 28 FED COM #706H									706H			
⁷ OGRID No. ⁸ Operator Name ⁹ Elevation												
7377				EO	G RESOU	RCES, INC.			3316'			
					¹⁰ Surface	Location						
UL or lot no.	Section	Township	Range	Lot Idn	Feet from th	e North/South line	East/West line	County				
0	28	25–S	34-E	-	200'	SOUTH	2110'	EAST	LEA			
	-		¹¹ B	ottom Hol	le Location If	Different From Sur	face	B				
UL or lot no.	Section	Township	Range	Lot Idn	Feet from th	e North/South line	Feet from the	East/West line	County			
В	21	25–S	34-E	-	100'	NORTH	1980'	EAST	LEA			
¹² Dedicated Acres 640.00	¹³ Joint or	Infili ¹⁴ Co	asolidation Code	¹⁵ Orde	er No.	•						

No allowable will be assigned to this completion until all interests have been consolidated or a non-standard unit has been approved by the division.

			 , \	<u>10</u> 0'			
	LOWER MC BOTTOM HOL NEW MEX NAD	E LOCATION		1980'		X=809732.21 Y=409661.04	¹⁷ OPERATOR CERTIFICATION I hereby certify that the information contained herein is true and complete to the best of my knowledge and belief, and that this organization either owns a working interest or unleased mineral interest in the land including the proposed bottom hole location or has a right to drill this well at this location pursuant to a contract with an owner of such a mineral or
	X=80 Y=40 LAT.: N 32 LONG.: W 10 FED PERF	7753 9546 .1229967 03.4727584 POINT	 			X=809753.23 Y=407022.62	working interest, or to a volcatory pooling agreement or a computary pooling order heretafure entered by the division. Lisa Trascher 9/24/19 Standture Date
	NEW MEXIC NAD 19 X=8077 Y=4043 LAT.: N 32.1 LONG.: W 103	983 797 363 1087503	r = 359.52* 10361.7			3307	Lisa Trascher Printed Name lisa_trascher@eogresources.com E-mdi Address
20	21 28		¥ 	AREA	AREA	27 27 X=809775.92 Y=404381.47 UPPER MOST PERF. NEW MEXICO EAST	¹⁸ SURVEYOR CERTIFICATION I hereby certify that the well location shown on this plat was plotted from field notes of actual surveys made by me or under my supervision, and that the
	NEW ME NAI X=8 Y=3 LAT.: N 3	L E LOCATION XICO EAST D 1983 07710 199284 32.0947902	 	PRODUCING AREA	PROJECT A		same is true to the best of my belief. 08/07/2018 Dote of Survey Signoture and South Protocolline Survey MEX
		6607177.58 200		<u>z = 127, 12°</u> 164. 1' 2110' 1980' <u>10</u> 0'		X=809821.52	Cartificate Number
	······································	*			14	Y=399101.38	LAKEWOOD 28 FED COM 706H REV3.DWG 9/13/2019 3:07:00 PM rdomingue

Released to Imaging: 10/13/2021 3:06:23 PM

Page 22 of 114

BLM/F/F

District III 1000 Rio Brazos Road, Aztec, NM 87410 Phone: (505) 334-6178 Fax: (505) 334-6170

Received by OCD: 2/9/2021 7:52:27 AM

Received	by	O _c CD:	2/9/2021	7:52:27	AM
----------	----	--------------------	----------	---------	----

District I 1625 N. French Dr., Hobbs, NM 88240 Phone: (575) 393-6161 Fax: (575) 393-0720 District II 811 S. First St., Artesia, NM 88210 Phone: (575) 748-1283 Fax: (575) 748-9720 District III 1000 Rio Brazos Road, Aztec, NM 87410 Phone: (505) 334-6178 Fax: (505) 334-6170 District IV 1220 S. St. Francis Dr., Santa Fe, NM 87505 Phone: (505) 476-3460 Fax: (505) 476-3462

HOBBS OCD Energy, Minerals & Natural Resources EB 0 4 2020 OIL CONSERVATION DIVISION RECEIVED mit one copy to appropriate 1220 South St. F. 1220 South St. Francis Dr. Santa Fe, NM 87505

BLM/F/F **FORM C-102**

Page 23 of 114

Revised August 1, 2011

AMENDED REPORT

WELL LOCATION AND ACREAGE DEDICATION PLAT API Numbe ²Pool Code ³Pool Name 8 30-025-98094 Bobcat Draw; Upper Wolfcamp ⁴Property Code Property Name Well Number 726767 #707H LAKEWOOD 28 FED COM OGRID No. ⁸Operator Name ⁹Elevation EOG RESOURCES. INC. 7377 3317' ¹⁰Surface Location UL or lot no. North/South lin Feet from the East/West line Section Township Range Lot Idn Feet from the County 0 28 25-S 34-E 200' SOUTH 2143' EAST LEA ¹¹Bottom Hole Location If Different From Surface UL or lot no. East/West line Feet from the North/South IIn Feet from the Section Township Range Lot Ide County 100' 2310' B 21 25-S 34–E NORTH EAST LEA ²Dedicated Acres ³Joint or Infill ⁴Consolidation Code ⁵Order No. 640.00

	X=807098.27 Y=409641,26	100'	X=809732.21 Y=409661.04	
LOWER MC BOTTOM HOL NEW MEX NAD X=800 Y=400 LAT.: N 32	E LOCATION // CO EAST // 1983 /423 /544	2304		¹⁷ OPERATOR CERTIFICATION I hereby certify that the information contained herein is true and complete to the best of my knowledge and belief, and that this organization either soms a a working interest or unleased minoral interest in the land including the proposed bottom hole location or has a right to drill this well at this location pursuant to a contract with an somer of such a minoral or working interest, or to a vobuntary pooling agreement or a compulsory pooling order hereinform entered by the division.
LONG.: W 11 FED PERF P NEW MEXICO NAD 198 X=80746	3.4738243 DINT EAST 3 8	r 10362.0'	X=809753.23 Y=407022.62	Lisa Trascher 9/24/19 Signeture Dete Lisa Trascher Printed Nome
Y=40436 LAT.: N 32.10 LONG.: W 103.4 20 21 29 28	37493	AZ = 369.62	22 27	lisa_trascher@eogresources.com E-mdl Address
23 20		IG AREA	X=803775.92 Y=404381.47	¹⁸ SURVEYOR CERTIFICATION I hereby certify that the well location shown on this plat was plotted from field notes of actual surveys made by me or under my supervision, and that the same is true to the best of my belief.
NEW ME	IOST PERF. XICO EAST 0 1983	PRODUCING	SURFACE LOCATION NEW MEXICO EAST NAD 1983 X=807677 Y=399284	06/07/2018 Deta of Survey State Detaining Signature and School Detaining States Detaining States
Y=3 LAT.: N	07511 99182 12.0945147 103.4738081	AZ = 239,16* 198,1'	LAT.: N 32.0947901 LONG.: W 103.4732691	24508
X=807177. Y=399079.	12 100	2143' 330' 2314' 200'	X=809821.52 Y=399101.38	Certificate Number

Page 24 of 114 BLN/P/P

FORM C-102

District Office

District I 1625 N. French Dr., Hobbs, NM 88240 Phone: (575) 393-6161 Fax: (575) 393-0720 District II 811 S. First St., Artesia, NM 88210 Phone: (575) 748-1283 Fax: (575) 748-9720 District III 1000 Rio Brazos Road, Aztec, NM 87410 Phone: (505) 334-6178 Fax: (505) 334-6170 District IV 1220 S. St. Francis Dr., Santa Fe, NM 87505 Phone: (505) 476-3460 Fax: (505) 476-3462

i --

Energy, Minerals & Natural Resources State of New Mexico Revised August 1, 2011 Department Submit one copy to appropriate FEB 04 2020 **OIL CONSERVATION DIVISION** 1220 South St. Francis Dr. RECEIVED AMENDED REPORT Santa Fe, NM 87505

WELL LOCATION AND ACREAGE DEDICATION PLAT

	¹ API Numbe			² Pool Code			³ Pool Nan	ne						
30-025-	4689	53	9	98094	Bob	Bobcat Draw; Upper Wolfcamp								
⁴ Property (Code	*	•		⁵ Property N	lame			/ell Number					
3267	67			LAK	EWOOD 28	FED COM		#	4708H					
⁷ OGRID No. ⁸ Operator Name ⁹ Elevation														
7377 EOG RESOURCES, INC. 3316'														
					¹⁰ Surface Lo	ocation		•						
UL or lot no.	Section	Township	Range	Lot Idn	Feet from the	North/South line	Feet from the	East/West line	County					
N	28	25-S	34-E	-	200'	SOUTH	WEST	LEA						
	•	•	11	Bottom Hol	e Location If D)ifferent From Sur	face	· - · •						
UL or lot no.	Section	Township	Range	Lot Idn	Feet from the	North/South line	Feet from the	East/West line	County					
B	21	25-S	34-E	-	100'	NORTH	2584'	EAST	LEA					
¹² Dedicated Acres	¹³ Joint or 1	Infill ¹⁴ Co	nsolidation Cod	te ¹⁵ Orde	r No.	_								
640.00														

No allowable will be assigned to this completion until all interests have been consolidated or a non-standard unit has been approved by the division.

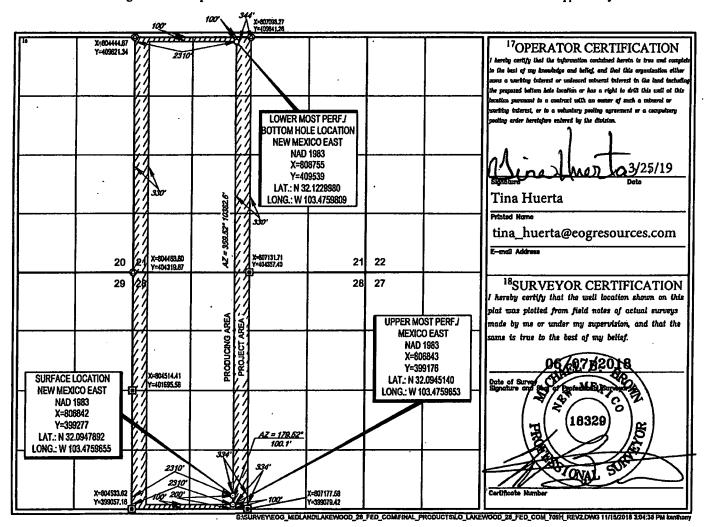
	X=807098.27 Y=409641.26	and the second s	X=809732.21 Y=409661.04	
ВО	700- LOWER MOST PERF J DTTOM HOLE LOCATION NEW MEXICO EAST NAD 1983 X=807149 Y=409542 LAT.: N 32.1229975 ONG.: W 103.4747097	2584		¹⁷ OPERATOR CERTIFICATION I hereby certify that the information contained herein is true and complete to the best of my knowledge and betief, and that this organization either owns a working interest or unleased mineral interest in the land including the proposed bottom hale location, or has a right to abili this well at this location pursuant to a contract with an owner of such a mineral or working interest, or to a voluntary pooling agreement or a compulsory pooling order heretafore entered by the division.
	FED PERF POINT NEW MEXICO EAST NAD 1983 X=807188 Y=404358		X=809753.23 Y=407022.62	Lisa Trascher 9/24/19 Signeture Date Lisa Trascher Printed Name
	LAT.: N 32.1087484 LONG.: W 103.4747173	330'	21 22	lisa_trascher@eogresources.com E-mai Address
29	28	AREA	28 27 x=809775.92 Y=404381.47 S UPPER MOST PERF. X NEW MEXICO EAST	¹⁸ SURVEYOR CERTIFICATION I hereby certify that the well location shown on this plat was plotted from field notes of actual surveys made by me or under my supervision, and that the
SURFACE LOCATION NEW MEXICO EAST NAD 1983 X=806875 Y=399277		PRODUCING AREA	NAD 1983 X=807227 Y=399180 LAT.: N 32.0945144 LONG.: W 103.4747250	same is true to the best of my belief. 08/07/2018 Date of Survey A DOM Signature and the of Protocology of the survey MB2 (19)
LAT.: N 32.0947893 LONG.: W 103.4758589	<u>AZ = 105,44*</u> 365, 1' 2343' 361'			Certificite Number
	X=807177.58 200' Y=399079.42	100'	X=809821.52 Y=399101.38	EWOOD 28 FED COM 708H REV3.DWG 9/13/2019 3:32:31 PM rdomingue

HOBBS OCD	B2m /F
District II District II Department RECEIVED it one of the second s	FORM C-102 evised August 1, 2011 e copy to appropriate District Office MENDED REPORT
WELL LOCATION AND ACREAGE DEDICATION PLAT	
API Number Pool Code Pool Name	
30-025-46854 98094 Bobcat Draw; Upper Wolfcamp	Wall Mouse have

Page 25 of 114

Property 3267		-Property Name									
'ogrid 7377		*Operator Name EOG RESOURCES, INC. 3315'									
					¹⁰ Surface Lo	cation					
UL or lot no.	Section	Township	Range	Lot Idn	Feet from the	North/South line	Feet from the	East/West line	County		
N	28	25–S 34–E – 200' SOUTH 2310' WEST L									
	·	· · · · · · · · · ·	11 _B	lottom Hole	Location If Di	ifferent From Sur	face				
UL or lot no.	Section	Township	Range	Lot Ida	Feet from the	North/South line	Feet from the	East/West line	County		
С	21	25-S 34-E - 100' NORTH 2310' WEST L									
17Dedicated Acres	Joint or I	afili ¹⁴ Ce	ansolidation Code	e ¹⁵ Order	No.	· ·					

No allowable will be assigned to this completion until all interests have been consolidated or a non-standard unit has been approved by the division.



Released to Imaging: 10/13/2021 3:06:23 PM

Received by OCD: 2/9/2021 7:52:27 AM

640.00

District 1 1625 N. French Dr., F Phone: (575) 393-616 District II 811 S. First St., Artes Phone: (575) 748-125 District III 1000 Rio Brazos Roa Phone: (505) 334-617 District IV 1220 S. St. Francis Di Phone: (505) 476-346	il Fax: (575) 3 ia, NM 88210 i3 Fax: (575) 7 d, Aztec, NM 8 '8 Fax: (505) 3 r., Santa Fe, NM	93-0720		Energy, OIL C 12	State of Ne Minerals & Depart ONSERVA 220 South St Santa Fe, N	w Mexico Natural Resou ment FION DIVISE Francis D M 87505 EAGE DEDIC		R Submit or NED	BLM/E/FORM C-102 FORM C-102 Revised August 1, 2011 the copy to appropriate District Office AMENDED REPORT	
	¹ API Numbe	F		² Pool Code	AND ACK	EAGE DEDIC	ATION FLA ^J Pool Na	me		
30-02	546	650		98094		Bob	cat Draw; Up	per Wolfcam	p	
¹ Property 0 3267	67		-	LA	³ Property N KEWOOD 28	FED COM			Well Number #710H	
⁷ ogrid 7377	No.			EC	⁸ Operator P OG RESOUR	CES, INC.			⁹ Elevation 3316'	
					¹⁰ Surface L	ocation				
UL or lot no. N	Section 28	Township 25–S	Range 34–E	Lot Idn —	Feet from the 200'	East/West lin WEST	e County LEA			
	•	•	¹¹ Bottom Hole Location If Different From Surface							
UL or lot no.		Township	Range		East/West lin					
С	21	25-S	34-E	-	WEST	LEA				
¹² Dedicated Acres 640.00	¹³ Joint or	Infill ¹⁴ Co	onsolidation Co	solidation Code ¹⁵ Order No.						

Page 26 of 114

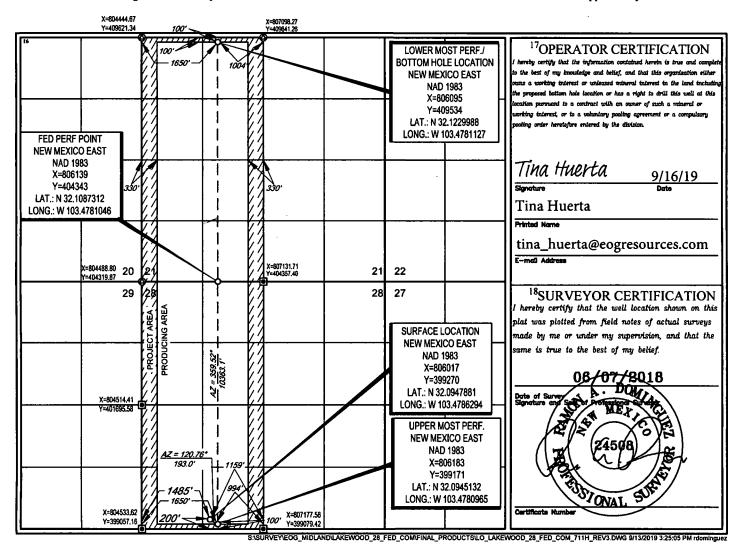
No allowable will be assigned to this completion until all interests have been consolidated or a non-standard unit has been approved by the division.

			100	-		X=807098.27 Y=409641.26			
16	X=804444.67 Y=409621.34		100'			674'		LOWER MOST PERF./ BOTTOM HOLE LOCATION NEW MEXICO EAST NAD 1983 X=806425	¹⁷ OPERATOR CERTIFICATION I haveby certify that the information contained herein is true and complete to the best of my knowledge and britist, and that this organisation either owns a working interest or unleased mineral interest in the land including the proposed bottom hale location or has a right to drill this well at this location pursuant is a contract with an owner of such a mineral or
FED PERI NEW MEXI NAD 1 X=806 Y=404 LAT.: N 32.	CO EAST 1983 5469 1348		3307					Y=409536 LAT.: N 32.1229984 LONG.: W 103.4770468	working interest, or to a voluniary pooling agreement or a compulsory pooling order heretafore entered by the division. TINA HUEVLA 9/16/19 Signature Date
LONG.: W 10					Ê	330'			Tina Huerta Printed Norme
	20	21	X=804488.80 Y=404319.87			X=807131.71 Y=404357.40	21	22	tina_huerta@eogresources.com E-mail Address
	29	AREA	AREA				28		¹⁸ SURVEYOR CERTIFICATION I hereby certify that the well location shown on this plat was plotted from field notes of actual surveys
		PROJECT /	544514.41	<u>47 - 359.52</u> °	1000.9			UPPER MOST PERF. - NEW MEXICO EAST NAD 1983 X=806513 Y=399174 LAT.: N 32.0945136	made by me or under my supervision, and that the same is true to the best of my belief. 06/07/2018 Date of Survey A. DOM.
	[<u>AZ = 250,89°</u> 313.4'		LONG.: W 103.4770309 SURFACE LOCATION NEW MEXICO EAST NAD 1983 X=806809	Deter of Survey Signature and Set of Philaster MEX- WEX- 24508
	X=804533.62 Y=399057.16			664		200' X=807177.58 Y=399079.42		Y=399276 LAT.: N 32.0947892 LONG.: W 103.4760721	Certificate Number

Received by OCD: 2/9/2021 7:52:27 AM

۰.

District 1 1625 N. French Dr., H	Johne NM 882	10			State of Ne	w Mexico			FORM C-10		
Phone: (575) 393-616 District II			•]	Energy.	Minerals &	Natural Resou	irces	R	evised August 1, 201		
811 S. First St., Artesi Phone: (575) 748-128		49.0700			Depart	Natural Resource ment TION DIVISION Francis DrDE	BS OUL	Submit on	e copy to appropriat		
District III				OILC	ONSERVA'	TION DIVISIO	DN		District Offic		
1000 Rio Brazos Road Phone: (505) 334-617				12	20 South St	. Francis DrDE	c 1 7 2019				
District IV 1220 S. St. Francis Dr	., Santa Fe, NM	87505			Santa Fe, N	IM 87505			MENDED REPORT		
Phone: (505) 476-346					Sama PC, P	111 0/JUJ	ECEIVER	ן –			
			TILIO	C ATTO		RACEDED	ECCU	T			
	¹ API Numbe		<u>ELL LO</u>	² Pool Code	N AND ACK	EAGE DEDIC	AIION PLA ³ Pool Nar				
7.000		665		98094		Bobo	at Draw; Upp	•			
Property	-/ (-4-		/00/1	SProperty N		at Diaw, Opp		Well Number		
3267	67			LA	KEWOOD 28	FED COM		#711H			
⁷ OGRID I					⁸ Operator 1	Name		⁹ Elevation			
7377				EC	G RESOUR	CES, INC.			3318'		
					¹⁰ Surface L	ocation		•			
UL or lot no.	Section	Township	Range	Lot Idn	Feet from the	North/South line	Feet from the	East/West line	County		
N	28	25-S	34-E	-	200'	SOUTH	1485'	WEST	LEA		
	•	1	11B	ottom Ho	le Location If I	Different From Sur	face		·,		
UL or lot no.	Section	Township	Range	Lot Idn	Feet from the 100'	North/South line	Feet from the	East/West lin	County		
С	21	25–S	34-E	-	WEST	LEA					
12Dedicated Acres	¹³ Joint or	lafil) ¹⁴ Co	nsolidation Cod	¹⁵ Ord	er No.	••••••••••••••••••••••••••••••••••••••	_ _		·		



ž

Page 28 of 114 ALM/P/5

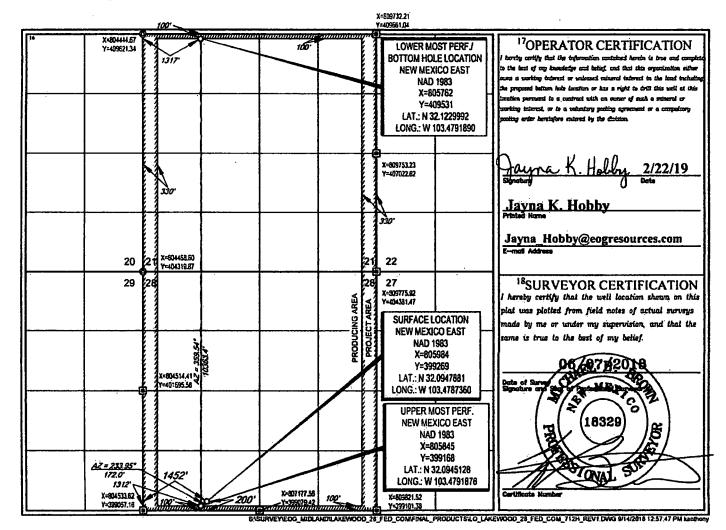
District 1 1625 N. French Dr., Hobbs, NM 88240 Phone. (575) 393-6161 Fax. (575) 393-0720 District II 811 S. First St., Artesia, NM 88210 Phone (575) 748-1283 Fax (575) 748-9720 District III 1000 Rio Brazos Road, Aztec, NM 87410 Phone: (505) 334-6178 Fax: (505) 334-6170 District IV 1220 S. St. Francis Dr., Santa Fe, NM 87503

Phone: (505) 476-3460 Fax: (505) 476-3462

State of New Mexico Energy, Minerals & Natural Resources Department **OIL CONSERVATION DIVISION** 1220 South St. Francis Dr. Santa Fe, NM 87505

HOBBS OCD FORM C-10. Revised August 1, 2011 JAN 07 2000 District Office RECEIVED AMP

		W	ELL LO	CATIO	N AND ACR	EAGE DEDICA	ATION PLAT	ſ				
	API Number 10-025-	46687	>	² Pool Code_ 96994	26094	BOBCAT	Pool Nan	ne <u>ANNUL</u>				
Property Code Property Name Well Number 72.67.67 LAKEWOOD 28 FED COM #712H												
⁷ OGRID 1 7377	Na.	⁸ Operator Name EOG RESOURCES, INC. 3316'										
					¹⁰ Surface Lo	cation						
UL or lot nó: N	Section 28	Township 25-S	Range 34-E	Lot Ida —	Feet from the 200'	North/South line	Feet from the 1452'	East/West line WEST	County LEA			
			11 ₈	ottom Ho	le Location If D	ifferent From Sur	face					
UL or lot no. D	Section 21	Township 25–S	Range 34-E	Lat Ida —	Feet from the 100'	North/South line NORTH	Feet from the 1317'	East/West line WEST	County			
² Dedicated Acres 1280.00	Joint or 1	iafili l ¹⁴ Co	usolidation Cod	e ^{if} Orde	r No.				·			



Page 29 of 114 BLM/F/F

District I 1625 N. French Dr., Hobbs, NM 88240 Phone: (575) 393-6161 Fax: (575) 393-0720 District III 811 S. First St., Artesia, NM 88210 Phone: (575) 748-1283 Fax: (575) 748-9720 District III 1000 Rio Brazos Road, Aztec, NM 87410 Phone: (505) 334-6178 Fax: (505) 334-6170 District IV 1220 S. St. Francis Dr., Santa Fe, NM 87505 Phone: (505) 476-3460 Fax: (505) 476-3462

State of New Mexico Energy, Minerals & Natural **FAOBBS OCD** Department OIL CONSERVATION DIVISION 17 2019 1220 South St. Francis Dr. Santa Fe, NM 87505 **RECEIVED** FORM C-102 Revised August 1, 2011 Submit one copy to appropriate District Office

AMENDED REPORT

		V	VELL LO	CATIO	N AND ACR	EAGE DEDICA	ATION PLAT	Г				
I	API Numbe	r		² Pool Code			³ Pool Nar	ne				
Property C	4 46	692	98094 Bobcat Draw; Upper Wolfcamp									
Property C A 2-6	ode 767		⁵ Property Name LAKEWOOD 28 FED COM #713H									
⁷ ogrid m 7377	No.			⁸ Operator Name ⁹ Elevation EOG RESOURCES, INC. 3320'								
	¹⁰ Surface Location											
UL or lot no.	Section	Township	Range	Lot Ida	Feet from the	North/South line	Feet from the	East/West line	County			
М	28	25-S	34-E	-	200'	SOUTH	866'	WEST	LEA			
			11	Bottom Ho	le Location If D	ifferent From Surf	face	.				
UL or lot no.	Section	Township	Range	Lot Ida	Feet from the	North/South line	Feet from the	East/West line	County			
D	21	25-S	34-E	4-E – 100' NORTH 990' WEST LEA								
¹² Dedicated Acres 640.00	¹³ Joint or	Infill ¹⁴ C	onsolidation Co	de ¹⁵ Ord	ler No.			_				

X=804444.67 Y=409621.34 <i>100'</i>	X=807098.27 Y≈409841.28	
** 990' 700' FED PERF POINT 700' NEW MEXICO EAST 700' NAD 1983 X=805445 Y=408305 LAT.: N 32.1196367 LONG.: W 103.4802440 1	LOWER MOST PERF./ BOTTOM HOLE LOCATION NEW MEXICO EAST NAD 1983 X=805435 Y=409529 LAT.: N 32.1229995 LONG.: W 103.4802445	¹⁷ OPERATOR CERTIFICATION I hereby certify that the information contained Arrein is free and complete to the best of my knowledge and bettif, and that this organization either souns a working interest or unlessed mineral interest in the land chulding the proposed bottom hale location or has a right to drill this well at this location persuant to a contract with an owner of such a mineral or working interest, or to a wohntary pooling agreement or a compulsory pooling order hereinform entered by the division.
FED PERF POINT NEW MEXICO EAST NAD 1983 X=805479 Y=404334 LAT.: N 32.1087198 LONG.: W 103.4802361 X=804488.80	330'	Tina Huerta 9/16/19 Signature Data Tina Huerta Printed Name tina_huerta@eogresources.com
Y=404319.87 20 21 29 28	X=807131.71 Y=404357.40 21 22 D 28 27	¹⁸ SURVEYOR CERTIFICATION I hereby certify that the well location shown on this
	SURFACE LOCATION NEW MEXICO EAST NAD 1983	plat was plotted from field notes of actual surveys made by me or under my supervision, and that the same is true to the best of my belief.
X=804514.41 Y=401695.58	X=805398 Y=399264 LAT.: N 32.0947873 LONG.: W 103.4806266	06/07/2018 Derie of Survey
<u>AZ = 128.55*</u> 158.9'	UPPER MOST PERF. NEW MEXICO EAST NAD 1983 X=805523 Y=399165	Separture and Sea extremented an every compared with the second s
866' 990' X=804533.62 Y=393057.16	LAT.: N 32.0945124 LONG: W 103.4802276 X=807177.58 Y=39078.42	Certificate Number



BLM/F/F **FORM C-102**

Page 30 of 114

District I 1625 N. French Dr., Hobbs, NM 88240 Phone: (575) 393-6161 Fax: (575) 393-0720 District II 811 S. First St., Artesia. NM 88210 Phone: (575) 748-1283 Fax: (575) 748-9720

District III

1000 Rio Brazos Road, Aztec, NM 87410 Phone: (505) 334-6178 Fax: (505) 334-6170 District IV

1220 S. St. Francis Dr., Santa Fe, NM 87505 Phone: (505) 476-3460 Fax: (505) 476-3462

²Dedicated Acres

640.00

Joint or Infill

Consolidation Code

Energy, Minerals & Natural Resource Revised August 1, 2011 Submit one copy to appropriate OIL CONSERVATION DIVISION FEB 04 2020 1220 South St. Francis Dr. Santa Fe, NM 87505

State of New Mexico

District Office

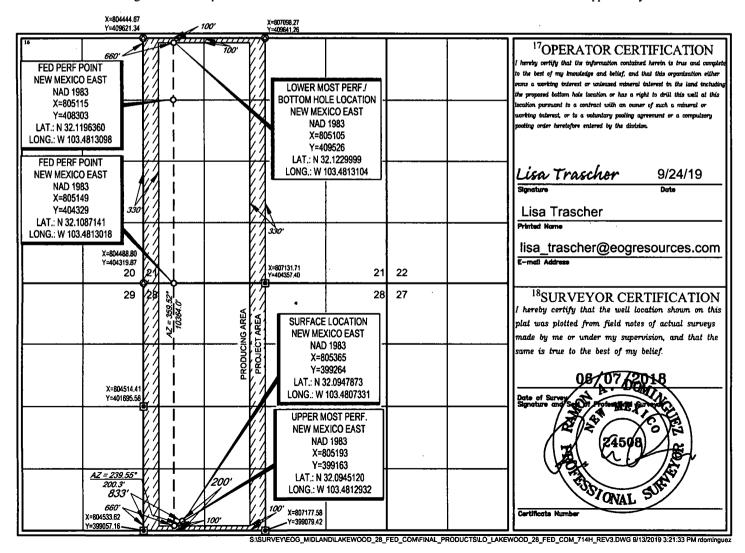
AMENDED REPORT

RECEIVED

WELL LOCATION AND ACREAGE DEDICATION PLAT API Number Pool Code Pool Nam 30-025- 468 98094 Bobcat Draw; Upper Wolfcamp **Property Code** Property Name Well Number LAKEWOOD 28 FED COM 726767 #714H ⁸Operator Name OGRID No. ⁹Elevation EOG RESOURCES, INC. 3320' 7377 ¹⁰Surface Location UL or lot no. Township Range Lot Idn Feet from the North/South line Feet from the East/West lin County Section 28 25-S34 - E200' SOUTH 833' WEST LEA М ¹¹Bottom Hole Location If Different From Surface UL or lot no. Lot Idn Feet from the North/South line Feet from the East/West line County Sectio Township Range D 21 25-S 34-E 100' NORTH 660' WEST LEA

No allowable will be assigned to this completion until all interests have been consolidated or a non-standard unit has been approved by the division.

⁵Order No.

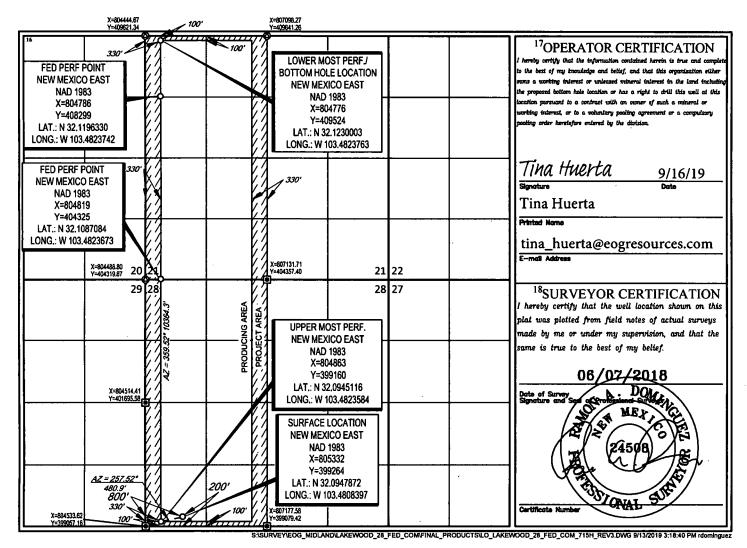


Page 31 of 114 BLM/F

State of New Mexico Energy, Minerals & Natural Records OCD Department HOPPES OCD OIL CONSERVATION DIVISION 17 2019 1220 South St. Francis Dr. Santa Fe, NM 87505 RECEIVED District 1 1625 N. French Dr., Hobbs, NM 88240 Phone: (575) 393-6161 Fax: (575) 393-0720 **FORM C-102 Revised August 1, 2011** District II 811 S. First St., Artesia, NM 88210 Submit one copy to appropriate Phone: (575) 748-1283 Fax: (575) 748-9720 District III **District Office** 1000 Rio Brazos Road, Aztec, NM 87410 Phone: (505) 334-6178 Fax: (505) 334-6170 District IV 1220 S. St. Francis Dr., Santa Fe, NM 87505 **AMENDED REPORT** Phone: (505) 476-3460 Fax: (505) 476-3462

			<u>'ELL LU</u>		<u>N AND ACR</u>	EAGE DEDICA							
	API Number	r		² Pool Code			³ Pool Nar		-				
70-02	5-46	653		98094		Bob	cat Draw; Up	per Wolfcamp)				
⁴ Property C 32.67	Code	. /	⁵ Property Name LAKEWOOD 28 FED COM #715H										
⁷ ogrid m 7377	No.		⁸ Operator Name EOG RESOURCES, INC. 3321'										
	¹⁰ Surface Location												
UL or lot no.	Section	Township	Range	Lot Idn	Feet from the	North/South line	Feet from the	East/West line	County				
М	28	25-S	34–E	-	200'	SOUTH	800'	WEST	LEA				
			11 _B	lottom Ho	le Location If D	ifferent From Sur	face						
UL or lot no.	Section	Towaship	Range	Lot Idn	Feet from the	North/South line	Feet from the	East/West line	County				
D	21	25-S	25–S 34–E – 100' NORTH 330' WEST LEA										
¹² Dedicated Acres 640.00	¹³ Joint or 1	infill ¹⁴ Co	nsolidation Cod	e ¹³ Orde	r No.		_						

No allowable will be assigned to this completion until all interests have been consolidated or a non-standard unit has been approved by the division.



<u>District I</u> 1625 N. French Dr., H Phone: (575) 393-616 <u>District II</u> 811 S. First St., Artesi Phone: (575) 748-128 <u>District III</u> 1000 Rio Brazos Road Phone: (505) 334-617 <u>District IV</u> 1220 S. St. Francis Dr Phone: (505) 476-346	1 Fax: (575) 39 a, NM 88210 3 Fax: (575) 74 l, Aztec, NM 87 8 Fax: (505) 32 ., Santa Fc, NM	93-0720 18-9720 7410 34-6170 1 87505 76-3462		State of New Mexico Energy, Minerals & Natural Resources Department HOBBS OCD OIL CONSERVATION DIVISION 1220 South St. Francis Dr. FEB 0 4 2020 Santa Fe, NM 87505 RECEIVED CLL LOCATION AND ACREAGE DEDICATION PLAT							GLM / JC / JC FORM C-102 evised August 1, 2013 e copy to appropriate District Office MENDED REPORT	
	API Number		<u>ELL LC</u>	Pool Code	N AND	ACRE	CAGE DEDIC	CATION PLA ³ Pool Na				
)25- 4			97369	96661	HAR	NN TANKRO	d Hills; Bone S	Spring E	last-		
⁴ Property C					⁵ Pr	operty Nar		· · · ·		6Well Number		
3267				LA			FED COM			301H		
⁷ OGRID 1 7377	No.			FO	•	erator Na	ES, INC.			[°] Elevation 3321		
				EU			-				3321	
						face Loc						
UL or lot no. P	28	Township 25–S	Range 34–E	Lot Idn —	260	rom the	North/South line	Feet from the	EA	nst/West line ST	County LEA	
			11	Bottom Ho	le Locatio	on If Dif	fferent From Su	rface				
UL or lot no.		Township	Range	Lot Idn		from the	North/South line			ast/West line		
A	21	25–S								ST	LEA	
¹² Dedicated Acres 640.00	¹³ Joint or 1	Infill ¹⁴ Col	solidation Co	de ¹⁵ Ord	er No.		•					

Page 32 of 114

No allowable will be assigned to this completion until all interests have been consolidated or a non-standard unit has been approved by the division.

	X=807098.23 Y=409641.20		
1 ⁶		5 7 7 7 7 7 7 7 7 7 7 7 7 7	ST to the best of my knowledge and besief, and that this organization either owns a working interest or unleased mineral interest in the land including the proposed bottom hale location or has a right to drill this well at this location pursuant to a contract with an owner of such a mineral or working interest or to a voluntary pooling agreement or a compulsory pooling order hereighter entered by the division. Star L Harrell Printed Norme Star harrell@eogresources.com E-medl Addresse
	NAD 1927 X=768209 Y=399300 LAT.: N 32.0948309 LONG.: W 103.4672507 NAD 1983 X=809396 Y=399358 LAT.: N 32.0949560 LONG.: W 103.4677175 X=807177.5 Y=399078.4	Y Long. w 103.400540 NAD 1983 X=809491 Y=399199 LAT.: N 32.0945167 LONG.: W 103.467414 LONG.: W 103.4674144 100' 260'	B Dete of Super- Signature det the or excession determined Signature det the or excession determined ME2- 24508 Certificate Number Certificate Number


Received by OCD: 2/9/2021 7:52:27 AM

Page 33 of 114

District I 1625 N. French Dr., Hobbs, NM 88240	State of New Mexico			FORM C-102
Phone: (575) 393-6161 Fax: (575) 393-0720 District II	Energy, Minerals & Natural Resources	5	R	evised August 1, 2011
811 S. First St., Artesia, NM 88210 Phone: (575) 748-1283 Fax: (575) 748-9720	Department	HOBBS	Submit on	e copy to appropriate
District III 1000 Rio Brazos Road, Aztec, NM 87410	OIL CONSERVATION DIVISION	OCD = 110 04/09/2020		District Office
Phone: (505) 334-6178 Fax: (505) 334-6170 District IV	1220 South St. Francis Dr.	RECEIVED	_	evised August 1, 2011 e copy to appropriate District Office MENDED REPORT
1220 S. St. Francis Dr., Santa Fe, NM 87505 Phone: (505) 476-3460 Fax: (505) 476-3462	Santa Fe, NM 87505	RE-		MENDED REPORT
	WELL LOCATION AND ACREAGE DEDICATI	ON DI AT		
	WEEL LOCATION AND ACKEAGE DEDICATI	UNILAI		

¹ API Number 30-025- 47078 ² Pool Code ³ Pool Name 96661 HARDIN TANK; BONE SPR											
⁴ Property C 326767	Code	⁵ Property Name LAKEWOOD 28 FED COM 302H									
⁷ ogrid m 7377	No.		⁸ Operator Name ⁹ Elevation EOG RESOURCES, INC. 3322'								
	¹⁰ Surface Location										
UL or lot no.	Section	Township	Range	Lot Idn	Feet from the	North/South line	Feet from the	East/West line	County		
Р	28	25-S	34-E	-	260'	SOUTH	1225'	EAST	LEA		
			¹¹ B	ottom Ho	le Location If D	oifferent From Su	rface				
UL or lot no.	Section	Township	Range	Lot Idn	Feet from the	North/South line	Feet from the	East/West line	County		
A	21	25–S	34-E	-	100'	NORTH	1254'	EAST	LEA		
¹² Dedicated Acres 640.00	¹³ Joint or 1	infill ¹⁴ Cor	solidation Code	e ¹⁵ Orde	er No.						

No allowable will be assigned to this completion until all interests have been consolidated or a non-standard unit has been approved by the division.



ACOG_MIDLAND\LAKEWOOD_28_FED_COM\FINAL_PRODUCTS\LO_LAKEWOOD_28_FED_COM_302H_REV1.DWG 5/28/2019 3:56:35 PM rdomingue: Released to Imaging: 10/13/2021 3:06:23 PM

Page 34 of 114 BLM,

District I 1625 N. French Dr., Hobbs, NM 88240 Phone: (575) 393-6161 Fax: (575) 393-0720 District II 811 S. First St., Artesia, NM 88210 Phone: (575) 748-1283 Fax: (575) 748-9720 District III 1000 Rio Brazos Road, Aztec, NM 87410 Phone: (505) 334-6178 Fax: (505) 334-6170 District IV 1220 S. St. Francis Dr., Santa Fe, NM 87505 Phone: (505) 476-3460 Fax: (505) 476-3462 State of New Mexico Energy, Minerals & Natural **PROBES OCD** Department OIL CONSERVATION DIVISIONS 0 2020 1220 South St. Francis Dr. Santa Fe, NM 87505 **RECEIVED**

FORM C-102 Revised August 1, 2011 Submit one copy to appropriate District Office

AMENDED REPORT

			WELL LO	JUATIO	N AND ACK	EAGE DEDIC.					
	'API Number 25- 46			² Pool Code 97369	7666	HARDIR	d Hills; Bone	^{™e} Spring East -			
⁴ Property Code ³ Property Name ⁴ Well Numbe 32.6767 LAKEWOOD 28 FED COM 303H											
⁷ OGRID N 7377	No.			EC	⁸ Operator N DG RESOUR				⁹ Elevation 3315'		
					¹⁰ Surface Lo	ocation					
UL or lot no.	Section	Township	Range	Lot Idn	Feet from the	North/South line	Feet from the	East/West line	County		
0	28	25-S	34-E	-	260'	SOUTH	2050'	EAST	LEA		
			11	Bottom Ho	le Location If D	ifferent From Sur	face				
UL or lot no.	Section	Township	Range	Lot Idn	Feet from the	North/South line	Feet from the	East/West line	County		
B	21	25–S	34-E	-	100'	NORTH	2178'	EAST	LEA		
¹² Dedicated Acres 640.00	¹³ Joint or 1	lefiil ¹⁴ ,	Consolidation Co	de ¹⁵ Ord	ler No.						

No allowable will be assigned to this completion until all interests have been consolidated or a non-standard unit has been approved by the division.

					100'				
16	BOTTOM NEW N N	MOST PERF J HOLE LOCATION JEXICO EAST AD 1927 =766369	X=807098.27 Y=40964126		 	2178'	X=809732.21 Y=409661.04		¹⁷ OPERATOR CERTIFICATION I hereby certify that the information contained herein is true and complete to the best of my knowledge and belief, and that this organisation either cours a working interest or unleased minaral interest in the land including the proposed bottom hole location or has a right to drill this well at this location pursuant to a contract with an ensure of such a unburnal or working interest, or to a wohndary pooling agreement or a compulsory pooling order heretofure entered by the division.
	LAT.: LONG.: N X Y LAT.:1 LONG.:	=409487 N 32.1228720 W 103.4729292 AD 1983 =807555 =409545 N 32.1229970 W 103.4733979	330'		$\frac{1}{AZ} = \frac{369.52^{\circ}}{369.52^{\circ}} = -$		330') LAT.: LONG.:	PERF. POINT MEXICO EAST NAD 1983 (<807599 (<404362 N 32.1087497 W 103.4733899	Star L Harrell Star L Harrell Printed Name Star harrell@eogresources.com E-mail Address
	20 29	21 28 UPPER MOST NEW MEXICO NAD 192 X=76645 Y=39912 LAT.: N 32.09	EAST 7 6 6			HZ SPACING UNIT	NEW ME) NAD X=70 Y=30 LAT.: N 3		18 SURVEYOR CERTIFICATION I hereby certify that the well location shown on this plat was plotted from field notes of actual surveys made by me or under my supervision, and that the same is true to the best of my belief.
		LONG.: W 103.4 NAD 198: X=80764: Y=39918: LAT.: N 32.094 LONG.: W 103.4	729150 3 3 45149 733819 =807177.58 100'-	文書大学		2050' 260' 2178	NAD X=8(Y=3) LAT.: N 3 LONG.: W 1 X=809821.52 Y=399101.38	0 1983 07769 99344 12.0949549 103.4729685	Certificate Number

Page 35 of 114 ALM / E/E

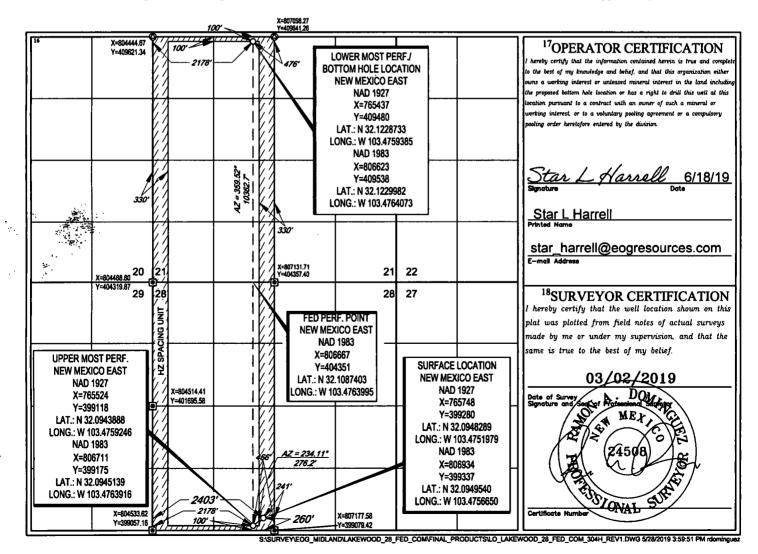
District I 1625 N. French Dr., Hobbs, NM 88240 Phone: (575) 393-6161 Fax: (575) 393-0720 District II 811 S. First St., Artesia, NM 88210 Phone: (575) 748-1283 Fax: (575) 748-9720 District III 1000 Rio Brazos Road, Aztec, NM 87410 Phone: (505) 334-6178 Fax: (505) 334-6170 District IV 1220 S. St. Francis Dr., Santa Fe, NM 87505 Phone: (505) 476-3460 Fax: (505) 476-3462

State of New Mexico Energy, Minerals & Natural Resources Department OIL CONSERVATION DIVISION 1220 South St. Francis Dr. Santa Fe, NM 87505 FORM C-102 Revised August 1, 2011 Submit one copy to appropriate District Office

AMENDED REPORT

		W	ELL LO	CATION	AND ACRI	EAGE DEDICA	ATION PLAT	[
	API Number 025- 🔏			² Pool Code 97369 9		HRAIN Bed	³ Pool Nam Hills; Bone Sp	e prina Fast -			
30-025-469/1 97369 96661 HALAN Bed Hills; Bone Spring East *Property Code *Property Code *Property Name 72.6767 LAKEWOOD 28 FED COM											
⁷ OGRID N 7377		Interference 28 FED COM 304H *Operator Name *Elevation EOG RESOURCES, INC. 3314'									
					¹⁰ Surface Lo	cation		I			
UL or lot no. N	Section 28	Township 25–S	Range 34–E	Lot Idn —	Feet from the 260'	North/South line SOUTH	Feet from the 2403'	East/West line WEST	County		
			¹¹ B	ottom Hole	Location If Di	fferent From Surf	ace	-			
UL or lot no. C	Section 21	Township 25–S	Range 34–E	Lot Idn —	Feet from the 100'	North/South line NORTH	Feet from the 2178'	East/West line WEST	County LEA		
¹² Dedicated Acres 640.00	¹³ Joint or 1	infili ¹⁴ Co	nsolidation Code	¹⁵ Order	No.	I		1			

No allowable will be assigned to this completion until all interests have been consolidated or a non-standard unit has been approved by the division.



Page 36 of 114 BLM / F / F

FORM C-102

District Office

District I 1625 N. French Dr., Hobbs, NM 88240 Phone: (575) 393-6161 Fax: (575) 393-0720 District II 811 S. First St., Artesia, NM 88210 Phone: (575) 748-1283 Fax: (575) 748-9720 District III 1000 Rio Brazos Road, Aztec, NM 87410 Phone: (505) 334-6178 Fax: (505) 334-6170 S. St. Francis Dr., Santa Fe, NM 87505 Phone: (505) 476-3460 Fax: (505) 476-3462

HOBBS OCD State of New Mexico Energy, Minerals & Natural Resources Department OIL CONSERVATION DIVISION 1220 South St. Francis Dr. Santa Fe, NM 87505

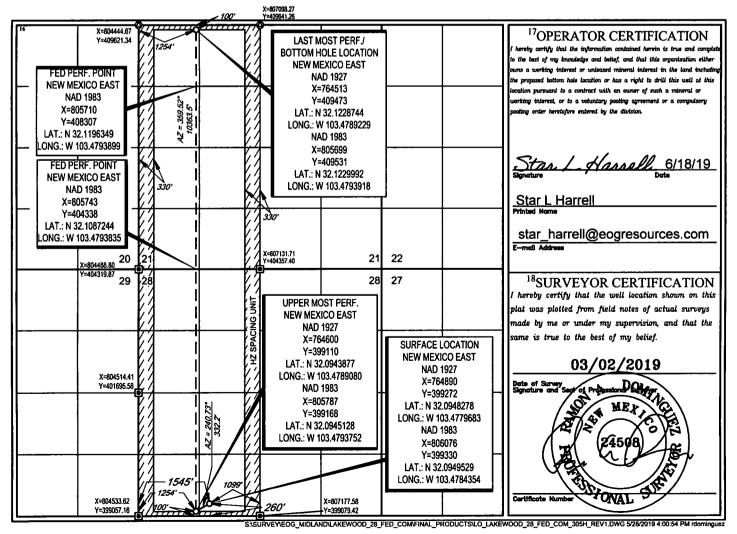
FEB 04 2020^{Submit} one copy to appropriate RECEIVED

AMENDED REPORT

Revised August 1, 2011

WELL LOCATION AND ACREAGE DEDICATION PLAT HAADON TANK Rod Hills; Bone Spring East API Number Pool Code 97369 766 30-025- *46846* roperty Name **Property Code** Well Number LAKEWOOD 28 FED COM 326767 305H OGRID No. Operator Name Elevation EOG RESOURCES, INC. 3317 7377 ¹⁰Surface Location UL or lot no. Feet from the North/South line Feet from the East/West line County Section Township Range Lot Idr 260' SOUTH 1545' N 28 25-S 34-E WEST LEA ¹¹Bottom Hole Location If Different From Surface East/West lin Feet from the North/South line Feet from the County UL or lot no. Rang Lot Ide Section Townshin 25-S 100 NORTH 1254 LEA 21 34-E WEST D Dedicated Acres Joint or Infill Consolidation Code Order No. 640.00

No allowable will be assigned to this completion until all interests have been consolidated or a non-standard unit has been approved by the division.

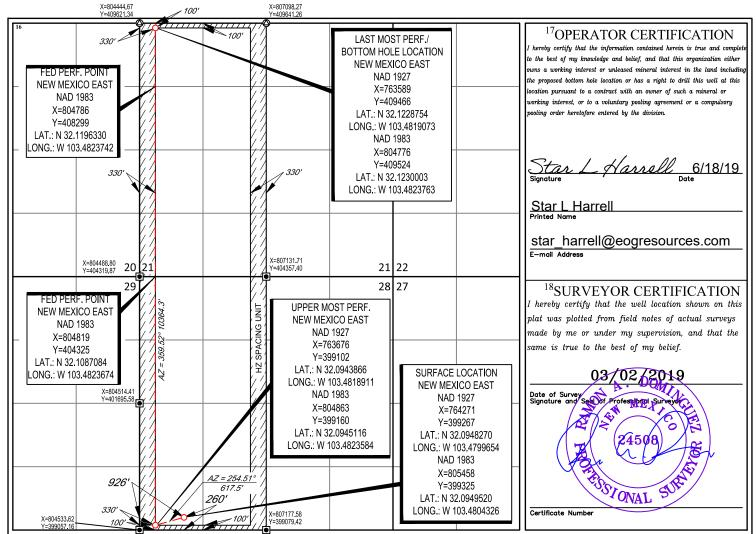


Page 37 of 114

District I 1625 N. French Dr., Hobbs, NM 88240	State of New Mexico	FORM C-102
Phone: (575) 393-6161 Fax: (575) 393-0720 District II	Energy, Minerals & Natural Resources	Revised August 1, 2011
811 S. First St., Artesia, NM 88210 Phone: (575) 748-1283 Fax: (575) 748-9720	Devertue	Submit one copy to appropriate
District III 1000 Rio Brazos Road, Aztec, NM 87410	OIL CONSERVATION DIVISION	District Office
Phone: (505) 334-6178 Fax: (505) 334-6170	1220 South St. Francis Dr. 04/22/2020	
District IV 1220 S. St. Francis Dr., Santa Fe, NM 87505 Phone: (505) 476-3460 Fax: (505) 476-3462	OIL CONSERVATION DIVISION OCD - HOBBS 1220 South St. Francis Dr. 04/22/2020 Santa Fe, NM 87505 RECEIVED	AMENDED REPORT
	WELL LOCATION AND ACREAGE DEDICATION PLAT	

	API Number								
30-1	025- 47	120 97369 Red Hills; Bone Spring East							
⁴ Property C	ode		⁵ Property Name ⁶ Well Number					Well Number	
32676	7	LAKEWOOD 28 FED COM 306H					306H		
⁷ OGRID N	lo.				⁸ Operator N	lame			⁹ Elevation
7377		EOG RESOURCES, INC. 3319'				3319'			
¹⁰ Surface Location									
UL or lot no.	Section	Township	Range	Lot Idn	Feet from the	North/South line	Feet from the	East/West line	e County
М	28	25-S	34-E	-	260'	SOUTH	926'	WEST	LEA
	¹¹ Bottom Hole Location If Different From Surface								
UL or lot no.	Section	Township	Range	Lot Idn	Feet from the	North/South line	Feet from the	East/West line	e County
D	21	25-S	34-E	-	100'	NORTH	330'	WEST	LEA
¹² Dedicated Acres 640.00	¹³ Joint or 1	Infill ¹⁴ Cor	solidation Cod	le ¹⁵ Orde	er No.				

No allowable will be assigned to this completion until all interests have been consolidated or a non-standard unit has been approved by the division.



VEY/EOG_MIDLAND\LAKEWOOD_28_FED_COM/FINAL_PRODUCTS\LO_LAKEWOOD_28_FED_COM_306H_REV1.DWG 5/28/2019 4:01:26 PM rdomingue: Released to Imaging: 10/13/2021 3:06:23 PM

Federal Communitization Agreement

Contract No.

THIS AGREEMENT entered into as of the **1st** day of **January**, **2020**, by and between the parties subscribing, ratifying, or consenting hereto, such parties being hereinafter referred to as "parties hereto."

WITNESSETH:

WHEREAS, the Act of February 25, 1920 (41 Stat. 437), as amended and supplemented, authorizes communitization or drilling agreements communitizing or pooling a Federal oil and gas lease, or any portion thereof, with other lands, whether or not owned by the United States, when separate tracts under such Federal lease cannot be independently developed and operated in conformity with an established well-spacing program for the field or area and such communitization or pooling is determined to be in the public interest; and

WHEREAS, the parties hereto own working, royalty or other leasehold interests, or operating rights under the oil and gas leases and lands subject to this agreement which cannot be independently developed and operated in conformity with the well-spacing program established for the field or area in which said lands are located; and

WHEREAS, the parties hereto desire to communitize and pool their respective mineral interests in lands subject to this agreement for the purpose of developing and producing communitized substances in accordance with the terms and conditions of this agreement:

NOW, THEREFORE, in consideration of the premises and the mutual advantages to the parties hereto, it is mutually covenanted and agreed by and between the parties hereto as follows:

1. The lands covered by this agreement (hereinafter referred to as "communitized area") are described as follows:

Township 25 South, Range 34 East, Lea County New Mexico, N.M.P.M Section 21: E/2 Section 28: E/2

Containing <u>640.00 acres</u>, more or less, and this agreement shall include only the <u>Bone Spring</u> Formation underlying said lands and the oil, natural gas, and associated liquid hydrocarbons (hereinafter referred to as "communitized substances") producible from such formation.

2. Attached hereto, and made a part of this agreement for all purposes is Exhibit "A", a plat designating the communitized area and, Exhibit "B", designating the operator of the communitized area and showing the acreage, percentage and ownership of oil and

gas interests in all lands within the communitized area, and the authorization, if any, for communitizing or pooling any patented or fee lands within the communitized area.

- 3. The Operator of the communitized area shall be <u>EOG Resources, Inc., 5509</u> <u>Champions Drive, Midland, TX 79706</u>. All matters of operations shall be governed by the operator under and pursuant to the terms and provisions of this agreement. A successor operator may be designated by the owners of the working interest in the communitized area and four (4) executed copies of a designation of successor operator shall be filed with the Authorized Officer.
- 4. Operator shall furnish the Secretary of the Interior, or his authorized representative, with a log and history of any well drilled on the communitized area, monthly reports of operations, statements of oil and gas sales and royalties and such other reports as are deemed necessary to compute monthly the royalty due the United States, as specified in the applicable oil and gas operating regulations.
- 5. The communitized area shall be developed and operated as an entirety, with the understanding and agreement between the parties hereto that all communitized substances produced there from shall be allocated among the leaseholds comprising said area in the proportion that the acreage interest of each leasehold bears to the entire acreage interest committed to this agreement.

All proceeds, 8/8ths, attributed to unleased Federal or Indian lands included within the CA area are to be paid into the appropriate Unleased Lands Account or Indian Trust Account by the designated operator until the land is leased or ownership is established.

- 6. The royalties payable on communitized substances allocated to the individual leases comprising the communitized area and the rentals provided for in said leases shall be determined and paid on the basis prescribed in each of the individual leases. Payments of rentals under the terms of leases subject to this agreement shall not be affected by this agreement except as provided for under the terms and provisions of said leases or as may herein be otherwise provided. Except as herein modified and changed, the oil and gas leases subject to this agreement shall remain in full force and effect as originally made and issued. It is agreed that for any Federal lease bearing a sliding- or step-scale rate of royalty, such rate shall be determined separately as to production from each communitized lease production, provided, however, as to leases where the rate of royalty for gas is based on total lease production per day, such rate shall be determined by the sum of all communitized production allocated to such a lease plus any noncommunitized lease production.
- 7. There shall be no obligation on the lessees to offset any well or wells completed in the same formation as covered by this agreement on separate component tracts into which the communitized area is now or may hereafter be divided, nor shall any lessee be required to measure separately communitized substances by reason of the diverse ownership thereof, but the lessees hereto shall not be released from their obligation to

protect said communitized area from drainage of communitized substances by a well or wells which may be drilled offsetting said area.

- 8. The commencement, completion, continued operation, or production of a well or wells for communitized substances on the communitized area shall be construed and considered as the commencement, completion, continued operation, or production on each and all of the lands within and comprising said communitized area, and operations or production pursuant to this agreement shall be deemed to be operations or production as to each lease committed hereto.
- 9. Production of communitized substances and disposal thereof shall be in conformity with allocation, allotments, and quotas made or fixed by any duly authorized person or regulatory body under applicable Federal or State statutes. This agreement shall be subject to all applicable Federal and State laws or executive orders, rules and regulations, and no party hereto shall suffer a forfeiture or be liable in damages for failure to comply with any of the provisions of this agreement if such compliance is prevented by, or if such failure results from, compliance with any such laws, orders, rules or regulations.
- 10. The date of this agreement is January 1, 2020, and it shall become effective as of this date or from the onset of production of communitized substances, whichever is earlier upon execution by the necessary parties, notwithstanding the date of execution, and upon approval by the Secretary of the Interior or by his duly authorized representative, and shall remain in force and effect for a period of 2 years and for as long as communitized substances are, or can be, produced from the communitized area in paying quantities: Provided, that prior to production in paying quantities from the communitized area and upon fulfillment of all requirements of the Secretary of the Interior, or his duly authorized representative, with respect to any dry hole or abandoned well, this agreement may be terminated at any time by mutual agreement of the parties hereto. This agreement shall not terminate upon cessation of production if, within 60 days thereafter, reworking or drilling operations on the communitized area are commenced and are thereafter conducted with reasonable diligence during the period of nonproduction. The 2-year term of this agreement will not in itself serve to extend the term of any Federal lease which would otherwise expire during said period.
- 11. The covenants herein shall be construed to be covenants running with the land with respect to the communitized interests of the parties hereto and their successors in interests until this agreement terminates and any grant, transfer, or conveyance of any such land or interest subject hereto, whether voluntary or not, shall be and hereby is conditioned upon the assumption of all obligations hereunder by the grantee, transferee, or other successor in interest, and as to Federal land shall be subject to approval by the Secretary of the Interior, or his duly authorized representative.
- 12. It is agreed between the parties hereto that the Secretary of the Interior, or his duly authorized representative, shall have the right of supervision over all Fee and State mineral operations within the communitized area to the extent necessary to monitor

production and measurement, and assure that no avoidable loss of hydrocarbons occur in which the United States has an interest pursuant to applicable oil and gas regulations of the Department of the Interior relating to such production and measurement.

- 13. This agreement shall be binding upon the parties hereto and shall extend to and be binding upon their respective heirs, executors, administrators, successors, and assigns.
- 14. This agreement may be executed in any number of counterparts, no one of which needs to be executed by all parties, or may be ratified or consented to by separate instrument, in writing, specifically referring hereto, and shall be binding upon all parties who have executed such a counterpart, ratification or consent hereto with the same force and effect as if all parties had signed the same document.
- 15. <u>Nondiscrimination</u>. In connection with the performance of work under this agreement, the operator agrees to comply with all the provisions of Section 202(1) to (7) inclusive, of Executive Order 11246 (30F.R. 12319), as amended, which are hereby incorporated by reference in this agreement.

IN WITNESS WHEREOF, the parties hereto have executed this agreement as of the day and year first above written and have set opposite their respective names the date of execution.

Operator

EOG RESOURCES, INC.

By: Matthew W. Smith

Its: Agent and Attorney in Fact

LESSEES OF RECORD:

EOG RESOURCES, INC.(Record Title and Working Interest)

By: Matthew W. Smith

Its: Agent and Attorney in Fact

Date:

ACKNOWLEDGEMENT

STATE OF TEXAS § SCOUNTY OF MIDLAND §

On this _____ day of ______, 2020, before me, a Notary Public for the State of Texas, personally appeared Matthew W. Smith, known to me to be the Agent & Attorney-In-Fact of EOG Resources, Inc., a Delaware corporation, the corporation that executed the foregoing instrument and acknowledged to me such corporation executed the same.

(SEAL)

My Commission Expires

Notary Public

LESSEES OF RECORD:

Marathon Oil Permian, LLC (Record Title Only)

<u>By:</u>

Its:

Date:

ACKNOWLEDGEMENT

STATE OF ______ § COUNTY OF ______ §

On this _____ day of ______, 2020, before me, a Notary Public for the State of Texas, personally appeared ______, known to me to be ______ of Marathon Oil Permian, LLC, a ______, the corporation that executed the foregoing instrument and acknowledged to me such corporation executed the same.

(SEAL)

My Commission Expires

Notary Public

SELF CERTIFICATION STATEMENT FOR COMMUNITIZATION AGREEMENT WORKING INTEREST

COMMUNITIZATION AGREEMENT:

I, the undersigned, hereby certify, on behalf of EOG Resources, Inc., the Operator under the captioned Communitization Agreement, that all working interest owners shown on Exhibit "B" attached to the Communitization Agreement are, to the best of my knowledge, the true and correct owners of the leases committed to the Communitization Agreement, and the consents of the requisite working interest owners have been obtained.

I, further certify that the Communitization Agreement follows the standard form except for Sections 1 and 10.

NAME: ______ (signature of officer)

Printed: <u>Matthew W. Smith</u>

TITLE: <u>Agent & Attorney-In-Fact</u>

Phone number: (432) 686-3600

•

Exhibit A

To Communitization Agreement dated January 1, 2020 embracing the E/2 of Sections 21 and 28 of T25S, R34E, N.M.P.M., Lea County, New Mexico.

-					
21					
28					
			>		
Ι	akewood 2 #30	28 Fed Co 2H	m		
C	Proposed co	ommunitiz	ed area		
0	O Surface hole location				
	Bottom hole location				
	Tract 1: NMNM-94109				
,	Tract 2: NMNM-136222				
	Tract 3: NMNM-94115				

Exhibit B

To Communitization Agreement dated January 1, 2020 embracing the E/2 of Sections 21 and 28, T25S, R34E, N.M.P.M., Lea County, New Mexico

Operator of Communitized Area: EOG Resources, Inc.

TRACT NO. 1

eau of Land
au of Land
eau of Land
he
f Section 21,
,
eau of Land
eau of Land he NE/4NE/4
he NE/4NE/4
he NE/4NE/4 ounty, NM
he NE/4NE/4 ounty, NM 00247399
he NE/4NE/4 ounty, NM
he NE/4NE/4 ounty, NM 00247399
he NE/4NE/4 ounty, NM 00247399
he NE/4NE/4 ounty, NM 00247399

David W. Cromwell - 0.00022203 Crown Ventures III, LLC - 0.00009148

Crown Oil Partners IV Employees Holdings LLC – 0.00178596

CEP Minerals, LLC - 0.03325000 Zunis Energy, LLC - 0.02850000

TRACT NO. 3

Lease Serial No.:	NMNM-94115
Lease Date:	December 1, 1994
Lease Term:	10 Years
Lessor:	United States Department of the Interior Bureau of Land
	Management
Original Lessee:	Enron Oil and Gas Company
Present Lessee:	EOG Resources, Inc.
Description of Lands Committed:	Insofar and only insofar as said lease covers All of Section
	24, T25S, R33E, N.M.P.M. Lea County, NM
Number of Acres:	320.0
Royalty Rate:	12.5%
Name and Percent WI Owners:	EOG Resources, Inc 100%
ORRI:	N/A

RECAPITULATION

Tract Number	Number of Acres Committed	Percentage of Interest in the Communitized Area
1	280.00	43.7500
2	40.00	6.2500
3	320.00	50.0000
Total	640.00	100.0000%

Federal Communitization Agreement

Contract No.

THIS AGREEMENT entered into as of the **1st** day of **January**, **2020**, by and between the parties subscribing, ratifying, or consenting hereto, such parties being hereinafter referred to as "parties hereto."

WITNESSETH:

WHEREAS, the Act of February 25, 1920 (41 Stat. 437), as amended and supplemented, authorizes communitization or drilling agreements communitizing or pooling a Federal oil and gas lease, or any portion thereof, with other lands, whether or not owned by the United States, when separate tracts under such Federal lease cannot be independently developed and operated in conformity with an established well-spacing program for the field or area and such communitization or pooling is determined to be in the public interest; and

WHEREAS, the parties hereto own working, royalty or other leasehold interests, or operating rights under the oil and gas leases and lands subject to this agreement which cannot be independently developed and operated in conformity with the well-spacing program established for the field or area in which said lands are located; and

WHEREAS, the parties hereto desire to communitize and pool their respective mineral interests in lands subject to this agreement for the purpose of developing and producing communitized substances in accordance with the terms and conditions of this agreement:

NOW, THEREFORE, in consideration of the premises and the mutual advantages to the parties hereto, it is mutually covenanted and agreed by and between the parties hereto as follows:

1. The lands covered by this agreement (hereinafter referred to as "communitized area") are described as follows:

Township 25 South, Range 34 East, Lea County New Mexico, N.M.P.M Section 21: E/2 Section 28: E/2

Containing <u>640.00 acres</u>, more or less, and this agreement shall include only the <u>Wolfcamp</u> Formation underlying said lands and the oil, natural gas, and associated liquid hydrocarbons (hereinafter referred to as "communitized substances") producible from such formation.

2. Attached hereto, and made a part of this agreement for all purposes is Exhibit "A", a plat designating the communitized area and, Exhibit "B", designating the operator of the communitized area and showing the acreage, percentage and ownership of oil and

gas interests in all lands within the communitized area, and the authorization, if any, for communitizing or pooling any patented or fee lands within the communitized area.

- 3. The Operator of the communitized area shall be <u>EOG Resources, Inc., 5509</u> <u>Champions Drive, Midland, TX 79706</u>. All matters of operations shall be governed by the operator under and pursuant to the terms and provisions of this agreement. A successor operator may be designated by the owners of the working interest in the communitized area and four (4) executed copies of a designation of successor operator shall be filed with the Authorized Officer.
- 4. Operator shall furnish the Secretary of the Interior, or his authorized representative, with a log and history of any well drilled on the communitized area, monthly reports of operations, statements of oil and gas sales and royalties and such other reports as are deemed necessary to compute monthly the royalty due the United States, as specified in the applicable oil and gas operating regulations.
- 5. The communitized area shall be developed and operated as an entirety, with the understanding and agreement between the parties hereto that all communitized substances produced there from shall be allocated among the leaseholds comprising said area in the proportion that the acreage interest of each leasehold bears to the entire acreage interest committed to this agreement.

All proceeds, 8/8ths, attributed to unleased Federal or Indian lands included within the CA area are to be paid into the appropriate Unleased Lands Account or Indian Trust Account by the designated operator until the land is leased or ownership is established.

- 6. The royalties payable on communitized substances allocated to the individual leases comprising the communitized area and the rentals provided for in said leases shall be determined and paid on the basis prescribed in each of the individual leases. Payments of rentals under the terms of leases subject to this agreement shall not be affected by this agreement except as provided for under the terms and provisions of said leases or as may herein be otherwise provided. Except as herein modified and changed, the oil and gas leases subject to this agreement shall remain in full force and effect as originally made and issued. It is agreed that for any Federal lease bearing a sliding- or step-scale rate of royalty, such rate shall be determined separately as to production from each communitized lease production, provided, however, as to leases where the rate of royalty for gas is based on total lease production per day, such rate shall be determined by the sum of all communitized production allocated to such a lease plus any noncommunitized lease production.
- 7. There shall be no obligation on the lessees to offset any well or wells completed in the same formation as covered by this agreement on separate component tracts into which the communitized area is now or may hereafter be divided, nor shall any lessee be required to measure separately communitized substances by reason of the diverse ownership thereof, but the lessees hereto shall not be released from their obligation to

protect said communitized area from drainage of communitized substances by a well or wells which may be drilled offsetting said area.

- 8. The commencement, completion, continued operation, or production of a well or wells for communitized substances on the communitized area shall be construed and considered as the commencement, completion, continued operation, or production on each and all of the lands within and comprising said communitized area, and operations or production pursuant to this agreement shall be deemed to be operations or production as to each lease committed hereto.
- 9. Production of communitized substances and disposal thereof shall be in conformity with allocation, allotments, and quotas made or fixed by any duly authorized person or regulatory body under applicable Federal or State statutes. This agreement shall be subject to all applicable Federal and State laws or executive orders, rules and regulations, and no party hereto shall suffer a forfeiture or be liable in damages for failure to comply with any of the provisions of this agreement if such compliance is prevented by, or if such failure results from, compliance with any such laws, orders, rules or regulations.
- 10. The date of this agreement is January 1, 2020, and it shall become effective as of this date or from the onset of production of communitized substances, whichever is earlier upon execution by the necessary parties, notwithstanding the date of execution, and upon approval by the Secretary of the Interior or by his duly authorized representative, and shall remain in force and effect for a period of 2 years and for as long as communitized substances are, or can be, produced from the communitized area in paying quantities: Provided, that prior to production in paying quantities from the communitized area and upon fulfillment of all requirements of the Secretary of the Interior, or his duly authorized representative, with respect to any dry hole or abandoned well, this agreement may be terminated at any time by mutual agreement of the parties hereto. This agreement shall not terminate upon cessation of production if, within 60 days thereafter, reworking or drilling operations on the communitized area are commenced and are thereafter conducted with reasonable diligence during the period of nonproduction. The 2-year term of this agreement will not in itself serve to extend the term of any Federal lease which would otherwise expire during said period.
- 11. The covenants herein shall be construed to be covenants running with the land with respect to the communitized interests of the parties hereto and their successors in interests until this agreement terminates and any grant, transfer, or conveyance of any such land or interest subject hereto, whether voluntary or not, shall be and hereby is conditioned upon the assumption of all obligations hereunder by the grantee, transferee, or other successor in interest, and as to Federal land shall be subject to approval by the Secretary of the Interior, or his duly authorized representative.
- 12. It is agreed between the parties hereto that the Secretary of the Interior, or his duly authorized representative, shall have the right of supervision over all Fee and State mineral operations within the communitized area to the extent necessary to monitor

production and measurement, and assure that no avoidable loss of hydrocarbons occur in which the United States has an interest pursuant to applicable oil and gas regulations of the Department of the Interior relating to such production and measurement.

- 13. This agreement shall be binding upon the parties hereto and shall extend to and be binding upon their respective heirs, executors, administrators, successors, and assigns.
- 14. This agreement may be executed in any number of counterparts, no one of which needs to be executed by all parties, or may be ratified or consented to by separate instrument, in writing, specifically referring hereto, and shall be binding upon all parties who have executed such a counterpart, ratification or consent hereto with the same force and effect as if all parties had signed the same document.
- 15. <u>Nondiscrimination</u>. In connection with the performance of work under this agreement, the operator agrees to comply with all the provisions of Section 202(1) to (7) inclusive, of Executive Order 11246 (30F.R. 12319), as amended, which are hereby incorporated by reference in this agreement.

IN WITNESS WHEREOF, the parties hereto have executed this agreement as of the day and year first above written and have set opposite their respective names the date of execution.

Operator

EOG RESOURCES, INC.

By: Matthew W. Smith

Its: Agent and Attorney in Fact

LESSEES OF RECORD:

EOG RESOURCES, INC.(Record Title and Working Interest)

By: Matthew W. Smith

Its: Agent and Attorney in Fact

Date:

ACKNOWLEDGEMENT

STATE OF TEXAS § SCOUNTY OF MIDLAND §

On this _____ day of ______, 2020, before me, a Notary Public for the State of Texas, personally appeared Matthew W. Smith, known to me to be the Agent & Attorney-In-Fact of EOG Resources, Inc., a Delaware corporation, the corporation that executed the foregoing instrument and acknowledged to me such corporation executed the same.

(SEAL)

My Commission Expires

Notary Public

LESSEES OF RECORD:

Marathon Oil Permian, LLC (Record Title Only)

<u>By:</u>

<u>Its:</u>

Date:

ACKNOWLEDGEMENT

STATE OF ______ § COUNTY OF ______ §

On this _____ day of ______, 2020, before me, a Notary Public for the State of Texas, personally appeared ______, known to me to be ______ of Marathon Oil Permian, LLC, a ______, the corporation that executed the foregoing instrument and acknowledged to me such corporation executed the same.

(SEAL)

My Commission Expires

Notary Public

SELF CERTIFICATION STATEMENT FOR COMMUNITIZATION AGREEMENT WORKING INTEREST

COMMUNITIZATION AGREEMENT:

I, the undersigned, hereby certify, on behalf of EOG Resources, Inc., the Operator under the captioned Communitization Agreement, that all working interest owners shown on Exhibit "B" attached to the Communitization Agreement are, to the best of my knowledge, the true and correct owners of the leases committed to the Communitization Agreement, and the consents of the requisite working interest owners have been obtained.

I, further certify that the Communitization Agreement follows the standard form except for Sections 1 and 10.

NAME: ______ (signature of officer)

Printed: <u>Matthew W. Smith</u>

TITLE: <u>Agent & Attorney-In-Fact</u>

Phone number: (432) 686-3600

Exhibit A

To Communitization Agreement dated January 1, 2020 embracing the E/2 of Sections 21 and 28 of T25S, R34E, N.M.P.M., Lea County, New Mexico.

21					
28					
		(>		
		l 28 Fed Co 708H	m		
<u> </u>	Proposed	communitiz	ed area		
0	Surface ho	ole location			
Bottom hole location					
	Tract 1: NMNM-94109				
Tract 2: NMNM-136222					
	Tract 3: NMNM-94115				

Exhibit B

To Communitization Agreement dated January 1, 2020 embracing the E/2 of Sections 21 and 28, T25S, R34E, N.M.P.M., Lea County, New Mexico

Operator of Communitized Area: EOG Resources, Inc.

TRACT NO. 1

Indiano	
Lease Serial No.:	NMNM-94109
Lease Date:	December 1, 1994
Lease Term:	10 Years
Lessor:	United States Department of the Interior Bureau of Land
	Management
Original Lessee:	Daniel E. Gonzales
Present Lessee:	EOG Resources, Inc.
Description of Lands Committed:	Insofar and only insofar as said lease covers the
	NW/4NE/4, NE/4NW/4, S/2N/2, & the S/2 of Section 21,
	T25S, R34E, N.M.P.M. Lea County, NM
Number of Acres:	280.0
Royalty Rate:	12.5%
Name and Percent WI Owners:	EOG Resources, Inc. – 100%
ORRI:	N/A
TRACT NO. 2	
Lease Serial No.:	NMNM-136222
Lease Date:	May 1, 2017
Lease Term:	10 Years
Lessor:	United States Department of the Interior Bureau of Land
	Management
Original Lessee:	Crown Oil Partners V, LP
Present Lessee:	Marathon Oil Permian LLC
Description of Lands Committed:	Insofar and only insofar as said lease covers the NE/4NE/4
•	of Section 21, T25S, R34E, N.M.P.M. Lea County, NM
Number of Acres:	40.00
Royalty Rate:	12.5%
Name and Percent WI Owners:	EOG Resources, Inc 100%
ORRI:	Post Oak Crown IV, LLC - 0.00253742
	Post Oak Crown IV-B, LLC - 0.00544277
	Russell T. Rudy Energy, LLC - 0.00324790
	Crown Oil Partners, LP - 0.01439431
	Crown Oil Partners IV Management, LP - 0.00247399
	Collins & Jones Investments, LLC - 0.00192965
	MCT Energy, Ltd 0.00032164
	Gerard G. Vavrek - 0.00034636
	Jesse A. Faught, Jr 0.00023446

H. Jason Wacker - 0.00022203 David W. Cromwell - 0.00022203 Crown Ventures III, LLC - 0.00009148

0.00178596

Crown Oil Partners IV Employees Holdings LLC -

CEP Minerals, LLC - 0.03325000 Zunis Energy, LLC - 0.02850000

TRACT NO. 3

Lease Serial No.:	NMNM-94115
Lease Date:	December 1, 1994
Lease Term:	10 Years
Lessor:	United States Department of the Interior Bureau of Land
	Management
Original Lessee:	Enron Oil and Gas Company
Present Lessee:	EOG Resources, Inc.
Description of Lands Committed:	Insofar and only insofar as said lease covers All of Section
	24, T25S, R33E, N.M.P.M. Lea County, NM
Number of Acres:	320.0
Royalty Rate:	12.5%
Name and Percent WI Owners:	EOG Resources, Inc 100%
ORRI:	N/A

RECAPITULATION

Tract Number	Number of Acres Committed	Percentage of Interest in the Communitized Area
1	280.00	43.7500
2	40.00	6.2500
3	320.00	50.0000
Total	640.00	100.0000%

Federal Communitization Agreement

Contract No.

THIS AGREEMENT entered into as of the **1st** day of **January**, **2020**, by and between the parties subscribing, ratifying, or consenting hereto, such parties being hereinafter referred to as "parties hereto."

WITNESSETH:

WHEREAS, the Act of February 25, 1920 (41 Stat. 437), as amended and supplemented, authorizes communitization or drilling agreements communitizing or pooling a Federal oil and gas lease, or any portion thereof, with other lands, whether or not owned by the United States, when separate tracts under such Federal lease cannot be independently developed and operated in conformity with an established well-spacing program for the field or area and such communitization or pooling is determined to be in the public interest; and

WHEREAS, the parties hereto own working, royalty or other leasehold interests, or operating rights under the oil and gas leases and lands subject to this agreement which cannot be independently developed and operated in conformity with the well-spacing program established for the field or area in which said lands are located; and

WHEREAS, the parties hereto desire to communitize and pool their respective mineral interests in lands subject to this agreement for the purpose of developing and producing communitized substances in accordance with the terms and conditions of this agreement:

NOW, THEREFORE, in consideration of the premises and the mutual advantages to the parties hereto, it is mutually covenanted and agreed by and between the parties hereto as follows:

1. The lands covered by this agreement (hereinafter referred to as "communitized area") are described as follows:

Township 25 South, Range 34 East, Lea County New Mexico, N.M.P.M Section 21: W/2 Section 28: W/2

Containing <u>640.00 acres</u>, more or less, and this agreement shall include only the <u>Bone Spring</u> Formation underlying said lands and the oil, natural gas, and associated liquid hydrocarbons (hereinafter referred to as "communitized substances") producible from such formation.

2. Attached hereto, and made a part of this agreement for all purposes is Exhibit "A", a plat designating the communitized area and, Exhibit "B", designating the operator of the communitized area and showing the acreage, percentage and ownership of oil and

gas interests in all lands within the communitized area, and the authorization, if any, for communitizing or pooling any patented or fee lands within the communitized area.

- 3. The Operator of the communitized area shall be <u>EOG Resources, Inc., 5509</u> <u>Champions Drive, Midland, TX 79706</u>. All matters of operations shall be governed by the operator under and pursuant to the terms and provisions of this agreement. A successor operator may be designated by the owners of the working interest in the communitized area and four (4) executed copies of a designation of successor operator shall be filed with the Authorized Officer.
- 4. Operator shall furnish the Secretary of the Interior, or his authorized representative, with a log and history of any well drilled on the communitized area, monthly reports of operations, statements of oil and gas sales and royalties and such other reports as are deemed necessary to compute monthly the royalty due the United States, as specified in the applicable oil and gas operating regulations.
- 5. The communitized area shall be developed and operated as an entirety, with the understanding and agreement between the parties hereto that all communitized substances produced there from shall be allocated among the leaseholds comprising said area in the proportion that the acreage interest of each leasehold bears to the entire acreage interest committed to this agreement.

All proceeds, 8/8ths, attributed to unleased Federal or Indian lands included within the CA area are to be paid into the appropriate Unleased Lands Account or Indian Trust Account by the designated operator until the land is leased or ownership is established.

- 6. The royalties payable on communitized substances allocated to the individual leases comprising the communitized area and the rentals provided for in said leases shall be determined and paid on the basis prescribed in each of the individual leases. Payments of rentals under the terms of leases subject to this agreement shall not be affected by this agreement except as provided for under the terms and provisions of said leases or as may herein be otherwise provided. Except as herein modified and changed, the oil and gas leases subject to this agreement shall remain in full force and effect as originally made and issued. It is agreed that for any Federal lease bearing a sliding- or step-scale rate of royalty, such rate shall be determined separately as to production from each communitized lease production, provided, however, as to leases where the rate of royalty for gas is based on total lease production per day, such rate shall be determined by the sum of all communitized production allocated to such a lease plus any noncommunitized lease production.
- 7. There shall be no obligation on the lessees to offset any well or wells completed in the same formation as covered by this agreement on separate component tracts into which the communitized area is now or may hereafter be divided, nor shall any lessee be required to measure separately communitized substances by reason of the diverse ownership thereof, but the lessees hereto shall not be released from their obligation to

protect said communitized area from drainage of communitized substances by a well or wells which may be drilled offsetting said area.

- 8. The commencement, completion, continued operation, or production of a well or wells for communitized substances on the communitized area shall be construed and considered as the commencement, completion, continued operation, or production on each and all of the lands within and comprising said communitized area, and operations or production pursuant to this agreement shall be deemed to be operations or production as to each lease committed hereto.
- 9. Production of communitized substances and disposal thereof shall be in conformity with allocation, allotments, and quotas made or fixed by any duly authorized person or regulatory body under applicable Federal or State statutes. This agreement shall be subject to all applicable Federal and State laws or executive orders, rules and regulations, and no party hereto shall suffer a forfeiture or be liable in damages for failure to comply with any of the provisions of this agreement if such compliance is prevented by, or if such failure results from, compliance with any such laws, orders, rules or regulations.
- 10. The date of this agreement is January 1, 2020, and it shall become effective as of this date or from the onset of production of communitized substances, whichever is earlier upon execution by the necessary parties, notwithstanding the date of execution, and upon approval by the Secretary of the Interior or by his duly authorized representative, and shall remain in force and effect for a period of 2 years and for as long as communitized substances are, or can be, produced from the communitized area in paying quantities: Provided, that prior to production in paying quantities from the communitized area and upon fulfillment of all requirements of the Secretary of the Interior, or his duly authorized representative, with respect to any dry hole or abandoned well, this agreement may be terminated at any time by mutual agreement of the parties hereto. This agreement shall not terminate upon cessation of production if, within 60 days thereafter, reworking or drilling operations on the communitized area are commenced and are thereafter conducted with reasonable diligence during the period of nonproduction. The 2-year term of this agreement will not in itself serve to extend the term of any Federal lease which would otherwise expire during said period.
- 11. The covenants herein shall be construed to be covenants running with the land with respect to the communitized interests of the parties hereto and their successors in interests until this agreement terminates and any grant, transfer, or conveyance of any such land or interest subject hereto, whether voluntary or not, shall be and hereby is conditioned upon the assumption of all obligations hereunder by the grantee, transferee, or other successor in interest, and as to Federal land shall be subject to approval by the Secretary of the Interior, or his duly authorized representative.
- 12. It is agreed between the parties hereto that the Secretary of the Interior, or his duly authorized representative, shall have the right of supervision over all Fee and State mineral operations within the communitized area to the extent necessary to monitor

production and measurement, and assure that no avoidable loss of hydrocarbons occur in which the United States has an interest pursuant to applicable oil and gas regulations of the Department of the Interior relating to such production and measurement.

- 13. This agreement shall be binding upon the parties hereto and shall extend to and be binding upon their respective heirs, executors, administrators, successors, and assigns.
- 14. This agreement may be executed in any number of counterparts, no one of which needs to be executed by all parties, or may be ratified or consented to by separate instrument, in writing, specifically referring hereto, and shall be binding upon all parties who have executed such a counterpart, ratification or consent hereto with the same force and effect as if all parties had signed the same document.
- 15. <u>Nondiscrimination</u>. In connection with the performance of work under this agreement, the operator agrees to comply with all the provisions of Section 202(1) to (7) inclusive, of Executive Order 11246 (30F.R. 12319), as amended, which are hereby incorporated by reference in this agreement.

IN WITNESS WHEREOF, the parties hereto have executed this agreement as of the day and year first above written and have set opposite their respective names the date of execution.

Operator

EOG RESOURCES, INC.

By: Matthew W. Smith Its: Agent and Attorney in Fact Date:

LESSEES OF RECORD:

EOG RESOURCES, INC. (Record Title and Working Interest)

By: Matthew W. Smith

Its: Agent and Attorney in Fact

Date:

ACKNOWLEDGEMENT

STATE OF TEXAS § S COUNTY OF MIDLAND §

On this _____ day of ______, 2020, before me, a Notary Public for the State of Texas, personally appeared Matthew W. Smith, known to me to be the Agent & Attorney-In-Fact of EOG Resources, Inc., a Delaware corporation, the corporation that executed the foregoing instrument and acknowledged to me such corporation executed the same.

(SEAL)

My Commission Expires

Notary Public

SELF CERTIFICATION STATEMENT FOR COMMUNITIZATION AGREEMENT WORKING INTEREST

COMMUNITIZATION AGREEMENT:

I, the undersigned, hereby certify, on behalf of EOG Resources, Inc., the Operator under the captioned Communitization Agreement, that all working interest owners shown on Exhibit "B" attached to the Communitization Agreement are, to the best of my knowledge, the true and correct owners of the leases committed to the Communitization Agreement, and the consents of the requisite working interest owners have been obtained.

I, further certify that the Communitization Agreement follows the standard form except for Sections 1 and 10.

NAME: ______ (signature of officer)

Printed: <u>Matthew W. Smith</u>

TITLE: <u>Agent & Attorney-In-Fact</u>

Phone number: (432) 686-3600

•

Exhibit A

To Communitization Agreement dated January 1, 2020 embracing the W/2 of Sections 21 and 28 of T25S, R34E, N.M.P.M., Lea County, New Mexico.

21					
28					
)				
Lakewood 28 Fed Com #305H					
C	Proposed co	ommunitize	ed area		
0	O Surface hole location				
•]	Bottom hole location				
Tract 1: NMNM-122625					
Tract 2: NMNM-94109					
	Fract 3: NM	INM-94115			

Exhibit B

To Communitization Agreement dated January 1, 2020 embracing the W/2 of Sections 21 and 28, T25S, R34E, N.M.P.M., Lea County, New Mexico

Operator of Communitized Area: EOG Resources, Inc.

TRACT NO. 1

Lease Serial No.:	NMNM-122625
Lease Date:	December 1, 1994
Lease Term:	10 Years
Lessor:	United States Department of the Interior Bureau of Land
	Management
Original Lessee:	Daniel E. Gonzales
Present Lessee:	EOG Resources, Inc.
Description of Lands Committed:	Insofar and only insofar as said lease covers the
	NW/4NW/4 of Section 21, T25S, R34E, N.M.P.M. Lea
	County, NM
Number of Acres:	40.00
Royalty Rate:	12.5%
Name and Percent WI Owners:	EOG Resources, Inc. – 100%
ORRI:	N/A

TRACT NO. 2

Lease Serial No.: NMNM-94109 Lease Date: December 1, 1994 Lease Term: 10 Years United States Department of the Interior Bureau of Land Lessor: Management Daniel E. Gonzales Original Lessee: Present Lessee: EOG Resources, Inc. Description of Lands Committed: Insofar and only insofar as said lease covers the NW/4NE/4, NE/4NW/4, S/2N/2, & the S/2 of Section 21, T25S, R34E, N.M.P.M. Lea County, NM Number of Acres: 280.0 12.5% Royalty Rate: Name and Percent WI Owners: EOG Resources, Inc. - 100%

N/A

TRACT NO. 3

ORRI:

Lease Serial No.: Lease Date: Lease Term: Lessor:

Original Lessee:

NMNM-94115 December 1, 1994 10 Years United States Department of the Interior Bureau of Land Management Enron Oil and Gas Company

Present Lessee: Description of Lands Committed:	EOG Resources, Inc. Insofar and only insofar as said lease covers All of Section 24, T25S, R33E, N.M.P.M. Lea County, NM
Number of Acres:	320.0
Royalty Rate:	12.5%
Name and Percent WI Owners:	EOG Resources, Inc 100%
ORRI:	N/A

RECAPITULATION

Tract Number	Number of Acres Committed	Percentage of Interest in the Communitized Area
1	40.00	6.2500
2	280.00	43.7500
3	320.00	50.0000
Total	640.00	100.0000%

Federal Communitization Agreement

Contract No.

THIS AGREEMENT entered into as of the **1st** day of **January**, **2020**, by and between the parties subscribing, ratifying, or consenting hereto, such parties being hereinafter referred to as "parties hereto."

WITNESSETH:

WHEREAS, the Act of February 25, 1920 (41 Stat. 437), as amended and supplemented, authorizes communitization or drilling agreements communitizing or pooling a Federal oil and gas lease, or any portion thereof, with other lands, whether or not owned by the United States, when separate tracts under such Federal lease cannot be independently developed and operated in conformity with an established well-spacing program for the field or area and such communitization or pooling is determined to be in the public interest; and

WHEREAS, the parties hereto own working, royalty or other leasehold interests, or operating rights under the oil and gas leases and lands subject to this agreement which cannot be independently developed and operated in conformity with the well-spacing program established for the field or area in which said lands are located; and

WHEREAS, the parties hereto desire to communitize and pool their respective mineral interests in lands subject to this agreement for the purpose of developing and producing communitized substances in accordance with the terms and conditions of this agreement:

NOW, THEREFORE, in consideration of the premises and the mutual advantages to the parties hereto, it is mutually covenanted and agreed by and between the parties hereto as follows:

1. The lands covered by this agreement (hereinafter referred to as "communitized area") are described as follows:

Township 25 South, Range 34 East, Lea County New Mexico, N.M.P.M Section 21: W/2 Section 28: W/2

Containing <u>640.00 acres</u>, more or less, and this agreement shall include only the <u>Wolfcamp</u> Formation underlying said lands and the oil, natural gas, and associated liquid hydrocarbons (hereinafter referred to as "communitized substances") producible from such formation.

2. Attached hereto, and made a part of this agreement for all purposes is Exhibit "A", a plat designating the communitized area and, Exhibit "B", designating the operator of the communitized area and showing the acreage, percentage and ownership of oil and

gas interests in all lands within the communitized area, and the authorization, if any, for communitizing or pooling any patented or fee lands within the communitized area.

- 3. The Operator of the communitized area shall be <u>EOG Resources, Inc., 5509</u> <u>Champions Drive, Midland, TX 79706</u>. All matters of operations shall be governed by the operator under and pursuant to the terms and provisions of this agreement. A successor operator may be designated by the owners of the working interest in the communitized area and four (4) executed copies of a designation of successor operator shall be filed with the Authorized Officer.
- 4. Operator shall furnish the Secretary of the Interior, or his authorized representative, with a log and history of any well drilled on the communitized area, monthly reports of operations, statements of oil and gas sales and royalties and such other reports as are deemed necessary to compute monthly the royalty due the United States, as specified in the applicable oil and gas operating regulations.
- 5. The communitized area shall be developed and operated as an entirety, with the understanding and agreement between the parties hereto that all communitized substances produced there from shall be allocated among the leaseholds comprising said area in the proportion that the acreage interest of each leasehold bears to the entire acreage interest committed to this agreement.

All proceeds, 8/8ths, attributed to unleased Federal or Indian lands included within the CA area are to be paid into the appropriate Unleased Lands Account or Indian Trust Account by the designated operator until the land is leased or ownership is established.

- 6. The royalties payable on communitized substances allocated to the individual leases comprising the communitized area and the rentals provided for in said leases shall be determined and paid on the basis prescribed in each of the individual leases. Payments of rentals under the terms of leases subject to this agreement shall not be affected by this agreement except as provided for under the terms and provisions of said leases or as may herein be otherwise provided. Except as herein modified and changed, the oil and gas leases subject to this agreement shall remain in full force and effect as originally made and issued. It is agreed that for any Federal lease bearing a sliding- or step-scale rate of royalty, such rate shall be determined separately as to production from each communitized lease production, provided, however, as to leases where the rate of royalty for gas is based on total lease production per day, such rate shall be determined by the sum of all communitized production allocated to such a lease plus any noncommunitized lease production.
- 7. There shall be no obligation on the lessees to offset any well or wells completed in the same formation as covered by this agreement on separate component tracts into which the communitized area is now or may hereafter be divided, nor shall any lessee be required to measure separately communitized substances by reason of the diverse ownership thereof, but the lessees hereto shall not be released from their obligation to

protect said communitized area from drainage of communitized substances by a well or wells which may be drilled offsetting said area.

- 8. The commencement, completion, continued operation, or production of a well or wells for communitized substances on the communitized area shall be construed and considered as the commencement, completion, continued operation, or production on each and all of the lands within and comprising said communitized area, and operations or production pursuant to this agreement shall be deemed to be operations or production as to each lease committed hereto.
- 9. Production of communitized substances and disposal thereof shall be in conformity with allocation, allotments, and quotas made or fixed by any duly authorized person or regulatory body under applicable Federal or State statutes. This agreement shall be subject to all applicable Federal and State laws or executive orders, rules and regulations, and no party hereto shall suffer a forfeiture or be liable in damages for failure to comply with any of the provisions of this agreement if such compliance is prevented by, or if such failure results from, compliance with any such laws, orders, rules or regulations.
- 10. The date of this agreement is January 1, 2020, and it shall become effective as of this date or from the onset of production of communitized substances, whichever is earlier upon execution by the necessary parties, notwithstanding the date of execution, and upon approval by the Secretary of the Interior or by his duly authorized representative, and shall remain in force and effect for a period of 2 years and for as long as communitized substances are, or can be, produced from the communitized area in paying quantities: Provided, that prior to production in paying quantities from the communitized area and upon fulfillment of all requirements of the Secretary of the Interior, or his duly authorized representative, with respect to any dry hole or abandoned well, this agreement may be terminated at any time by mutual agreement of the parties hereto. This agreement shall not terminate upon cessation of production if, within 60 days thereafter, reworking or drilling operations on the communitized area are commenced and are thereafter conducted with reasonable diligence during the period of nonproduction. The 2-year term of this agreement will not in itself serve to extend the term of any Federal lease which would otherwise expire during said period.
- 11. The covenants herein shall be construed to be covenants running with the land with respect to the communitized interests of the parties hereto and their successors in interests until this agreement terminates and any grant, transfer, or conveyance of any such land or interest subject hereto, whether voluntary or not, shall be and hereby is conditioned upon the assumption of all obligations hereunder by the grantee, transferee, or other successor in interest, and as to Federal land shall be subject to approval by the Secretary of the Interior, or his duly authorized representative.
- 12. It is agreed between the parties hereto that the Secretary of the Interior, or his duly authorized representative, shall have the right of supervision over all Fee and State mineral operations within the communitized area to the extent necessary to monitor

production and measurement, and assure that no avoidable loss of hydrocarbons occur in which the United States has an interest pursuant to applicable oil and gas regulations of the Department of the Interior relating to such production and measurement.

- 13. This agreement shall be binding upon the parties hereto and shall extend to and be binding upon their respective heirs, executors, administrators, successors, and assigns.
- 14. This agreement may be executed in any number of counterparts, no one of which needs to be executed by all parties, or may be ratified or consented to by separate instrument, in writing, specifically referring hereto, and shall be binding upon all parties who have executed such a counterpart, ratification or consent hereto with the same force and effect as if all parties had signed the same document.
- 15. <u>Nondiscrimination</u>. In connection with the performance of work under this agreement, the operator agrees to comply with all the provisions of Section 202(1) to (7) inclusive, of Executive Order 11246 (30F.R. 12319), as amended, which are hereby incorporated by reference in this agreement.

IN WITNESS WHEREOF, the parties hereto have executed this agreement as of the day and year first above written and have set opposite their respective names the date of execution.

Operator

EOG RESOURCES, INC.

By: Matthew W. Smith Its: Agent and Attorney in Fact Date:

LESSEES OF RECORD:

EOG RESOURCES, INC. (Record Title and Working Interest)

By: Matthew W. Smith

Its: Agent and Attorney in Fact

Date:

ACKNOWLEDGEMENT

STATE OF TEXAS § S COUNTY OF MIDLAND §

On this _____ day of ______, 2020, before me, a Notary Public for the State of Texas, personally appeared Matthew W. Smith, known to me to be the Agent & Attorney-In-Fact of EOG Resources, Inc., a Delaware corporation, the corporation that executed the foregoing instrument and acknowledged to me such corporation executed the same.

(SEAL)

My Commission Expires

Notary Public

SELF CERTIFICATION STATEMENT FOR COMMUNITIZATION AGREEMENT WORKING INTEREST

COMMUNITIZATION AGREEMENT:

I, the undersigned, hereby certify, on behalf of EOG Resources, Inc., the Operator under the captioned Communitization Agreement, that all working interest owners shown on Exhibit "B" attached to the Communitization Agreement are, to the best of my knowledge, the true and correct owners of the leases committed to the Communitization Agreement, and the consents of the requisite working interest owners have been obtained.

I, further certify that the Communitization Agreement follows the standard form except for Sections 1 and 10.

NAME: ______ (signature of officer)

Printed: <u>Matthew W. Smith</u>

TITLE: <u>Agent & Attorney-In-Fact</u>

Phone number: (432) 686-3600

.

Exhibit A

To Communitization Agreement dated January 1, 2020 embracing the W/2 of Sections 21 and 28 of T25S, R34E, N.M.P.M., Lea County, New Mexico.

			ri					
21								
		l						
28								
	5							
La		28 Fed Cor 3H	n					
	#/]	5П						
Pr	oposed co	ommunitize	d area					
			u urvu					
O Surface hole location								
Bo	Bottom hole location							
Tr	act 1: NN	INM-12262	25					
Tr	act 2: NN	INM-94109)					
Tr	act 3: NM	INM-94115						

Exhibit B

To Communitization Agreement dated January 1, 2020 embracing the W/2 of Sections 21 and 28, T25S, R34E, N.M.P.M., Lea County, New Mexico

Operator of Communitized Area: EOG Resources, Inc.

TRACT NO. 1

Lease Serial No.:	NMNM-122625
Lease Date:	December 1, 1994
Lease Term:	10 Years
Lessor:	United States Department of the Interior Bureau of Land
	Management
Original Lessee:	Daniel E. Gonzales
Present Lessee:	EOG Resources, Inc.
Description of Lands Committed:	Insofar and only insofar as said lease covers the
	NW/4NW/4 of Section 21, T25S, R34E, N.M.P.M. Lea
	County, NM
Number of Acres:	40.00
Royalty Rate:	12.5%
Name and Percent WI Owners:	EOG Resources, Inc. – 100%
ORRI:	N/A

TRACT NO. 2

Lease Serial No.: NMNM-94109 Lease Date: December 1, 1994 Lease Term: 10 Years United States Department of the Interior Bureau of Land Lessor: Management Daniel E. Gonzales **Original Lessee:** Present Lessee: EOG Resources, Inc. Description of Lands Committed: Insofar and only insofar as said lease covers the NW/4NE/4, NE/4NW/4, S/2N/2, & the S/2 of Section 21, T25S, R34E, N.M.P.M. Lea County, NM Number of Acres: 280.0 12.5% Royalty Rate: Name and Percent WI Owners: EOG Resources, Inc. - 100%

N/A

TRACT NO. 3

ORRI:

Lease Serial No.: Lease Date: Lease Term: Lessor:

Original Lessee:

NMNM-94115 December 1, 1994 10 Years United States Department of the Interior Bureau of Land Management Enron Oil and Gas Company

Present Lessee: Description of Lands Committed:	EOG Resources, Inc. Insofar and only insofar as said lease covers All of Section 24, T25S, R33E, N.M.P.M. Lea County, NM
Number of Acres:	320.0
Royalty Rate:	12.5%
Name and Percent WI Owners:	EOG Resources, Inc 100%
ORRI:	N/A

RECAPITULATION

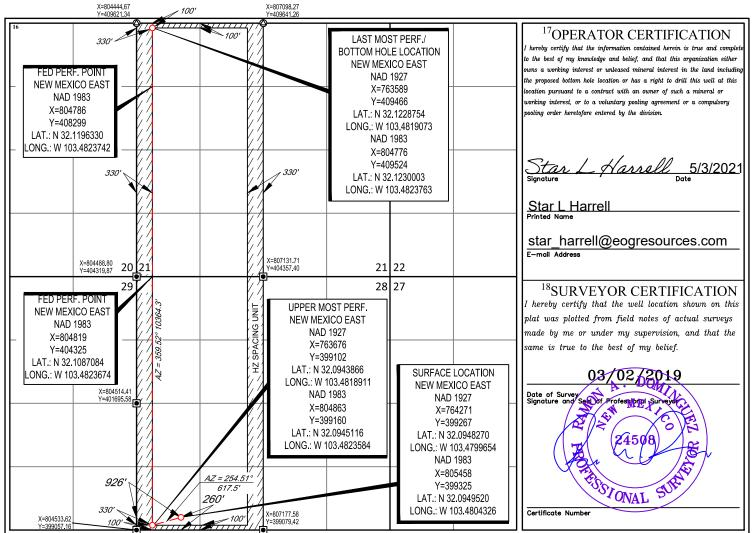
Tract Number	Number of Acres Committed	Percentage of Interest in the Communitized Area
1	40.00	6.2500
2	280.00	43.7500
3	320.00	50.0000
Total	640.00	100.0000%

District I 1625 N. French Dr., Hobbs, NM 88240 Phone: (575) 393-6161 Fax: (575) 393-0720 District II 811 S. First St., Artesia, NM 88210 Phone: (575) 748-1283 Fax: (575) 748-9720 District III 1000 Rio Brazos Road, Aztec, NM 87410 Phone: (505) 334-6178 Fax: (505) 334-6170 District IV 1220 S. St. Francis Dr., Santa Fe, NM 87505 Phone: (505) 476-3460 Fax: (505) 476-3462 State of New Mexico Energy, Minerals & Natural Resources Department OIL CONSERVATION DIVISION 1220 South St. Francis Dr. Santa Fe, NM 87505 FORM C-102 Revised August 1, 2011 Submit one copy to appropriate District Office

AMENDED REPORT

WELL LOCATION AND ACREAGE DEDICATION PLAT ²Pool Code ¹API Number ³Pool Name 30-025- 47120 96661 Hardin Tank; Bone Spring ⁴Property Code ⁵Property Name Well Number 326767 LAKEWOOD 28 FED COM 306H ⁷OGRID No. ⁸Operator Name ⁹Elevation 7377 EOG RESOURCES, INC. 3319 ¹⁰Surface Location UL or lot no. Range Feet from the North/South line Feet from the East/West line County Township Lot Idr Section SOUTH 34-E 260' 926' 28 25-S WEST LEA М ¹¹Bottom Hole Location If Different From Surface UL or lot no. Lot Idn Feet from the North/South line Feet from the East/West line County Section Township Range 100' 330' D 21 25-S34-ENORTH WEST LEA ²Dedicated Acres ³Joint or Infill ⁴Consolidation Code ⁵Order No. 640.00

No allowable will be assigned to this completion until all interests have been consolidated or a non-standard unit has been approved by the division.



Released to Imaging: 10/13/2021 3:06:23 PM SISURVEYIEOG_MIDLANDILAKEWOOD_28_FED_COMIFINAL_PRODUCTSILO_LAKEWOOD_28_FED_COM_306H_REV1.DWG 5/28/2019 4:01:26 PM rdomingu

District I 1625 N. French Dr., Hobbs, NM 88240 Phone: (575) 393-6161 Fax: (575) 393-0720 District III 811 S. First St., Artesia, NM 88210 Phone: (575) 748-1283 Fax: (575) 748-9720 District III 1000 Rio Brazos Road, Aztec, NM 87410 Phone: (505) 334-6178 Fax: (505) 334-6170 District IV 1220 S. St. Francis Dr., Santa Fe, NM 87505 Phone: (505) 476-3460 Fax: (505) 476-3462 State of New Mexico Energy, Minerals & Natural Resources Department OIL CONSERVATION DIVISION 1220 South St. Francis Dr. Santa Fe, NM 87505 FORM C-102 Revised August 1, 2011 Submit one copy to appropriate District Office

AMENDED REPORT

WELL LOCATION AND ACREAGE DEDICATION PLAT

30-025-4	¹ API Number ·6825	•	980	²Pool Code)94	Bo	³ Pool Name Bobcat Draw; Upper Wolfcamp				
⁴ Property C	Code				⁵ Property N				⁶ Well Number	
326767				LAI	XEWOOD 28	FED COM			#704H	
⁷ OGRID N	No.				⁸ Operator N				⁹ Elevation	
7377				EO	G RESOUR	CES, INC.			3322'	
¹⁰ Surface Location										
UL or lot no.	Section	Township	Range	Lot Idn	Feet from the	North/South line	Feet from the	East/West line	County	
P	28	25–S	34-E	-	200'	SOUTH	1318'	EAST	LEA	
			¹¹ B	ottom Ho	le Location If D) ifferent From Su	rface			
UL or lot no.	Section	Township	Range	Lot Idn	Feet from the	n the North/South line Feet from the E			County	
A	21	25–S	25-S 34-E - 100			D' NORTH 1307' EA			LEA	
¹² Dedicated Acres	¹³ Joint or 1	Infill ¹⁴ Consolidation Code ¹⁵ Order No.								
640.00										

No allowable will be assigned to this completion until all interests have been consolidated or a non-standard unit has been approved by the division.

10

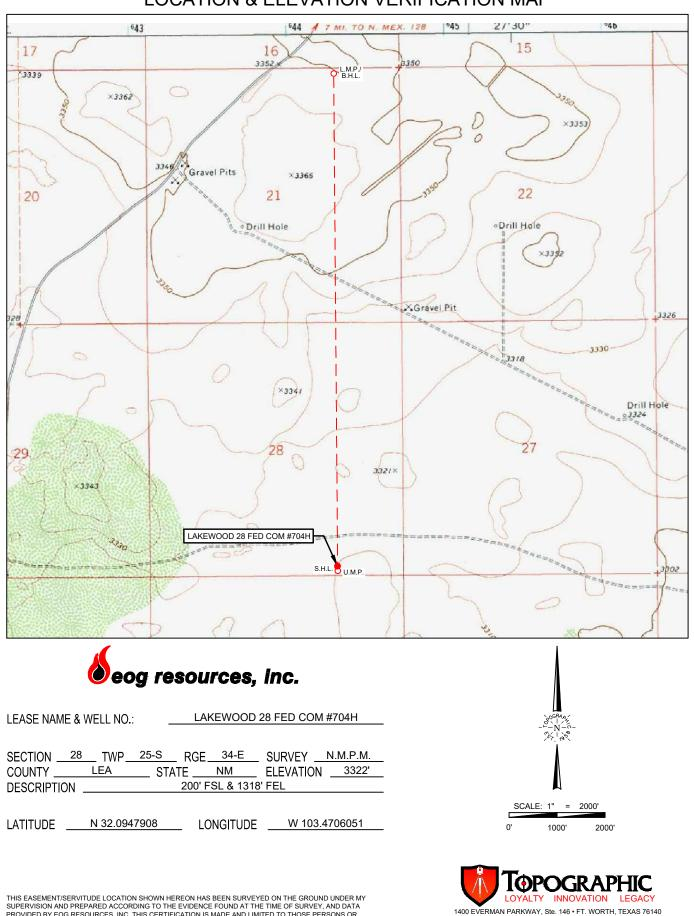
		<u>_</u>		
	X=807098.27 Y=409641.26 LOWER MOST PERF./ BOTTOM HOLE LOCATION NEW MEXICO EAST NAD 1983 X=808426 Y=409551 LAT.: N 32.1229958	150' 1307	Y=409661.04	¹⁷ OPERATOR CERTIFICATION I hereby certify that the information contained herein is true and complete to the best of my knowledge and belief, and that this organization either owns a working interest or unleased mineral interest in the land including the proposed bottom hole location or has a right to drill this well at this location pursuant to a contract with an owner of such a mineral or working interest, or to a voluntary pooling agreement or a compulsory pooling order herelofore entered by the division.
	LONG.: W 103.4705848 FED PERF POINT NEW MEXICO EAST NAD 1983 X=808467 Y=404370 LAT.: N 32.1087523 LONG.: W 103.4705852	AZ = 359,54° 10361,2'	X=809753.23 Y=407022.62	Lisa Traschar 5/3/2021 Signature Date Lisa Trascher Printed Name lisa_trascher@eogresources.com E-mail Address
20	21		21 22	
29	28		28 27 X=809775.92 Y=404381.47	¹⁸ SURVEYOR CERTIFICATION I hereby certify that the well location shown on this plat was plotted from field notes of actual surveys made by me or under my supervision, and that the
	SURFACE LOCATION NEW MEXICO EAST NAD 1983 X=808502 Y=399290 LAT.: N 32.0947908 LONG.; W 103.4706051		UPPER MOST PERF. UPPER MOST PERF. NAD 1983 X=808509 Y=399190 LAT.: N 32.0945158 LONG.: W 103.4705855	same is true to the best of my belief. 06/07/2018 Date of Survey Signature and Seal of Professional Surveyor
	AZ = 176.07° 100.3' X=807177.58 Y=399079.42	10 ⁻ 10 ⁻ 200 ⁻ 100 100	7 X=809821.52 Y=399101.38	Certificate Number

Released to Imaging: 10/13/2021 3:06:23 PM SISURVEYEOG_MIDLANDILAKEWOOD_28_FED_COM/FINAL_PRODUCTSILO_LAKEWOOD_28_FED_COM_704H_REV3.DWG 9/13/2019 3:12:30 PM rdominguez

Received by OCD: 2/9/2021 7:52:27 AM

LOCATION & ELEVATION VERIFICATION MAP



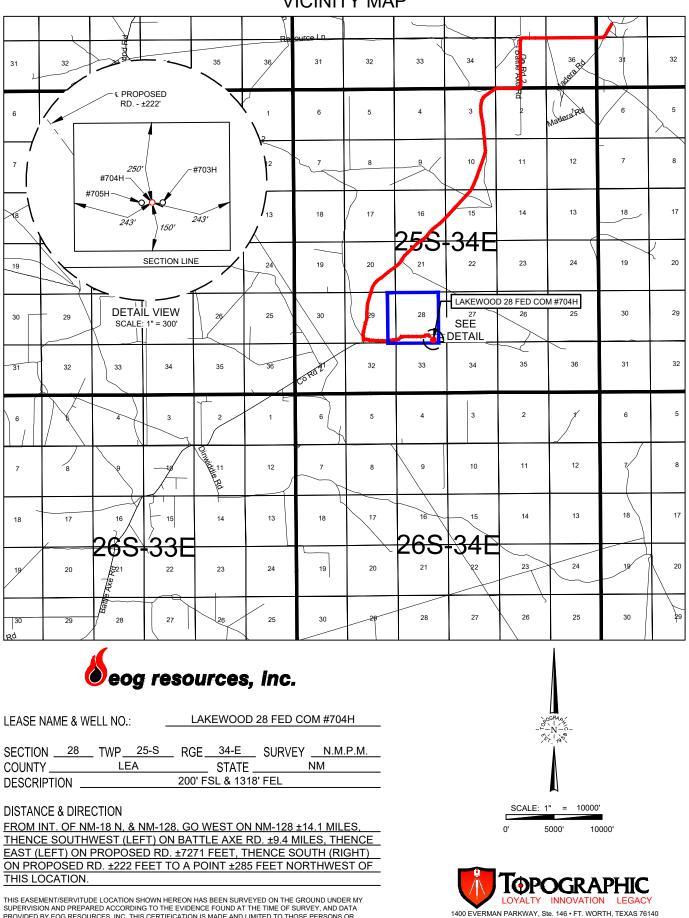


THIS EASEMENT/SERVITUDE LOCATION SHOWN HEREON HAS BEEN SURVEYED ON THE GROUND UNDER MY SUPERVISION AND PREPARED ACCORDING TO THE EVIDENCE FOUND AT THE TIME OF SURVEY, AND DATA PROVIDED BY EOG RESOURCES, INC. THIS CERTIFICATION IS MADE AND LIMITED TO THOSE PERSONS OR ENTITIES SHOWN ON THE FACE OF THIS PLAT AND IS NON-TRANSFERABLE. THIS SURVEY IS CERTIFIED FOR THIS TRANSACTION ONLY.

ALL BEARINGS, DISTANCES, AND COORDINATE VALUES CONTAINED HEREON ARE GRID BASED UPON THE NEW MEXICO COORDINATE SYSTEM OF 1983, EAST ZONE, U.S. SURVEY FEET.

TELEPHONE: (817) 744-7512 • FAX (817) 744-7554 2903 NORTH BIG SPRING • MIDLAND, TEXAS 79705 TELEPHONE: (432) 682-1653 OR (800) 767-1653 • FAX (432) 682-1743 WWW.TOPOGRAPHIC.COM

EXHIBIT 2 VICINITY MAP



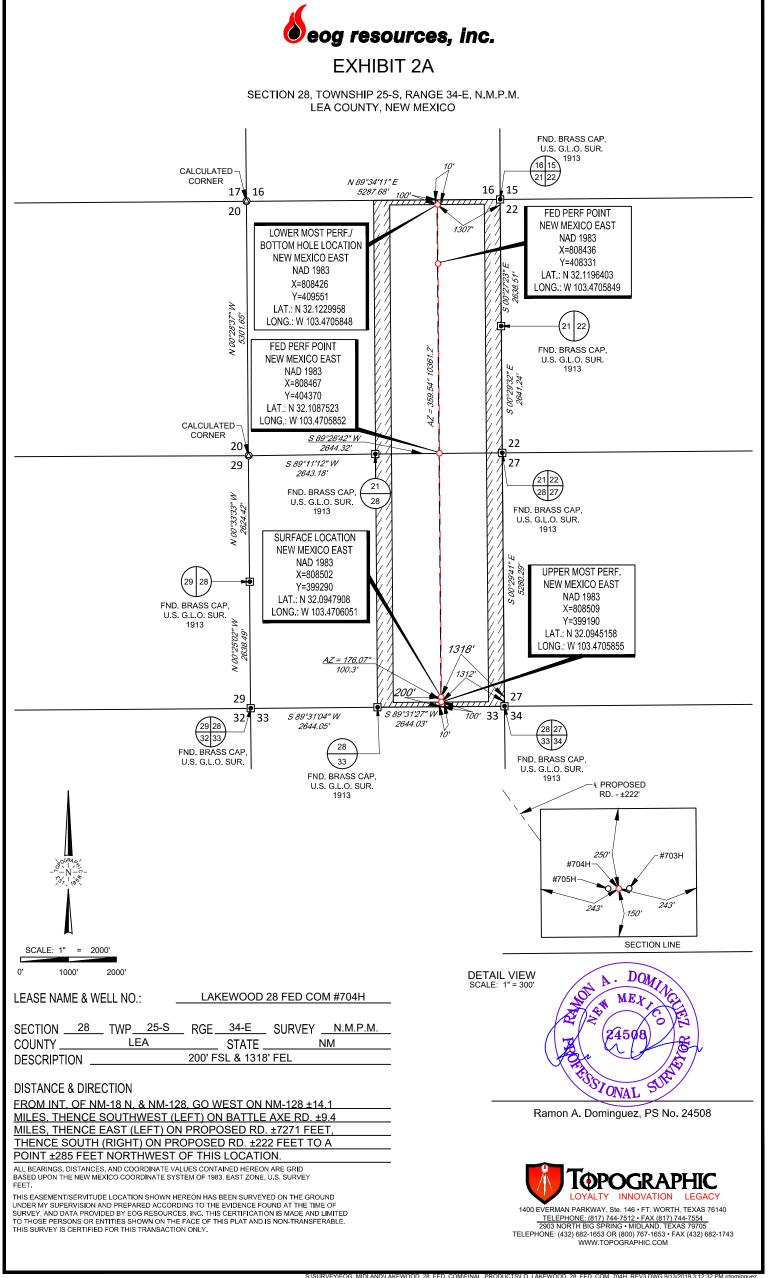
SUPERVISION AND PREPARED ACCORDING TO THE EVIDENCE FOUND AT THE TIME OF SURVEY, AND DATA PROVIDED BY EOG RESOURCES, INC. THIS CERTIFICATION IS MADE AND LIMITED TO THOSE PERSONS OR ENTITIES SHOWN ON THE FACE OF THIS PLAT AND IS NON-TRANSFERABLE. THIS SURVEY IS CERTIFIED FOR THIS TRANSACTION ONLY.

ALL BEARINGS, DISTANCES, AND COORDINATE VALUES CONTAINED HEREON ARE GRID BASED UPON THE NEW MEXICO COORDINATE SYSTEM OF 1983, EAST ZONE, U.S. SURVEY FEET.

TELEPHONE: (817) 744-7512 • FAX (817) 744-7554 2903 NORTH BIG SPRING • MIDLAND, TEXAS 79705

TELEPHONE: (432) 682-1653 OR (800) 767-1653 • FAX (432) 682-1743

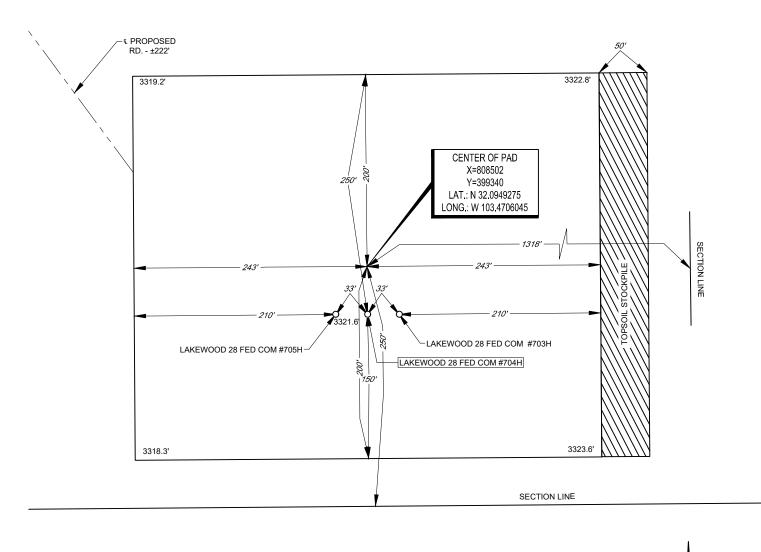
WWW.TOPOGRAPHIC.COM





SECTION 28, TOWNSHIP 25-S, RANGE 34-E, N.M.P.M. LEA COUNTY, NEW MEXICO

> DETAIL VIEW SCALE: 1" = 100'

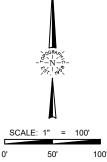


LEASE NAME & WELL NO.: _____ LAKEWOOD 28 FED COM #704H #704H LATITUDE N 32.0947908 ____ #704H LONGITUDE W 103.4706051



SECTION LINE

CENTER OF PAD IS 250' FSL & 1318' FEL



 TOPPOGRAPHIC

 1400 EVERMAN PARKWAY, Sie. 146 • FT. WORTH, TEXAS 76140

 1400 EVERMAN PARKWAY, Sie. 146 • FT. WORTH, TEXAS 76140

 1400 EVERMAN PARKWAY, Sie. 146 • FT. WORTH, TEXAS 76140

 1400 EVERMAN PARKWAY, Sie. 146 • FT. WORTH, TEXAS 76140

 1400 EVERMAN PARKWAY, Sie. 146 • FT. WORTH, TEXAS 76140

 1400 EVERMAN PARKWAY, Sie. 146 • FT. WORTH, TEXAS 76140

 1400 EVERMAN PARKWAY, Sie. 146 • FT. WORTH, TEXAS 76140

 1400 EVERMAN PARKWAY, Sie. 146 • FT. WORTH, TEXAS 76140

 1400 EVERMAN PARKWAY, Sie. 146 • FT. WORTH, TEXAS 76140

 1400 EVERMAN PARKWAY, Sie. 146 • FT. WORTH, TEXAS 76140

 1400 EVERMAN PARKWAY, SIE. 146 • FT. WORTH, TEXAS 76140

 1400 EVERMAN PARKWAY, SIE. 146 • FT. WORTH, TEXAS 76140

 1400 EVERMAN PARKWAY, SIE. 146 • FT. WORTH, TEXAS 76140

 1400 EVERMAN PARKWAY, SIE. 146 • FT. WORTH, TEXAS 76140

 1400 EVERMAN PARKWAY, SIE. 146 • FT. WORTH, TEXAS 76140

 1400 EVERMAN PARKWAY, SIE. 146 • FT. WORTH, TEXAS 76140

 1400 EVERMAN PARKWAY, SIE. 146 • FT. WORTH, TEXAS 76140

 1400 EVERMAN PARKWAY, SIE. 146 • FT. WORTH, TEXAS 76140

 1400 EVERMAN PARKWAY, SIE. 146 • FT. WORTH, TEXAS 76140

 1400 EVERMAN PARKWAY, SIE. 146 • FT. WORTH, TEXAS 76140

 1400 EVERMAN PARKWAY, SIE. 146 • FT. WORTH, TEXAS 76140

 1400 EVERMAN PARKWAY, SIE. 146 • FT. WORTH

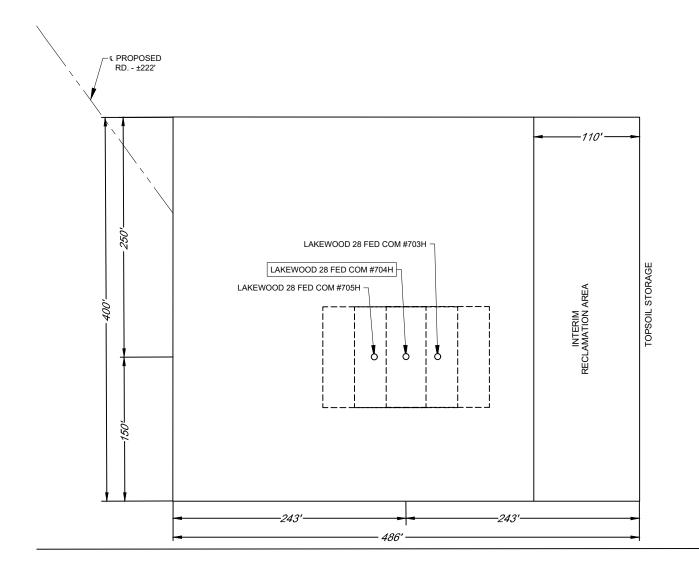
ALL BEARINGS, DISTANCES, AND COORDINATE VALUES CONTAINED HEREON ARE GRID BASED UPON THE NEW MEXICO COORDINATE SYSTEM OF 1983, EAST ZONE, U.S. SURVEY FEET.

THIS PROPOSED PAD SITE LOCATION SHOWN HEREON HAS BEEN SURVEYED ON THE GROUND UNDER MY SUPERVISION AND PREPARED ACCORDING TO THE EVIDENCE FOUND AT THE TIME OF SURVEY, AND DATA PROVIDED BY EOG RESOURCES, INC. THIS CERTIFICATION IS MADE AND LIMITED TO THOSE PERSONS OR ENTITIES SHOWN ON THE FACE OF THIS PLAT AND IS NON-TRANSFERABLE. THIS SURVEY IS CERTIFIED FOR THIS TRANSACTION ONLY.

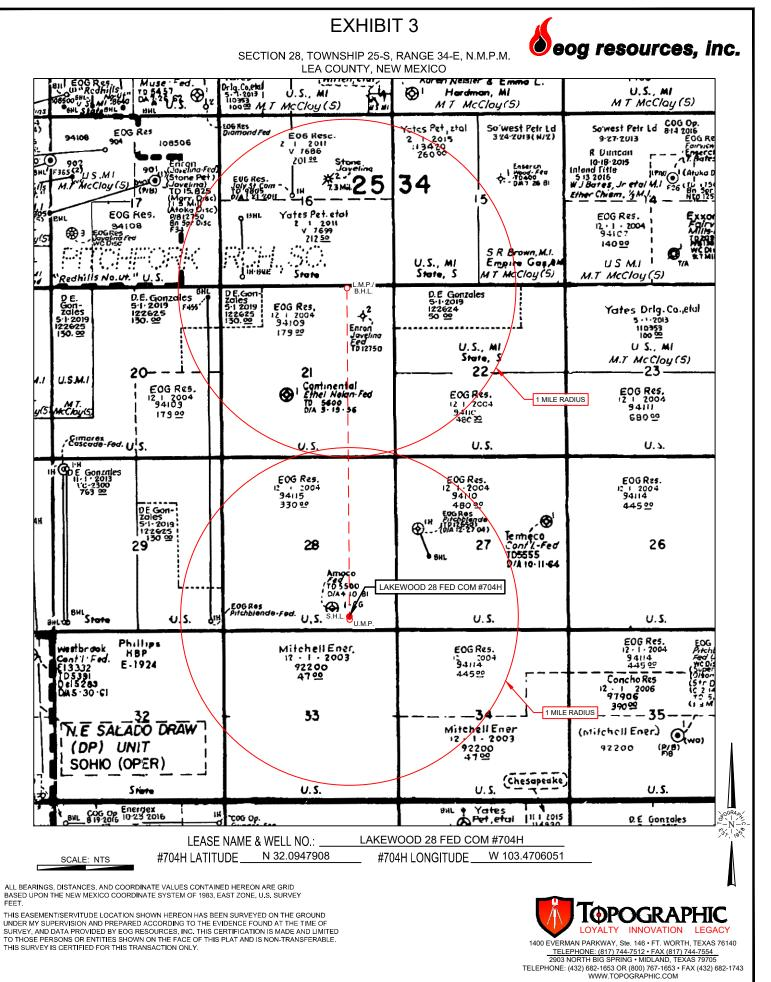
EXHIBIT 2C

RECLAMATION AND FACILITY DIAGRAM - PRODUCTION FACILITIES DIAGRAM

SECTION 28, TOWNSHIP 25-S, RANGE 34-E, N.M.P.M. LEA COUNTY, NEW MEXICO DETAIL VIEW SCALE: 1" = 100'



LEASE NAME & WELL NO.: <u>LAKEWOOD 28 FED COM #704H</u> #704H LATITUDE <u>N 32.0947908</u> #704H LONGITUDE <u>W 103.4706051</u>



S:\SURVEY\EOG MIDLAND\LAKEWOOD 28 FED COM\FINAL PRODUCTS\LO LAKEWOOD 28 FED COM 704H REV3.DWG 9/13/2019 3:12:33 PM rdd

District I 1625 N. French Dr., Hobbs, NM 88240 Phone: (575) 393-6161 Fax: (575) 393-0720 District III 811 S. First St., Artesia, NM 88210 Phone: (575) 748-1283 Fax: (575) 748-9720 District III 1000 Rio Brazos Road, Aztec, NM 87410 Phone: (505) 334-6178 Fax: (505) 334-6170 District IV 1220 S. St. Francis Dr., Santa Fe, NM 87505 Phone: (505) 476-3460 Fax: (505) 476-3462

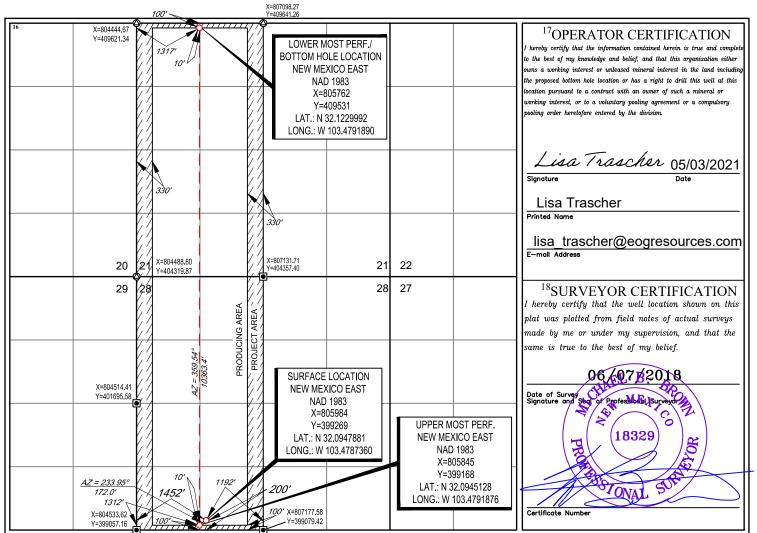
State of New Mexico Energy, Minerals & Natural Resources Department OIL CONSERVATION DIVISION 1220 South St. Francis Dr. Santa Fe, NM 87505

FORM C-102 Revised August 1, 2011 Submit one copy to appropriate District Office

AMENDED REPORT

WELL LOCATION AND ACREAGE DEDICATION PLAT ¹API Number ²Pool Code ³Pool Name 30-025-46687 98094 Bobcat Draw; Upper Wolfcamp Well Number ⁴Property Code Property Name LAKEWOOD 28 FED COM #712H 326767 ⁸Operator Name ⁷OGRID No. ⁹Elevation EOG RESOURCES, INC. 3316 7377 ¹⁰Surface Location UL or lot no. Feet from the North/South line Feet from the East/West line County Townshin Lot Idn Section Range 34-E 200' SOUTH 1452' Ν 28 25-S WEST LEA ¹¹Bottom Hole Location If Different From Surface UL or lot no. Lot Idn Feet from the North/South line Feet from the East/West line County Section Township Range 100' 1317' D 21 25-S34-ENORTH WEST LEA ²Dedicated Acres ³Joint or Infill ⁴Consolidation Code ⁵Order No. 640.00

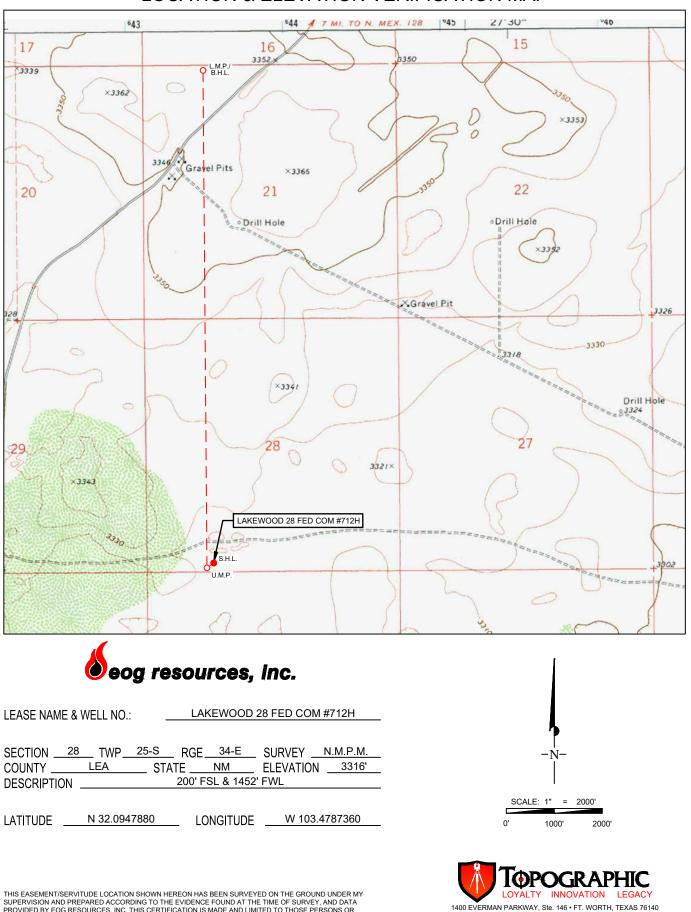
No allowable will be assigned to this completion until all interests have been consolidated or a non-standard unit has been approved by the division.



Released to Imaging: 10/13/2021 3:06:23 PM SISURVEYLEOG_MIDLANDILAKEWOOD_28_FED_COM/FINAL_PRODUCTSILO_LAKEWOOD_28_FED_COM_712H_REV2.DWG 11/15/2018 3:24:12 PM kanth

Received by OCD: 2/9/2021 7:52:27 AM

LOCATION & ELEVATION VERIFICATION MAP

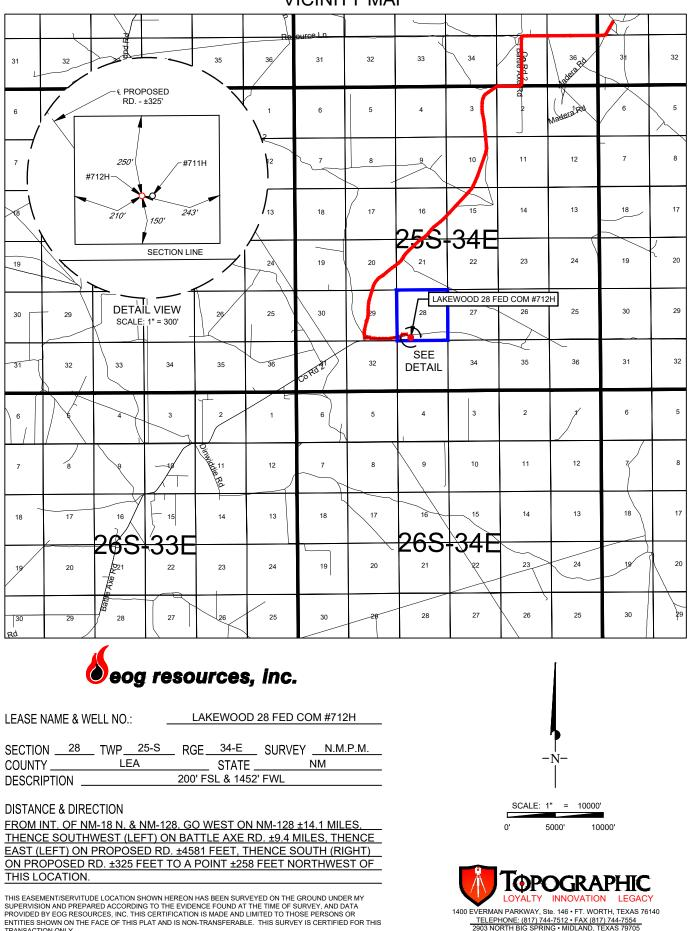


THIS EASEMENT/SERVITUDE LOCATION SHOWN HEREON HAS BEEN SURVEYED ON THE GROUND UNDER MY SUPERVISION AND PREPARED ACCORDING TO THE EVIDENCE FOUND AT THE TIME OF SURVEY, AND DATA PROVIDED BY EOG RESOURCES, INC. THIS CERTIFICATION IS MADE AND LIMITED TO THOSE PERSONS OR ENTITIES SHOWN ON THE FACE OF THIS PLAT AND IS NON-TRANSFERABLE. THIS SURVEY IS CERTIFIED FOR THIS TRANSACTION ONLY.

ALL BEARINGS, DISTANCES, AND COORDINATE VALUES CONTAINED HEREON ARE GRID BASED UPON THE NEW MEXICO COORDINATE SYSTEM OF 1983, EAST ZONE, U.S. SURVEY FEET.

TELEPHONE: (817) 744-7512 • FAX (817) 744-7554 2903 NORTH BIG SPRING • MIDLAND, TEXAS 79705 TELEPHONE: (432) 682-1653 OR (800) 767-1653 • FAX (432) 682-1743 WWW.TOPOGRAPHIC.COM

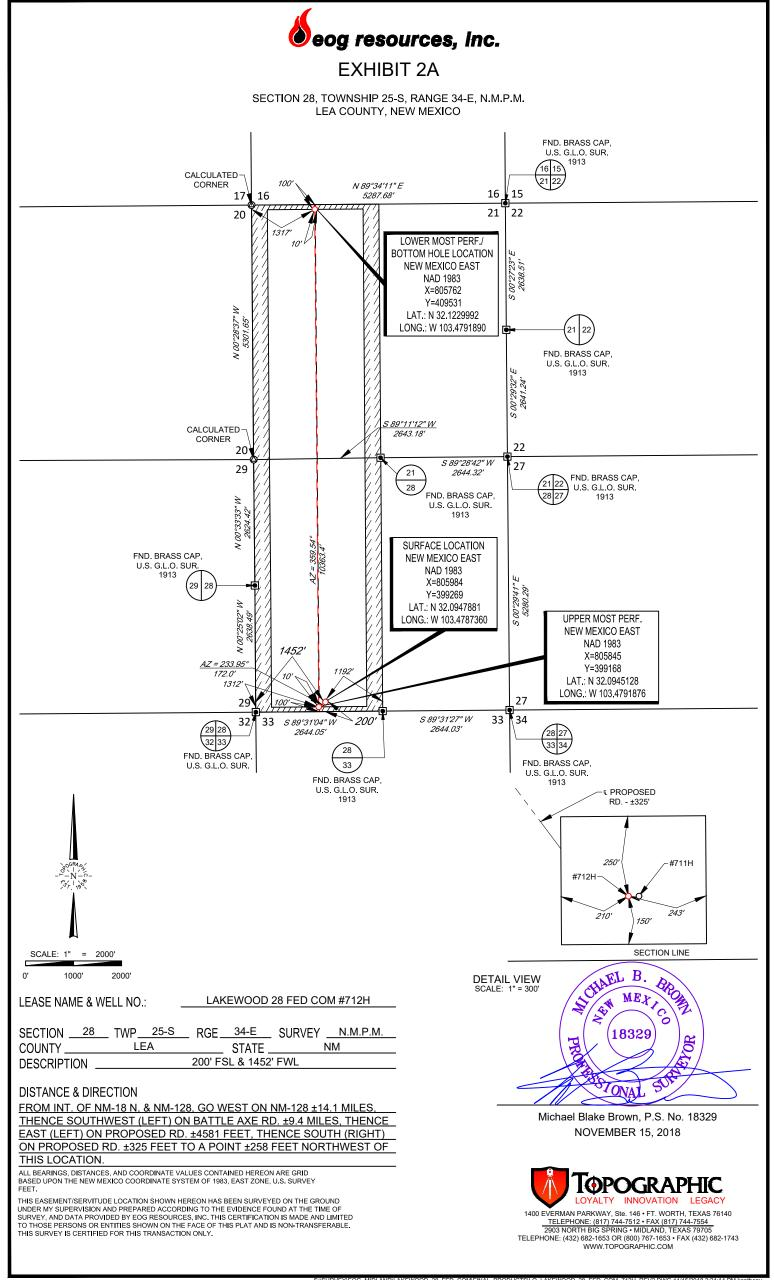




TRANSACTION ONLY.

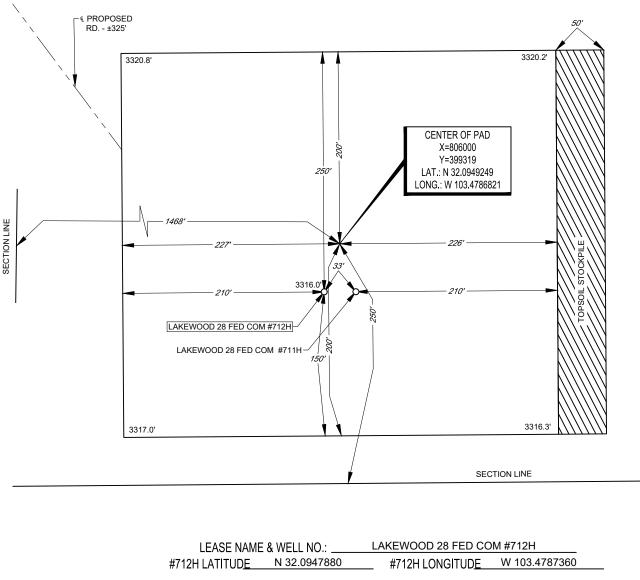
ALL BEARINGS, DISTANCES, AND COORDINATE VALUES CONTAINED HEREON ARE GRID BASED UPON THE NEW MEXICO COORDINATE SYSTEM OF 1983, EAST ZONE, U.S. SURVEY FEET.

TELEPHONE: (432) 682-1653 OR (800) 767-1653 • FAX (432) 682-1743 WWW.TOPOGRAPHIC.COM



SECTION 28, TOWNSHIP 25-S, RANGE 34-E, N.M.P.M. LEA COUNTY, NEW MEXICO

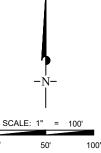
> DETAIL VIEW SCALE: 1" = 100'



LEGEND

SECTION LINE

CENTER OF PAD IS 250' FSL & 1468' FWL



1400 EVERMAN PARKWAY, Ste. 146 • FT. WORTH, TEXAS 76140 TELEPHONE: (817) 744-7512 • FAX (817) 744-7554 2903 NORTH BIG SPRING • MIDLAND, TEXAS 78705 TELEPHONE: (432) 662-1743 WWW.TOPOGRAPHIC.COM

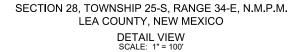
0

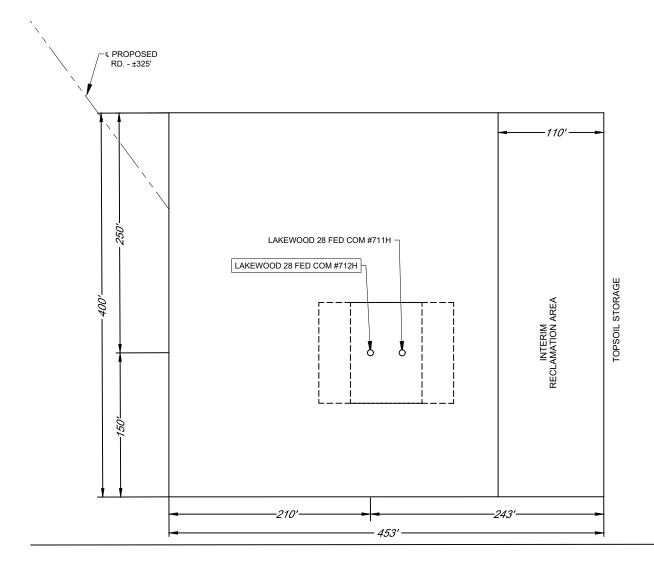
ALL BEARINGS, DISTANCES, AND COORDINATE VALUES CONTAINED HEREON ARE GRID BASED UPON THE NEW MEXICO COORDINATE SYSTEM OF 1983, EAST ZONE, U.S. SURVEY FEET.

THIS PROPOSED PAD SITE LOCATION SHOWN HEREON HAS BEEN SURVEYED ON THE GROUND UNDER MY SUPERVISION AND PREPARED ACCORDING TO THE EVIDENCE FOUND AT THE TIME OF SURVEY, AND DATA PROVIDED BY EOG RESOURCES, INC. THIS CERTIFICATION IS MADE AND LIMITED TO THOSE PERSONS OR ENTITIES SHOWN ON THE FACE OF THIS PLAT AND IS NON-TRANSFERABLE. THIS SURVEY IS CERTIFIED FOR THIS TRANSACTION ONLY. Received by OCD: 2/9/2021 7:52:27 AM

EXHIBIT 2C

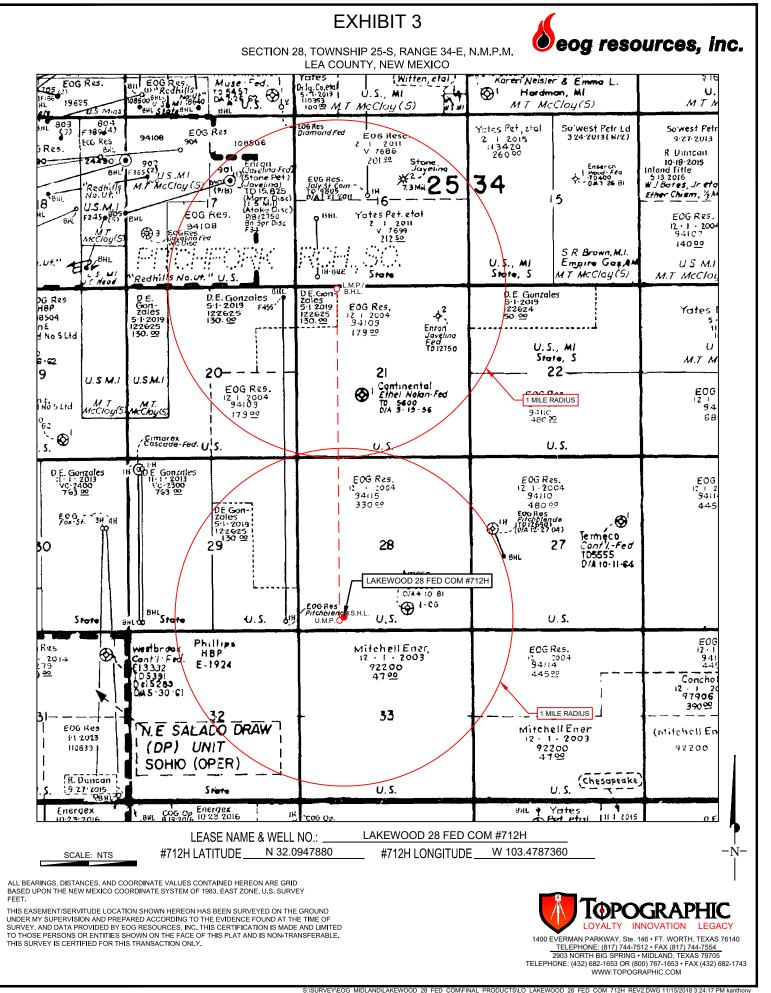
RECLAMATION AND FACILITY DIAGRAM - PRODUCTION FACILITIES DIAGRAM





LEASE NAME & WELL NO.: <u>LAKEWOOD 28 FED COM #712H</u> #712H LATITUDE <u>N 32.0947880</u> #712H LONGITUDE <u>W 103.4787360</u>

Released to Imaging: 10/13/2021 3:06:23 PM S:\SURVEYLEOG_MIDLAND\LAKEWOOD_28_FED_COM/FINAL_PRODUCTS\LO_LAKEWOOD_28_FED_COM_712H_REV2.DWG 11/15/2018 3:24:15 PM kanthony



Received by OFP: 2/9/2021 7:52:27 AM Office	State of New Mexico	Form 6-103 Revised July 18, 2013
<u>District I</u> – (575) 393-6161 1625 N. French Dr., Hobbs, NM 88240 <u>District II</u> – (575) 748-1283 811 S. First St., Artesia, NM 88210 <u>District III</u> – (505) 334-6178	Energy, Minerals and Natural Resources OIL CONSERVATION DIVISION 1220 South St. Francis Dr.	WELL API NO. 30-025-46825 5. Indicate Type of Lease STATE FEE
1000 Rio Brazos Rd., Aztec, NM 87410 <u>District IV</u> – (505) 476-3460 1220 S. St. Francis Dr., Santa Fe, NM 87505	Santa Fe, NM 87505	6. State Oil & Gas Lease No. NA
SUNDRY NOTICES (DO NOT USE THIS FORM FOR PROPOSALS DIFFERENT RESERVOIR. USE "APPLICATION PROPOSALS.) 1. Type of Well: Oil Well 🕱 Gas	 7. Lease Name or Unit Agreement Name Lakewood 28 Fed Com 8. Well Number 704H 	
2. Name of Operator EOG Resource	ces, Inc.	9. OGRID Number 7377
3. Address of Operator P.O. Box 2267, Midland, TX 7	9702	10. Pool name or Wildcat Bobcat Draw; Upper Wolfcamp
4. Well Location Unit Letter P : 20	0 feet from the South line and	1318 feet from the East line
Section 28	Township 25S Range 34E . Elevation (Show whether DR, RKB, RT, GR, etc	NMPM Lea County

12. Check Appropriate Box to Indicate Nature of Notice, Report or Other Data

NOTICE OF INTENTION TO:		SUBSEQUENT REPORT OF:
PERFORM REMEDIAL WORK D PLUG AND ABANDON		REMEDIAL WORK
TEMPORARILY ABANDON CHANGE PLANS		COMMENCE DRILLING OPNS. P AND A
PULL OR ALTER CASING DULTIPLE COMPL		CASING/CEMENT JOB
DOWNHOLE COMMINGLE		
CLOSED-LOOP SYSTEM		
OTHER:	X	OTHER:

 Describe proposed or completed operations. (Clearly state all pertinent details, and give pertinent dates, including estimated date of starting any proposed work). SEE RULE 19.15.7.14 NMAC. For Multiple Completions: Attach wellbore diagram of proposed completion or recompletion.

EOG Resources, Inc. respectfully requests to update the spacing unit to 640 acres, as seen on the plat attached for well, Lakewood 28 Fed Com 704H. Please see attached approval from BLM.

Spud Date:	Rig Release Date:	
I hereby certify that the information above is true and co	omplete to the best of my knowledge and belief.	
SIGNATURE_Lisa Trascher	TITLE Regulatory Specialist	
Type or print name Lisa Trascher For State Use Only	E-mail address: lisa_trascher@eogresources.com	PHONE: 432-347-6331
APPROVED BY: Conditions of Approval (if any):	_TITLE	_DATE

District I 1625 N. French Dr., Hobbs, NM 88240 Phone: (575) 393-6161 Fax: (575) 393-0720 District III 811 S. First St., Artesia, NM 88210 Phone: (575) 748-1283 Fax: (575) 748-9720 District III 1000 Rio Brazos Road, Aztec, NM 87410 Phone: (505) 334-6178 Fax: (505) 334-6170 District IV 1220 S. St. Francis Dr., Santa Fe, NM 87505 Phone: (505) 476-3460 Fax: (505) 476-3462 State of New Mexico Energy, Minerals & Natural Resources Department OIL CONSERVATION DIVISION 1220 South St. Francis Dr. Santa Fe, NM 87505 FORM C-102 Revised August 1, 2011 Submit one copy to appropriate District Office

AMENDED REPORT

WELL LOCATION AND ACREAGE DEDICATION PLAT

30-025-4	API Number 6825		980	² Pool Code 194	Bo	³ Pool Name Bobcat Draw; Upper Wolfcamp			
⁴ Property C	ode				⁵ Property N				Well Number
326767				LAK	KEWOOD 28	FED COM		i	#704H
⁷ OGRID N	lo.				⁸ Operator N				⁹ Elevation
7377				EO	G RESOUR	CES, INC.			3322'
¹⁰ Surface Location									
UL or lot no.	Section	Township	Range	Lot Idn	Feet from the	North/South line	Feet from the	East/West line	County
P	28	25–S	34-E	-	200'	SOUTH	1318'	EAST	LEA
			¹¹ B	ottom Hol	le Location If D	oifferent From Sur	face		
UL or lot no.	Section	Township	Range	Lot Idn	Feet from the	North/South line	Feet from the	East/West line	County
A	21	25-S 34-E - 100			100'	' NORTH 1307' EA			LEA
¹² Dedicated Acres	¹³ Joint or 1	nfill ¹⁴ Cor	nsolidation Code	¹⁵ Orde	r No.				
640.00									

No allowable will be assigned to this completion until all interests have been consolidated or a non-standard unit has been approved by the division.

10

		-	-		
	X=807098.27 Y=409641.26 LOWER MOST PERF./ BOTTOM HOLE LOCATION NEW MEXICO EAST NAD 1983 X=808426 Y=409551 LAT.: N 32.1229958		1307'	X=809732.21 Y=409661.04 FED PERF POINT NEW MEXICO EAST NAD 1983 X=808436 Y=408331 LAT.: N 32.1196403 LONG.: W 103.4705849	¹⁷ OPERATOR CERTIFICATION I hereby certify that the information contained herein is true and complete to the best of my knowledge and belief, and that this organization either owns a working interest or unleased mineral interest in the land including the proposed bottom hole location or has a right to drill this well at this location pursuant to a contract with an owner of such a mineral or working interest, or to a voluntary pooling agreement or a compulsory pooling order heretofore entered by the division.
	LONG.: W 103.4705848 FED PERF POINT NEW MEXICO EAST NAD 1983 X=808467 Y=404370 LAT.: N 32.1087523 LONG.: W 103.4705852	AZ = 369.54° 10361.2'		X=809753.23 Y=407022.62	Lisa Trascher 5/3/2021 Signature Date Lisa Trascher Printed Name lisa_trascher@eogresources.com E-mail Address
20	21		2	1 22 •	
29	28		AREA SEA	27 X=809775.92 Y=404381.47	¹⁸ SURVEYOR CERTIFICATION I hereby certify that the well location shown on this plat was plotted from field notes of actual surveys made by me or under my supervision, and that the
	SURFACE LOCATION NEW MEXICO EAST NAD 1983 X=808502 Y=399290 LAT.: N 32.0947908		PRODUCING AREA	Y=399190	same is true to the best of my belief. 06/07/2018 Date of Survey Signature and Scal of Professional Surveyor
	LONG.: W 103.4706051 <u>AZ = 176.07"</u> 100.3' X=807177.58	10'	1318' 1312' 100'	LONG.: W 103.4705855	Certificate Number
	Y=399079.42		Martin II	Y=399101.38	

Released to Imaging: 10/13/2021 3:06:23 PM SISURVEYEOG_MIDLANDILAKEWOOD_28_FED_COM/FINAL_PRODUCTSILO_LAKEWOOD_28_FED_COM_704H_REV3.DWG 9/13/2019 3:12:30 PM rdominguez

R	eceived by MCDS/9/2021 7:52:27 AM U.S. Department of the Interior BUREAU OF LAND MANAGEMENT		Sundry Print Reports
	Well Name: LAKEWOOD 28 FED COM	Well Location: T25S / R34E / SEC 28 / SESE / 32.0947908 / -103.4706051	County or Parish/State: LEA / NM
	Well Number: 704H	Type of Well: OIL WELL	Allottee or Tribe Name:
	Lease Number: NMNM94115	Unit or CA Name:	Unit or CA Number:
	US Well Number: 300254682500X1	Well Status: Approved Application for Permit to Drill	Operator: EOG RESOURCES INCORPORATED

Notice of Intent

Sundry ID: 2503641

Type of Submission: Notice of Intent

Date Sundry Submitted: 06/16/2021

Date proposed operation will begin: 06/15/2021

Type of Action: Other Time Sundry Submitted: 07:13

Procedure Description: Please update the spacing unit to 640 acres, as seen on the plat attached for well, Lakewood 28 Fed com 704H.

Surface Disturbance

Is any additional surface disturbance proposed?: No

NOI Attachments

Procedure Description

704_Updated_20210616071311.pdf

Received by OCD: 2/9/2021 7:52:27 AM Well Name: LAKEWOOD 28 FED COM	Well Location: T25S / R34E / SEC 28 / SESE / 32.0947908 / -103.4706051	County or Parish/State: LEA/
Well Number: 704H	Type of Well: OIL WELL	Allottee or Tribe Name:
Lease Number: NMNM94115	Unit or CA Name:	Unit or CA Number:
US Well Number: 300254682500X1	Well Status: Approved Application for Permit to Drill	Operator: EOG RESOURCES INCORPORATED

Operator Certification

I certify that the foregoing is true and correct. Title 18 U.S.C. Section 1001 and Title 43 U.S.C. Section 1212, make it a crime for any person knowingly and willfully to make to any department or agency of the United States any false, fictitious or fraudulent statements or representations as to any matter within its jurisdiction. Electronic submission of Sundry Notices through this system satisfies regulations requiring a submission of Form 3160-5 or a Sundry Notice.

Operator Electronic Signature: LISA TRASCHERName: EOG RESOURCES INCORPORATEDTitle: Regulatory SpecialistStreet Address: 5509 Champions DriveCity: MidlandState: TXPhone: (432) 247-6331Email address: lisa_trascher@eogresources.com

Field Representative

Representative Name: Street Address: City: State: Phone: Email address:

BLM Point of Contact

BLM POC Name: CHRISTOPHER WALLS BLM POC Phone: 5752342234 Disposition: Approved Signature: Chris Walls

BLM POC Title: Petroleum Engineer BLM POC Email Address: cwalls@blm.gov Disposition Date: 10/05/2021

Zip:

Signed on: JUN 16, 2021 07:13 AM

Received by OFF 2/9/20121 Zista: 27 AM Office	State of New Mexico	Page 95 of 114 Form C-103 Revised July 18, 2013
<u>District I</u> – (575) 393-6161 1625 N. French Dr., Hobbs, NM 88240 <u>District II</u> – (575) 748-1283 811 S. First St., Artesia, NM 88210 <u>District III</u> – (505) 334-6178 1000 Rio Brazos Rd., Aztec, NM 87410 <u>District IV</u> – (505) 476-3460 1220 S. St. Francis Dr., Santa Fe, NM	Energy, Minerals and Natural Resources OIL CONSERVATION DIVISION 1220 South St. Francis Dr. Santa Fe, NM 87505	WELL API NO. 30-025-46687 5. Indicate Type of Lease STATE FEE 6. State Oil & Gas Lease No.
87505	AND DEPONTS ON WELLS	NA
(DO NOT USE THIS FORM FOR PROPOSALS DIFFERENT RESERVOIR. USE "APPLICATIO PROPOSALS.)	AND REPORTS ON WELLS TO DRILL OR TO DEEPEN OR PLUG BACK TO A ON FOR PERMIT" (FORM C-101) FOR SUCH Well	 7. Lease Name or Unit Agreement Name Lakewood 28 Fed Com 8. Well Number 712H
2. Name of Operator EOG Resource	ces, Inc.	9. OGRID Number 7377
3. Address of Operator	· · · ·	10. Pool name or Wildcat
P.O. Box 2267, Midland, TX 7	9702	Bobcat Draw; Upper Wolfcamp
4. Well Location Unit Letter N : 20	0feet from theSouthline and	1452 feet from the West line
Section 28	Township 25S Range 34E	NMPM Lea County
11	. Elevation (Show whether DR, RKB, RT, GR, etc	.)

12. Check Appropriate Box to Indicate Nature of Notice, Report or Other Data

NOTICE OF INTENTION TO:	SUBSEQUENT REPORT OF:
PERFORM REMEDIAL WORK D PLUG AND ABANDON	REMEDIAL WORK ALTERING CASING
TEMPORARILY ABANDON CHANGE PLANS	COMMENCE DRILLING OPNS. P AND A
PULL OR ALTER CASING DULTIPLE COMPL	CASING/CEMENT JOB
DOWNHOLE COMMINGLE	
CLOSED-LOOP SYSTEM	
OTHER:	OTHER:

 Describe proposed or completed operations. (Clearly state all pertinent details, and give pertinent dates, including estimated date of starting any proposed work). SEE RULE 19.15.7.14 NMAC. For Multiple Completions: Attach wellbore diagram of proposed completion or recompletion.

EOG Resources, Inc. respectfully requests to update the spacing unit to 640 acres, as seen on the plat attached for well, Lakewood 28 Fed Com 712H. Please see attached approval from BLM.

Spud Date:	Rig Release Date:	
I hereby certify that the information above is true and co	omplete to the best of my knowledge and belief.	
SIGNATURE_Lisa Trascher	TITLE Regulatory Specialist	
Type or print name Lisa Trascher For State Use Only	E-mail address: lisa_trascher@eogresources.com	PHONE: 432-347-6331
APPROVED BY: Conditions of Approval (if any):	_TITLE	_DATE

District I 1625 N. French Dr., Hobbs, NM 88240 Phone: (575) 393-6161 Fax: (575) 393-0720 District III 811 S. First St., Artesia, NM 88210 Phone: (575) 748-1283 Fax: (575) 748-9720 District III 1000 Rio Brazos Road, Aztec, NM 87410 Phone: (505) 334-6178 Fax: (505) 334-6170 District IV 1220 S. St. Francis Dr., Santa Fe, NM 87505 Phone: (505) 476-3460 Fax: (505) 476-3462

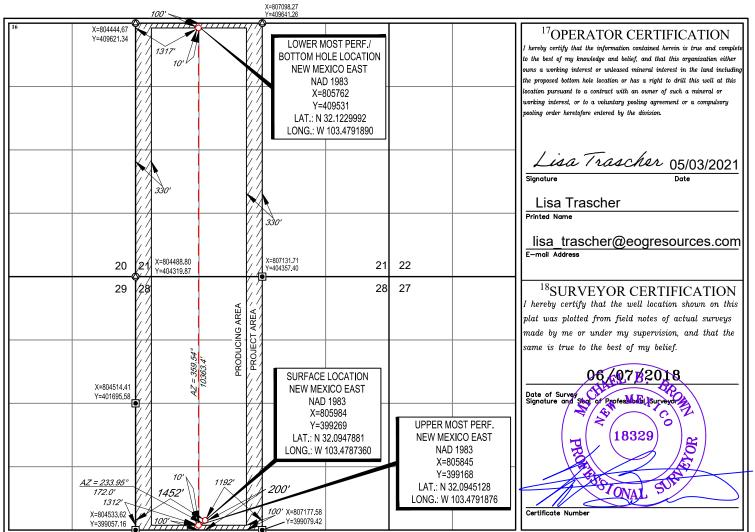
State of New Mexico Energy, Minerals & Natural Resources Department OIL CONSERVATION DIVISION 1220 South St. Francis Dr. Santa Fe, NM 87505

FORM C-102 Revised August 1, 2011 Submit one copy to appropriate District Office

AMENDED REPORT

WELL LOCATION AND ACREAGE DEDICATION PLAT ¹API Number ²Pool Code ³Pool Name 30-025-46687 98094 Bobcat Draw; Upper Wolfcamp Well Number ⁴Property Code Property Name LAKEWOOD 28 FED COM #712H 326767 ⁸Operator Name ⁷OGRID No. ⁹Elevation EOG RESOURCES, INC. 3316 7377 ¹⁰Surface Location UL or lot no. Feet from the North/South line Feet from the East/West line County Townshin Lot Idn Section Range 34-E 200' SOUTH 1452' Ν 28 25-S WEST LEA ¹¹Bottom Hole Location If Different From Surface UL or lot no. Lot Idn Feet from the North/South line Feet from the East/West line County Section Township Range 100' 1317' D 21 25-S34-ENORTH WEST LEA ²Dedicated Acres ³Joint or Infill ⁴Consolidation Code ⁵Order No. 640.00

No allowable will be assigned to this completion until all interests have been consolidated or a non-standard unit has been approved by the division.



Released to Imaging: 10/13/2021 3:06:23 PM SISURVEYLEOG_MIDLANDILAKEWOOD_28_FED_COM/FINAL_PRODUCTSILO_LAKEWOOD_28_FED_COM_712H_REV2.DWG 11/15/2018 3:24:12 PM kanth

Received by UCD: \$79/2021 7:52:27 AM U.S. Department of the Interior BUREAU OF LAND MANAGEMENT	Sundry Print	
Well Name: LAKEWOOD 28 FED COM	Well Location: T25S / R34E / SEC 28 / SESW / 32.0947881 / -103.478736	County or Parish/State: LEA / NM
Well Number: 712H	Type of Well: OIL WELL	Allottee or Tribe Name:
Lease Number: NMNM94115	Unit or CA Name:	Unit or CA Number:
US Well Number: 300254668700X1	Well Status: Approved Application for Permit to Drill	Operator: EOG RESOURCES INCORPORATED

Notice of Intent

Sundry ID: 2503646

Type of Submission: Notice of Intent

Date Sundry Submitted: 06/16/2021

Date proposed operation will begin: 06/15/2021

Type of Action: Other Time Sundry Submitted: 07:17

Procedure Description: Please update the spacing unit to be 640 acres, as seen in the plat attached for well, Lakewood 28 Fed Com 712H.

Surface Disturbance

Is any additional surface disturbance proposed?: No

NOI Attachments

Procedure Description

712_Updated_20210616071611.pdf

Received by OCD: 2/9/2021 7:52:27 AM Well Name: LAKEWOOD 28 FED COM	Well Location: T25S / R34E / SEC 28 / SESW / 32.0947881 / -103.478736	County or Parish/State: LEA/
Well Number: 712H	Type of Well: OIL WELL	Allottee or Tribe Name:
Lease Number: NMNM94115	Unit or CA Name:	Unit or CA Number:
US Well Number: 300254668700X1	Well Status: Approved Application for Permit to Drill	Operator: EOG RESOURCES INCORPORATED

Operator Certification

I certify that the foregoing is true and correct. Title 18 U.S.C. Section 1001 and Title 43 U.S.C. Section 1212, make it a crime for any person knowingly and willfully to make to any department or agency of the United States any false, fictitious or fraudulent statements or representations as to any matter within its jurisdiction. Electronic submission of Sundry Notices through this system satisfies regulations requiring a submission of Form 3160-5 or a Sundry Notice.

 Operator Electronic Signature: LISA TRASCHER

 Name: EOG RESOURCES INCORPORATED

 Title: Regulatory Specialist

 Street Address: 5509 Champions Drive

 City: Midland
 State: TX

 Phone: (432) 247-6331

 Email address: lisa_trascher@eogresources.com

Field Representative

Representative Name: Street Address: City: State: Phone: Email address:

BLM Point of Contact

BLM POC Name: CHRISTOPHER WALLS BLM POC Phone: 5752342234 Disposition: Approved Signature: Chris Walls

BLM POC Title: Petroleum Engineer BLM POC Email Address: cwalls@blm.gov Disposition Date: 10/05/2021

Zip:

Signed on: JUN 16, 2021 07:16 AM

From:	Lisa Trascher
To:	McClure, Dean, EMNRD
Subject:	[EXTERNAL] RE: surface commingling application PLC-737
Date:	Wednesday, October 6, 2021 9:23:42 AM
Attachments:	<u>C103 704H 54365.pdf</u>
	C103 712H 54362.pdf

CAUTION: This email originated outside of our organization. Exercise caution prior to clicking on links or opening attachments.

Mr. McClure,

Please see the attached. Yesterday I received BLM approval on the spacing unit correction, today I submitted it to the NMOCD under action ID 54365 and 54362. The attachments for those action ids are attached.

Thank you,

Lisa Trascher Regulatory Specialist



5509 Champions Drive | Midland, TX 79706 Building 1, Room 3003 Direct Line (432) 247-6331 Cell Phone (432) 241-1259 Lisa_trascher@eogresources.com

From: McClure, Dean, EMNRD <Dean.McClure@state.nm.us>
Sent: Friday, October 1, 2021 7:52 AM
To: Lisa Trascher <Lisa_Trascher@eogresources.com>
Subject: FW: surface commingling application PLC-737

CAUTION: This email originated from outside of the organization. Do not click links or open attachments unless you recognize the sender and know the content is safe.

Ms. Trascher,

Please provide an update regarding the spacing unit correction for Lakewood 28 Federal Com #704H (30-025-46825).

Dean McClure Petroleum Engineer, Oil Conservation Division New Mexico Energy, Minerals and Natural Resources Department (505) 469-8211

From: Lisa Trascher <Lisa_Trascher@eogresources.com>
Sent: Monday, May 3, 2021 12:48 PM
To: McClure, Dean, EMNRD <Dean.McClure@state.nm.us>
Subject: [EXT] RE: surface commingling application PLC-737

Mr. McClure,

The new notices are being mailed out today as well as the notices for the Frazier application, PLC-738.

As for the 704H and 712H, we are in the process of updating the APDs to reflect the spacing units in those C102s. Tomorrow when Star is in, who submits the sundries, I will ask her what the status of these are, or if they are some of the wells where we have to receive verbal approval for now, due to the system problems.

Thank you,

Lisa Trascher

Regulatory Specialist

eog resources

5509 Champions Drive | Midland, TX 79706 Building 1, Room 3003 Direct Line (432) 247-6331 Cell Phone (432) 241-1259 Lisa trascher@eogresources.com

From: McClure, Dean, EMNRD <<u>Dean.McClure@state.nm.us</u>>
Sent: Monday, May 3, 2021 1:08 PM
To: Lisa Trascher <<u>Lisa_Trascher@eogresources.com</u>>
Subject: RE: surface commingling application PLC-737

CAUTION: This email originated from outside of the organization. Do not click links or open attachments unless you recognize the sender and know the content is safe.

Ms. Trascher,

When were the new notices referenced below mailed out?

Regarding 704H and 712H, is EOG in the process of updating the APDs to reflect the spacing units within the C-102s you included below? If so, what is the status of that process?

Dean McClure Petroleum Engineer, Oil Conservation Division New Mexico Energy, Minerals and Natural Resources Department (505) 469-8211

From: Lisa Trascher <Lisa_Trascher@eogresources.com>
Sent: Monday, May 3, 2021 8:06 AM
To: McClure, Dean, EMNRD <Dean.McClure@state.nm.us>
Subject: [EXT] RE: surface commingling application PLC-737

Mr. McClure,

The attached have been submitted to change the pool code, they are filed under action Id 26550.

Thank you

Lisa Trascher

Regulatory Specialist

Decog resources 5509 Champions Drive | Midland, TX 79706 Building 1, Room 3003 Direct Line (432) 247-6331 Cell Phone (432) 241-1259 Lisa_trascher@eogresources.com

From: Lisa Trascher
Sent: Monday, May 3, 2021 8:34 AM
To: 'McClure, Dean, EMNRD' <<u>Dean.McClure@state.nm.us</u>>
Subject: RE: surface commingling application PLC-737

Mr. McClure,

Please see the updated C102s for the 712H and 704H.

As for the pool code change, I have reached out to Paul to confirm that 96661 is the correct pool code and will then send in a sundry to change the pool code.

As for the certified mail, please see the updated tracking information:

CEP Minerals, LLC	7019 1640 0001 1667 6515
Crown Oil Partners, LP	7019 1640 0001 1667 6522
Crown Oil Partners IV Management, LP	7019 1640 0001 1667 6539
Collins & Jones Investments, LLC	7019 1640 0001 1667 6546
Crown Ventures III, LLC	7019 1640 0001 1667 6553

As soon as I hear back from Paul I will send you the submitted sundry, and updated plat, due to the amount of time it takes to get sundries approved.

Thank you,

Lisa Trascher Regulatory Specialist



5509 Champions Drive | Midland, TX 79706 Building 1, Room 3003 Direct Line (432) 247-6331 Cell Phone (432) 241-1259 Lisa_trascher@eogresources.com

From: McClure, Dean, EMNRD <<u>Dean.McClure@state.nm.us</u>>
Sent: Monday, April 26, 2021 4:10 PM
To: Lisa Trascher <<u>Lisa_Trascher@eogresources.com</u>>
Subject: surface commingling application PLC-737

CAUTION: This email originated from outside of the organization. Do not click links or open attachments unless you recognize the sender and know the content is safe.

Ms. Trascher,

I am reviewing surface commingling application PLC-737 which involves the Lakewood 28 Fed Com Central Tank Battery operated by EOG Resources, Inc. (7377).

Please confirm the spacing unit for the following 2 wells; the C-102s reflect the entirety of sec 21 & 28 while the rest of the wells and the CAs are E/2 or W/2:

30-025-46687	Lakewood 28 Federal Com #712H	N-28-25S-34E	98094
30-025-46825	Lakewood 28 Federal Com #704H	P-28-25S-34E	98094

Please submit an approved sundry and C-102 changing the pool for the following well from 97369 to 96661:**30-025-47120**Lakewood 28 Federal Com #306HM-28-25S-34E97369

Please confirm that notice of this application was received by the following persons:

2/16/2021	CEP Minerals, LLC	7019 1640 0001 1667 4740	In-Transit
2/16/2021	Crown Oil Partners, LP	7019 1640 0001 1667 4764	In-Transit
2/16/2021	Crown Oil Partners IV Management, LP	7019 1640 0001 1667 4825	In-Transit
2/16/2021	Collins & Jones Investments, LLC	7019 1640 0001 1667 4832	In-Transit
2/16/2021	Crown Ventures III, LLC	7019 1640 0001 1667 4849	In-Transit

Dean McClure

Petroleum Engineer, Oil Conservation Division New Mexico Energy, Minerals and Natural Resources Department (505) 469-8211

From:	Engineer, OCD, EMNRD
То:	Lisa Trascher
Cc:	<u>McClure, Dean, EMNRD; Kautz, Paul, EMNRD; Hawkins, James , EMNRD; Powell, Brandon, EMNRD;</u> lisa@rwbyram.com; Glover, James; <u>Paradis, Kyle O; Walls, Christopher</u>
Subject:	Approved Administrative Order PLC-737
Date:	Thursday, October 7, 2021 5:43:57 PM
Attachments:	PLC737 Order.pdf

NMOCD has issued Administrative Order PLC-737 which authorizes EOG Resources, Inc. (7377) to surface commingle or off-lease measure, as applicable, the following wells:

Well API	Well Name	Location (NMPM)	Pool Code
30-025-46687	Lakewood 28 Federal Com #712H	N-28-25S-34E	98094
30-025-46850	Lakewood 28 Federal Com #705H	O-28-25S-34E	98094
30-025-46848	Lakewood 28 Federal Com #702H	P-08-25S-34E	98094
30-025-47078	Lakewood 28 Federal Com #302H	P-28-25S-34E	96661
30-025-46652	Lakewood 28 Federal Com #713H	M-28-25S-34E	98094
30-025-46853	Lakewood 28 Federal Com #708H	N-28-25S-34E	98094
30-025-46911	Lakewood 28 Federal Com #304H	N-28-25S-34E	96661
30-025-46854	Lakewood 28 Federal Com #709H	N-28-25S-34E	98094
30-025-46851	Lakewood 28 Federal Com #706H	O-28-25S-34E	98094
30-025-46651	Lakewood 28 Federal Com #711H	N-28-25S-34E	98094
30-025-46846	Lakewood 28 Federal Com #305H	N-28-25S-34E	96661
30-025-46849	Lakewood 28 Federal Com #703H	P-28-25S-34E	98094
30-025-46847	Lakewood 28 Federal Com #701H	P-28-25S-34E	98094
30-025-46824	Lakewood 28 Federal Com #303H	O-28-25S-34E	96661
30-025-46650	Lakewood 28 Federal Com #710H	N-28-25S-34E	98094
30-025-47120	Lakewood 28 Federal Com #306H	M-28-25S-34E	96661
30-025-46845	Lakewood 28 Federal Com #301H	P-28-25S-34E	96661
30-025-46653	Lakewood 28 Federal Com #715H	M-28-25S-34E	98094
30-025-46855	Lakewood 28 Federal Com #714H	M-28-25S-34E	98094
30-025-46852	Lakewood 28 Federal Com #707H	O-28-25S-34E	98094
30-025-46825	Lakewood 28 Federal Com #704H	P-28-25S-34E	98094

The administrative order is attached to this email and can also be found online at OCD Imaging.

Please review the content of the order to ensure you are familiar with the authorities granted and any conditions of approval. If you have any questions regarding this matter, please contact me.

Dean McClure Petroleum Engineer, Oil Conservation Division New Mexico Energy, Minerals and Natural Resources Department (505) 469-8211

From:	Lisa Trascher
To:	McClure, Dean, EMNRD
Subject:	[EXT] RE: surface commingling application PLC-737
Date:	Monday, May 3, 2021 8:09:55 AM
Attachments:	image001.gif
	<u>306H.pdf</u>
	C103 306H.pdf

Mr. McClure,

The attached have been submitted to change the pool code, they are filed under action Id 26550.

Thank you

Lisa Trascher

Regulatory Specialist



5509 Champions Drive | Midland, TX 79706 Building 1, Room 3003 Direct Line (432) 247-6331 Cell Phone (432) 241-1259 Lisa_trascher@eogresources.com

From: Lisa Trascher
Sent: Monday, May 3, 2021 8:34 AM
To: 'McClure, Dean, EMNRD' <Dean.McClure@state.nm.us>
Subject: RE: surface commingling application PLC-737

Mr. McClure,

Please see the updated C102s for the 712H and 704H.

As for the pool code change, I have reached out to Paul to confirm that 96661 is the correct pool code and will then send in a sundry to change the pool code.

As for the certified mail, please see the updated tracking information:

CEP Minerals, LLC	7019 1640 0001 1667 6515
Crown Oil Partners, LP	7019 1640 0001 1667 6522
Crown Oil Partners IV Management, LP	7019 1640 0001 1667 6539
Collins & Jones Investments, LLC	7019 1640 0001 1667 6546
Crown Ventures III, LLC	7019 1640 0001 1667 6553

As soon as I hear back from Paul I will send you the submitted sundry, and updated plat, due to the amount of time it takes to get sundries approved.

Thank you,

Lisa Trascher Regulatory Specialist ?

5509 Champions Drive | Midland, TX 79706 Building 1, Room 3003 Direct Line (432) 247-6331 Cell Phone (432) 241-1259 Lisa trascher@eogresources.com

From: McClure, Dean, EMNRD <<u>Dean.McClure@state.nm.us</u>>
Sent: Monday, April 26, 2021 4:10 PM
To: Lisa Trascher <<u>Lisa_Trascher@eogresources.com</u>>
Subject: surface commingling application PLC-737

CAUTION: This email originated from outside of the organization. Do not click links or open attachments unless you recognize the sender and know the content is safe.

Ms. Trascher,

I am reviewing surface commingling application PLC-737 which involves the Lakewood 28 Fed Com Central Tank Battery operated by EOG Resources, Inc. (7377).

Please confirm the spacing unit for the following 2 wells; the C-102s reflect the entirety of sec 21 & 28 while the rest of the wells and the CAs are E/2 or W/2:

30-025-46687	Lakewood 28 Federal Com #712H	N-28-25S-34E	98094
30-025-46825	Lakewood 28 Federal Com #704H	P-28-25S-34E	98094

Please submit an approved sundry and C-102 changing the pool for the following well from 97369 to 96661:**30-025-47120**Lakewood 28 Federal Com #306HM-28-25S-34E97369

Please confirm that notice of this application was received by the following persons:

2/16/2021	CEP Minerals, LLC	7019 1640 0001 1667 4740	In-Transit
2/16/2021	Crown Oil Partners, LP	7019 1640 0001 1667 4764	In-Transit
2/16/2021	Crown Oil Partners IV Management, LP	7019 1640 0001 1667 4825	In-Transit
2/16/2021	Collins & Jones Investments, LLC	7019 1640 0001 1667 4832	In-Transit
2/16/2021	Crown Ventures III, LLC	7019 1640 0001 1667 4849	In-Transit

Dean McClure Petroleum Engineer, Oil Conservation Division New Mexico Energy, Minerals and Natural Resources Department (505) 469-8211

Received by OFP: 269/2021 Bista:27 A	M State of New Mexico	Page 106 of 114 Form C-103
<u>District I</u> – (575) 393-6161 1625 N. French Dr., Hobbs, NM 88240	Energy, Minerals and Natural Resources	Revised July 18, 2013 WELL API NO. 30-025-47120
<u>District II</u> – (575) 748-1283 811 S. First St., Artesia, NM 88210	OIL CONSERVATION DIVISION	
District III - (505) 334-6178	1220 South St. Francis Dr.	5. Indicate Type of Lease
1000 Rio Brazos Rd., Aztec, NM 87410 District IV – (505) 476-3460	Santa Fe, NM 87505	6. State Oil & Gas Lease No.
1220 S. St. Francis Dr., Santa Fe, NM		NA
87505 SUNDRY NOTI	CES AND REPORTS ON WELLS	7. Lease Name or Unit Agreement Name
(DO NOT USE THIS FORM FOR PROPOSILITY OF THE DIFFERENT RESERVOIR. USE "APPLIC	SALS TO DRILL OR TO DEEPEN OR PLUG BACK TO A CATION FOR PERMIT" (FORM C-101) FOR SUCH	Lakewood 28 Fed Com
PROPOSALS.) 1. Type of Well: Oil Well	Gas Well 🗍 Other	8. Well Number 306H
2. Name of Operator EOG Resou		9. OGRID Number
		7377
3. Address of Operator		10. Pool name or Wildcat Hardin Tank; Bone Spring
P.O. Box 2267, 1 4. Well Location	Midland, TX 79702	The one of the spring
Unit Letter M :	260 feet from the South line and	926 feet from the West line
Section 28	Township 25S Range 34E	NMPM Lea County
Section	11. Elevation (Show whether DR, RKB, RT, GR, etc.	Thin in County
	3319	
NOTICE OF IN PERFORM REMEDIAL WORK TEMPORARILY ABANDON PULL OR ALTER CASING DOWNHOLE COMMINGLE CLOSED-LOOP SYSTEM OTHER: Updated Pool Code 13. Describe proposed or composed or composed completion or recomposed completion or recompletion or recompleted by the second	PLUG AND ABANDON REMEDIAL WO CHANGE PLANS COMMENCE DI MULTIPLE COMPL CASING/CEME Image: State all pertinent details, a strk). SEE RULE 19.15.7.14 NMAC. For Multiple Completion. OG") respectfully request to update the pool coordinates the pool coordinates of t	BSEQUENT REPORT OF: PRK ALTERING CASING RILLING OPNS. P AND A NT JOB P AND A
Spud Date:	Rig Release Date:	
I hereby certify that the information	above is true and complete to the best of my knowled	lge and belief.
SIGNATURE Lisa Trasch	TITLE Regulatory Specialis	.tDATE
Type or print name <u>Lisa Trascher</u> <u>For State Use Only</u>	E-mail address: lisa_trascher@u	eogresources.com PHONE: <u>432-347-6331</u>
APPROVED BY: Conditions of Approval (if any):	TITLE	DATE

•

State of New Mexico Energy, Minerals and Natural Resources Department

Notice

Order: PLC-737

Operator: EOG Resources, Inc. (7377)

Publication Date:

Date Sent:

Noticed Persons

Date	Person	Certified Tracking Number	Status
2/16/2021	CEP Minerals, LLC	7019 1640 0001 1667 4740	In-Transit
2/16/2021	Crown Oil Partners, LP	7019 1640 0001 1667 4764	In-Transit
2/16/2021	Crown Oil Partners IV Management, LP	7019 1640 0001 1667 4825	In-Transit
2/16/2021	Collins & Jones Investments, LLC	7019 1640 0001 1667 4832	In-Transit
2/16/2021	Crown Ventures III, LLC	7019 1640 0001 1667 4849	In-Transit
2/16/2021	Commissioner of Public Lands	7019 1640 0001 1667 4726	Delivered
	Bureau of Land Management	Online	
2/24/2021	Crown Oil Partners IV	7019 1640 0001 1667 4733	Delivered
2/17/2021	Zunis Energy, LLC	7019 1640 0001 1667 4757	Delivered
3/1/2021	Gerard G. Vavrek	7019 1640 0001 1667 4771	Delivered
2/22/2021	Post Oak Crown IV-B, LLC	7019 1640 0001 1667 4788	Delivered
2/22/2021	Russell T. Rudy Energy, LLC	7019 1640 0001 1667 4795	Delivered
2/22/2021	Post Oak Crown IV, LLC	7019 1640 0001 1667 4801	Delivered
2/13/2021	MCT Energy, Ltd.	7019 1640 0001 1667 4818	Delivered
2/19/2021	Jesse A. Faught, Jr.	7019 1640 0001 1667 4856	Delivered
2/18/2021	H. Jason Wacker	7019 1640 0001 1667 4863	Delivered
2/19/2021	David W. Cromwell	7019 1640 0001 1667 4870	Delivered
	Notice Sent on 05/03/20	21	
5/6/2021	CEP Minerals, LLC	7019 1640 0001 1667 6515	Delivered
5/6/2021	Crown Oil Partners, LP	7019 1640 0001 1667 6522	Delivered
5/6/2021	Crown Oil Partners IV Management, LP	7019 1640 0001 1667 6539	Delivered
5/6/2021	Collins & Jones Investments, LLC	7019 1640 0001 1667 6546	Delivered
5/6/2021	Crown Ventures III, LLC	7019 1640 0001 1667 6553	Delivered

STATE OF NEW MEXICO ENERGY, MINERALS AND NATURAL RESOURCES DEPARTMENT OIL CONSERVATION DIVISION

APPLICATION FOR SURFACE COMMINGLING SUBMITTED BY EOG RESOURCES, INC.

ORDER NO. PLC-737

<u>ORDER</u>

The Director of the New Mexico Oil Conservation Division ("OCD"), having considered the application and the recommendation of the OCD Engineering Bureau, issues the following Order.

FINDINGS OF FACT

- 1. EOG Resources, Inc. ("Applicant") submitted a complete application to surface commingle the oil and gas production from the pools, leases, and wells identified in Exhibit A ("Application").
- 2. Applicant proposed a method to allocate the oil and gas production to the pools, leases, and wells to be commingled.
- 3. To the extent that ownership is identical, Applicant submitted a certification by a licensed attorney or qualified petroleum landman that the ownership in the pools, leases, and wells to be commingled is identical as defined in 19.15.12.7.B. NMAC.
- 4. To the extent that ownership is diverse, Applicant provided notice of the Application to all persons owning an interest in the oil and gas production to be commingled, including the owners of royalty and overriding royalty interests, regardless of whether they have a right or option to take their interests in kind, and those persons either submitted a written waiver or did not file an objection to the Application.
- 5. Applicant provided notice of the Application to the Bureau of Land Management ("BLM") or New Mexico State Land Office ("NMSLO"), as applicable.
- 6. Applicant certified the commingling of oil and gas production from the pools, leases, and wells will not in reasonable probability reduce the value of the oil and gas production to less than if it had remained segregated.
- 7. Applicant in the notice for the Application stated that it sought authorization to add additional pools, leases, and wells and identified the parameters to make such additions.
- 8. Applicant stated that it sought authorization to surface commingle and off-lease measure, as applicable, oil and gas production from wells which have not yet been approved to be drilled, but will produce from a pool and lease identified in Exhibit A.
- 9. Applicant submitted or intends to submit one or more proposed communitization agreement(s) ("Proposed Agreement(s)") to the BLM or NMSLO, as applicable, identifying

Order No. PLC-737

the acreage of each lease to be consolidated into a single pooled area ("Pooled Area"), as described in Exhibit B.

CONCLUSIONS OF LAW

- 10. OCD has jurisdiction to issue this Order pursuant to the Oil and Gas Act, NMSA 1978, §§ 70-2-6, 70-2-11, 70-2-12, 70-2-16, and 70-2-17, 19.15.12. NMAC, and 19.15.23. NMAC.
- 11. Applicant satisfied the notice requirements for the Application in accordance with 19.15.12.10.A.(2) NMAC, 19.15.12.10.C.(4)(c) NMAC, and 19.15.12.10.C.(4)(e) NMAC, as applicable.
- 12. Applicant satisfied the notice requirements for the Application in accordance with 19.15.23.9.A.(5) NMAC and 19.15.23.9.A.(6) NMAC, as applicable.
- 13. Applicant's proposed method of allocation, as modified herein, complies with 19.15.12.10.B.(1) NMAC or 19.15.12.10.C.(1) NMAC, as applicable.
- 14. Commingling of oil and gas production from state, federal, or tribal leases shall not commence until approved by the BLM or NMSLO, as applicable, in accordance with 19.15.12.10.B.(3) NMAC and 19.15.12.10.C.(4)(h) NMAC.
- 15. Applicant satisfied the notice requirements for the subsequent addition of pools, leases, and wells in the notice for the Application, in accordance with 19.15.12.10.C.(4)(g) NMAC. Subsequent additions of pools, leases, and wells within Applicant's defined parameters, as modified herein, will not, in reasonable probability, reduce the commingled production's value or otherwise adversely affect the interest owners in the production to be added.
- 16. By granting the Application with the conditions specified below, this Order prevents waste and protects correlative rights, public health, and the environment.

<u>ORDER</u>

1. Applicant is authorized to surface commingle oil and gas production from the pools, leases, and wells identified in Exhibit A.

Applicant is authorized to store and measure oil and gas production off-lease from the pools, leases, and wells identified in Exhibit A at a central tank battery described in Exhibit A.

Applicant is authorized to surface commingle oil and gas production from wells not included in Exhibit A but that produce from a pool and lease identified in Exhibit A.

Applicant is authorized to store and measure oil and gas production off-lease from wells not included in Exhibit A but that produce from a pool and lease identified in Exhibit A at a central tank battery described in Exhibit A.

2. For each Pooled Area described in Exhibit B, Applicant shall submit a Proposed Agreement to the BLM or NMSLO, as applicable, prior to commencing oil and gas production. If Applicant fails to submit the Proposed Agreement, this Order shall terminate on the following day.

Order No. PLC-737

No later than sixty (60) days after the BLM or NMSLO approves or denies a Proposed Agreement, Applicant shall submit Form C-103 to OCD with a copy of the decision and a description of the approved lands, as applicable. If Applicant withdraws or the BLM or NMSLO denies a Proposed Agreement, this Order shall terminate on the date of such action, and Applicant shall cease commingling the production from the Pooled Area. If the BLM or NMSLO approves but modifies the Proposed Agreement(s), Applicant shall comply with the approved Agreement(s), and no later than sixty (60) days after such decision, Applicant shall submit a new surface commingle application to OCD to conform this Order with the approved Agreement(s). If OCD denies the new surface commingle application, this Order shall terminate on the date of such action.

Applicant shall allocate the oil and gas production to each lease within a Pooled Area in proportion to the acreage that each lease bears to the entire acreage of the Pooled Area described in Exhibit B until the Proposed Agreement which includes the Pooled Area is approved. After the Proposed Agreement is approved, the oil and gas production from the Pooled Area shall be allocated as required by the BLM's or NMSLO's, as applicable, approval of the Agreement, including any production that had been allocated previously in accordance with this Order.

- 3. The allocation of oil and gas production to wells not included in Exhibit A but that produce from a pool and lease identified in Exhibit A shall be determined in the same manner as to wells identified in Exhibit A that produce from that pool and lease, provided that if more than one allocation method is being used or if there are no wells identified in Exhibit A that produce from the pool and lease, then allocation of oil and gas production to each well not included in Exhibit A shall be determined by OCD prior to commingling production from it with the production from another well.
- 4. The oil and gas production for each well identified in Exhibit A shall be separated and metered prior to commingling.
- 5. Applicant shall measure and market the commingled oil at a central tank battery described in Exhibit A in accordance with this Order and 19.15.18.15. NMAC or 19.15.23.8. NMAC.
- 6. Applicant shall measure and market the commingled gas at a well pad, central delivery point, central tank battery, or gas title transfer meter described in Exhibit A in accordance with this Order and 19.15.19.9. NMAC, provided however that if the gas is vented or flared, and regardless of the reason or authorization pursuant to 19.15.28.8.B. NMAC for such venting or flaring, Applicant shall measure or estimate the gas in accordance with 19.15.28.8.E. NMAC.
- 7. Applicant shall calibrate the meters used to measure or allocate oil and gas production in accordance with 19.15.12.10.C.(2) NMAC.
- 8. If the commingling of oil and gas production from any pool, lease, or well reduces the value of the commingled oil and gas production to less than if it had remained segregated, no later than sixty (60) days after the decrease in value has occurred Applicant shall submit a new

Order No. PLC-737

surface commingling application to OCD to amend this Order to remove the pool, lease, or well whose oil and gas production caused the decrease in value. If Applicant fails to submit a new application, this Order shall terminate on the following day, and if OCD denies the application, this Order shall terminate on the date of such action.

- 9. Applicant may submit an application to amend this Order to add pools, leases, and subsequently drilled wells with spacing units adjacent to or within the tracts commingled by this Order by submitting a Form C-107-B in accordance with 19.15.12.10.C.(4)(g) NMAC.
- 10. If a well is not included in Exhibit A but produces from a pool or lease identified in Exhibit A, then Applicant shall submit Forms C-102 and C-103 to the OCD Engineering Bureau after the well has been approved to be drilled and prior to off-lease measuring or commingling oil or gas production from it with the production from another well. The Form C-103 shall reference this Order and identify the well and proposed method to determine the allocation of oil and gas production to it.
- 11. Applicant shall not commence commingling oil or gas production from state, federal, or tribal leases until approved by the BLM or NMSLO, as applicable.
- 12. If OCD determines that Applicant has failed to comply with any provision of this Order, OCD may take any action authorized by the Oil and Gas Act or the New Mexico Administrative Code (NMAC).
- 13. OCD retains jurisdiction of this matter and reserves the right to modify or revoke this Order as it deems necessary.

STATE OF NEW MEXICO OIL CONSERVATION DIVISION

DIRECTOR

DATE: 10/07/2021

State of New Mexico Energy, Minerals and Natural Resources Department

Exhibit A

Order: PLC-737

Operator: EOG Resources, Inc. (7377)

Central Tank Battery: Lakewood 28 Fed Com Central Tank Battery

Central Tank Battery Location (NMPM): Units J K N O Sec 28, Township 25 South, Range 34 East

Gas Custody Transfer Meter Location (NMPM):

Pools

Pool Name	Pool Code
HARDIN TANK; BONE SPRING	96661
BOBCAT DRAW; UPPER WOLFCAMP	98094

Leases as defined in 19.15.12.7(C) NMAC				
Lease Location (NMPM)				
All minus NW/4 NW/4 and NE/4 NE/4	Sec 21-T25S-R34E			
NE/4 NE/4	Sec 21-T25S-R34E			
NW/4 NW/4	Sec 21-T25S-R34E			
All	Sec 28-T25S-R34E			
	Location (NMPM) All minus NW/4 NW/4 and NE/4 NE/4 NE/4 NE/4 NW/4 NW/4			

Wells

vvens				
Well API	Well Name	Location (NMPM)	Pool Code	Train
30-025-46687	Lakewood 28 Federal Com #712H	N-28-25S-34E	98094	
30-025-46850	Lakewood 28 Federal Com #705H	O-28-25S-34E	98094	
30-025-46848	Lakewood 28 Federal Com #702H	P-08-25S-34E	98094	
30-025-47078	Lakewood 28 Federal Com #302H	P-28-25S-34E	96661	
30-025-46652	Lakewood 28 Federal Com #713H	M-28-25S-34E	98094	
30-025-46853	Lakewood 28 Federal Com #708H	N-28-25S-34E	98094	
30-025-46911	Lakewood 28 Federal Com #304H	N-28-25S-34E	96661	
30-025-46854	Lakewood 28 Federal Com #709H	N-28-25S-34E	98094	
30-025-46851	Lakewood 28 Federal Com #706H	O-28-25S-34E	98094	
30-025-46651	Lakewood 28 Federal Com #711H	N-28-25S-34E	98094	
30-025-46846	Lakewood 28 Federal Com #305H	N-28-25S-34E	96661	
30-025-46849	Lakewood 28 Federal Com #703H	P-28-25S-34E	98094	
30-025-46847	Lakewood 28 Federal Com #701H	P-28-25S-34E	98094	
30-025-46824	Lakewood 28 Federal Com #303H	O-28-25S-34E	96661	
30-025-46650	Lakewood 28 Federal Com #710H	N-28-25S-34E	98094	
30-025-47120	Lakewood 28 Federal Com #306H	M-28-25S-34E	96661	
30-025-46845	Lakewood 28 Federal Com #301H	P-28-25S-34E	96661	
30-025-46653	Lakewood 28 Federal Com #715H	M-28-25S-34E	98094	
30-025-46855	Lakewood 28 Federal Com #714H	M-28-25S-34E	98094	
30-025-46852	Lakewood 28 Federal Com #707H	O-28-25S-34E	98094	
30-025-46825	Lakewood 28 Federal Com #704H	P-28-25S-34E	98094	

CA BS BLM

CA WC BLM

Energy, Minerals and Natural Resources Department **Exhibit B** Order: PLC-737 **Operator: EOG Resources, Inc. (7377) Pooled Areas** Location (NMPM) **Pooled Area Pooled Area ID** Acres E/2 Sec 21-T25S-R34E **CA BS BLM** 640 Α E/2 Sec 28-T25S-R34E E/2 Sec 21-T25S-R34E 640 **CA WC BLM** В

Sec 28-T25S-R34E Sec 21-T25S-R34E

Sec 28-T25S-R34E

Sec 21-T25S-R34E

Sec 28-T25S-R34E

640

640

С

D

E/2

W/2

W/2 W/2

W/2

State of New Mexico

Leases Comprising Pooled Areas

Lease	Location (NMPM)		Acres	Pooled Area ID
NMNM 94109	E/2 minus NE/4 NE/4	Sec 21-T25S-R34E	280	Α
NMNM 136222	NE/4 NE/4	Sec 21-T25S-R34E	40	Α
NMNM 94115	E/2	Sec 28-T25S-R34E	320	Α
NMNM 94109	E/2 minus NE/4 NE/4	Sec 21-T25S-R34E	280	В
NMNM 136222	NE/4 NE/4	Sec 21-T25S-R34E	40	В
NMNM 94115	E/2	Sec 28-T25S-R34E	320	В
NMNM 122625	NW/4 NW/4	Sec 21-T25S-R34E	40	С
NMNM 94109	W/2 minus NW/4 NW/4	Sec 21-T25S-R34E	280	С
NMNM 94115	W/2	Sec 28-T25S-R34E	320	С
NMNM 122625	NW/4 NW/4	Sec 21-T25S-R34E	40	D
NMNM 94109	W/2 minus NW/4 NW/4	Sec 21-T25S-R34E	280	D
NMNM 94115	W/2	Sec 28-T25S-R34E	320	D

District I 1625 N. French Dr., Hobbs, NM 88240 Phone:(575) 393-6161 Fax:(575) 393-0720 District II

811 S. First St., Artesia, NM 88210 Phone:(575) 748-1283 Fax:(575) 748-9720

District III

1000 Rio Brazos Rd., Aztec, NM 87410 Phone:(505) 334-6178 Fax:(505) 334-6170

District IV 1220 S. St Francis Dr., Santa Fe, NM 87505 Phone:(505) 476-3470 Fax:(505) 476-3462

State of New Mexico Energy, Minerals and Natural Resources Oil Conservation Division 1220 S. St Francis Dr. Santa Fe, NM 87505

CONDITIONS

Operator:	OGRID:	
EOG RESOURCES INC	7377	
P.O. Box 2267	Action Number:	
Midland, TX 79702	17479	
	Action Type:	
	[C-107] Surface Commingle or Off-Lease (C-107B)	

CONDITIONS

Created By	Condition	Condition Date
dmcclure	Please review the content of the order to ensure you are familiar with the authorities granted and any conditions of approval. If you have any questions regarding this matter, please contact me.	10/13/2021

CONDITIONS

Action 17479