# NSL

# Initial

# Application

RECEIVED: REVIEWER: pLEL2126532090 LRL 09/15/21

ABOVE THIS TABLE FOR OCD DIVISION USE ONLY



NEW MEXICO OIL CONS	ERVATION DIVISION
- Geological & Engine	
1220 South St. Francis Drive, S	anta Fe, NM 87505
ADMINISTRATIVE APPLIC	
THIS CHECKLIST IS MANDATORY FOR ALL ADMINISTRATIVE A REGULATIONS WHICH REQUIRE PROCESSING	
Applicant: Tap Rock Operating, LLC	OGRID Number: 372043
Well Name: Nailed It Fed Com #212H Well	API: 30-015-46854
Pool: Purple Sage; Wolfcamp	Pool Code: 98220
SUBMIT ACCURATE AND COMPLETE INFORMATION REINDICATED	
1) TYPE OF APPLICATION: Check those which apply for	or [A]
A. Location – Spacing Unit – Simultaneous Dedic	
■NSL NSP(project area)	NSP(proration unit)
D. Chook one only for [1] or [1]	
<ul><li>B. Check one only for [1] or [1]</li><li>[1] Commingling – Storage – Measurement</li></ul>	
	□ols □olm
[ II ] Injection - Disposal - Pressure Increase -	<del>_</del>
¯ ¯ ¯ ☐ WFX	□EOR □PPR
	FOR OCD ONLY
2) <b>NOTIFICATION REQUIRED TO:</b> Check those which a	pply. Notice Complete
A. Offset operators or lease holders	
<ul><li>B.  Royalty, overriding royalty owners, revenue</li><li>C.  Application requires published notice</li></ul>	Application
D. ☐ Notification and/or concurrent approval b	ov SLO
E. Notification and/or concurrent approval by	
F. Surface owner	,
G. For all of the above, proof of notification of	or publication is attached, and/or,
H. No notice required	
<ol> <li>CERTIFICATION: I hereby certify that the informatio administrative approval is accurate and complete</li> </ol>	
understand that <b>no action</b> will be taken on this ap	
notifications are submitted to the Division.	
Note: Statement must be completed by an individua	al with managerial and/or supervisory capacity.
, ,	
	9/9/21
Kaitlyn A. Luck	Date
Print or Type Name	
<del>- ·</del>	505-954-7286
10 10 00	Phone Number
ANN ALL	
	kaluck@hollandhart.com

e-mail Address

Signature



Kaitlyn A. Luck Phone (505) 954-7286 KALuck@hollandhart.com

September 9, 2021

#### **VIA ONLINE FILING**

Adrienne Sandoval, Director Oil Conservation Division New Mexico Department of Energy, Minerals and Natural Resources 1220 South Saint Francis Drive Santa Fe, New Mexico 87505

Re: Application of Tap Rock Operating, LLC, for administrative approval of an unorthodox well location for its Nailed It Fed Com #212H Well in the SW/4 of Section 25 and W/2 of Section 36, Township 26 South, Range 30 East, N.M.P.M., Eddy County, New Mexico.

Dear Ms. Sandoval:

Tap Rock Operating, LLC ("Tap Rock") (OGRID No. 372043) seeks administrative approval of an unorthodox well location for its **Nailed It Fed Com #212H Well** (API No. 30-015-46854) to be completed within the Purple Sage; Wolfcamp Pool (98220) underlying the SW/4 of Section 25 and W/2 of Section 36, Township 26 South, Range 30 East, N.M.P.M., Eddy County, New Mexico. The unorthodox location in this application encroaches on the state line of New Mexico and Texas.

This well is to be drilled at the following location:

- <u>Surface location</u>: 205 feet from the south line and 1,840 feet from the west line (Lot 3) of Section 36;
- <u>Bottom hole location</u>: 2,464 feet from the south line and 1,562 feet from the west line (Unit K) of Section 25;
- <u>First take point</u>: 100 feet from the south line and 1,562 feet from the west line (Lot 3) of Section 36;
- <u>Last take point</u>: 2,334 feet from the south line and 1,562 feet from the west line (Unit K) of Section 25.

Pursuant to Division Order R-14262, this acreage is governed by the Special Rules for the Purple Sage; Wolfcamp (Gas) Pool, which provide for wells in the Wolfcamp formation in Eddy

T 505.988.4421 F 505.983.6043 110 North Guadalupe, Suite 1, Santa Fe, NM 87501-1849 Mail to: P.O. Box 2208, Santa Fe, NM 87504-2208 www.hollandhart.com

Alaska Colorado Montana Nevada New Mexico

Utah
Washington, D.C.

County to be located no closer than 330 feet to the outer boundary of the spacing unit. The completed interval for the **Nailed It Fed Com #212H Well** will be unorthodox because it is closer than 330 feet to the southern boundary of the horizontal spacing unit. Approval of the unorthodox completed interval will allow Tap Rock to use its preferred well spacing plan for horizontal wells in this area and thereby prevent waste.

**Exhibit A** is a Well Location and Acreage Dedication Plat (Form C-102), which shows that the completed interval of the proposed **Nailed It Fed Com #212H Well** encroaches on the tracts to the south, in Texas.

**Exhibit B** is a land plat for Sections 25 and 36 that shows the proposed **Nailed It Fed Com #212H Well** in relation to the adjoining tracts to the south in Sections 2 and 3, Block 56, Township 1 North, Loving County, Texas.

Ownership is diverse between the subject spacing unit and the tracts to the south in Texas. **Exhibit** C is a list of the parties affected by the encroachment to the south together with the tracking information reflecting notice has been provided. Since this application involves an encroachment only on the state line of Texas, Tap Rock understands the Division does not require a 20-day waiting period for approval of the unorthodox location. However, a copy of this application with all attachments has been sent by certified mail to each of the following affected parties, as defined in the Division's Rules:

Type	Affected Party	Location	Date Sent
Operator	WPX Energy Permian, LLC 3500 One Williams Center Tulsa, OK 74172	N/2 Section 2, Blk. 56, Township 1 North (Loving County, Texas)	9/3/21
Operator	Anadarko E&P Onshore, LLC 5 Greenway Plaza, Suite 110 Houston, TX 77046	N/2 Section 3, Blk. 56, Township 1 North (Loving County, Texas)	9/3/21
Operator	SWEPI, LP P.O. Box 576 Houston, TX 77001	N/2 Section 3, Blk. 56, Township 1 North (Loving County, Texas)	9/3/21

**Exhibit D** is a statement from Tap Rock's petroleum engineer confirming that Tap Rock's requested unorthodox location is necessary to optimize well spacing, thereby preventing waste.

Your attention to this matter is appreciated.

Sincerely,

Kaitlyn A. Luck

ATTORNEY FOR TAP ROCK OPERATING, LLC

Section Township

Range

Lot Idn

County

### **EXHIBIT A**

Feet from the

East/West line

1625 N. French Dr., Hobbs, NM 88240 Phone: (575) 393-6161 Fax: (575) 393-0720 District II 811 S. First St., Artesia, NM 88210 Phone: (575) 748-1283 Fax: (575) 748-9720 1000 Rio Brazos Road, Aztec, NM 87410 Phone: (505) 334-6178 Fax: (505) 334-6170 1220 S. St. Francis Dr., Santa Fe, NM 87505

Phone: (505) 476-3460 Fax: (505) 476-3462

UL or lot no.

State of New Mexico Energy, Minerals & Natural Resources Department OIL CONSERVATION DIVISION 1220 South St. Francis Dr. Santa Fe, NM 87505

**FORM C-102** Revised August 1, 2011 Submit one copy to appropriate **District Office** 

AMENDED REPORT

#### WELL LOCATION AND ACREAGE DEDICATION PLAT

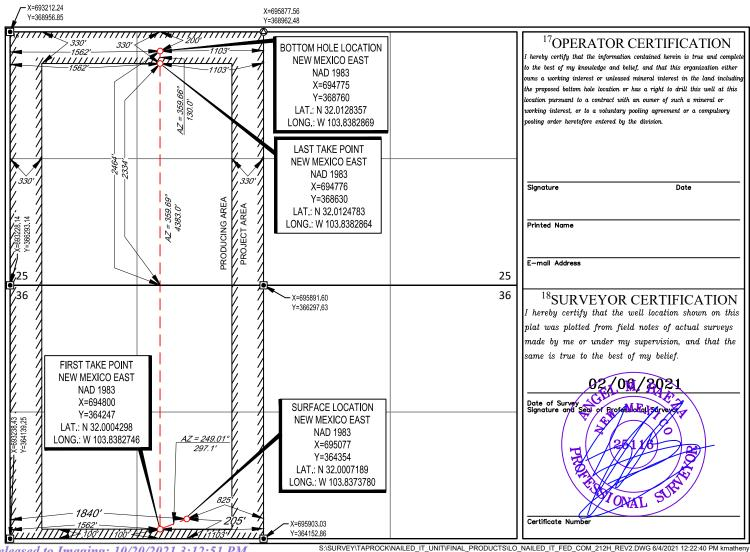
<sup>1</sup> API Numb	er	<sup>2</sup> Pool Code		<sup>3</sup> Pool Name	
<sup>4</sup> Property Code <sup>5</sup> Prope			operty Name		<sup>6</sup> Well Number
	NAILED IT FED COM 212H				212H
<sup>7</sup> OGRID No.		<sup>8</sup> O <sub>l</sub>	perator Name		<sup>9</sup> Elevation
372043 TAP ROCK OPERATING, LLC. 3018'					
<sup>10</sup> Surface Location					

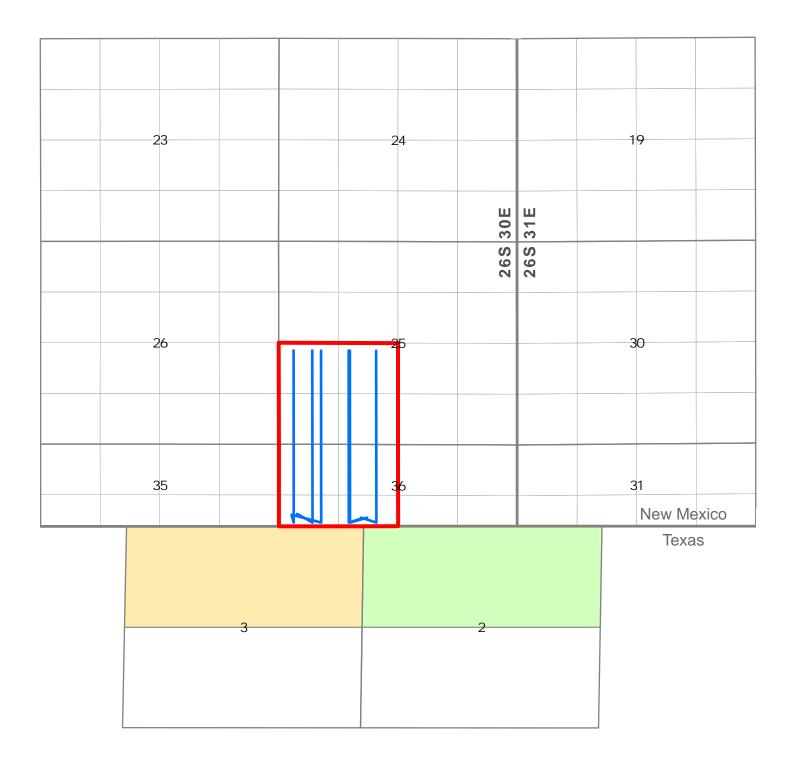
Feet from the

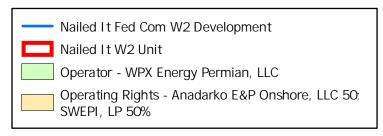
North/South line

	3	36	26-S	30-E	-	205'	SOUTH	1840'	WEST	EDDY
•	<sup>11</sup> Bottom Hole Location If Different From Surface									
	UL or lot no.	Section	Township	Range	Lot Idn	Feet from the	North/South line	Feet from the	East/West line	County
	K	25	26-S	30-E	_	2464'	SOUTH	1562'	WEST	EDDY
	<sup>12</sup> Dedicated Acres	<sup>13</sup> Joint or I	nfill <sup>14</sup> Co	nsolidation Co	de <sup>15</sup> Ord	er No.	-			

No allowable will be assigned to this completion until all interests have been consolidated or a non-standard unit has been approved by the division.







# **EXHIBIT B**

#### Nailed It Fed Com #202H, #211H, #212H, #215H, #222H, #231H NSL Notice List

N/2 Section 2, Blk. 56, Township 1 North (Loving County, Texas)

WPX Energy Permian, LLC 3500 One Williams Center Tulsa, OK 74172

N/2 Section 3, Blk. 56, Township 1 North (Loving County, Texas)

Anadarko E&P Onshore, LLC 5 Greenway Plaza, Suite 110 Houston, TX 77046

SWEPI, LP P.O. Box 576 Houston, TX 77001

## **EXHIBIT C**



Kaitlyn A. Luck Phone (505) 954-7286 KALuck@hollandhart.com

September 9, 2021

#### <u>VIA CERTIFIED MAIL</u> RETURN RECEIPT REQUESTED

#### TO AFFECTED PARTIES:

Re: Application of Tap Rock Operating, LLC, for administrative approval of an unorthodox well location for its Nailed It Fed Com #212H Well in the SW/4 of Section 25 and W/2 of Section 36, Township 26 South, Range 30 East, N.M.P.M., Eddy County, New Mexico.

#### Ladies and Gentlemen:

Enclosed is a copy of the above-referenced application which was filed with the New Mexico Oil Conservation Division on this date. Any objection to this application must be filed in writing with the New Mexico Oil Conservation Division, 1220 South St. Francis Drive, Santa Fe, New Mexico, 87505, and this application may be approved administratively by the Division if no objection is received.

If you have any questions about this application, please contact the following:

Matt Phillips
Tap Rock Resources
(720) 459-3724
mphillips@taprk.com

Sincerely,

Kaitlyn A. Luck

ATTORNEY FOR TAP ROCK OPERATING, LLC

Parent	Mail	Company	DeliveryAddress	City	ST	Zip	MailClass	TrackingNo	Well
ID	Date								
31309	09/09/2	WPX Energy	3500 One Williams Ctr	Tulsa	ОК	74172-	Certified with Return	9414811898765	70995 - Tap Rock_NailedIt 202H
	021	Permian, LLC				0135	Receipt (Signature)	806250073	211H 212H 215H 222H 231H -
									notice list - 1
31309	09/09/2	Anadarko E&P	5 Greenway Plz Ste	Houston	TX	77046-	Certified with Return	9414811898765	70995 - Tap Rock_NailedIt 202H
	021	Onshore, LLC	110			0521	Receipt (Signature)	806250417	211H 212H 215H 222H 231H -
									notice list - 2
31309	09/09/2	SWEPI, LP	PO Box 576	Houston	TX	77001-	Certified with Return	9414811898765	70995 - Tap Rock_NailedIt 202H
	021					0576	Receipt (Signature)	806250455	211H 212H 215H 222H 231H -
									notice list - 3

523 PARK POINT DRIVE, SUITE 200 - GOLDEN, COLORADO 80401

TAP ROCK OPERATING

CONNER WOOD
VICE PRESIDENT - ASSETS
CWOOD@TAPRK.COM



August 25, 2021

Adrienne Sandoval, Director Oil Conservation Division New Mexico Department of Energy Minerals and Natural Resources 1220 South Saint Francis Drive Santa Fe, New Mexico 87505

RE: Non-Standard Location Request Nailed It Fed Com #202H, #211H, #212H, #215H, #222H, #231H (the "Wells")

Dear Ms. Sandoval:

Tap Rock Operating, LLC ("Tap Rock") hereby requests administrative approval of a non-standard location for the Wells referenced above by decreasing the first take point from 330 feet to 100 feet from the horizontal plane outer boundary. The Wells are located in the Purple Sage — Wolfcamp Gas Pool (Pool Code 98220). It is Tap Rock's responsibility as a prudent operator to maximize lateral length and to minimize reserves left in the ground. Decreasing the first take point will increase the Wells effective lateral length by 230 feet thereby increasing ultimate recovery of reserves and thereby preventing waste of natural resources.

Sincerely,

TAP ROCK OPERATING, LLC

Conner Wood

Vice President - Assets

## **EXHIBIT D**

District I
1625 N. French Dr., Hobbs, NM 88240
Phone: (575) 393-6161 Fax: (575) 393-0720

District II 811 S. First St., Artesia, NM 88210 Phone:(575) 748-1283 Fax:(575) 748-9720

District III 1000 Rio Brazos Rd., Aztec, NM 87410 Phone:(505) 334-6178 Fax:(505) 334-6170

1220 S. St Francis Dr., Santa Fe, NM 87505 Phone:(505) 476-3470 Fax:(505) 476-3462

**State of New Mexico Energy, Minerals and Natural Resources Oil Conservation Division** 1220 S. St Francis Dr. **Santa Fe, NM 87505** 

CONDITIONS

Action 49429

#### **CONDITIONS**

Operator:	OGRID:
TAP ROCK OPERATING, LLC	372043
523 Park Point Drive	Action Number:
Golden, CO 80401	49429
	Action Type:
	[UF-NSL] Non-Standard Location (NSL)

#### CONDITIONS

Created By	Condition	Condition Date
llowe	None	9/22/2021