RECEIVED: 03/25/22 REVIEWER: LRL TYPE: NSL APP NO: pLEL2208736246

NEW MEXICO OIL CON - Geological & Engine 1220 South St. Francis Drive,	eering Bureau –
ADMINISTRATIVE APPL	CATION CHECKLIST
THIS CHECKLIST IS MANDATORY FOR ALL ADMINISTRATIVE REGULATIONS WHICH REQUIRE PROCESSING	
Applicant: Devon Energy Production Company, L.P.	OGRID Number: 6137
Well Name: Fiji 17-5 Fed Com 125H	API: 30-015-48134
Pool: Los Medanos; Bone Spring	Pool Code: 40295
SUBMIT ACCURATE AND COMPLETE INFORMATION I	
1) TYPE OF APPLICATION: Check those which apply A. Location – Spacing Unit – Simultaneous Ded NSL NSP(PROJECT AREA)	
B. Check one only for [1] or [1] [1] Commingling – Storage – Measurement DHC CTB PLC PC [11] Injection – Disposal – Pressure Increase - WFX PMX SWD IPI	□ EOR □ PPR
2) NOTIFICATION REQUIRED TO: Check those which A. Offset operators or lease holders B. Royalty, overriding royalty owners, revening the continuous conti	by SLO by BLM Notice Complete Application Content Complete
H. No notice required 3) CERTIFICATION: I hereby certify that the informati administrative approval is accurate and complet understand that no action will be taken on this a notifications are submitted to the Division.	on submitted with this application for the total terms of the best of my knowledge. I also
Note: Statement must be completed by an individ	ual with managerial and/or supervisory capacity.
AL CRU	3/25/22 Date
Adam G. Rankin	
Print or Type Name	505-954-7294
	Phone Number
	AGRankin@hollandhart.com

e-mail Address

Signature



Adam G. Rankin Phone (505) 954-7294 AGRankin@hollandhart.com

March 25, 2022

VIA ONLINE FILING

Adrienne Sandoval
Oil Conservation Division
New Mexico Department of Energy,
Minerals and Natural Resources
1220 South Saint Francis Drive
Santa Fe, New Mexico 87505

Re: Devon Energy Production Company, L.P.

Request for Administrative Approval of Unorthodox Well Location

Fiji 17-5 Fed Com 125H well W/2 E/2 of Sections 5, 8 and W/2 NE/4 of Section 17, T23S, R31E Eddy County, New Mexico Los Medanos; Bone Spring pool [40295] API No. 30-015-48134

Dear Ms. Sandoval:

Devon Energy Production Company, L.P. (OGRID No. 6137), pursuant to Division Rules 19.15.16.15(C)(6) and 19.15.15.13 NMAC and applicable rules governing acreage and well location requirements for the Los Medanos; Bone Spring pool [40295], seeks administrative approval of an unorthodox well location for its **Fiji 17-5 Fed Com 125H well** (API No. 30-015-48134), in a 399.88-acre, more or less, spacing unit underlying the W/2 E/2 of Sections 5, 8 and W/2 NE/4 of Section 17, T23S, R31E, N.M.P.M., Eddy County, New Mexico.

The proposed surface and bottom hole locations and first and last take points are as follows:

- the <u>surface location</u> is 2180' FNL and 1640' FEL (Unit G) of Section 17,
- the bottom hole location is 20' FNL and 1350' FEL (Unit B) of Section 5,
- the first take point is 2540' FNL and 1350' FEL (Unit G) of Section 17, and
- the <u>last take point</u> is 100' FNL and 1350' FEL (Unit B) of Section 5.

T 505.988.4421 F 505.983.6043 110 North Guadalupe, Suite 1, Santa Fe, NM 87501-1849 Mail to: P.O. Box 2208, Santa Fe, NM 87504-2208 www.hollandhart.com

Alaska Colorado Montana Nevada New Mexico Utah Washington, D.C. Since this acreage is governed by the Division's statewide rules, the completed interval for this well will be unorthodox because certain portions are closer (30 feet instead of 330 feet) than the standard offsets to the eastern boundary of the spacing unit – thus encroaching on the E/2 E/2 of Sections 5, 8 and E/2 NE/4 of Section 17, T23S, R31E. Approval of the unorthodox, completed interval will allow Devon to use its preferred well spacing plan for horizontal wells in this area and thereby maximize recovery and prevent waste.

Exhibit A is a Form C-102 showing the completed interval of the proposed Fiji 17-5 Fed Com 125H well encroaches on the tracts to the east in the E/2 E/2 of Sections 5, 8 and E/2 NE/4 of Section 17, T23S, R31E.

Exhibit B is a plat for Sections 5, 8, and 17, T23S, R31E, that shows the proposed Fiji 17-5 Fed Com 125H well in relation to adjoining spacing units to the east. Devon is the operator of a well in the affected spacing unit to the east. However, Camterra Resources Partners, Ltd, XTO Delaware Basin, LLC, and Oxy USA, Inc. also own working interests. Additionally, the United States owns the mineral estate or a part thereof in the affected spacing unit. Accordingly, the "affected persons" are Camterra Resources Partners, Ltd, XTO Delaware Basin, LLC, Oxy USA, Inc., and the United States Bureau of Land Management.

Exhibit C is a spreadsheet listing all affected persons and includes tracking information demonstrating that each of the affected persons has either executed a waiver or was sent a copy of this application with all attachments by certified mail advising that any objections must be filed in writing with the Division within 20 days from the date the Division receives the application. The following are the affected parties:

Type	Affected Party	Location
Operator/	Camterra Resources Partners, Ltd	E/2 E/2 of
Working		Section 5 and
Interest		E/2 NE/4 of
		Section 17
Operator/	XTO Delaware Basin, LLC	E/2 NE/4 of
Working		Section 17
Interest		
Operator/	Oxy USA, Inc.	E/2 NE/4 of
Working		Section 17
Interest		
Federal/State	United States Bureau of Land	E/2 E/2 of
Mineral	Management	Sections 5, 8
Interest		and E/2 NE/4
		of Section 17

¹ See NMAC §§ 19.15.2.7.A(8) and 19.15.4.12.A(2)(a).

Your attention to this matter is appreciated.

Sincerely,

Adam G. Rankin

ATTORNEY FOR

DEVON ENERGY PRODUCTION COMPANY, L.P.

District I 1625 N. French Dr., Hobbs, NM 88240 Phone: (575) 393-6161 Fax: (575) 393-0720 District II 811 S. First St., Artesia, NM 88210 Phone: (575) 748-1283 Fax: (575) 748-9720

1000 Rio Brazos Road, Aztec, NM 87410 Phone: (505) 334-6178 Fax: (505) 334-6170 District IV

District III

1220 S. St. Francis Dr., Santa Fe, NM 87505 Phone: (505) 476-3460 Fax: (505) 476-3462 State of New Mexico

Energy, Minerals & Natural Resources Department **OIL CONSERVATION DIVISION** 1220 South St. Francis Dr.

Santa Fe, NM 87505

Form C-102 Revised August 1, 2011 Submit one copy to appropriate District Office

AMENDED REPORT

WELL LOCATION AND ACREAGE DEDICATION PLAT

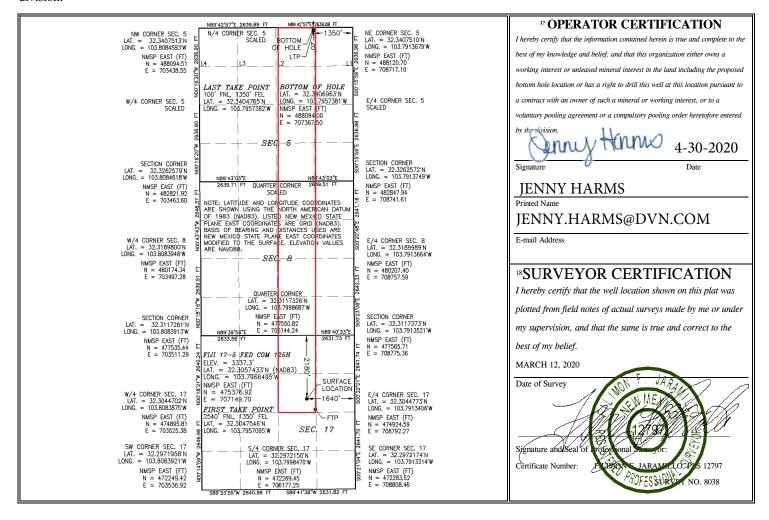
¹ API Number		² Pool Code 40295		
⁴ Property Code	•	⁵ Pro	operty Name	⁶ Well Number
		FIJI 17	-5 FED COM	125H
⁷ OGRID No.		8 Op	perator Name	⁹ Elevation
6137	D	DEVON ENERGY PRO	DUCTION COMPANY, L.P.	3337.3

¹⁰ Surface Location

UL or lot no.	Section	Township	Range	Lot Idn	Feet from the	North/South line	Feet from the	East/West line	County
G	17	23 S	31 E		2180	NORTH	1640	EAST	EDDY
			пB	ottom H	ole Location	If Different Fr	om Surface		

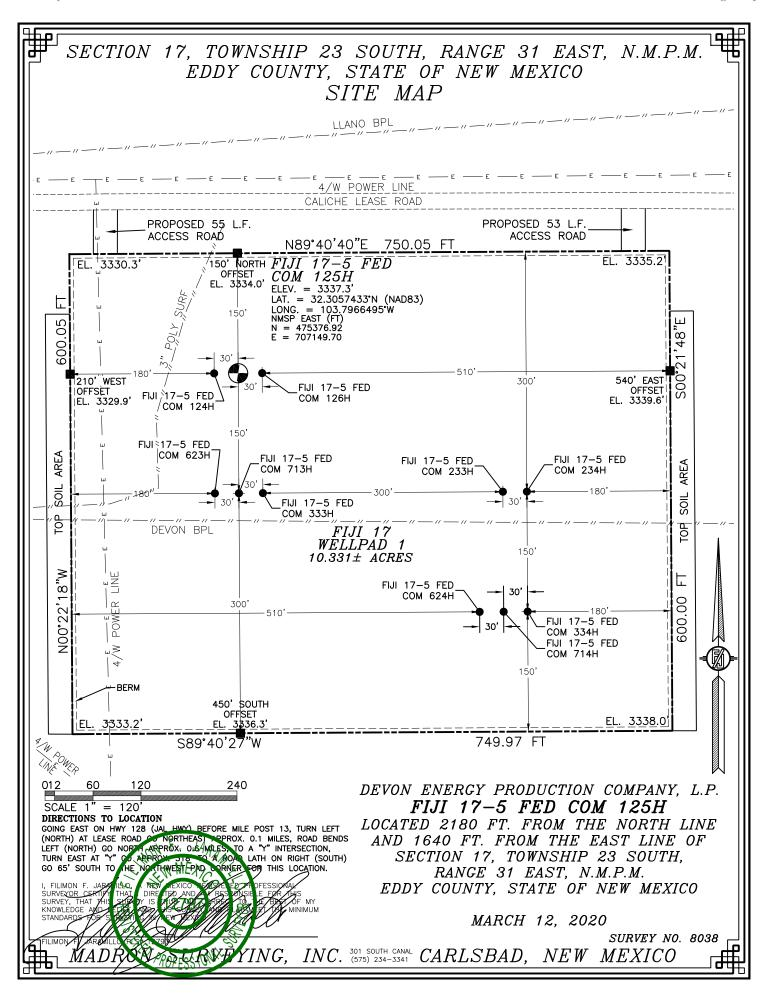
UL or lot no.	Section 5	Township 23 S	Range 31 E	Lot Idn	Feet from the 20	North/South line NORTH	Feet from the 1350	East/West line EAST	County EDDY
¹² Dedicated Acre 399.88	s ¹³ Joint	or Infill 14	Consolidation	1 Code			¹⁵ Order No.		

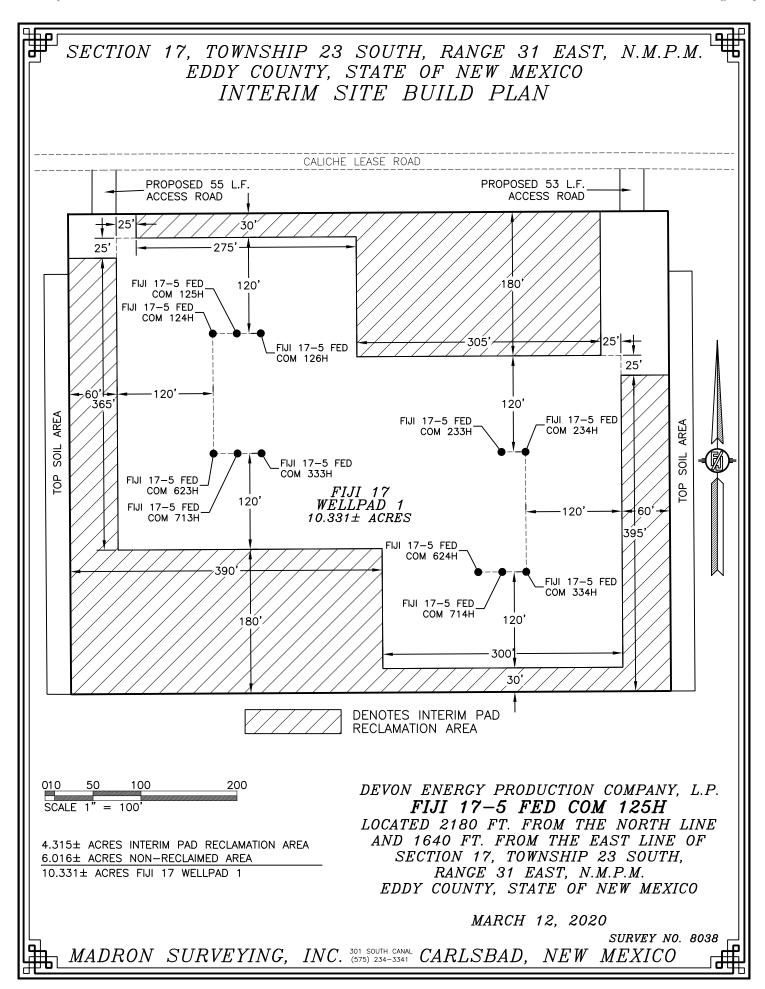
No allowable will be assigned to this completion until all interests have been consolidated or a non-standard unit has been approved by the division.



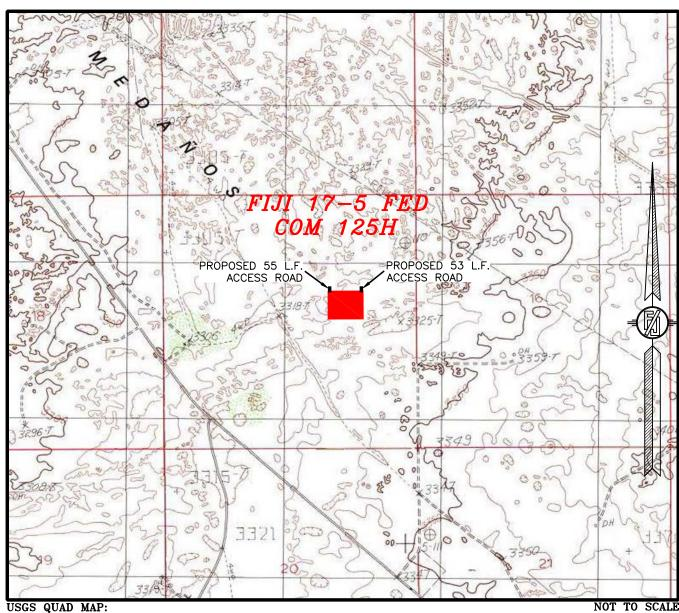
Inten	t X	As Dril	led										
API#		Com 125H											
Operator Name: DEVON ENERGY PRODUCTION COMPANY, L.P.							perty N I 17-5		СОМ				Well Number 125H
Kick (Off Point	(KOP)											
UL G	Section 17	Township 23S	Range 31E	Lot	Feet 2230 F	NL	From N	N/S	Feet 1350 FEL	Fron	n E/W	County	
Latitu					Longitu	ıde	57120	00		<u> </u>		NAD 83	
First 7	Гаke Poir	nt (FTP)			•							•	
UL G	Section 17	Township 23S	Range 31E	Lot	Feet 2540		From NOR		Feet 1350	Fron	n E/W ST	County EDDY	
132.3	^{ide} 304754	6	•		Longitu 103.7		7095			•		NAD 83	
Last T	ake Poin	t (LTP)											
UL B	Section 5	Township 23S	Range 31E	Lot 2	Feet 100		om N/S ORTH	Feet 135			Count		
132.3	ude 340476	5			Longitu 103.7		7382		·		NAD 83		
Is this	s well the	defining v	vell for th	e Horiz	zontal Տր	oacin	g Unit?	· [NO				
Is this	well an	infill well?		40295									
Spaci	ng Unit.	lease prov	ide API if	availab	ole, Opei	rator	Name	and v	vell numbe	r for I	Definiı	ng well fo	r Horizontal
API#						1							
Ope	rator Nai	me:				Pro	perty N	lame					Well Number

KZ 06/29/2018





SECTION 17, TOWNSHIP 23 SOUTH, RANGE 31 EAST, N.M.P.M. EDDY COUNTY, STATE OF NEW MEXICO LOCATION VERIFICATION MAP



LOS MEDANOS

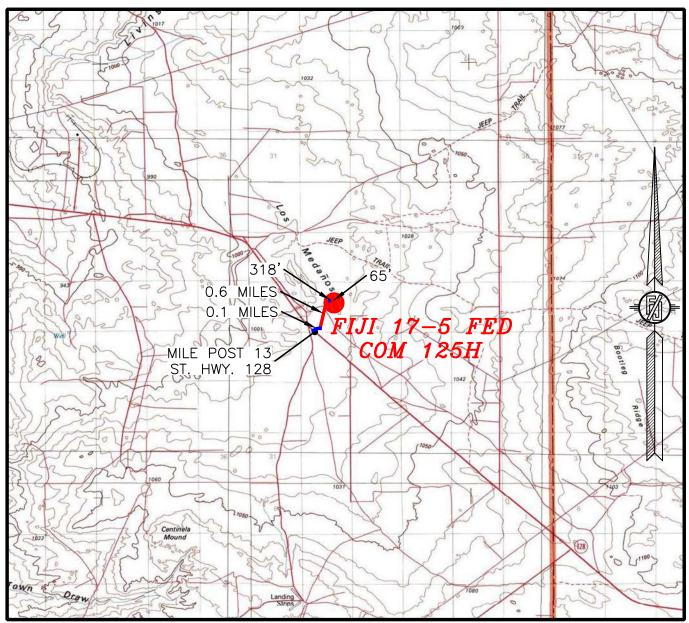
DEVON ENERGY PRODUCTION COMPANY, L.P.

FIJI 17-5 FED COM 125H
LOCATED 2180 FT. FROM THE NORTH LINE
AND 1640 FT. FROM THE EAST LINE OF
SECTION 17, TOWNSHIP 23 SOUTH,
RANGE 31 EAST, N.M.P.M.
EDDY COUNTY, STATE OF NEW MEXICO

MARCH 12, 2020

SURVEY NO. 8038

SECTION 17, TOWNSHIP 23 SOUTH, RANGE 31 EAST, N.M.P.M. EDDY COUNTY, STATE OF NEW MEXICO VICINITY MAP



DISTANCES IN MILES

NOT TO SCALE

DIRECTIONS TO LOCATION

GOING EAST ON HWY 128 (JAL HWY) BEFORE MILE POST 13, TURN LEFT (NORTH) AT LEASE ROAD GO NORTHEAST APPROX. 0.1 MILES, ROAD BENDS LEFT (NORTH) GO NORTH APPROX. 0.6 MILES, TO A "Y" INTERSECTION, TURN EAST AT "Y" GO APPROX. 318' TO A ROAD LATH ON RIGHT (SOUTH) GO 65' SOUTH TO THE NORTHWEST PAD CORNER FOR THIS LOCATION.

DEVON ENERGY PRODUCTION COMPANY, L.P.

FIJI 17-5 FED COM 125H

LOCATED 2180 FT. FROM THE NORTH LINE

AND 1640 FT. FROM THE EAST LINE OF

SECTION 17, TOWNSHIP 23 SOUTH,

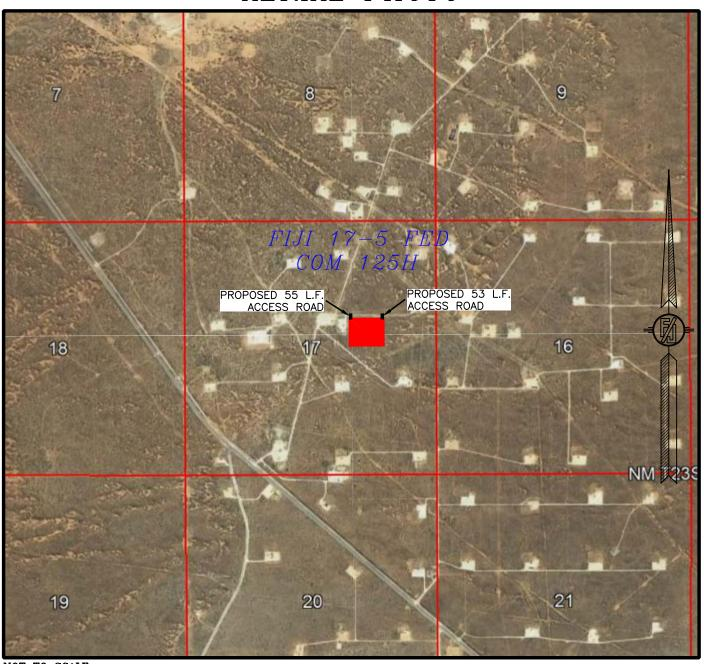
RANGE 31 EAST, N.M.P.M.

EDDY COUNTY, STATE OF NEW MEXICO

MARCH 12, 2020

SURVEY NO. 8038

SECTION 17, TOWNSHIP 23 SOUTH, RANGE 31 EAST, N.M.P.M. EDDY COUNTY, STATE OF NEW MEXICO AERIAL PHOTO



NOT TO SCALE AERIAL PHOTO: GOOGLE EARTH NOV. 2017

DEVON ENERGY PRODUCTION COMPANY, L.P.

FIJI 17-5 FED COM 125H

LOCATED 2180 FT. FROM THE NORTH LINE

AND 1640 FT. FROM THE EAST LINE OF

SECTION 17, TOWNSHIP 23 SOUTH,

RANGE 31 EAST, N.M.P.M.

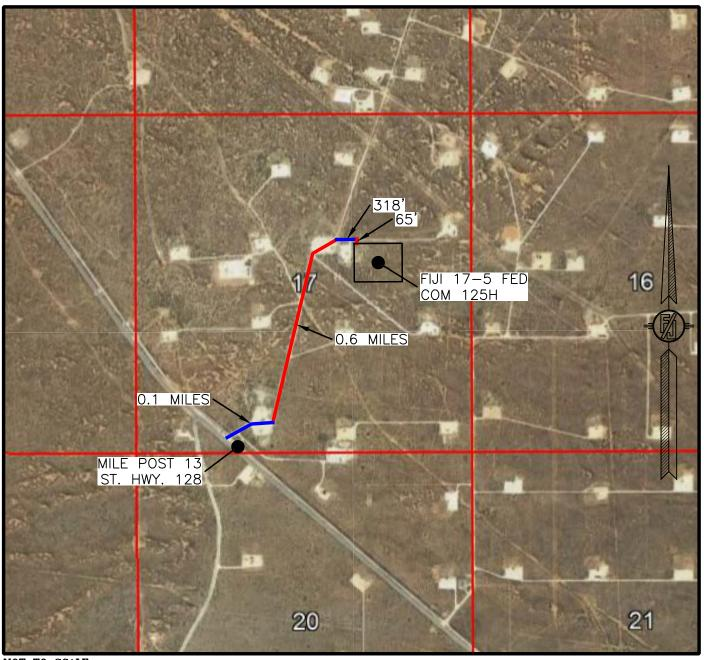
EDDY COUNTY, STATE OF NEW MEXICO

MARCH 12, 2020

SURVEY NO. 8038

 $MADRON \quad SURVEYING, \quad INC. \quad {\tiny 5075} \quad {\tiny 234-3341} \quad CARLSBAD, \quad NEW \quad MEXICO$

SECTION 17, TOWNSHIP 23 SOUTH, RANGE 31 EAST, N.M.P.M. EDDY COUNTY, STATE OF NEW MEXICO AERIAL ACCESS ROUTE MAP



NOT TO SCALE AERIAL PHOTO: GOOGLE EARTH NOV. 2017

DEVON ENERGY PRODUCTION COMPANY, L.P.

FIJI 17-5 FED COM 125H

LOCATED 2180 FT. FROM THE NORTH LINE

AND 1640 FT. FROM THE EAST LINE OF

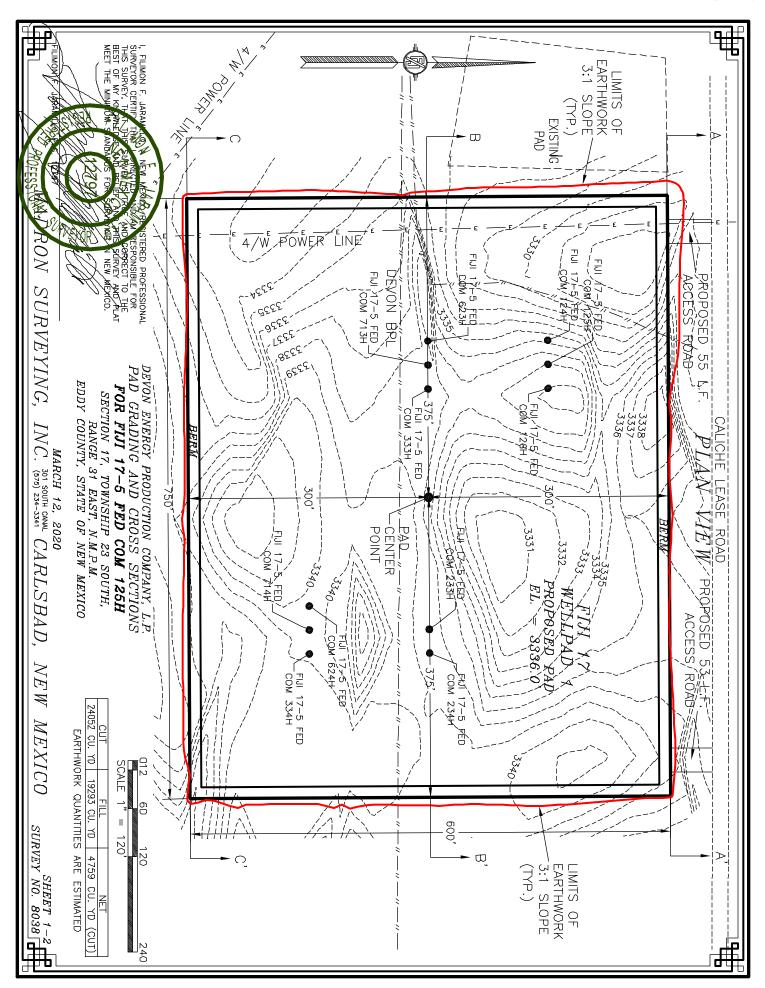
SECTION 17, TOWNSHIP 23 SOUTH,


RANGE 31 EAST, N.M.P.M.

EDDY COUNTY, STATE OF NEW MEXICO

MARCH 12, 2020

SURVEY NO. 8038





ACCESS ROAD PLAT (7660252R)

ACCESS ROAD FOR FIJI 17 WELLPAD 1

(FIJI 17-5 FED COM 124H, 125H, 126H, 623H, 713H, 333H, 624H, 714H, 334H, 233H, & 234H)

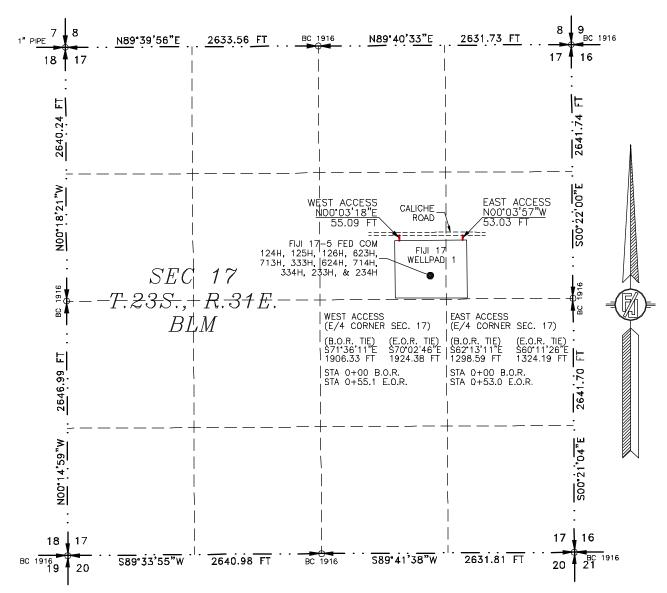
DEVON ENERGY PRODUCTION COMPANY, L.P.

CENTERLINE SURVEY OF AN ACCESS ROAD CROSSING

SECTION 17, TOWNSHIP 23 SOUTH, RANGE 31 EAST, N.M.P.M.

EDDY COUNTY, STATE OF NEW MEXICO

MARCH 12, 2020



SEE NEXT SHEET (2-2) FOR DESCRIPTION



GENERAL NOTES

1.) THE INTENT OF THIS ROUTE SURVEY IS TO ACQUIRE AN EASEMENT.

2.) BASIS OF BEARING AND DISTANCE IS NMSP EAST (NAD83) MODIFIED TO SURFACE COORDINATES. NAD 83 (FEET) AND NAVD 88 (FEET) COORDINATE SYSTEMS USED IN THE SURVEY.

SHEET: 1-2

MADRON SURVEYING

SURVEYOR CERTIFICATE

I, FILIMON F. JARAMILLO, A NEW MEXICO PROFESSIONAL SURVEYOR NO. 12797, HEREBY CERTIFY THAT I HAVE CONDUCTED AND AM RESPONSIBLE FOR THIS SURVEY, THAT THIS SURVEY IS TRUE AND CORRECT TO THE BEST OF MY KNOWLEDGE AND BELIEF, AND THAT THIS SURVEY AND PLAT MEET THE MINIMUM STANDARDS FOR LAND SURVEYING IN THE STATE OF NEW MEXICO.

IN MITTERS WIFE FOR THE CERTIFICATE IS EXECUTED AT CARLSBAD,

NEW MIXES HEEN NE DAY OF MARCH 2020

MADRON SURVEYING, INC.

MADRON SURVEYING, INC. 301 SOUTH CANAL CARLSBAD, NEW MEXICO 88220 Phone (575) 234-3341

SURVEY NO. 8038

TEW MEVICO

ACCESS ROAD PLAT (7660252R)

ACCESS ROAD FOR FIJI 17 WELLPAD 1

(FIJI 17-5 FED COM 124H, 125H, 126H, 623H, 713H, 333H, 624H, 714H, 334H, 233H, & 234H)

DEVON ENERGY PRODUCTION COMPANY, L.P.

CENTERLINE SURVEY OF AN ACCESS ROAD CROSSING

SECTION 17, TOWNSHIP 23 SOUTH, RANGE 31 EAST, N.M.P.M.

EDDY COUNTY, STATE OF NEW MEXICO

MARCH 12, 2020

DESCRIPTION

A STRIP OF LAND 30 FEET WIDE CROSSING BUREAU OF LAND MANAGEMENT LAND IN SECTION 17, TOWNSHIP 23 SOUTH, RANGE 31 EAST, N.M.P.M., EDDY COUNTY, STATE OF NEW MEXICO AND BEING 15 FEET EACH SIDE OF THE FOLLOWING DESCRIBED CENTERLINE SURVEY:

WEST ACCESS

BEGINNING AT A POINT WITHIN THE SW/4 NE/4 OF SAID SECTION 17, TOWNSHIP 23 SOUTH, RANGE 31 EAST, N.M.P.M., WHENCE THE EAST QUARTER CORNER OF SAID SECTION 17, TOWNSHIP 23 SOUTH, RANGE 31 EAST, N.M.P.M. BEARS S71'36'11"E, A DISTANCE OF 1906.33 FEET;

THENCE NOO'03'18"E A DISTANCE OF 55.09 FEET THE TERMINUS OF THIS CENTERLINE SURVEY, WHENCE THE EAST QUARTER CORNER OF SAID SECTION 17, TOWNSHIP 23 SOUTH, RANGE 31 EAST, N.M.P.M. BEARS S70'02'46"E, A DISTANCE OF 1924.38 FEET;

SAID STRIP OF LAND BEING 55.09 FEET OR 3.34 RODS IN LENGTH, CONTAINING 0.038 ACRES MORE OR LESS AND BEING ALLOCATED BY FORTIES AS FOLLOWS:

SW/4 NE/4 55.09 L.F. 3.34 RODS 0.038 ACRES

EAST ACCESS

BEGINNING AT A POINT WITHIN THE SE/4 NE/4 OF SAID SECTION 17, TOWNSHIP 23 SOUTH, RANGE 31 EAST, N.M.P.M., WHENCE THE EAST QUARTER CORNER OF SAID SECTION 17, TOWNSHIP 23 SOUTH, RANGE 31 EAST, N.M.P.M. BEARS \$62*13'11"E, A DISTANCE OF 1298.59 FEET;

THENCE NOO°03'57"W A DISTANCE OF 53.03 FEET THE TERMINUS OF THIS CENTERLINE SURVEY, WHENCE THE EAST QUARTER CORNER OF SAID SECTION 17, TOWNSHIP 23 SOUTH, RANGE 31 EAST, N.M.P.M. BEARS S60°11'26"E, A DISTANCE OF 1324.19 FEET;

SAID STRIP OF LAND BEING 53.03 FEET OR 3.21 RODS IN LENGTH, CONTAINING 0.037 ACRES MORE OR LESS AND BEING ALLOCATED BY FORTIES AS FOLLOWS:

SE/4 NE/4 53.03 L.F. 3.21 RODS 0.037 ACRES

SURVEYOR CERTIFICATE

NEW M

GENERAL NOTES

- 1.) THE INTENT OF THIS ROUTE SURVEY IS TO ACQUIRE AN EASEMENT.
- 2.) BASIS OF BEARING AND DISTANCE IS NMSP EAST (NAD83) MODIFIED TO SURFACE COORDINATES. NAD 83 (FEET) AND NAVD 88 (FEET) COORDINATE SYSTEMS USED IN THE SURVEY.

SHEET: 2-2

MADRON SURVEYING, INC. 301 5.

I, FILIMON F. JARAMILLO, A NEW MEXICO PROFESSIONAL SURVEYOR NO. 12797, HEREBY CERTIFY THAT I HAVE CONDUCTED AND AM RESPONSIBLE FOR THIS SURVEY, THAT THIS SURVEY IS TRUE AND CORRECT TO THE BEST OF MY KNOWLEDGE AND BELIEF, AND THAT THIS SURVEY AND PLAT MEET THE MINIMUM STANDARDS FOR LAND SURVEYING IN THE STATE OF NEW MEXICO.

CERTIFICATE IS EXECUTED AT CARLSBAD,

OF MARCH 2020 MADRON SURVEYIN 301 SOUTH CANAI

MADRON SURVEYING, INC. 301 SOUTH CANAL CARLSBAD, NEW MEXICO 88220 Phone (575) 234-3341

NEW MEXICO

SURVEY NO. 8038

ACCESS ROAD PLAT (7660253R)

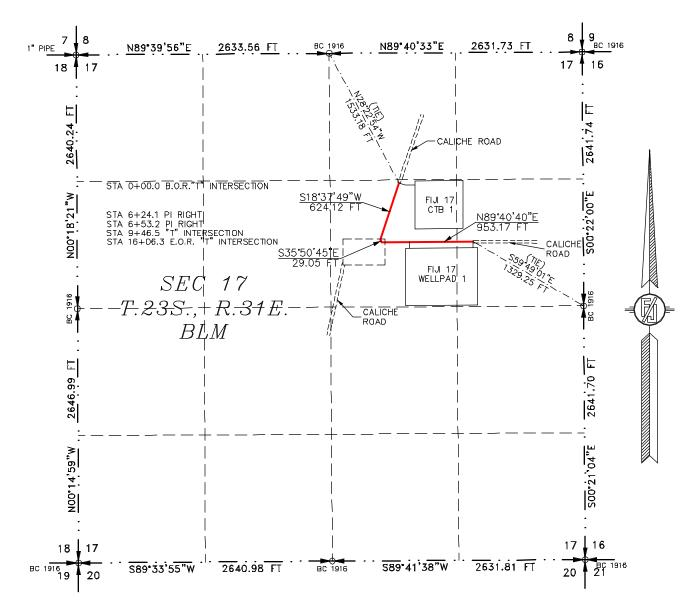
EXISTING CALICHE ROAD FOR ACCESS TO FIJI 17 CTB 1 & WELLPAD 1

DEVON ENERGY PRODUCTION COMPANY, L.P.


CENTERLINE SURVEY OF AN ACCESS ROAD CROSSING
SECTION 17, TOWNSHIP 23 SOUTH, RANGE 31 EAST, N.M.P.M.

EDDY COUNTY, STATE OF NEW MEXICO

APRIL 8, 2020



SEE NEXT SHEET (2-4) FOR DESCRIPTION



GENERAL NOTES

1.) THE INTENT OF THIS ROUTE SURVEY IS TO ACQUIRE AN EASEMENT.

2.) BASIS OF BEARING AND DISTANCE IS NMSP EAST (NAD83) MODIFIED TO SURFACE COORDINATES. NAD 83 (FEET) AND NAVD 88 (FEET) COORDINATE SYSTEMS USED IN THE SURVEY.

SHEET: 1-4

MADRON SURVEYING, INC^{\prime} 301 SC (575)

SURVEYOR CERTIFICATE

I, FILIMON F. JARAMILLO, A NEW MEXICO PROFESSIONAL SURVEYOR NO. 12797, HERBBY CERTIFY THAT I HAVE CONDUCTED AND AM RESPONSIBLE FOR THIS SURVEY, THAT THIS SURVEY IS TRUE AND CORRECT TO THE BEST OF MY KNOWLEDGE AND BELIEF, AND THAT THIS SURVEY AND PLAT MEET THE MINIMUM STANDARDS FOR LAND SURVEYING IT THE STATE OF NEW MEXICO.

NEW MEXICO, THEN NEE DA DE PER 2020

MADRON SURVEYING, INC.

301 SOUTH CANAL
CARLSBAD, NEW MEXICO 88220
Phone (575) 234-3341

SURVEY NO. 8128

ACCESS ROAD PLAT (7660253R)

EXISTING CALICHE ROAD FOR ACCESS TO FIJI 17 CTB 1 & WELLPAD 1

DEVON ENERGY PRODUCTION COMPANY, L.P.

CENTERLINE SURVEY OF AN ACCESS ROAD CROSSING
SECTION 17, TOWNSHIP 23 SOUTH, RANGE 31 EAST, N.M.P.M.

EDDY COUNTY, STATE OF NEW MEXICO

APRIL 8, 2020

DESCRIPTION

A STRIP OF LAND 30 FEET WIDE CROSSING BUREAU OF LAND MANAGEMENT LAND IN SECTION 17, TOWNSHIP 23 SOUTH, RANGE 31 EAST, N.M.P.M., EDDY COUNTY, STATE OF NEW MEXICO AND BEING 15 FEET EACH SIDE OF THE FOLLOWING DESCRIBED CENTERLINE SURVEY:

BEGINNING AT A POINT WITHIN THE SW/4 NE/4 OF SAID SECTION 17, TOWNSHIP 23 SOUTH, RANGE 31 EAST, N.M.P.M., WHENCE THE NORTH QUARTER CORNER OF SAID SECTION 17, TOWNSHIP 23 SOUTH, RANGE 31 EAST, N.M.P.M. BEARS N28*22'54"W, A DISTANCE OF 1533.18 FEET;

THENCE \$18'37'49"W A DISTANCE OF 624.12 FEET TO AN ANGLE POINT OF THE LINE HEREIN DESCRIBED; THENCE \$35'50'45"E A DISTANCE OF 29.05 FEET TO AN ANGLE POINT OF THE LINE HEREIN DESCRIBED; THENCE N89'40'40"E A DISTANCE OF 953.17 THE TERMINUS OF THIS CENTERLINE SURVEY, WHENCE THE EAST QUARTER CORNER OF SAID SECTION 17, TOWNSHIP 23 SOUTH, RANGE 31 EAST, N.M.P.M. BEARS \$59'49'01"E, A DISTANCE OF 1329.25 FEET;

SAID STRIP OF LAND BEING 1606.34 FEET OR 97.35 RODS IN LENGTH, CONTAINING 1.106 ACRES MORE OR LESS AND BEING ALLOCATED BY FORTIES AS FOLLOWS:

SW/4 NE/4 1434.92 L.F. 86.96 RODS 0.988 ACRES SE/4 NE/4 171.42 L.F. 10.39 RODS 0.118 ACRES

SURVEYOR CERTIFICATE

NEW M

GENERAL NOTES

- 1.) THE INTENT OF THIS ROUTE SURVEY IS TO ACQUIRE AN EASEMENT.
- 2.) BASIS OF BEARING AND DISTANCE IS NMSP EAST (NAD83) MODIFIED TO SURFACE COORDINATES. NAD 83 (FEET) AND NAVD 88 (FEET) COORDINATE SYSTEMS USED IN THE SURVEY.

SHEET: 2-4

MADRON SURVEYING, INC. (575)

I, FILIMON F. JARAMILLO, A NEW MEXICO PROFESSIONAL SURVEYOR NO. 12797, HEREBY CERTIFY THAT I HAVE CONDUCTED AND AM RESPONSIBLE FOR THIS SURVEY, THAT THIS SURVEY IS TRUE AND CORRECT TO THE BEST OF MY KNOWLEDGE AND BELIEF, AND THAT THIS SURVEY AND PLAT MEET THE MINIMUM STANDARDS FOR LAND SURVEYING AT THE STATE OF NEW MEXICO.

PBK 2020,

IN WINESS WIFE OF THIS CERTIFICATE IS EXECUTED AT CARLSBAD,

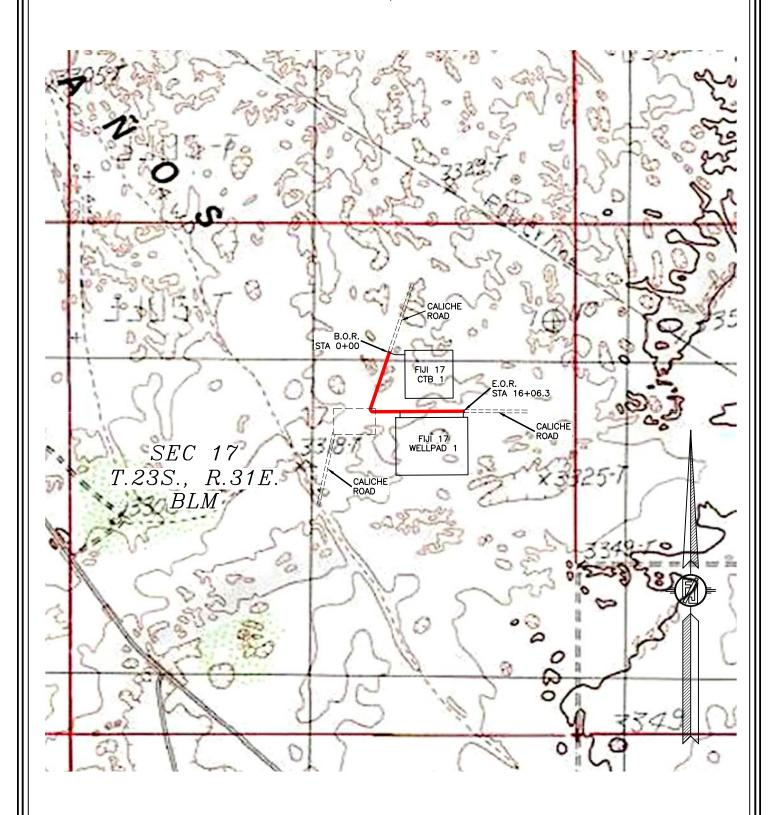
MADRON SURVEYING, INC.
301 SOUTH CANAL
CARLSBAD, NEW MEXICO 8822D
Phone (575) 234-3341

SURVEY NO. 8128

Released to Imaging: 5/9/2022 3:05:14 PM

ACCESS ROAD PLAT (7660253R)
EXISTING CALICHE ROAD FOR ACCESS TO FIJI 17 CTB 1 & WELLPAD 1

DEVON ENERGY PRODUCTION COMPANY, L.P. CENTERLINE SURVEY OF AN ACCESS ROAD CROSSING SECTION 17, TOWNSHIP 23 SOUTH, RANGE 31 EAST, N.M.P.M. EDDY COUNTY, STATE OF NEW MEXICO APRIL 8, 2020

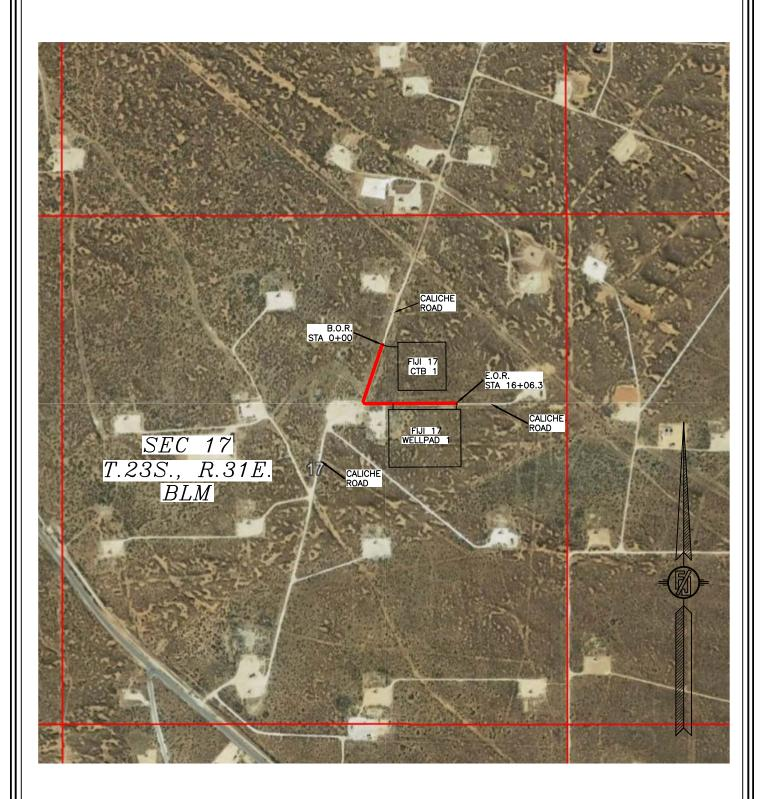


SHEET: 3−4

SURVEY NO. 8128

ACCESS ROAD PLAT (7660253R)
EXISTING CALICHE ROAD FOR ACCESS TO FIJI 17 CTB 1 & WELLPAD 1

DEVON ENERGY PRODUCTION COMPANY, L.P. CENTERLINE SURVEY OF AN ACCESS ROAD CROSSING SECTION 17, TOWNSHIP 23 SOUTH, RANGE 31 EAST, N.M.P.M. EDDY COUNTY, STATE OF NEW MEXICO APRIL 8, 2020



SHEET: 4−4 SURVEY NO. 8128 MADRON SURVEYING, INC. 301 SOUTH CANAL CARLSBAD, NEW MEXICO

Fiji 17-5 Fed Com 125H NSL

of Sec. 17, Township 23 South, Range 31 East, Eddy County, NM (399.88 acres) Encroached affected tracts (offset HSU, operated by Devon): E/2E/2 Sec. 5, 8 and E/2 NE/4 of Sec. 17, Township 23 South, Range 31 East, Eddy County, NM (399.82 acres)	8		
TRACT 1: NMNM 81953	0		
Devon Energy Production Company, L.P.: 93.75% WI		-	
Camterra Resources Partners, Ltd.: 6.25% WI			
TRACT 2: NMNM 77046			
Devon Energy Production Company, L.P.: 100% WI			
TRACT 3: NMNM 45235			
Devon Energy Production Company, L.P.: 92.06317% WI			
Camterra Resources Partners, Ltd.: 10.253906% WI		-	
XTO Delaware Basin, LLC: 12.5% WI	17		
OXY USA INC.: 4.427083% WI			
		₽	

EXHIBIT B

Name	Street	City	State	Postal Code
OXY USA INC	5 GREENWAY PLAZA, SUITE 110	HOUSTON	Texas	77046
XTO DELAWARE BASIN LLC	22777 Springwoods Village Pkwy	Spring	Texas	77389-1425
CAMTERRA RESOURCES PTNRS LTD	2615 E END BLVD S	MARSHALL	Texas	75672-7425
Bureau of Land Management	301 Dinosaur Trail	Santa Fe	NM	87508
Bureau of Land Management	620 E Greene St.	Carlsbad	NM	88220

EXHIBIT C



Adam G. Rankin Phone (505) 954-7294 AGRankin@hollandhart.com

March 25, 2022

<u>VIA CERTIFIED MAIL</u> RETURN RECEIPT REQUESTED

TO: ALL AFFECTED PERSONS

Re: Devon Energy Production Company, L.P.

Request for Administrative Approval of Unorthodox Well Location

Fiji 17-5 Fed Com 125H well W/2 E/2 of Sections 5, 8 and W/2 NE/4 of Section 17, T23S, R31E Eddy County, New Mexico Los Medanos; Bone Spring pool [40295] API No. 30-015-48134

Ladies and Gentlemen:

Enclosed is a copy of the above-referenced application which was filed with the New Mexico Oil Conservation Division on this date. Any objection to this application must be filed in writing within twenty days from this date with the applicant and the New Mexico Oil Conservation Division, 1220 South St. Francis Drive, Santa Fe, New Mexico, 87505. If no objection is received within this twenty-day period, this application may be approved administratively by the Division.

If you have any questions about this application, please contact the following:

Katie Adams
Devon Energy Production Company, L.P.
(405) 552-6659
katie.adams@dvn.com

Sincerely,

Adam G. Rankin **ATTORNEY FOR**

DEVON ENERGY PRODUCTION COMPANY, L.P.

Parent	Mail	Name	Address	City	ST	Zip	MailClass	TrackingNo	Well
ID	Date				_				
31309	03/25	OXY USA INC	5 Greenway Plz Ste 110	Houston	TX	77046-0521	Certified with	94148118987	71207 - Devon - Fiji 125H
	/2022						Return Receipt	65841799407	NSL - notice list - 1
							(Signature)		
31309	03/25	XTO Delaware Basin LLC	22777 Springwoods	Spring	TX	77389-1425	Certified with	94148118987	71207 - Devon - Fiji 125H
	/2022		Village Pkwy				Return Receipt	65841799438	NSL - notice list - 2
							(Signature)		
31309	03/25	Camterra Resources Ptnrs.	2615 E End Blvd S	Marshall	TX	75672-7425	Certified with	94148118987	71207 - Devon - Fiji 125H
	/2022	Ltd.					Return Receipt	65841799551	NSL - notice list - 3
							(Signature)		
31309	03/25	Bureau of Land Management	301 Dinosaur Trl	Santa Fe	NM	87508-1560	Certified with	94148118987	71207 - Devon - Fiji 125H
	/2022						Return Receipt	65841799520	NSL - notice list - 4
							(Signature)		
31309	03/25	Bureau of Land Management	620 E Greene St	Carlsbad	NM	88220-6292	Certified with	94148118987	71207 - Devon - Fiji 125H
	/2022						Return Receipt	65841799599	NSL - notice list - 5
							(Signature)		

District I
1625 N. French Dr., Hobbs, NM 88240
Phone: (575) 393-6161 Fax: (575) 393-0720

District II 811 S. First St., Artesia, NM 88210 Phone: (575) 748-1283 Fax: (575) 748-9720

District III 1000 Rio Brazos Rd., Aztec, NM 87410 Phone:(505) 334-6178 Fax:(505) 334-6170

1220 S. St Francis Dr., Santa Fe, NM 87505 Phone:(505) 476-3470 Fax:(505) 476-3462

State of New Mexico Energy, Minerals and Natural Resources Oil Conservation Division 1220 S. St Francis Dr. **Santa Fe, NM 87505**

CONDITIONS

Action 93243

CONDITIONS

Operator:	OGRID:
DEVON ENERGY PRODUCTION COMPANY, LP	6137
333 West Sheridan Ave.	Action Number:
Oklahoma City, OK 73102	93243
	Action Type:
	[UF-NSL] Non-Standard Location (NSL)

CONDITIONS

Created		Condition Date
llowe	NSL-8341 is approved. The order can be reviewed at the OCD Imaging web site: https://ocdimage.emnrd.nm.gov/imaging/AEOrderCriteria.aspx	5/9/2022