RECEIVED:	REVIEWER:	TYPE:	APP NO:	· ·
	- Geologi	above this table for ocd dr CO OIL CONSERVA Cal & Engineering ancis Drive, Santa	ATION DIVISION Bureau –	· · · · · · · · · · · · · · · · · · ·
THIS CHE	CKLIST IS MANDATORY FOR A	ATIVE APPLICATION LL ADMINISTRATIVE APPLICA CQUIRE PROCESSING AT THE	TIONS FOR EXCEPTIONS TO DIVIS	ON RULES AND
Applicant: Well Name: Pool:			API:	mber:
SUBMIT ACCURATI	e and complete inf	ORMATION REQUI	RED TO PROCESS THE TY W	(PE OF APPLICATION
A. Location – S NS B. Check one [1] Commi D [1] Injectic	only for [I] or [II] ngling <u>-</u> Storage - M	taneous Dedication ROJECT AREA) DNSI Leasurement LC DPC DO ure Increase – Enha	P _(PRORATION UNIT) SD LS OLM nced Oil Recovery	FOR OCD ONLY
A. Offset of B. Royalty, C. Applica D. Notifica E. Notifica F. Surface G. For all of		ders wners, revenue ow ed notice ent approval by SLC ent approval by BLC	ners	Notice Complete Application Content Complete
administrative a understand that	pproval is accurate	and complete to th ken on this applica	omitted with this applic ne best of my knowlec tion until the required	lge. I also
Note:	Statement must be comple	eted by an individual with	managerial and/or supervisor	y capacity.

Print or Type Name

and -

Signature

Date

Phone Number

e-mail Address

.



Adam G. Rankin Phone (505) 954-7294 Fax (505) 819-5579 AGRankin@hollandhart.com

February 15, 2022

VIA ONLINE FILING

Adrienne Sandoval Director, Oil Conservation Division New Mexico Department of Energy, Minerals and Natural Resources 1220 South Saint Francis Drive Santa Fe, New Mexico 87505

Re: Application of Tap Rock Operating, LLC for administrative approval to surface commingle (lease commingle) oil and gas production at the Black Marlin Tank Battery located in the N/2 NE/4 of Section 18, Township 25 South, Range 36 East, and to add additional wells.

Dear Ms. Sandoval:

Tap Rock Operating, LLC (OGRID No. 372043), pursuant to 19.15.12.10 NMAC, seeks administrative approval to surface commingle (lease commingle) diversely owned oil and gas production at the **Black Marlin Tank Battery** *in all existing and future infill wells drilled in the following spacing units*:

(a) The 320-acre spacing unit comprised of the E/2 E/2 of Sections 18 and 19 in the Jal; Wolfcamp, West; [33813]. The spacing unit is currently dedicated to the following horizontal wells: the **Black Marlin Federal Com 216H well** (API. No. 30-025-48783), **Black Marlin Federal Com 204H well** (API. No. 30-025-46976), **Black Marlin Federal Com 214H well** (API. No. 30-025-46977);

(b) The 320-acre spacing unit comprised of the W/2 E/2 of Sections 18 and 19 in the Jal; Wolfcamp, West; [33813]. The spacing unit is currently dedicated to the following horizontal wells: the **Black Marlin Federal Com 203H well** (API. No. 30-025-48780), **Black Marlin Federal Com 213H well** (API. No. 30-025-48782); and

(c) Pursuant to 19.15.12.10.C(4)(g), *future Jal; Wolfcamp, West; [33813] spacing units within the E/2 of Sections 18 and 19 connected to the Black Marlin Tank Battery* with notice provided only to the owners of interests to be added.

Oil and gas production from these spacing units will be commingled and sold at the *Black Marlin Tank Battery located in the N/2 NE/4 of Section 18*. Each well will have its own test separator and production will be separately metered with a Coriolis flow meter for oil and orifice meter for gas manufactured to AGA specifications.

Exhibit 1 hereto is a completed Application for Surface Commingling (Diverse Ownership) Form C-107B, that includes a statement from Jeff Trlica, Regulatory Analyst with Tap Rock, identifying the facilities and the measurement devices to be utilized, and a detailed schematic of the surface facilities.

Exhibit 2 consists of two Communitization Agreements covering, respectively, the relevant Wolfcamp spacing units: (1) the E/2 E/2 and (2) W/2 E/2 of Sections 18 and 19, Township 25 South, Range 36 East.

Exhibit 3 is a list of wells and corresponding plats with lease and spacing unit boundaries showing well locations.

Ownership is diverse between the above-described spacing units. **Exhibit 4** is a list of the interest owners (including any owners of royalty or overriding royalty interests) affected by this application, an example of the letters sent by certified mail advising the interest owners that any objections must be filed in writing with the Division within 20 days from the date the Division receives this application, and proof of mailing.

Thank you for your attention to this matter, and please feel free to call if you have any questions or require additional information.

Sincerely,

Adam G. Rankin ATTORNEY FOR TAP ROCK OPERATING, LLC

Received by OCD: 2/15/2022 3:26:29 PM

District I 1625 N. French Drive, Hobbs, NM 88240 District II 811 S. First St., Artesia, NM 88210 District III 1000 Rio Brazos Road, Aztec, NM 87410 District IV 1220 S. St Francis Dr, Santa Fe, NM 87505

Exhibit 1

State of New Mexico Energy, Minerals and Natural Resources Department Form C-107-B Revised August 1, 2011

OIL CONSERVATION DIVISION

1220 S. St Francis Drive Santa Fe, New Mexico 87505 Submit the original application to the Santa Fe office with one copy to the appropriate District Office.

APPLICATION FOR SURFACE COMMINGLING (DIVERSE OWNERSHIP)

OPERATOR NAME:	Tap Rock Operating				
OPERATOR ADDRESS: 523 Park Point Dr. Suite 200. Golden, CO 80401					
APPLICATION TYPE:					
☐ Pool Commingling ☐Lease	Commingling Pool and Lease Con	mmingling Doff-Lease	Storage and Measur	ement (Only if not Surface	e Commingled)
LEASE TYPE: 🛛 Fe	e 🗌 State 🖂 Fede	ral			
Is this an Amendment to exis	ting Order? Yes No If	"Yes", please include t	he appropriate C	rder No.	
	nagement (BLM) and State Land	l office (SLO) been not	ified in writing o	of the proposed comm	ingling
Yes No					
		DL COMMINGLIN s with the following in			
	Gravities / BTU of	Calculated Gravities /		Calculated Value of	
(1) Pool Names and Codes	Non-Commingled	BTU of Commingled		Commingled	Volumes
	Production	Production		Production	
(2) Are any wells producing a					
	n notified by certified mail of the pro	oposed commingling?	\Box Yes \Box No.		
	IeteringOther (Specify)e the value of production?Yes	□No If "ves". descri	be why commingli	ng should be approved	
(*)		, <u></u> ,		-8	
			G		
		SE COMMINGLIN s with the following in			
(1) Pool Name and Code.	r lease attach sheet	s with the following h			
	e source of supply? ⊠Yes □N	0			
	notified by certified mail of the prop		⊠Yes □N	0	
(4) Measurement type: Mo	etering 🗌 Other (Specify)				
(C) POOL and LEASE COMMINCI INC					
(C) POOL and LEASE COMMINGLING Please attach sheets with the following information					
(1) Complete Sections A and E.					
(1) comprete Security 11 and 1					
	(D) OFF-LEASE ST	ORAGE and MEA			
(1) Is all production from sam			mormation		
 (1) Is an production non-same source of suppry? If it is involved (2) Include proof of notice to all interest owners. 					
(E) ADDITIONAL INFORMATION (for all application types)					
	Please attach sheets with the following information				
(1) A schematic diagram of facility, including legal location.					
 (2) A plat with lease boundaries showing all well and facility locations. Include lease numbers if Federal or State lands are involved. (3) Lease Names, Lease and Well Numbers, and API Numbers. 					
(5) Lease manos, Lease and wen manoers, and minimumoris.					
I hereby certify that the information above is true and complete to the best of my knowledge and belief.					
SIGNATURE: TITLE: <u>Regulatory Analyst</u> DATE: <u>2/1/2021</u>					
SIGNATURE: TITLE: Regulatory Analyst DATE: 2/1/2021					
TYPE OR PRINT NAMEJeff Trlica TELEPHONE NO.:720-772-5910					
E-MAIL ADDRESS: jtrlica	E-MAIL ADDRESS: jtrlica@taprk.com				

•

TAP ROCK RESOURCES, LLC

February 1, 2022



New Mexico Oil Conservation Division 1220 South St. Francis Drive Santa Fe, NM 87505

Re: Application of Tap Rock Operating, LLC for administrative approval for approval to surface commingle (lease commingle) oil and gas production from the spacing units comprised of E/2 Section 18 & E/2 Section 19, Township 25S, Range 36E Lea County, New Mexico (the "Lands")

To Whom This May Concern,

Tap Rock Operating, LLC ("Tap Rock"), OGRID No. 372043, requests to commingle current oil and gas production from five (5) distinct wells located on the Lands and future production from the Lands as described herein. The wells will be metered through individual liquid coriolis flow meters for oil and orifice meters for gas. The gas commingling will occur after individual measurement at each well. Gas exiting each well test flows into one gathering line, as depicted on **Exhibit A**, the gas gathering line. Each well on the Lands will have its own test separator with a coriolis flow meter for oil and orifice meter for gas manufactured and assembled in accordance with the American Gas Association (AGA) specifications. All primary and secondary Electronic Flow Measurement (EFM) equipment is tested and calibrated by a reputable third-party measurement company in accordance with industry specifications.

Gas samples are obtained at the time of the meter testing and calibration and the composition and heating value are determined by a laboratory in accordance with the American Petroleum Institute (API) specifications to ensure accurate volume and energy (MMBTU) determinations.

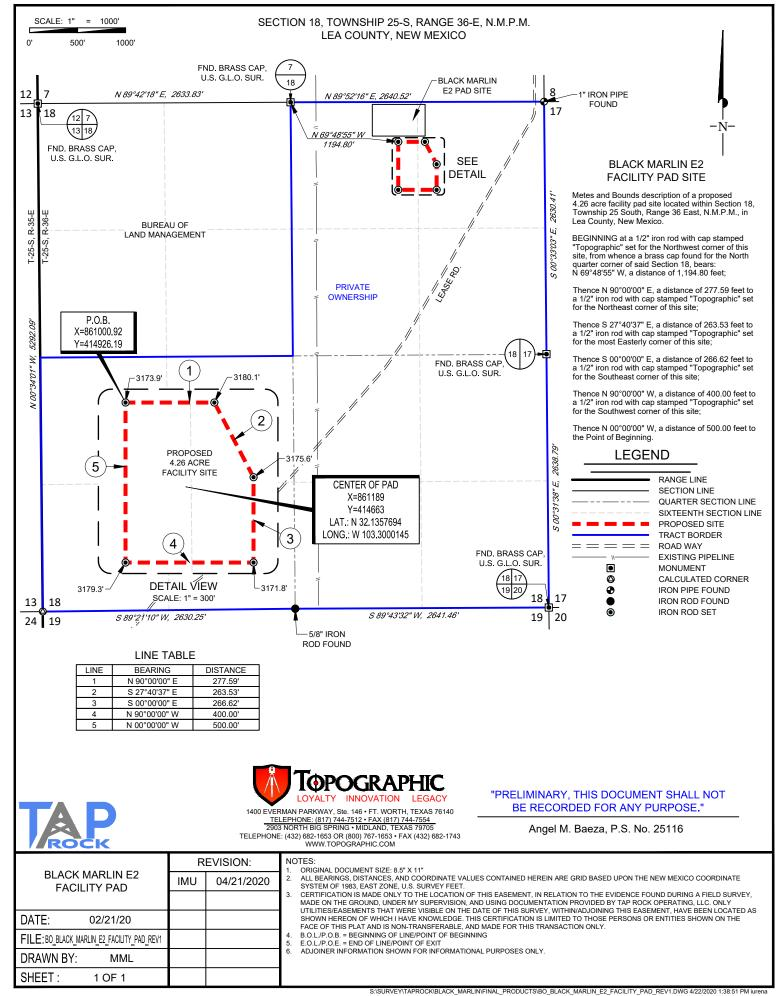
The oil is measured via the coriolis flow meter in accordance with API Chapter 5.6 on each individual well and is calibrated periodically by a third-party measurement company for accuracy. After the oil is individually metered by coriolis flow meters at each well it can be comingled into a heater treater then into the stock tanks or, each well can be isolated into its own individual tank for testing purposes. The gas is measured on a volume and MMBTU basis by an orifice meter on each individual well and supporting EFM equipment in accordance with API Chapter 21.1. The gas is then sent into a gathering line where it is commingled with each of the other well's metered gas. The gathering line is then metered by another orifice meter at the tank battery check meter to show the total volume of gas leaving the tank battery. The tank battery meter is tested and calibrated in accordance with industry specifications and volume and energy and determined on an hourly, daily and monthly basis. Once the gas exits the final tank battery sales check it travels directly into a third-party sales connect meter. The third-party gas gatherer has its own meter that measures the gas for custody transfer and that meter is also calibrated periodically to ensure measurement accuracy.

In conclusion, all the oil and gas produced on the Lands is and will be metered separately at each wellhead and allocated using accurate measurement equipment according to API specifications.

Regards,

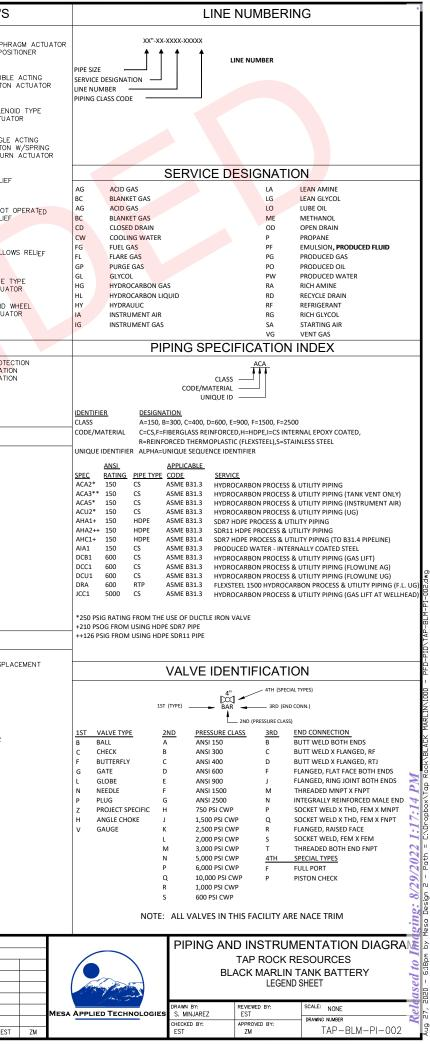
TAP ROCK OPERATING, LLC

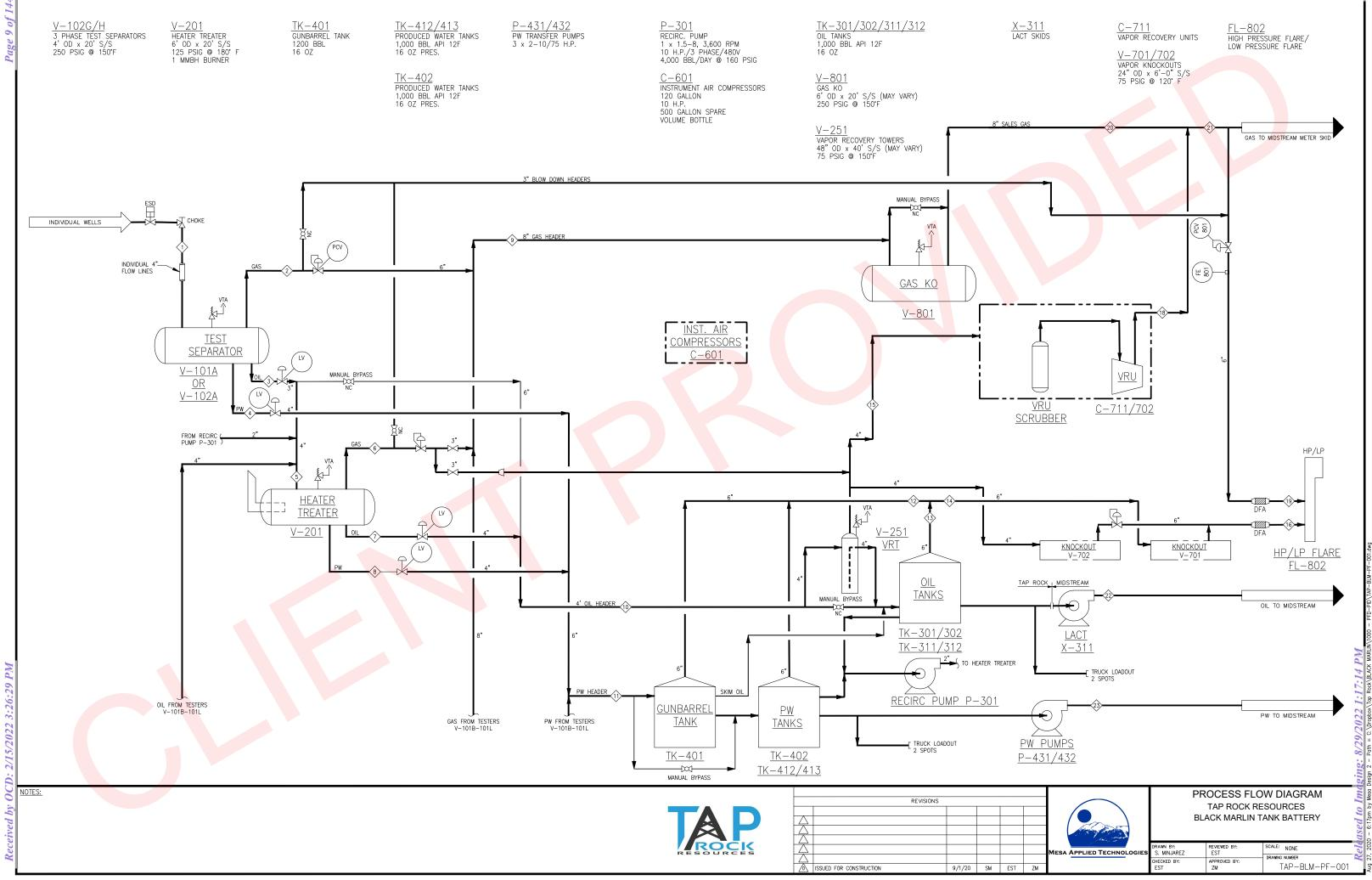
Jeff Trlica Regulatory Analyst



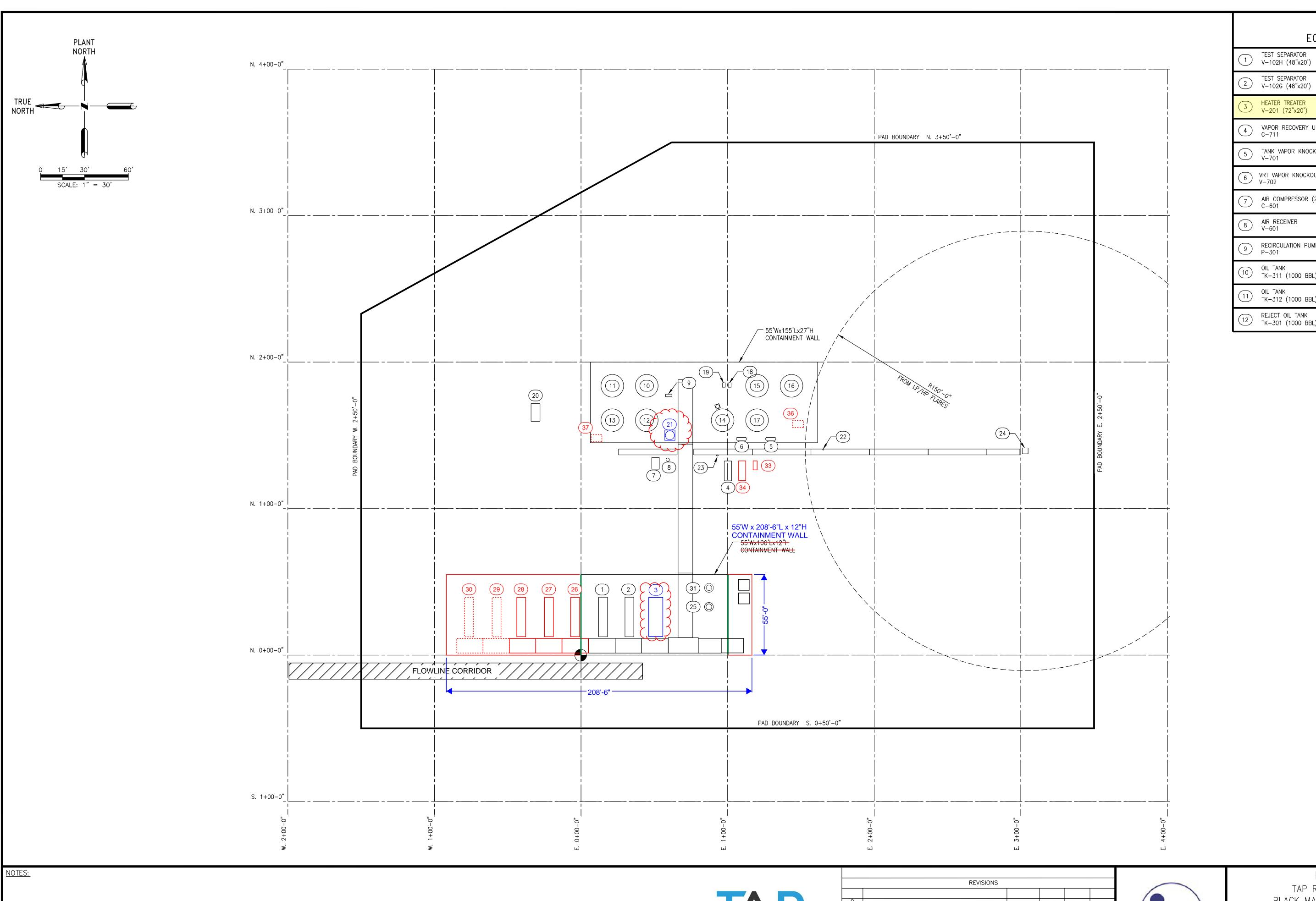
Released to Imaging: 8/29/2022 1:17:14 PM

144	INSTR	UMENTATIO	N LETTER IDEN	TIFICATION		MISCELLA	NEOUS SYMBOLS	VALVES	CON	NTROL VALVE	S / ACTUATOI	RS / P	SV'S
ofi	FIRST LETTER	1		SUCCEEDING LETTERS	1		CONE OR INLINE STRAI	INER 🖂 GATE	Ą	þ	DIGITAL TYPE	0	DIAPH
e 8	MEASURED OR INITIATING VARIABLE	MODIFIER	READOUT OR PASSIVE FUNCTION	OUTPUT FUNCTION	MODIFIER	W/ BALL VALVE			GATE CON		ACTUATOR	T	W/PC
Page	ANALYSIS		ALARM			SPECTACLE BLIND		IER	P 544 695		ACTUATOR W/ HANDWHEEL	₽	DOUB
В	BURNER FLAME		USER'S CHOICE	USER'S CHOICE	USER'S CHOICE			D∎⊂ GLOBE	BALL CON	IROL ['	HANDWHEEL	I	PISTO
С	CONDUCTIVITY (ELEC.)			CONTROL		SPECTACLE BLIND		CHECK			ELECTRO HYDRAULIC ACTUATOR	S	SOLEI ACTU
D	DENSITY (MASS) OR SPECIFIC GRAVITY	DIFFERENTIAL				PADDLE BLIND	H STRAINER W/ BALL VALVE DRAIN	N CHECK WAFER				ر چ	SINGL
E	VOLTAGE		PRIMARY ELEMENT				*	CHECK PISTON			DIAPHRAGM PRESSU BALANCED ACTUATO		PISTO RETU
F	FLOW RATE	RATIO (FRACTION)	-					XX PLUG		Y CONTROL	3-WAY CONTROL	赵	RELI
- F	FLOW RATE	RATIO (FRACTION)					COMPANION FLANGE	BUTTERFLY					THE ETC
G	GAUGING (DIMENSIONAL)		GAUGE, GLASS			LINE REDUCER	OPEN DRAIN OR Y TRAP		PRESSURE SELF CON	REGULAT _{OR} R S	3-WAY SOLENOID RE W/VENT SYMBOL R		PILO RELIE
н	HAND (MANUALLY INITIATED)				HIGH	FLAME ARRESTOR	'			×	AND MANUAL RESE		
I	CURRENT (ELEC.)		INDICATE								3-WAY W/ MANUAL LEVER		BELL
J	POWER	SCAN				E HOSE W/ CONNECTION		ANGLE	M MOTOR TYP	PF \$	3-WAY RELIEF OR		VANE
к	TIME OR TIME-SCHEDULE	TIME RATE OF CHANGE		CONTROL STATION		SP SPECIALITY ITEM	RUPTURE DISK		T ACTUATOR		PRESSURE VACUUM	Ť	ACTU
L	LEVEL		LIGHT (PILOT)		LOW			ANGLE VALVE W/HANDLE OR GAUGE COCK				Т	HAND ACTU
м	MOISTURE OR HUMIDITY OR MOTOR	MOMENTARY			MIDDLE OR INTERMEDIATE	TP TIE IN POINT	ACA BCA SPEC BREAK (PIPING SPEC CHAN						
N	USER'S CHOICE		USER'S CHOICE	USER'S CHOICE	USER'S CHOICE			4-WAY		INSULATIO	N DESI <mark>GN</mark> ATI		
о	USER'S CHOICE	OPERATION	ORIFICE (RESTRICTION)							1		PERSONNEL HEAT CONS COLD CONS	SERVAT
Р	PRESSURE OR VACCUM		POINT (TEST CONNECTION)			PLUG	ABOVE GROUND UG AG NEW EXIS	3 5 3 OR 5 VALVE MANIFOLD	VESSEL OR E	THICKNESS -	TRACE: GT =	GLYCOL	ENTAI
		INTEGRATE OR						—		, 1"⊦	H/ET OT =	ELECTRIC OIL STEAM	
Q	QUANTITY OR EVENT	TOTALIZE	TOTALIZE			FI (VIATIONS		£			
R	REMOTE		RECORD OR PRINT					Viritiono					
s	SPEED OR FREQUENCY	SAFETY	SWITCH			AIP - ABANDON IN PLACE	FL - FAIL LAST	NNF - NORMALLY NO FLOW					
T U	TEMPERATURE		MULTIFUNCTION	TRANSMIT	MULTIFUNCTION	AC – AIR TO CLOSE AO – AIR TO OPEN	FP - FULL PORT HH - HAND HOLE	NO - NORMALLY OPEN OOS - OUT OF SERVICE					
v	VIBRATION			VALVE, DAMPENER OR		BMS – BURNER MGT. SYSTEM CC – CORROSION COUPON	HOA – HAND OFF AUTO HPV – HIGH POINT VENT	PLC – PROGRAMMABLE LOGIC CONTROLLER					
w	WEIGHT OR FORCE		WELL	LOUVER		CSC - CAR SEAL CLOSED	LC - LOCKED CLOSED	P <mark>SD -</mark> PLANT SHUTDOWN RTD - RESISTANCE TEMP					
x	SHUTDOWN	X AXIS	UNCLASSIFIED	UNCLASSIFIED	UNCLASSIFIED	CSO – CAR SEAL OPEN DCS – DISTRIBUTED CONTROL	LLH – LIQUID LEV <mark>EL H</mark> IGH LLL – LIQUID LEV <mark>EL LOW</mark>	DETECTOR RO - RESTRICTION ORIFICE					
Y	EVENT STATE OR PRESENCE	Y AXIS		RELAY, COMPUTE OR CONVERT		SYSTEM ESD - EMERGENCY SHUTDOW	LO – LOCK OPEN LPD – LOW POINT DRAIN	SC - SAMPLE CONNECTION					
_			-			FC – FAIL CLOSE FO – FAIL OPEN	NC - NORMALLY CLOSED	SP – SET POINT SR – STRESS RELIEVE					
z	POSITION OR DIMENSION	Z AXIS		DRIVER, ACTUATER, OR UNCLASSIFIED FINAL CONTROL ELEMENT		FOT - FLAT ON TOP	NNL – NORMAL LIQUID LEVI NIS – NOT IN SERVICE	SV – SOLENOID VALVE					
		INSTRUME	NT IDENTIFICAT	ION			LINE SYMBOLS)		FLOW	ELEMENTS		
	R RED LIGHT	() мо	NTROL ROOM UNTED INSTRUMENT	PROCESS (SYSTEM			PRIMARY LINE	CONTINUATION OF LINE SYMBOL CONTENTS		STRAIGHTENING VANES	$ - \bigcirc - $	POSITIVE FLOW ME	E DISP .TER
		(AC	CCESSIBLE)	(MAIN CON	ITROL ROOM)		SECONDARY LINE	DRAWING TO/FROM			^		
	A AMBER LIGHT		NTROL ROOM UNTED INSTRUMENT	PROCESS SYSTEM	CONTROL		CONNECTION TO PROCESS MECHANICAL LINK OR	EQUIPMENT TO/FROM		INLINE FLOW INDICATOR		DRIFICE ME SR OR JR	IER
		(RE	EAR)	(FIELD MOL	JNTED PLC)		INSTRUMENT AIR SUPPLY	NOT CONTINUED TO ANOTHER DRAWING					
	B BLUE LIGHT		CAL PANEL UNTED INSTRUMENT	SAFETY CO	ONTROL			CONTENTS		OW CONDITIONER	-∕vy c	CORIOLIS M	LILK
	\sim		OMP. PANELS, ETC)		TROL ROOM)		PNEUMATIC TRANSMISSION LINE	EQUIPMENT TO/FROM		RIFICE FLANGE OW METER	8 M	URBINE FL	.OW
M	C CLEAR		CAL PANEL MOUNTED	SAFETY CO	NTROL	-0000	SOFTWARE OR SYSTEM LINK						
0 b			STRUMENT (REAR)	(FIELD MOU	NTED)	× × × × ×	CAPILLARY TUBING	UTILITY CONTINUATION BOX		KCESS FLOW ALVE	M	AGNETIC	R
26:29	VENDOR SUPPL					<u>~~~~~~</u> ~~~~~~~~~~~~~~~~~~~~~~~~~~~~~~	ELECTROMAGNETIC	LINE NUMBER DRAWING TO/FROM		ENTURI FLOW		JLTRA SON	
3:2		=)			SOFTWARE		OR SONIC		ME ME	ETER		LOW METE	л
022					INTERLOCK		HYDRAULIC	CONTINUATION OF INSTRUMENT SYMBOL	D VO ME	DRTEX FLOW		/-CONE FL /ETER	.0W
2/2(< LOW :		DWARE	GROUNDING		FUTURE LINES)INSTRUMENT TO/FM) DRAWING TO/FROM			a /	NNUBAR	
2/1	HEAT TRACED						SKID OR PACKAGE LIMITS			IERMAL DISPERSION OW METER		LOW METE	R
ä								FLOW ARROW					
NOTE	<u>s:</u>										REVISIONS		
(q p													+
eceived													+
Rece								RESOURCES					\pm
										ED FOR CONTRUCTION	9/1/	/20 SM	ES





5/2022 1/2





	REVISIONS			
\triangle				
\triangle				
\triangle				
2	ISSUED FOR REVIEW	11/23/21	NW [\	ALOR
	ISSUED FOR REVIEW	11/23/21	NW [\	ALOR
\triangle	ISSUED FOR CONSTRUCTION	9/1/20	SM	EST

_		and the second second				The second
		MESA APPLIED TECHNOLOGIES	drawn by: S. MINJAREZ	reviewed by: EST	SCALE: 1"=30'-0"	and the second
	ZM		CHECKED BY: EST	approved by: ZM	drawing number BLM—PP—1001	Dalan
			L			I

PLOT PLAN TAP ROCK RESOURCES BLACK MARLIN PRODUCTION PAD

01.dwg
SLM-PP-10
Files
Piping\Motion
MARLIN\3000 -
ck\BLACK
opbox\Tap Ro
þ
نَ =
– Path
Desdam
100008178:08/29/2024e&

	ILITY ENT LIST
)	(13) OIL TANK TK-302 (1000 BBL)
)	(14) GUN BARREL WATER TANK TK-401
	15 PRODUCED WATER TANK TK-412 (1000 BBL)
UNIT	16 PRODUCED WATER TANK TK-413 (1000 BBL)
СКОИТ	17) PRODUCED WATER TANK TK-402 (1000 BBL)
OUT	18 WATER TRANSFER PUMP 1 P-431
(2)	19 WATER TRANSFER PUMP 2 P-432
	20 PIPELINE LACT SKID X-321
JMP	21) VAPOR RECOVERY TOWER V-251 (48" O.D. x 40')
3L)	22 LP/HP FLARE FUEL GAS SCRUBBER V-761
BL)	23 DRIP LEG BLOWCASE BC-701
BL)	24) LP / HP FLARE FL-802
	25 GAS KNOCKOUT V-801 (48"0.D. x 10')
	26 TEST SEPARATOR V-102I (48" X 20')
	27) TEST SEPARATOR V-102J (48" X 20')
	28 TEST SEPARATOR V-102K (48" X 20')
FUTURE	TEST SEPARATOR V402L(48",X 20")
FUTURE FI	30 TEST SEPARATOR V402M (48" X 20")
Ľ.	(31) GAS SWEETENING BUBBLER V-TBD [EXISTING]
	32
	33 BLOWER V-TBD
	34 VAPOR RECOVERY UNIT V-712
	35
FUTURE	DANSERA SMARTPURGE
FUTURE FI	DANSERA SMARTPURGE
L L	

Exhibit 2

Federal Communitization Agreement

Contract No.

THIS AGREEMENT entered into as of the 1st day of September 2020, by and between the parties subscribing, ratifying, or consenting hereto, such parties being hereinafter referred to as "parties hereto."

WITNESSETH:

WHEREAS, the Act of February 25, 1920 (41 Stat. 437), as amended and supplemented, authorizes communitization or drilling agreements communitizing or pooling a Federal oil and gas lease, or any portion thereof, with other lands, whether or not owned by the United States, when separate tracts under such Federal lease cannot be independently developed and operated in conformity with an established well-spacing program for the field or area and such communitization or pooling is determined to be in the public interest; and

WHEREAS, the parties hereto own working, royalty or other leasehold interests, or operating rights under the oil and gas leases and lands subject to this agreement which cannot be independently developed and operated in conformity with the well-spacing program established for the field or area in which said lands are located; and

WHEREAS, the parties hereto desire to communitize and pool their respective mineral interests in lands subject to this agreement for the purpose of developing and producing communitized substances in accordance with the terms and conditions of this agreement:

NOW, THEREFORE, in consideration of the premises and the mutual advantages to the parties hereto, it is mutually covenanted and agreed by and between the parties hereto as follows:

1. The lands covered by this agreement (hereinafter referred to as "communitized area") are described as follows:

<u>Township 25 South, Range 36 East, N.M.P.M.</u> Section 18: E/2E/2 Section 19: E/2E/2 Lea County, New Mexico

Containing 320.00 acres, and this agreement shall include only the **Wolfcamp Formation** underlying said lands and the oil and gas hereafter referred to as "communitized substances," producible from such formation.

- 2. Attached hereto, and made a part of this agreement for all purposes is Exhibit "A", a plat designating the communitized area and, Exhibit "B", designating the operator of the communitized area and showing the acreage, percentage and ownership of oil and gas interests in all lands within the communitized area, and the authorization, if any, for communitizing or pooling any patented or fee lands within the communitized area.
- 3. The Operator of the communitized area shall be Tap Rock Operating, LLC, 523 Park Point Drive Suite 200, Golden, Colorado 80401. All matters of operations shall be governed by the operator under and pursuant to the terms and provisions of this agreement. A successor operator may be designated by the owners of the working interest in the communitized area and four (4) executed copies of a designation of successor operator shall be filed with the Authorized Officer.
- 4. Operator shall furnish the Secretary of the Interior, or his authorized representative, with a log and history of any well drilled on the communitized area, monthly reports of operations, statements of oil and gas sales and royalties and such other reports as are deemed necessary to compute monthly the royalty due the United States, as specified in the applicable oil and gas operating regulations.
- 5. The communitized area shall be developed and operated as an entirety, with the understanding and agreement between the parties hereto that all communitized substances produced there from shall be allocated among the leaseholds comprising said area in the proportion that the acreage interest of each leasehold bears to the entire acreage interest committed to this agreement.

All proceeds, 8/8ths, attributed to unleased Federal or Indian lands included within the CA area are to be paid into the appropriate Unleased Lands Account or Indian Trust Account by the designated operator until the land is leased or ownership is established.

6. The royalties payable on communitized substances allocated to the individual leases comprising the communitized area and the rentals provided for in said leases shall be determined and paid on the basis prescribed in each of the individual leases. Payments of rentals under the terms of leases subject to this agreement shall not be affected by this agreement except as provided for under the terms and provisions of said leases or as may herein be otherwise provided. Except as herein modified and changed, the oil and gas leases subject to this agreement shall remain in full force and effect as originally made and issued. It is agreed that for any Federal lease bearing a sliding- or step-scale rate of royalty, such rate shall be determined separately as to production from each communitization agreement to which such lease may be committed, and separately as to any noncommunitized lease production, provided, however, as to leases where the rate of royalty for gas is based on total lease production per day,

such rate shall be determined by the sum of all communitized production allocated to such a lease plus any noncommunitized lease production.

- 7. There shall be no obligation on the lessees to offset any well or wells completed in the same formation as covered by this agreement on separate component tracts into which the communitized area is now or may hereafter be divided, nor shall any lessee be required to measure separately communitized substances by reason of the diverse ownership thereof, but the lessees hereto shall not be released from their obligation to protect said communitized area from drainage of communitized substances by a well or wells which may be drilled offsetting said area.
- 8. The commencement, completion, continued operation, or production of a well or wells for communitized substances on the communitized area shall be construed and considered as the commencement, completion, continued operation, or production on each and all of the lands within and comprising said communitized area, and operations or production pursuant to this agreement shall be deemed to be operations or production as to each lease committed hereto.
- 9. Production of communitized substances and disposal thereof shall be in conformity with allocation, allotments, and quotas made or fixed by any duly authorized person or regulatory body under applicable Federal or State statutes. This agreement shall be subject to all applicable Federal and State laws or executive orders, rules and regulations, and no party hereto shall suffer a forfeiture or be liable in damages for failure to comply with any of the provisions of this agreement if such compliance is prevented by, or if such failure results from, compliance with any such laws, orders, rules or regulations.
- The date of this agreement is September 1, 2020, and it shall become effective as 10. of this date or from the onset of production of communitized substances, whichever is earlier upon execution by the necessary parties, notwithstanding the date of execution, and upon approval by the Secretary of the Interior or by his duly authorized representative, and shall remain in force and effect for a period of 2 years and for as long as communitized substances are, or can be, produced from the communitized area in paying quantities: Provided, that prior to production in paying quantities from the communitized area and upon fulfillment of all requirements of the Secretary of the Interior, or his duly authorized representative, with respect to any dry hole or abandoned well, this agreement may be terminated at any time by mutual agreement of the parties hereto. This agreement shall not terminate upon cessation of production if, within 60 days thereafter, reworking or drilling operations on the communitized area are commenced and are thereafter conducted with reasonable diligence during the period of nonproduction. The 2year term of this agreement will not in itself serve to extend the term of any Federal lease which would otherwise expire during said period.
- 11. The covenants herein shall be construed to be covenants running with the land with respect to the communitized interests of the parties hereto and their

successors in interests until this agreement terminates and any grant, transfer, or conveyance of any such land or interest subject hereto, whether voluntary or not, shall be and hereby is conditioned upon the assumption of all obligations hereunder by the grantee, transferee, or other successor in interest, and as to Federal land shall be subject to approval by the Secretary of the Interior, or his duly authorized representative.

- 12. It is agreed between the parties hereto that the Secretary of the Interior, or his duly authorized representative, shall have the right of supervision over all Fee and State mineral operations within the communitized area to the extent necessary to monitor production and measurement, and assure that no avoidable loss of hydrocarbons occur in which the United States has an interest pursuant to applicable oil and gas regulations of the Department of the Interior relating to such production and measurement.
- 13. This agreement shall be binding upon the parties hereto and shall extend to and be binding upon their respective heirs, executors, administrators, successors, and assigns.
- 14. This agreement may be executed in any number of counterparts, no one of which needs to be executed by all parties, or may be ratified or consented to by separate instrument, in writing, specifically referring hereto, and shall be binding upon all parties who have executed such a counterpart, ratification or consent hereto with the same force and effect as if all parties had signed the same document.
- 15. <u>Nondiscrimination</u>. In connection with the performance of work under this agreement, the operator agrees to comply with all the provisions of Section 202(1) to (7) inclusive, of Executive Order 11246 (30F.R. 12319), as amended, which are hereby incorporated by reference in this agreement.

<<Remainder of page intentionally left blank, signature page to follow>>

IN WITNESS WHEREOF, the parties hereto have executed this agreement as of the day and year first above written and have set opposite their respective names the date of execution.

OPERATOR:

TAP ROCK OPERATING, LLC

Date: _____

By: <u>Clayton Sporich</u> Title: <u>Executive Vice President of Land & Legal</u>

.

WORKING INTEREST OWNERS AND/OR LESSEES OF RECORD:

Date:	TAP ROCK RESOURCES II, LLC By: Name: Clayton Sporich Title: Executive Vice President of Land & Legal
Date:	VERITAS PERMIAN RESOURCES, LLC By: Name: Title:
ADV Date:	ANCE ENERGY PARTNERS HAT MESA, LLC By: Name: Title:
Date:	THE ESTATE OF LOUISE HEARD KINCAID By: Name: Title:
Date:	THE ESTATE OF C.S. HAM, DECEASED By: Name: Title:

WORKING INTEREST OWNERS AND/OR LESSEES OF RECORD:

TAP ROCK RESOURCES II, LLC

By: Name: <u>Aaron Byrd</u>

Title: Executive Vice President of Operations

VERITAS PERMIAN RESOURCES, LLC

Date: 3/30/2021

By:	alark Schunachen	
Name:	Mark Schumacher	A13
Title:	President a COD	

ADVANCE ENERGY PARTNERS HAT MESA, LLC

Date:	
-------	--

By:	
Name:	
Title:	

THE ESTATE OF LOUISE HEARD KINCAID

Date: _____

By:	
-	
Name:	
Title:	
Thue	

THE ESTATE OF C.S. HAM, DECEASED

Date: _____

By:	
-	
Name:	
Title:	

PB

.

WORKING INTEREST OWNERS AND/OR LESSEES OF RECORD:

TAP ROCK RESOURCES II, LLC

Date:	By: Name: <u>Aaron Byrd</u> Title: <u>Executive Vice President of Operations</u>
Date:	VERITAS PERMIAN RESOURCES, LLC By: Name: Title:
ADV Date: 10/13/20	ANCE ENERGY PARTNERS HAT MESA, LLC By: Name: DAVID A. Scott Title: Vicl - President
Date:	THE ESTATE OF LOUISE HEARD KINCAID By: Name: Title:
Date:	THE ESTATE OF C.S. HAM, DECEASED By: Name: Title:

.

WORKING INTEREST OWNERS AND/OR LESSEES OF RECORD:

TAP ROCK RESOURCES II, LLC

Date:	By: Name: <u>Aaron Byrd</u> Title: <u>Executive Vice President of Operations</u>
	VERITAS PERMIAN RESOURCES, LLC
Date:	By: Name: Title:
	ADVANCE ENERGY PARTNERS HAT MESA, LLC
Date:	By: Name: Title:
	THE ESTATE OF LOUISE HEARD KINCAID
Date: 10/15/2020	By: <u>Eileen Heard</u> Name: <u>Bileen Heard</u> Title: <u>PR, Estate Louise Heard Kincaid</u>
	THE ESTATE OF C.S. HAM, DECEASED
Date:	By: Name: Title:

WORKING INTEREST OWNERS AND/OR LESSEES OF RECORD:

TAP ROCK RESOURCES II, LLC

Date:	By:
	Name: Aaron Byrd
	Title: Executive Vice President of Operations
	VERITAS PERMIAN RESOURCES, LLC
Data	By:
Date:	Name:
	Title:
Date:	ADVANCE ENERGY PARTNERS HAT MESA, LLC By: Name: Title:
	THE ESTATE OF LOUISE HEARD KINCAID
Date:	By:
	Name:
	Title:
	THE ESTATE OF C.S. HAM, DECEASED
MA-11-7020	Marthan De.

Date: 00 11 - 2020

By: Name: _ ARW 3. IF AM IR Sependent Exector RC Title:

Date: 9/15/2020

THE OHIO STATE UNIVERSITY FIC, Agent B By: Janet Yeager, Oil & Gas Administration Name: Farmers National Company, Agent Title: Phone: (918) 895-8034

.

OVERRIDING ROYALTY INTEREST OWNERS:

Constitution Resources II, LP

Viper Energy Partners, LLC

ACKNOWLEDGEMENT

STATE OF Texas) ss. COUNTY OF Sanvary This instrument was acknowledged before me on 2021. by Clayton Sporich as Executive Vice President of Land & Legal of Tap Rock Operating, LLC, a Delaware limited liability company, on behalf of same. (SEAL) CRAIG PAYNTER Notary ID #125972535 My Commission Expires May 2, 2021 2,2021 Notary Public My Commission Expires STATE OF) ss. COUNTY OF 8 anvarv This instrument was acknowledged before me on _ , 2021, by Clayton Sporich as Executive Vice President of Land & Legal of Tap Rock Resources II, LLC, a Delaware limited liability company, on behalf of same. **CRAIG PAYNTER** (SEAL) Notary ID #125972535 My Commission Expires May 2, 2021 12,2021

My Commission Expires

Notary Public

•

STATE OF Texas) COUNTY OF Tarrant) SS.	282.)
This instrument was acknowledged before me on March 30*	<u>,</u> 2020 ; of
by <u>Mark Schimacher</u> as <u>fresident & Coo</u> Veritas Permian Resources, LLC, a <u>Delaloo va</u> LLC	_on
behalf of same.	
(SEAL) JANIE VANZANDT Notary Public, State of Texas Comm. Expires 02-23-2023	
<u>2-23-25</u> My Commission Expires Notary ID 126016112 Notary Public	udt
STATE OF)) ss. COUNTY OF)	
This instrument was acknowledged before me on	, 2020,
	_of
byas Advance Energy Partners Hat Mesa, LLC a on behalf of same.	
(SEAL)	

My Commission Expires

Notary Public

.

_,2020, _of _on
<u>,</u> 2020, _of

(SEAL)

0

My Commission Expires

Choint Notary Public

MELVA DIANNE THORNTON Notary ID #131778316 My Commission Expires October 30, 2022

•

STATE OF Acizona)) ss. COUNTY OF Yuma)	
This instrument was acknowledged before me on October 15 by <u>Eileen Heard</u> as <u>Personal Representative</u> . Estate of Louise Heard Kincaid.	2020, of The
(SEAL) <u>State 14</u> , 2022 My Commission Expires OFFICIAL SEAL ELIZABETH ANNE NORTON Commission # 547172 Notary Public - State of Arizona YUMA COUNTY My Comm. Expires June 14, 2022 My Commission Expires Notary Public	2
STATE OF) SS. COUNTY OF) This instrument was acknowledged before me on byas	_,2020, of The
by as Estate of C.S. Ham, deceased. (SEAL)	_or The

My Commission Expires


Notary Public

STATE OF			
COUNTY OF) ss. _)		
This instrument was acknowledged	before me on		2020, of The
byEstate of Louise Heard Kincaid.	as		
(SEAL)			
My Commission Expires		Notary Public	-
STATE OF TRXAS COUNTY OF AWARWS	_)) ss. _)		
This instrument was acknowledged by <u><u>ATS</u><u>HAMJC</u> Estate of C.S. Ham, deceased.</u>	before me on <u>Sept</u> . _ as <u>independ</u>	ember 11 ent Executor	2020, of The
(SEAL)			

02-08-2023

My Commission Expires

Notary Public



STATE OF	Ollahoma)
COUNTY OF_	TUISA) ss.)

This instrument was acknowledged before me on <u>Stortmour</u> <u>15</u>, 2020, by <u>Torret lager</u> as <u>Sr. ASSF Reactionship Monager</u> of The Ohio State University.

(SEAL)

10/30/2023 My Commission Expires

Malle Notary P ublic

ANNA M. MILLER TAR SEAL Notary Public in and for the State of Oklahoma Commission #99017034 My Commission expires 10/30/2023 BLIG

SELF CERTIFICATION STATEMENT FOR COMMUNITIZATION AGREEMENT WORKING INTEREST

COMMUNITIZATION AGREEMENT:

I, the undersigned, hereby certify, on behalf of Tap Rock Operating, LLC, the Operator under the captioned Communitization Agreement, that all working interest owners shown on Exhibit "B" attached to the Communitization Agreement are, to the best of my knowledge, the true and correct owners of the leases committed to the Communitization Agreement, and the consents of the requisite working interest owners have been obtained.

I, further certify that the Communitization Agreement follows the standard form except for Sections 1 and 10.

NAME : PRINTED: Clayton Sporich_ TITLE: Executive Vice President of Land & Legal PHONE: 720.772.5093 EMAIL: csporich@taprk.com

EXHIBIT "A"

Plat of communitized area covering 320.00 acres in Township 25 South, Range 36 East, N.M.P.M. Section 18: E/2E/2 & Section 19: E/2E/2, Lea County, New Mexico

Well Name/No.

Black Marlin Federal Com #204H, #214H

Black Marlin E2E2

Lea
t One Louse
t Two Linuse
Three Lease
t Four
'ed INM 7449

Federal Lease
Fee Lease
Black Marlin E2E2 Horizontal Spacing Unit

TAP

Released to Imaging: 8/29/2022 1:17:14 PM

EXHIBIT "B"

To Communitization Agreement Dated September 1, 2020, embracing the following described land in Township 25 South, Range 36 East, N.M.P.M. Section 18: E/2E/2 & Section 19: E/2E/2, Lea County, New Mexico.

Operator of Communitized Area: Tap Rock Operating, LLC.

DESCRIPTION OF LEASES COMMITTED

Tract No. 1

Lessor: Date: Recording Information: Legal Description:

Number of Acres: Royalty Rate: Current Lessee of Record: Pooling Authority: Overriding Royalty Interest: Working Interest:

Lessor: Date: Recording Information: Legal Description:

Number of Acres: Royalty Rate: Current Lessee of Record: Pooling Authority: Overriding Royalty Interest: Working Interest:

Lessor: Date: Recording Information: Legal Description:

Number of Acres: Royalty Rate: James L. Tucker May 19, 2017 Book 2114, Page 661 Township 25 South, Range 36 East Section 18: NE/4NE/4 40 gross acres 20% Tap Rock Resources II, LLC Yes Constitution Resources II, LP

Tap Rock Resources II, LLC

Michael Harrison Moore June 6, 2017 Book 2111, Page 976 Township 25 South, Range 36 East Section 18: NE/4NE/4 40 gross acres 25% Tap Rock Resources II, LLC Yes N/A

Tap Rock Resources II, LLC

Eileen Heard June 8, 2017 Book 2111, Page 951 Township 25 South, Range 36 East Section 18: NE/4NE/4 40 gross acres 25%

Current Lessee of Record: **Pooling Authority: Overriding Royalty** Interest: Working Interest: Lessor: Date: **Recording Information:** Legal Description: Number of Acres: **Royalty Rate:** Current Lessee of Record: Pooling Authority: **Overriding Royalty** Interest: Working Interest: Lessor: Date: **Recording Information:** Legal Description: Number of Acres: Royalty Rate: Current Lessee of Record: Pooling Authority: **Overriding Royalty** Interest: Working Interest: Lessor: Date: **Recording Information:** Legal Description: Number of Acres: **Royalty Rate:** Current Lessee of Record: **Pooling Authority: Overriding Royalty** Interest: Working Interest:

Tap Rock Resources II, LLC Yes N/A

Tap Rock Resources II, LLC

Jeffrey Frank Skinner June 20, 2017 Book 2114, Page 316 Township 25 South, Range 36 East Section 18: NE/4NE/4 40 gross acres 25% Tap Rock Resources II, LLC Yes N/A

Tap Rock Resources II, LLC

Kay Lynn Skinner June 20, 2017 Book 2117, Page 534 Township 25 South, Range 36 East Section 18: NE/4NE/4 40 gross acres 25% Tap Rock Resources II, LLC Yes N/A

Tap Rock Resources II, LLC

William S. Finn July 14, 2017 Book 2120, Page 471 Township 25 South, Range 36 East Section 18: NE/4NE/4 40 gross acres 25% Tap Rock Resources II, LLC Yes N/A

Tap Rock Resources II, LLC

Lessor:

Bryan T. Finn

Date: Recording Information: Legal Description:

Number of Acres: Royalty Rate: Current Lessee of Record: Pooling Authority: Overriding Royalty Interest: Working Interest:

Lessor: Date: Recording Information: Legal Description:

Number of Acres: Royalty Rate: Current Lessee of Record: Pooling Authority: Overriding Royalty Interest: Working Interest:

Lessor: Date: Recording Information: Legal Description:

Number of Acres: Royalty Rate: Current Lessee of Record: Pooling Authority: Overriding Royalty Interest: Working Interest:

Lessor: Date: Recording Information: Legal Description:

Number of Acres: Royalty Rate: July 14, 2017 Book 2120, Page 472 Township 25 South, Range 36 East Section 18: NE/4NE/4 40 gross acres 25% Tap Rock Resources II, LLC Yes N/A

Tap Rock Resources II, LLC

Nathan N. Stiles July 14, 2017 Book 2120, Page 479 Township 25 South, Range 36 East Section 18: NE/4NE/4 40 gross acres 25% Tap Rock Resources II, LLC Yes N/A

Tap Rock Resources II, LLC

Rebecca A. Crain July 14, 2017 Book 2123, Page 50 Township 25 South, Range 36 East Section 18: NE/4NE/4 40 gross acres 25% Tap Rock Resources II, LLC Yes N/A

Tap Rock Resources II, LLC

Estate of Hazel K. Lefler July 28, 2017 Book 2121, Page 913 Township 25 South, Range 36 East Section 18: NE/4NE/4 40 gross acres 25% Current Lessee of Record: Pooling Authority: Overriding Royalty Interest: Working Interest:

Lessor: Date: Recording Information: Legal Description:

Number of Acres: Royalty Rate: Current Lessee of Record: Pooling Authority: Overriding Royalty Interest: Working Interest:

Lessor: Date: Recording Information: Legal Description:

Number of Acres: Royalty Rate: Current Lessee of Record: Pooling Authority: Overriding Royalty Interest: Working Interest:

Lessor: Date: Recording Information: Legal Description:

Number of Acres: Royalty Rate: Current Lessee of Record: Pooling Authority: Overriding Royalty Interest: Working Interest: Tap Rock Resources II, LLC Yes N/A

Tap Rock Resources II, LLC

Dorothy Hall Ford July 28, 2017 Book 2121, Page 911 Township 25 South, Range 36 East Section 18: NE/4NE/4 40 gross acres 25% Tap Rock Resources II, LLC Yes N/A

Tap Rock Resources II, LLC

Sean Fulton Hall July 28, 2017 Book 2123, Page 61 Township 25 South, Range 36 East Section 18: NE/4NE/4 40 gross acres 25% Tap Rock Resources II, LLC Yes N/A

Tap Rock Resources II, LLC

Charles Hall July 28, 2017 Book 2121, Page 912 Township 25 South, Range 36 East Section 18: NE/4NE/4 40 gross acres 25% Tap Rock Resources II, LLC Yes N/A

Tap Rock Resources II, LLC

Lessor:

Kevin Morris Hall

Date: Recording Information: Legal Description:

Number of Acres: Royalty Rate: Current Lessee of Record: Pooling Authority: Overriding Royalty Interest: Working Interest:

Lessor: Date: Recording Information: Legal Description:

Number of Acres: Royalty Rate: Current Lessee of Record: Pooling Authority: Overriding Royalty Interest: Working Interest:

Lessor: Date: Recording Information: Legal Description:

Number of Acres: Royalty Rate: Current Lessee of Record: Pooling Authority: Overriding Royalty Interest: Working Interest:

Lessor: Date: Recording Information: Legal Description:

Number of Acres: Royalty Rate: Current Lessee of Record: July 28, 2017 Book 2121, Page 919 Township 25 South, Range 36 East Section 18: NE/4NE/4 40 gross acres 25% Tap Rock Resources II, LLC Yes N/A

Tap Rock Resources II, LLC

Jason Hamilton Fowler July 28, 2017 Book 2123, Page 69 Township 25 South, Range 36 East Section 18: NE/4NE/4 40 gross acres 25% Tap Rock Resources II, LLC Yes N/A

Tap Rock Resources II, LLC

Aaron Lee Fowler July 28, 2017 Book 2121, Page 918 Township 25 South, Range 36 East Section 18: NE/4NE/4 40 gross acres 25% Tap Rock Resources II, LLC Yes N/A

Tap Rock Resources II, LLC

Gary Sewell Hall July 28, 2017 Book 2121, Page 917 Township 25 South, Range 36 East Section 18: NE/4NE/4 40 gross acres 25% Tap Rock Resources II, LLC Pooling Authority: Overriding Royalty Interest: Working Interest:

Lessor: Date: Recording Information: Legal Description:

Number of Acres: Royalty Rate: Current Lessee of Record: Pooling Authority: Overriding Royalty Interest: Working Interest:

Lessor:

Date: Recording Information: Legal Description:

Number of Acres: Royalty Rate: Current Lessee of Record: Pooling Authority: Overriding Royalty Interest: Working Interest:

Lessor:

Date: Recording Information: Legal Description:

Number of Acres: Royalty Rate: Current Lessee of Record: Pooling Authority: Overriding Royalty Interest: Working Interest: Yes N/A

Tap Rock Resources II, LLC

Weslaco First United Methodist Church September 5, 2017 Book 2124, Page 500 Township 25 South, Range 36 East Section 18: NE/4NE/4 40 gross acres 25% Tap Rock Resources II, LLC Yes N/A

Tap Rock Resources II, LLC

First United Methodist Church, Panhandle, TX October 17, 2017 Book 2126, Page 152 Township 25 South, Range 36 East Section 18: NE/4NE/4 40 gross acres 25% Tap Rock Resources II, LLC Yes N/A

Tap Rock Resources II, LLC

Blocker Family Trust created by Trust Agreement dated December 15, 1994, DeAlva E. Blocker as Trustee March 30, 2017 Book 2114, Page 656 Township 25 South, Range 36 East Section 18: NE/4NE/4 40 gross acres 20% Tap Rock Resources II, LLC Yes Constitution Resources II, LP

Tap Rock Resources II, LLC

Lessor:

Date: Recording Information: Legal Description:

Number of Acres: Royalty Rate: Current Lessee of Record: Pooling Authority: Overriding Royalty Interest: Working Interest:

Lessor: Date: Recording Information: Legal Description:

Number of Acres: Royalty Rate: Current Lessee of Record: Pooling Authority: Overriding Royalty Interest: Working Interest:

Lessor:

Date: Recording Information: Legal Description:

Number of Acres: Royalty Rate: Current Lessee of Record: Pooling Authority: Overriding Royalty Interest: Working Interest: Bill Kinyon and Gail Kinyon, Co-Trustees of the Bill and Gail Kinyon Revocable Trust under Trust Agreement dated January 15, 1991 April 15, 2017 Book 2114, Page 657 Township 25 South, Range 36 East Section 18: NE/4NE/4 40 gross acres 20% Tap Rock Resources II, LLC Yes Constitution Resources II, LP

Tap Rock Resources II, LLC

The Louise I. Acree Trust June 19, 2017 Book 2122, Page 829 Township 25 South, Range 36 East Section 18: NE/4NE/4 40 gross acres 20% Tap Rock Resources II, LLC Yes Constitution Resources II, LP

Tap Rock Resources II, LLC

Estate of Jill Schwanke, Deceased, Jennie L. Crable, as Personal Representative October 2, 2017 Book 2124, Page 802 Township 25 South, Range 36 East Section 18: NE/4NE/4 40 gross acres 20% Tap Rock Resources II, LLC Yes Constitution Resources II, LP

Tap Rock Resources II, LLC

Lessor:

Meridian 102, LP

Date: Recording Information: Legal Description:

Number of Acres: Royalty Rate: Current Lessee of Record: Pooling Authority: Overriding Royalty Interest: Working Interest:

Lessor:

Date: Recording Information: Legal Description:

Number of Acres: Royalty Rate: Current Lessee of Record: Pooling Authority: Overriding Royalty Interest: Working Interest:

Lessor: Date: Recording Information: Legal Description:

Number of Acres: Royalty Rate: Current Lessee of Record: Pooling Authority: Overriding Royalty Interest: Working Interest:

Lessor:

Date:

June 22, 2017 Book 2117, Page 113 Township 25 South, Range 36 East Section 18: NE/4NE/4 40 gross acres 25% Tap Rock Resources II, LLC Yes N/A

Tap Rock Resources II, LLC

Ryan Moore, Trustee for the Ryan Moore SSMTT GST Exempt Trust and the Ryan Moore SSMTT Non-Exempt Trust, both revised and restated December 22, 2008 November 9, 2017 Book 2125, Page 701 Township 25 South, Range 36 East Section 18: NE/4NE/4 40 gross acres 25% Tap Rock Resources II, LLC Yes N/A

Tap Rock Resources II, LLC

The Haskell Foundation December 4, 2017 Book 2127, Page 214 Township 25 South, Range 36 East Section 18: NE/4NE/4 40 gross acres 25% Tap Rock Resources II, LLC Yes N/A

Tap Rock Resources II, LLC

Norman W. Krouskop, Jr., and Lucy M. Krouskop, as Co-Trustees of Trust B formerly a part of the Krouskop Family Trust December 18, 2017 Recording Information: Legal Description: Number of Acres: Royalty Rate: Current Lessee of Record: Pooling Authority: Overriding Royalty Interest:

Lessor: Date: Recording Information: Legal Description:

Working Interest:

Number of Acres: Royalty Rate: Current Lessee of Record: Pooling Authority: Overriding Royalty Interest: Working Interest:

Lessor: Date: Recording Information: Legal Description:

Number of Acres: Royalty Rate: Current Lessee of Record: Pooling Authority: Overriding Royalty Interest: Working Interest:

Lessor: Date: Recording Information: Legal Description:

Number of Acres: Royalty Rate: Current Lessee of Record: Pooling Authority: Book 2129, Page 12 Township 25 South, Range 36 East Section 18: NE/4NE/4 40 gross acres 25% Tap Rock Resources II, LLC Yes N/A

Tap Rock Resources II, LLC

Jere L. Berry January 2, 2018 Book 2129, Page 329 Township 25 South, Range 36 East Section 18: NE/4NE/4 40 gross acres 25% Tap Rock Resources II, LLC Yes N/A

Tap Rock Resources II, LLC

John W. Brown January 2, 2018 Book 2128, Page 388 Township 25 South, Range 36 East Section 18: NE/4NE/4 40 gross acres 25% Tap Rock Resources II, LLC Yes N/A

Tap Rock Resources II, LLC

James W. Brown January 2, 2018 Book 2129, Page 236 Township 25 South, Range 36 East Section 18: NE/4NE/4 40 gross acres 25% Tap Rock Resources II, LLC Yes Overriding Royalty Interest: Working Interest:

Lessor: Date: Recording Information: Legal Description:

Number of Acres: Royalty Rate: Current Lessee of Record: Pooling Authority: Overriding Royalty Interest: Working Interest:

Lessor: Date: Recording Information: Legal Description:

Number of Acres: Royalty Rate: Current Lessee of Record: Pooling Authority: Overriding Royalty Interest: Working Interest:

Lessor: Date: Recording Information: Legal Description:

Number of Acres: Royalty Rate: Current Lessee of Record: Pooling Authority: Overriding Royalty Interest: Working Interest: N/A

Tap Rock Resources II, LLC

Jo Anne Blount January 2, 2018 Book 2129, Page 13 Township 25 South, Range 36 East Section 18: NE/4NE/4 40 gross acres 25% Tap Rock Resources II, LLC Yes N/A

Tap Rock Resources II, LLC

QEP Energy Company April 1, 2019 Book 2148, Page 696 Township 25 South, Range 36 East Section 18: NE/4NE/4 40 gross acres 25% Tap Rock Resources II, LLC Yes N/A

Tap Rock Resources II, LLC

The Estate of Louise Heard Kincaid Unleased N/A Township 25 South, Range 36 East Section 18: NE/4NE/4 40 gross acres N/A N/A N/A N/A

The Estate of Louise Heard Kincaid

Tract No. 2

Lessor: Date: Recording Information: Legal Description:

Number of Acres: Royalty Rate: Current Lessee of Record: Pooling Authority: Overriding Royalty Interest: Working Interest:

Lessor: Date: Recording Information: Legal Description:

Number of Acres: Royalty Rate: Current Lessee of Record: Pooling Authority: Overriding Royalty Interest: Working Interest:

Lessor: Date: Recording Information: Legal Description:

Number of Acres: Royalty Rate: Current Lessee of Record: Pooling Authority: Overriding Royalty Interest: Working Interest:

Lessor: Date: Recording Information: Legal Description: Michael Harrison Moore June 6, 2017 Book 2111, Page 976 Township 25 South, Range 36 East Section 18: SE/4NE/4 40 gross acres 25% Tap Rock Resources II, LLC Yes N/A

Tap Rock Resources II, LLC

Eileen Heard June 8, 2017 Book 2111, Page 951 Township 25 South, Range 36 East Section 18: SE/4NE/4 40 gross acres 25% Tap Rock Resources II, LLC Yes N/A

Tap Rock Resources II, LLC

Estate of Hazel K. Lefler July 28, 2017 Book 2121, Page 913 Township 25 South, Range 36 East Section 18: SE/4NE/4 40 gross acres 25% Tap Rock Resources II, LLC Yes N/A

Tap Rock Resources II, LLC

Dorothy Hall Ford July 28, 2017 Book 2121, Page 911 Township 25 South, Range 36 East Number of Acres: Royalty Rate: Current Lessee of Record: Pooling Authority: Overriding Royalty Interest: Working Interest:

Lessor: Date: Recording Information: Legal Description:

Number of Acres: Royalty Rate: Current Lessee of Record: Pooling Authority: Overriding Royalty Interest: Working Interest:

Lessor: Date: Recording Information: Legal Description:

Number of Acres: Royalty Rate: Current Lessee of Record: Pooling Authority: Overriding Royalty Interest: Working Interest:

Lessor: Date: Recording Information: Legal Description:

Number of Acres: Royalty Rate: Current Lessee of Record: Pooling Authority: Overriding Royalty Interest: Section 18: SE/4NE/4 40 gross acres 25% Tap Rock Resources II, LLC Yes N/A

Tap Rock Resources II, LLC

Sean Fulton Hall July 28, 2017 Book 2123, Page 61 Township 25 South, Range 36 East Section 18: SE/4NE/4 40 gross acres 25% Tap Rock Resources II, LLC Yes N/A

Tap Rock Resources II, LLC

Charles Hall July 28, 2017 Book 2121, Page 912 Township 25 South, Range 36 East Section 18: SE/4NE/4 40 gross acres 25% Tap Rock Resources II, LLC Yes N/A

Tap Rock Resources II, LLC

Kevin Morris Hall July 28, 2017 Book 2121, Page 919 Township 25 South, Range 36 East Section 18: SE/4NE/4 40 gross acres 25% Tap Rock Resources II, LLC Yes N/A Working Interest:

Lessor: Date: Recording Information: Legal Description:

Number of Acres: Royalty Rate: Current Lessee of Record: Pooling Authority: Overriding Royalty Interest: Working Interest:

Lessor: Date: Recording Information: Legal Description:

Number of Acres: Royalty Rate: Current Lessee of Record: Pooling Authority: Overriding Royalty Interest: Working Interest:

Lessor: Date: Recording Information: Legal Description:

Number of Acres: Royalty Rate: Current Lessee of Record: Pooling Authority: Overriding Royalty Interest: Working Interest:

Lessor: Date: Recording Information: Legal Description: Tap Rock Resources II, LLC

Jason Hamilton Fowler July 28, 2017 Book 2123, Page 69 Township 25 South, Range 36 East Section 18: SE/4NE/4 40 gross acres 25% Tap Rock Resources II, LLC Yes N/A

Tap Rock Resources II, LLC

Aaron Lee Fowler July 28, 2017 Book 2121, Page 918 Township 25 South, Range 36 East Section 18: SE/4NE/4 40 gross acres 25% Tap Rock Resources II, LLC Yes N/A

Tap Rock Resources II, LLC

Gary Sewell Hall July 28, 2017 Book 2121, Page 917 Township 25 South, Range 36 East Section 18: SE/4NE/4 40 gross acres 25% Tap Rock Resources II, LLC Yes N/A

Tap Rock Resources II, LLC

Christopher Chesser August 23, 2017 Book 2121, Page 884 Township 25 South, Range 36 East Section 18: SE/4NE/4 Number of Acres: Royalty Rate: Current Lessee of Record: Pooling Authority: Overriding Royalty Interest: Working Interest:

Lessor: Date: Recording Information: Legal Description:

Number of Acres: Royalty Rate: Current Lessee of Record: Pooling Authority: Overriding Royalty Interest: Working Interest:

Lessor: Date: Recording Information: Legal Description:

Number of Acres: Royalty Rate: Current Lessee of Record: Pooling Authority: Overriding Royalty Interest: Working Interest:

Lessor:

Date: Recording Information: Legal Description:

Number of Acres: Royalty Rate: Current Lessee of Record: Pooling Authority: Overriding Royalty Interest: 40 gross acres 25% Tap Rock Resources II, LLC Yes N/A

Tap Rock Resources II, LLC

David Chesser August 23, 2017 Book 2121, Page 883 Township 25 South, Range 36 East Section 18: SE/4NE/4 40 gross acres 25% Tap Rock Resources II, LLC Yes N/A

Tap Rock Resources II, LLC

Weslaco First United Methodist Church September 5, 2017 Book 2124, Page 500 Township 25 South, Range 36 East Section 18: SE/4NE/4 40 gross acres 25% Tap Rock Resources II, LLC Yes N/A

Tap Rock Resources II, LLC

First United Methodist Church, Panhandle, TX October 17, 2017 Book 2126, Page 152 Township 25 South, Range 36 East Section 18: SE/4NE/4 40 gross acres 25% Tap Rock Resources II, LLC Yes N/A Working Interest:

Lessor:

Date: Recording Information: Legal Description:

Number of Acres: Royalty Rate: Current Lessee of Record: Pooling Authority: Overriding Royalty Interest: Working Interest:

Lessor:

Date: Recording Information: Legal Description:

Number of Acres: Royalty Rate: Current Lessee of Record: Pooling Authority: Overriding Royalty Interest: Working Interest:

Lessor: Date: Recording Information: Legal Description:

Number of Acres: Royalty Rate: Current Lessee of Record: Pooling Authority: Overriding Royalty Interest: Working Interest: Tap Rock Resources II, LLC

Blocker Family Trust created by Trust Agreement dated December 15, 1994, DeAlva E. Blocker as Trustee March 30, 2017 Book 2114, Page 656 Township 25 South, Range 36 East Section 18: SE/4NE/4 40 gross acres 20% Tap Rock Resources II, LLC Yes Constitution Resources II, LP

Tap Rock Resources II, LLC

Bill Kinyon and Gail Kinyon, Co-Trustees of the Bill and Gail Kinyon Revocable Trust under Trust Agreement dated January 15, 1991 April 15, 2017 Book 2114, Page 657 Township 25 South, Range 36 East Section 18: SE/4NE/4 40 gross acres 20% Tap Rock Resources II, LLC Yes Constitution Resources II, LP

Tap Rock Resources II, LLC

The Louise I. Acree Trust June 19, 2017 Book 2122, Page 829 Township 25 South, Range 36 East Section 18: SE/4NE/4 40 gross acres 20% Tap Rock Resources II, LLC Yes Constitution Resources II, LP

Tap Rock Resources II, LLC

506-010

Lessor: Date: Recording Information: Legal Description:

Number of Acres: Royalty Rate: Current Lessee of Record: Pooling Authority: Overriding Royalty Interest: Working Interest:

Lessor: Date: Recording Information:

Legal Description:

Number of Acres: Royalty Rate: Current Lessee of Record: Pooling Authority: Overriding Royalty Interest: Working Interest:

Lessor:

Date: Recording Information: Legal Description:

Number of Acres: Royalty Rate: Current Lessee of Record: Pooling Authority: Overriding Royalty Interest: Working Interest: Meridian 102, LP June 22, 2017 Book 2117, Page 113 Township 25 South, Range 36 East Section 18: SE/4NE/4 40 gross acres 25% Tap Rock Resources II, LLC Yes N/A

Tap Rock Resources II, LLC

Kimberly Anne Caylor March 13, 2013 Book 1835, Page 288 Amendment Book 2102, Page 757 Township 25 South, Range 36 East Section 18: SE/4NE/4 40 gross acres 18.75% Advance Energy Partners Hat Mesa, LLC Yes Viper Energy Partners, LLC

Advance Energy Partners Hat Mesa, LLC

Ryan Moore, Trustee for the Ryan Moore SSMTT GST Exempt Trust and the Ryan Moore SSMTT Non-Exempt Trust, both revised and restated December 22, 2008 November 9, 2017 Book 2125, Page 701 Township 25 South, Range 36 East Section 18: SE/4NE/4 40 gross acres 25% Tap Rock Resources II, LLC Yes N/A

Tap Rock Resources II, LLC

Norman W. Krouskop, Jr., and Lucy M. Krouskop, as Co-Trustees of Trust B

Lessor:

	formerly a part of the Krouskop Family Trust
Date:	December 18, 2017
Recording Information:	Book 2129, Page 12
Legal Description:	Township 25 South, Range 36 East
2-6	Section 18: SE/4NE/4
Number of Acres:	40 gross acres
Royalty Rate:	25%
Current Lessee of Record:	Tap Rock Resources II, LLC
Pooling Authority:	Yes
Overriding Royalty	N/A
Interest:	
Working Interest:	Tap Rock Resources II, LLC
-	

Lessor: Date: Recording Information: Legal Description:

Number of Acres: Royalty Rate: Current Lessee of Record: Pooling Authority: Overriding Royalty Interest: Working Interest: The Estate of Louise Heard Kincaid Unleased N/A Township 25 South, Range 36 East Section 18: SE/4NE/4 40 gross acres N/A N/A N/A N/A

The Estate of Louise Heard Kincaid

Tract No. 3

Lessor: Date: Recording Information: Legal Description:

Number of Acres: Royalty Rate: Current Lessee of Record: Pooling Authority: Overriding Royalty Interest: Working Interest:

Lessor: Date: Recording Information: Legal Description: Southwestern Baptist Theological Seminary June 6, 2017 Book 2117, Page 605 Township 25 South, Range 36 East Section 18: E/2SE/4 80 gross acres 25% Tap Rock Resources II, LLC Yes N/A

Tap Rock Resources II, LLC

Eileen Heard June 8, 2017 Book 2111, Page 951 Township 25 South, Range 36 East

Royalty Rate: Current Lessee of Record: Pooling Authority: **Overriding Royalty** Interest: Working Interest: Lessor: Date: **Recording Information:** Legal Description: Number of Acres: **Royalty Rate:** Current Lessee of Record: Pooling Authority: **Overriding Royalty** Interest: Working Interest: Lessor: Date: **Recording Information:** Legal Description:

Number of Acres:

Number of Acres: Royalty Rate: Current Lessee of Record: Pooling Authority: Overriding Royalty Interest: Working Interest:

Lessor: Date: Recording Information: Legal Description:

Number of Acres: Royalty Rate: Current Lessee of Record: Pooling Authority: Overriding Royalty Interest: Section 18: E/2SE/4 80 gross acres 25% Tap Rock Resources II, LLC Yes N/A

Tap Rock Resources II, LLC

Texas Tech University July 5, 2017 Book 2121, Page 922 Township 25 South, Range 36 East Section 18: E/2SE/4 80 gross acres 25% Tap Rock Resources II, LLC Yes N/A

Tap Rock Resources II, LLC

Estate of Hazel K. Lefler July 28, 2017 Book 2121, Page 913 Township 25 South, Range 36 East Section 18: E/2SE/4 80 gross acres 25% Tap Rock Resources II, LLC Yes N/A

Tap Rock Resources II, LLC

Dorothy Hall Ford July 28, 2017 Book 2121, Page 911 Township 25 South, Range 36 East Section 18: E/2SE/4 80 gross acres 25% Tap Rock Resources II, LLC Yes N/A Working Interest:

Lessor: Date: Recording Information: Legal Description:

Number of Acres: Royalty Rate: Current Lessee of Record: Pooling Authority: Overriding Royalty Interest: Working Interest:

Lessor: Date: Recording Information: Legal Description:

Number of Acres: Royalty Rate: Current Lessee of Record: Pooling Authority: Overriding Royalty Interest: Working Interest:

Lessor: Date: Recording Information: Legal Description:

Number of Acres: Royalty Rate: Current Lessee of Record: Pooling Authority: Overriding Royalty Interest: Working Interest:

Lessor: Date: Recording Information: Legal Description: Tap Rock Resources II, LLC

Sean Fulton Hall July 28, 2017 Book 2123, Page 61 Township 25 South, Range 36 East Section 18: E/2SE/4 80 gross acres 25% Tap Rock Resources II, LLC Yes N/A

Tap Rock Resources II, LLC

Charles Hall July 28, 2017 Book 2121, Page 912 Township 25 South, Range 36 East Section 18: E/2SE/4 80 gross acres 25% Tap Rock Resources II, LLC Yes N/A

Tap Rock Resources II, LLC

Kevin Morris Hall July 28, 2017 Book 2121, Page 919 Township 25 South, Range 36 East Section 18: E/2SE/4 80 gross acres 25% Tap Rock Resources II, LLC Yes N/A

Tap Rock Resources II, LLC

Jason Hamilton Fowler July 28, 2017 Book 2123, Page 69 Township 25 South, Range 36 East Section 18: E/2SE/4 Number of Acres: Royalty Rate: Current Lessee of Record: Pooling Authority: Overriding Royalty Interest: Working Interest:

Lessor: Date: Recording Information: Legal Description:

Number of Acres: Royalty Rate: Current Lessee of Record: Pooling Authority: Overriding Royalty Interest: Working Interest:

Lessor: Date: Recording Information: Legal Description:

Number of Acres: Royalty Rate: Current Lessee of Record: Pooling Authority: Overriding Royalty Interest: Working Interest:

Lessor: Date: Recording Information: Legal Description:

Number of Acres: Royalty Rate: Current Lessee of Record: Pooling Authority: Overriding Royalty Interest: Working Interest: 80 gross acres 25% Tap Rock Resources II, LLC Yes N/A

Tap Rock Resources II, LLC

Aaron Lee Fowler July 28, 2017 Book 2121, Page 918 Township 25 South, Range 36 East Section 18: E/2SE/4 80 gross acres 25% Tap Rock Resources II, LLC Yes N/A

Tap Rock Resources II, LLC

Gary Sewell Hall July 28, 2017 Book 2121, Page 917 Township 25 South, Range 36 East Section 18: E/2SE/4 80 gross acres 25% Tap Rock Resources II, LLC Yes N/A

Tap Rock Resources II, LLC

Weslaco First United Methodist Church September 5, 2017 Book 2124, Page 500 Township 25 South, Range 36 East Section 18: E/2SE/4 80 gross acres 25% Tap Rock Resources II, LLC Yes N/A

Tap Rock Resources II, LLC

Lessor:

Date: Recording Information: Legal Description:

Number of Acres: Royalty Rate: Current Lessee of Record: Pooling Authority: Overriding Royalty Interest: Working Interest:

Lessor: Date: Recording Information: Legal Description:

Number of Acres: Royalty Rate: Current Lessee of Record: Pooling Authority: Overriding Royalty Interest: Working Interest:

Lessor: Date: Recording Information: Legal Description:

Number of Acres: Royalty Rate: Current Lessee of Record: Pooling Authority: Overriding Royalty Interest: Working Interest:

Lessor:

Date: Recording Information: First United Methodist Church, Panhandle, TX October 17, 2017 Book 2126, Page 152 Township 25 South, Range 36 East Section 18: E/2SE/4 80 gross acres 25% Tap Rock Resources II, LLC Yes N/A

Tap Rock Resources II, LLC

Tommy A. Singleton October 25, 2017 Book 2125, Page 47 Township 25 South, Range 36 East Section 18: E/2SE/4 80 gross acres 25% Tap Rock Resources II, LLC Yes N/A

Tap Rock Resources II, LLC

Margaret Singleton Hollowell October 25, 2017 Book 2125, Page 48 Township 25 South, Range 36 East Section 18: E/2SE/4 80 gross acres 25% Tap Rock Resources II, LLC Yes N/A

Tap Rock Resources II, LLC

Blocker Family Trust created by Trust Agreement dated December 15, 1994, DeAlva E. Blocker as Trustee March 30, 2017 Book 2114, Page 656 Legal Description:

Number of Acres: Royalty Rate: Current Lessee of Record: Pooling Authority: Overriding Royalty Interest: Working Interest:

Lessor:

Date: Recording Information: Legal Description:

Number of Acres: Royalty Rate: Current Lessee of Record: Pooling Authority: Overriding Royalty Interest: Working Interest:

Lessor: Date: Recording Information: Legal Description:

Number of Acres: Royalty Rate: Current Lessee of Record: Pooling Authority: Overriding Royalty Interest: Working Interest:

Lessor: Date: Recording Information: Legal Description:

Number of Acres: Royalty Rate: Township 25 South, Range 36 East Section 18: E/2SE/4 80 gross acres 20% Tap Rock Resources II, LLC Yes Constitution Resources II, LP

Tap Rock Resources II, LLC

Bill Kinyon and Gail Kinyon, Co-Trustees of the Bill and Gail Kinyon Revocable Trust under Trust Agreement dated January 15, 1991 April 15, 2017 Book 2114, Page 657 Township 25 South, Range 36 East Section 18: E/2SE/4 80 gross acres 20% Tap Rock Resources II, LLC Yes Constitution Resources II, LP

Tap Rock Resources II, LLC

Nancy I. Farmer June 14, 2017 Book 2121, Page 836 Township 25 South, Range 36 East Section 18: E/2SE/4 80 gross acres 25% Tap Rock Resources II, LLC Yes N/A

Tap Rock Resources II, LLC

J. L. Burke, III June 14, 2017 Book 2121, Page 847 Township 25 South, Range 36 East Section 18: E/2SE/4 80 gross acres 25% Current Lessee of Record: Pooling Authority: Overriding Royalty Interest: Working Interest:

Lessor: Date: Recording Information: Legal Description:

Number of Acres: Royalty Rate: Current Lessee of Record: Pooling Authority: Overriding Royalty Interest: Working Interest:

Lessor: Date: Recording Information: Legal Description:

Number of Acres: Royalty Rate: Current Lessee of Record: Pooling Authority: Overriding Royalty Interest: Working Interest:

Lessor: Date: Recording Information: Legal Description:

Number of Acres: Royalty Rate: Current Lessee of Record: Pooling Authority: Overriding Royalty Interest: Working Interest: Tap Rock Resources II, LLC Yes N/A

Tap Rock Resources II, LLC

Marilyn Burke Salter June 15, 2017 Book 2121, Page 826 Township 25 South, Range 36 East Section 18: E/2SE/4 80 gross acres 25% Tap Rock Resources II, LLC Yes N/A

Tap Rock Resources II, LLC

Beverly B. Blair June 15, 2017 Book 2121, Page 842 Township 25 South, Range 36 East Section 18: E/2SE/4 80 gross acres 25% Tap Rock Resources II, LLC Yes N/A

Tap Rock Resources II, LLC

The Louise I. Acree Trust June 19, 2017 Book 2122, Page 829 Township 25 South, Range 36 East Section 18: E/2SE/4 80 gross acres 20% Tap Rock Resources II, LLC Yes Constitution Resources II, LP

Tap Rock Resources II, LLC

Lessor: Date: Recording Information: Legal Description:

Number of Acres: Royalty Rate: Current Lessee of Record: Pooling Authority: Overriding Royalty Interest: Working Interest:

Lessor: Date: Recording Information: Legal Description:

Number of Acres: Royalty Rate: Current Lessee of Record: Pooling Authority: Overriding Royalty Interest: Working Interest:

Lessor: Date: Recording Information: Legal Description:

Number of Acres: Royalty Rate: Current Lessee of Record: Pooling Authority: Overriding Royalty Interest: Working Interest:

Lessor: Date: Recording Information: Legal Description:

Number of Acres: Royalty Rate: Sherri Singleton Ross June 26, 2017 Book 2121, Page 838 Township 25 South, Range 36 East Section 18: E/2SE/4 80 gross acres 20% Tap Rock Resources II, LLC Yes Constitution Resources II, LP

Tap Rock Resources II, LLC

Robert A. Singleton August 24, 2017 Book 2122, Page 843 Township 25 South, Range 36 East Section 18: E/2SE/4 80 gross acres 25% Tap Rock Resources II, LLC Yes N/A

Tap Rock Resources II, LLC

D. Ann Widmayer June 12, 2017 Book 2112, Page 744 Township 25 South, Range 36 East Section 18: E/2SE/4 80 gross acres 20% Veritas Permian Resources, LLC Yes N/A

Veritas Permian Resources, LLC

University of the Southwest June 28, 2017 Book 2116, Page 415 Township 25 South, Range 36 East Section 18: E/2SE/4 80 gross acres 25%

•

Current Lessee of Record: Pooling Authority:	Tap Rock Resources II, LLC Yes
Overriding Royalty	N/A
Interest:	Ter Deals Decourses U. L.I.C.
Working Interest:	Tap Rock Resources II, LLC
T	Kimberly Anna Caylor
Lessor:	Kimberly Anne Caylor
Date:	March 13, 2013
Recording Information:	Book 1835, Page 288
	Amendment Book 2102, Page 757
Legal Description:	Township 25 South, Range 36 East
	Section 18: E/2SE/4
Number of Acres:	80 gross acres
Royalty Rate:	18.75%
Current Lessee of Record:	Advance Energy Partners Hat Mesa, LLC
Pooling Authority:	Yes
Overriding Royalty	Viper Energy Partners, LLC
Interest:	
Working Interest:	Advance Energy Partners Hat Mesa, LLC
Lessor:	Norman W. Krouskop, Jr., and Lucy M.
	Krouskop, as Co-Trustees of Trust B
	formerly a part of the Krouskop Family
	Trust
Date:	December 18, 2017
Recording Information:	Book 2129, Page 12
Legal Description:	Township 25 South, Range 36 East
0	Section 18: E/2SE/4
Number of Acres:	80 gross acres
Royalty Rate:	25%
Current Lessee of Record:	Tap Rock Resources II, LLC
Pooling Authority:	Yes
Overriding Royalty	N/A
Interest:	
Working Interest:	Tap Rock Resources II, LLC
Lessor:	The Board of Regents of the Texas A&M
L03501.	University System, an agency of the State of
	Texas, for the benefit of West Texas A&M
	University f/k/a West Texas State University
Date:	May 1, 2019
Recording Information:	Book 2150, Page 539
Legal Description:	Township 25 South, Range 36 East
Legal Description.	Section 18: E/2SE/4
Number of Acres:	80 gross acres
	25%
Royalty Rate:	2370

Released to Imaging: 8/29/2022 1:17:14 PM

•

Current Lessee of Record:	Tap Rock Resources II, LLC
Pooling Authority:	Yes
Overriding Royalty	N/A
Interest:	
Working Interest:	Tap Rock Resources II, LLC
Lessor:	The Estate of C.S. Ham
Date:	Unleased
Recording Information:	N/A
Legal Description:	Township 25 South, Range 36 East Section 18: E/2SE/4
Number of Acres:	80 gross acres
Royalty Rate:	N/Ă
Current Lessee of Record:	N/A
Pooling Authority:	N/A
Overriding Royalty	N/A
Interest:	
Working Interest:	The Estate of C.S. Ham
Lessor:	The Estate of Louise Heard Kincaid
Date:	Unleased
Recording Information:	N/A
Legal Description:	Township 25 South, Range 36 East
Legal Description.	Section 18: E/2SE/4
Number of Acres:	80 gross acres
Royalty Rate:	N/A
Current Lessee of Record:	N/A
Pooling Authority:	N/A
Overriding Royalty	N/A
Interest:	
Working Interest:	The Estate of Louise Heard Kincaid
working interest.	
Lessor:	The Ohio State University
Date:	Unleased
Recording Information:	N/A
Legal Description:	Township 25 South, Range 36 East
	Section 18: E/2SE/4
Number of Acres:	80 gross acres
Royalty Rate:	N/A
Current Lessee of Record:	N/A
Pooling Authority:	N/A
Overriding Royalty	N/A
Interest:	
Working Interest:	The Ohio State University

Tract No. 4

Federal Lease No.: Lessor: Date: Recording Information: Legal Description:

Number of Acres: Royalty Rate: Current Lessee of Record: Overriding Royalty Interest:

Record Title: Working Interest: NMNM 127449 United States of America December 1, 2011 Book 2140, Page 910 Township 25 South, Range 36 East Section 19: E/2E/2 160 gross acres 12.5% EOG Resources Inc. Franklin Mountain Royalty Investments, LLC; Prevail Energy, LLC; Rheiner Holdings, LLC; Monticello Minerals, LLC; Cayuga Royalties EOG Resources Inc. Tap Rock Resources II, LLC

•

RECAPITULATION

Tract No.	No. of Acres Committed	Percentage of Interest in Communitized Area
1	40	12.500000%
2	40	12.500000%
3	80	25.000000%
4	160	50.00000%
Total	320	100.0000%

Federal Communitization Agreement

Contract No.

THIS AGREEMENT entered into as of the 1st day of September 2020, by and between the parties subscribing, ratifying, or consenting hereto, such parties being hereinafter referred to as "parties hereto."

WITNESSETH:

WHEREAS, the Act of February 25, 1920 (41 Stat. 437), as amended and supplemented, authorizes communitization or drilling agreements communitizing or pooling a Federal oil and gas lease, or any portion thereof, with other lands, whether or not owned by the United States, when separate tracts under such Federal lease cannot be independently developed and operated in conformity with an established well-spacing program for the field or area and such communitization or pooling is determined to be in the public interest; and

WHEREAS, the parties hereto own working, royalty or other leasehold interests, or operating rights under the oil and gas leases and lands subject to this agreement which cannot be independently developed and operated in conformity with the well-spacing program established for the field or area in which said lands are located; and

WHEREAS, the parties hereto desire to communitize and pool their respective mineral interests in lands subject to this agreement for the purpose of developing and producing communitized substances in accordance with the terms and conditions of this agreement:

NOW, THEREFORE, in consideration of the premises and the mutual advantages to the parties hereto, it is mutually covenanted and agreed by and between the parties hereto as follows:

1. The lands covered by this agreement (hereinafter referred to as "communitized area") are described as follows:

Township 25 South, Range 36 East, N.M.P.M. Section 18: W/2E/2 Section 19: W/2E/2 Lea County, New Mexico

Containing 320.00 acres, and this agreement shall include only the **Wolfcamp Formation** underlying said lands and the oil and gas hereafter referred to as "communitized substances," producible from such formation.

- 2. Attached hereto, and made a part of this agreement for all purposes is Exhibit "A", a plat designating the communitized area and, Exhibit "B", designating the operator of the communitized area and showing the acreage, percentage and ownership of oil and gas interests in all lands within the communitized area, and the authorization, if any, for communitizing or pooling any patented or fee lands within the communitized area.
- 3. The Operator of the communitized area shall be Tap Rock Operating, LLC, 523 Park Point Drive Suite 200, Golden, Colorado 80401. All matters of operations shall be governed by the operator under and pursuant to the terms and provisions of this agreement. A successor operator may be designated by the owners of the working interest in the communitized area and four (4) executed copies of a designation of successor operator shall be filed with the Authorized Officer.
- 4. Operator shall furnish the Secretary of the Interior, or his authorized representative, with a log and history of any well drilled on the communitized area, monthly reports of operations, statements of oil and gas sales and royalties and such other reports as are deemed necessary to compute monthly the royalty due the United States, as specified in the applicable oil and gas operating regulations.
- 5. The communitized area shall be developed and operated as an entirety, with the understanding and agreement between the parties hereto that all communitized substances produced there from shall be allocated among the leaseholds comprising said area in the proportion that the acreage interest of each leasehold bears to the entire acreage interest committed to this agreement.

All proceeds, 8/8ths, attributed to unleased Federal or Indian lands included within the CA area are to be paid into the appropriate Unleased Lands Account or Indian Trust Account by the designated operator until the land is leased or ownership is established.

6. The royalties payable on communitized substances allocated to the individual leases comprising the communitized area and the rentals provided for in said leases shall be determined and paid on the basis prescribed in each of the individual leases. Payments of rentals under the terms of leases subject to this agreement shall not be affected by this agreement except as provided for under the terms and provisions of said leases or as may herein be otherwise provided. Except as herein modified and changed, the oil and gas leases subject to this agreement shall remain in full force and effect as originally made and issued. It is agreed that for any Federal lease bearing a sliding- or step-scale rate of royalty, such rate shall be determined separately as to production from each communitization agreement to which such lease may be committed, and separately as to any noncommunitized lease production, provided, however, as to leases where the rate of royalty for gas is based on total lease production per day,

such rate shall be determined by the sum of all communitized production allocated to such a lease plus any noncommunitized lease production.

- 7. There shall be no obligation on the lessees to offset any well or wells completed in the same formation as covered by this agreement on separate component tracts into which the communitized area is now or may hereafter be divided, nor shall any lessee be required to measure separately communitized substances by reason of the diverse ownership thereof, but the lessees hereto shall not be released from their obligation to protect said communitized area from drainage of communitized substances by a well or wells which may be drilled offsetting said area.
- 8. The commencement, completion, continued operation, or production of a well or wells for communitized substances on the communitized area shall be construed and considered as the commencement, completion, continued operation, or production on each and all of the lands within and comprising said communitized area, and operations or production pursuant to this agreement shall be deemed to be operations or production as to each lease committed hereto.
- 9. Production of communitized substances and disposal thereof shall be in conformity with allocation, allotments, and quotas made or fixed by any duly authorized person or regulatory body under applicable Federal or State statutes. This agreement shall be subject to all applicable Federal and State laws or executive orders, rules and regulations, and no party hereto shall suffer a forfeiture or be liable in damages for failure to comply with any of the provisions of this agreement if such compliance is prevented by, or if such failure results from, compliance with any such laws, orders, rules or regulations.
- 10. The date of this agreement is September 1, 2020, and it shall become effective as of this date or from the onset of production of communitized substances, whichever is earlier upon execution by the necessary parties, notwithstanding the date of execution, and upon approval by the Secretary of the Interior or by his duly authorized representative, and shall remain in force and effect for a period of 2 years and for as long as communitized substances are, or can be, produced from the communitized area in paying quantities: Provided, that prior to production in paying quantities from the communitized area and upon fulfillment of all requirements of the Secretary of the Interior, or his duly authorized representative, with respect to any dry hole or abandoned well, this agreement may be terminated at any time by mutual agreement of the parties hereto. This agreement shall not terminate upon cessation of production if, within 60 days thereafter, reworking or drilling operations on the communitized area are commenced and are thereafter conducted with reasonable diligence during the period of nonproduction. The 2year term of this agreement will not in itself serve to extend the term of any Federal lease which would otherwise expire during said period.
- 11. The covenants herein shall be construed to be covenants running with the land with respect to the communitized interests of the parties hereto and their

successors in interests until this agreement terminates and any grant, transfer, or conveyance of any such land or interest subject hereto, whether voluntary or not, shall be and hereby is conditioned upon the assumption of all obligations hereunder by the grantee, transferee, or other successor in interest, and as to Federal land shall be subject to approval by the Secretary of the Interior, or his duly authorized representative.

- 12. It is agreed between the parties hereto that the Secretary of the Interior, or his duly authorized representative, shall have the right of supervision over all Fee and State mineral operations within the communitized area to the extent necessary to monitor production and measurement, and assure that no avoidable loss of hydrocarbons occur in which the United States has an interest pursuant to applicable oil and gas regulations of the Department of the Interior relating to such production and measurement.
- 13. This agreement shall be binding upon the parties hereto and shall extend to and be binding upon their respective heirs, executors, administrators, successors, and assigns.
- 14. This agreement may be executed in any number of counterparts, no one of which needs to be executed by all parties, or may be ratified or consented to by separate instrument, in writing, specifically referring hereto, and shall be binding upon all parties who have executed such a counterpart, ratification or consent hereto with the same force and effect as if all parties had signed the same document.
- 15. <u>Nondiscrimination</u>. In connection with the performance of work under this agreement, the operator agrees to comply with all the provisions of Section 202(1) to (7) inclusive, of Executive Order 11246 (30F.R. 12319), as amended, which are hereby incorporated by reference in this agreement.

<<Remainder of page intentionally left blank, signature page to follow>>

IN WITNESS WHEREOF, the parties hereto have executed this agreement as of the day and year first above written and have set opposite their respective names the date of execution.

OPERATOR:

TAP ROCK OPERATING, LLC

Date: _____

By: <u>Clayton Sporich</u> Title: <u>Executive Vice President of Land & Legal</u>

.

WORKING INTEREST OWNERS AND/OR LESSEES OF RECORD:

	TAP ROCK RESOURCES II, LLC
Data	Ву:
Date:	Name: Clayton Sporich
	Title: Executive Vice President of Land & Legal
	EOG RESOURCES, INC
Date:	Ву:
	Name:
	Title:
	THE ESTATE OF LOUISE HEARD KINCAID
Date:	By:
	Name:
	Title:
	ADVANCE ENERGY PARTNERS HAT MESA, LLC
Date:	By:
	Name:
	Title:
	THE OHIO STATE UNIVERSITY
Date:	By:
	Name:
	Title:

WORKING INTEREST OWNERS AND/OR LESSEES OF RECORD:

TAP ROCK RESOURCES II, LLC

Date: 9/28/2020

By:

Name: Aaron Byrd Title: Executive Vice President of Operations

EOG RESOURCES, INC

By: Name: Wendy Title: Atom ac

THE ESTATE OF LOUISE HEARD KINCAID

Date:	

By:	
Name:	
Title:	

ADVANCE ENERGY PARTNERS HAT MESA, LLC

Date: _____

By:		
Name:		
Title:		

THE OHIO STATE UNIVERSITY

Date: _____

By:	
Name:	
Title:	

.

WORKING INTEREST OWNERS AND/OR LESSEES OF RECORD:

TAP ROCK RESOURCES II, LLC

Date:	By: Name: <u>Aaron Byrd</u> Title: <u>Executive Vice President of Operations</u>
	EOG RESOURCES, INC
Date:	By: Name: Title:
	THE ESTATE OF LOUISE HEARD KINCAID
Date: 10/15 2020	By: Name: <u>Feilern Hland</u> Title: <u>Personal Representative</u>
	ADVANCE ENERGY PARTNERS HAT MESA, LLC
Date:	By: Name: Title:
	THE OHIO STATE UNIVERSITY
Date:	By:Name:

Title: _____

.

WORKING INTEREST OWNERS AND/OR LESSEES OF RECORD:

TAP ROCK RESOURCES II, LLC

EOG RESOURCES, INC By:
THE ESTATE OF LOUISE HEARD KINCAID By: Name: Title:
ANCE ENERGY PARTNERS HAT MESA, LLC By: Name: DAVID A. Scott Title:

Date: _____

By:	
Name:	
Title:	
The.	

WORKING INTEREST OWNERS AND/OR LESSEES OF RECORD:

TAP ROCK RESOURCES II, LLC

Date:	By: Name: <u>Aaron Byrd</u> Title: <u>Executive Vice President of Operations</u>
	EOG RESOURCES, INC
Date:	By: Name: Title:
	THE ESTATE OF LOUISE HEARD KINCAID
Date:	By: Name: Title:
	ADVANCE ENERGY PARTNERS HAT MESA, LLC
Date:	By: Name: Title:
	THE OHIO STATE UNIVERSITY
Date: 9/15/2010	By: By: Fac FNC Age Name: Janet Yeager, Oil & Gas Administration Title:

Farmers National Company, Agent Phone: (918) 895-8034

OVERRIDING ROYALTY INTEREST OWNERS:

Constitution Resources II, LP

Viper Energy Partners, LLC

KWF Enterprises, LP

HED Enterprises, LP

Exile Royalty Company, LLC

Michael A. Kulenguski

Carol A. Noonan

Aaron Childress

Hunter G. Davis

Franklin Mountain Royalty Investments, LLC

Prevail Energy, LLC

Rheiner Holdings, LLC

Monticello Minerals, LLC

Cayuga Royalties

ACKNOWLEDGEMENT

exas STATE OF) SS. COUNTY OF Junuary 8 2021, This instrument was acknowledged before me on by Clayton Sporich as Executive Vice President of Land & Legal of Tap Rock Operating, LLC, a Delaware limited liability company, on behalf of same. (SEAL) CRAIG PAYNTER Notary ID #125972535 My Commission Expires May 2, 2021 May 2, 2021 My Commission Expires Notary Public STATE OF LEXAS) ss. COUNTY OF This instrument was acknowledged before me on _ ,2021, by Clayton Sporich as Executive Vice President of Land & Legal of Tap Rock Resources II, LLC, a Delaware limited liability company, on behalf of same. CRAIG PAYNTER (SEAL) Notary ID #125972535 My Commission Expires May 2, 2021 11ay 2,2021 Notary Public My Commission Expires

•

STATE OF (Exas)	
COUNTY OF Midland) ss.	
This instrument was acknowledged before me on <u>September 28</u> , 20 by <u>Wendy Jaton</u> as <u>Attorney - In Fact</u> of EOG Resources, Inc, a <u>Delaware</u> <u>Corporation</u> on behalf of same. (SEAL)	
My Commission Expires Maty Public Notary Public	•
STATE OF)) ss.	
COUNTY OF)	
)20,
by as of 7	Гhe
Estate of Louise Heard Kincaid on behalf of same.	
(SEAL)	

My Commission Expires

Notary Public

•

STATE OF Acizona) COUNTY OF Juna) SS.	
This instrument was acknowledged before me or by <u>Eileen Heard</u> as EOG Resources, Inc, a same.	of <u>September 22</u> , 2020, of <u>of</u> on behalf of
(SEAL)	Victory D. 111
My Commission Expires	Notary Public
STATE OF <u>Acizona</u>) ss. COUNTY OF Yuma	
This instrument was acknowledged before me on by <u>Eleen Heard</u> as Estate of Louise Heard Kincaid on behalf of sam	01 The
(SEAL) June 14, 2022	Elizaber Hort

My Commission Expires



Notary Public -0

•

STATE OF TOXAS	
This instrument was acknowledged before me on <u>October</u> 15, by <u>Davis A. Scott</u> as <u>Vice President</u> o Advance Energy Partners Hat Mesa, LLC a <u>Delaware</u> on behalf of same.	2020, f
(SEAL)	
10/30/2022My Commission ExpiresMultipleMy Commission ExpiresNotary Public	ton
MELVA DIANNE THORNTON Notary ID #131778316 My Commission Expires October 30, 2022	
STATE OF)) ss.	
COUNTY OF)	
	2020, f The
byaso Ohio State University.	
(SEAL)	

My Commission Expires

Notary Public

SELF CERTIFICATION STATEMENT FOR COMMUNITIZATION AGREEMENT WORKING INTEREST

COMMUNITIZATION AGREEMENT:

I, the undersigned, hereby certify, on behalf of Tap Rock Operating, LLC, the Operator under the captioned Communitization Agreement, that all working interest owners shown on Exhibit "B" attached to the Communitization Agreement are, to the best of my knowledge, the true and correct owners of the leases committed to the Communitization Agreement, and the consents of the requisite working interest owners have been obtained.

I, further certify that the Communitization Agreement follows the standard form except for Sections 1 and 10.

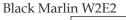
	C 4
NAME :	~ ~
PRINTE): <u>Clayton Sporich</u>
TITLE:	Executive Vice President of Land & Legal
PHONE :	720.772.5093
EMAIL:	csporich@taprk.com

EXHIBIT "A"

Plat of communitized area covering 320.00 acres in Township 25 South, Range 36 East, N.M.P.M. Section 18: W/2E/2 & Section 19: W/2E/2, Lea County, New Mexico

Well Name/No.

Black Marlin Federal Com #203H, #206H, #213H, #216H



Township 25 South, Range 36 East, Lea County New Mexico		
	Tract One Fee Lease	
Section 18	Tract Two Fee Lease	
	Tract Three Fee Lease	
	Tract Four Fee Lease	
Section 19	Tract Five Fed NMNM	
	127449	



TAP

EXHIBIT "B"

To Communitization Agreement Dated September 1, 2020, embracing the following described land in Township 25 South, Range 36 East, N.M.P.M. Section 18: W/2E/2 & Section 19: W/2E/2, Lea County, New Mexico.

Operator of Communitized Area: Tap Rock Operating, LLC.

DESCRIPTION OF LEASES COMMITTED

Tract No. 1

Lessor:	James L. Tucl
Date:	May 19, 2017
Recording Information:	Book 2114, P
Legal Description:	Township 25
6 1	Section 18: N
Number of Acres:	40 gross acres
Royalty Rate:	20%
Current Lessee of Record:	Tap Rock Res
Pooling Authority:	Yes
Overriding Royalty	Constitution I
Interest:	
Working Interest:	Tap Rock Res
Lessor:	Michael Harr
Date:	June 6, 2017
Recording Information:	Book 2111, P
Legal Description:	Township 25
begun bevenip nom	Section 18: N
Number of Acres:	40 gross acres
Royalty Rate:	25%
Current Lessee of Record:	Tap Rock Res
Pooling Authority:	Yes
Overriding Royalty	N/A
Interest:	
Working Interest:	Tap Rock Re
Lessor:	Eileen Heard
Date:	June 8, 2017
Recording Information:	Book 2111, P
Legal Description:	Township 25
Legar Description.	Section 18: N

Number of Acres:

James L. Tucker May 19, 2017 Book 2114, Page 661 Township 25 South, Range 36 East Section 18: NW/4NE/4 40 gross acres 20% Tap Rock Resources II, LLC Yes Constitution Resources II, LP

Tap Rock Resources II, LLC

Michael Harrison Moore June 6, 2017 Book 2111, Page 976 Township 25 South, Range 36 East Section 18: NW/4NE/4 40 gross acres 25% Tap Rock Resources II, LLC Yes N/A

Tap Rock Resources II, LLC

Eileen Heard June 8, 2017 Book 2111, Page 951 Township 25 South, Range 36 East Section 18: NW/4NE/4 40 gross acres Royalty Rate: Current Lessee of Record: Pooling Authority: Overriding Royalty Interest: Working Interest:

Lessor: Date: Recording Information: Legal Description:

Number of Acres: Royalty Rate: Current Lessee of Record: Pooling Authority: Overriding Royalty Interest: Working Interest:

Lessor: Date: Recording Information: Legal Description:

Number of Acres: Royalty Rate: Current Lessee of Record: Pooling Authority: Overriding Royalty Interest: Working Interest:

Lessor: Date: Recording Information: Legal Description:

Number of Acres: Royalty Rate: Current Lessee of Record: Pooling Authority: Overriding Royalty Interest: Working Interest: 25% Tap Rock Resources II, LLC Yes N/A

Tap Rock Resources II, LLC

Jeffrey Frank Skinner June 20, 2017 Book 2114, Page 316 Township 25 South, Range 36 East Section 18: NW/4NE/4 40 gross acres 25% Tap Rock Resources II, LLC Yes N/A

Tap Rock Resources II, LLC

Kay Lynn Skinner June 20, 2017 Book 2117, Page 534 Township 25 South, Range 36 East Section 18: NW/4NE/4 40 gross acres 25% Tap Rock Resources II, LLC Yes N/A

Tap Rock Resources II, LLC

William S. Finn July 14, 2017 Book 2120, Page 471 Township 25 South, Range 36 East Section 18: NW/4NE/4 40 gross acres 25% Tap Rock Resources II, LLC Yes N/A

Tap Rock Resources II, LLC

Lessor: Date: Recording Information: Legal Description:

Number of Acres: Royalty Rate: Current Lessee of Record: Pooling Authority: Overriding Royalty Interest: Working Interest:

Lessor: Date: Recording Information: Legal Description:

Number of Acres: Royalty Rate: Current Lessee of Record: Pooling Authority: Overriding Royalty Interest: Working Interest:

Lessor: Date: Recording Information: Legal Description:

Number of Acres: Royalty Rate: Current Lessee of Record: Pooling Authority: Overriding Royalty Interest: Working Interest:

Lessor: Date: Recording Information: Legal Description:

Number of Acres:

Bryan T. Finn July 14, 2017 Book 2120, Page 472 Township 25 South, Range 36 East Section 18: NW/4NE/4 40 gross acres 25% Tap Rock Resources II, LLC Yes N/A

Tap Rock Resources II, LLC

Nathan N. Stiles July 14, 2017 Book 2120, Page 479 Township 25 South, Range 36 East Section 18: NW/4NE/4 40 gross acres 25% Tap Rock Resources II, LLC Yes N/A

Tap Rock Resources II, LLC

Rebecca A. Crain July 14, 2017 Book 2123, Page 50 Township 25 South, Range 36 East Section 18: NW/4NE/4 40 gross acres 25% Tap Rock Resources II, LLC Yes N/A

Tap Rock Resources II, LLC

Estate of Hazel K. Lefler July 28, 2017 Book 2121, Page 913 Township 25 South, Range 36 East Section 18: NW/4NE/4 40 gross acres Royalty Rate: Current Lessee of Record: Pooling Authority: Overriding Royalty Interest: Working Interest:

Lessor: Date: Recording Information: Legal Description:

Number of Acres: Royalty Rate: Current Lessee of Record: Pooling Authority: Overriding Royalty Interest: Working Interest:

Lessor: Date: Recording Information: Legal Description:

Number of Acres: Royalty Rate: Current Lessee of Record: Pooling Authority: Overriding Royalty Interest: Working Interest:

Lessor: Date: Recording Information: Legal Description:

Number of Acres: Royalty Rate: Current Lessee of Record: Pooling Authority: Overriding Royalty Interest: Working Interest: 25% Tap Rock Resources II, LLC Yes N/A

Tap Rock Resources II, LLC

Dorothy Hall Ford July 28, 2017 Book 2121, Page 911 Township 25 South, Range 36 East Section 18: NW/4NE/4 40 gross acres 25% Tap Rock Resources II, LLC Yes N/A

Tap Rock Resources II, LLC

Sean Fulton Hall July 28, 2017 Book 2123, Page 61 Township 25 South, Range 36 East Section 18: NW/4NE/4 40 gross acres 25% Tap Rock Resources II, LLC Yes N/A

Tap Rock Resources II, LLC

Charles Hall July 28, 2017 Book 2121, Page 912 Township 25 South, Range 36 East Section 18: NW/4NE/4 40 gross acres 25% Tap Rock Resources II, LLC Yes N/A

Tap Rock Resources II, LLC

Lessor: Date: Recording Information: Legal Description:

Number of Acres: Royalty Rate: Current Lessee of Record: Pooling Authority: Overriding Royalty Interest: Working Interest:

Lessor: Date: Recording Information: Legal Description:

Number of Acres: Royalty Rate: Current Lessee of Record: Pooling Authority: Overriding Royalty Interest: Working Interest:

Lessor: Date: Recording Information: Legal Description:

Number of Acres: Royalty Rate: Current Lessee of Record: Pooling Authority: Overriding Royalty Interest: Working Interest:

Lessor: Date: Recording Information: Legal Description:

Number of Acres: Royalty Rate: Kevin Morris Hall July 28, 2017 Book 2121, Page 919 Township 25 South, Range 36 East Section 18: NW/4NE/4 40 gross acres 25% Tap Rock Resources II, LLC Yes N/A

Tap Rock Resources II, LLC

Jason Hamilton Fowler July 28, 2017 Book 2123, Page 69 Township 25 South, Range 36 East Section 18: NW/4NE/4 40 gross acres 25% Tap Rock Resources II, LLC Yes N/A

Tap Rock Resources II, LLC

Aaron Lee Fowler July 28, 2017 Book 2121, Page 918 Township 25 South, Range 36 East Section 18: NW/4NE/4 40 gross acres 25% Tap Rock Resources II, LLC Yes N/A

Tap Rock Resources II, LLC

Gary Sewell Hall July 28, 2017 Book 2121, Page 917 Township 25 South, Range 36 East Section 18: NW/4NE/4 40 gross acres 25% Current Lessee of Record: Pooling Authority: Overriding Royalty Interest: Working Interest:

Lessor: Date: Recording Information: Legal Description:

Number of Acres: Royalty Rate: Current Lessee of Record: Pooling Authority: Overriding Royalty Interest: Working Interest:

Lessor:

Date: Recording Information: Legal Description:

Number of Acres: Royalty Rate: Current Lessee of Record: Pooling Authority: Overriding Royalty Interest: Working Interest:

Lessor:

Date: Recording Information: Legal Description:

Number of Acres: Royalty Rate: Current Lessee of Record: Pooling Authority: Overriding Royalty Interest: Tap Rock Resources II, LLC Yes N/A

Tap Rock Resources II, LLC

Weslaco First United Methodist Church September 5, 2017 Book 2124, Page 500 Township 25 South, Range 36 East Section 18: NW/4NE/4 40 gross acres 25% Tap Rock Resources II, LLC Yes N/A

Tap Rock Resources II, LLC

First United Methodist Church, Panhandle, TX October 17, 2017 Book 2126, Page 152 Township 25 South, Range 36 East Section 18: NW/4NE/4 40 gross acres 25% Tap Rock Resources II, LLC Yes N/A

Tap Rock Resources II, LLC

Blocker Family Trust created by Trust Agreement dated December 15, 1994, DeAlva E. Blocker as Trustee March 30, 2017 Book 2114, Page 656 Township 25 South, Range 36 East Section 18: NW/4NE/4 40 gross acres 20% Tap Rock Resources II, LLC Yes Constitution Resources II, LP Working Interest:

Lessor:

Date: Recording Information: Legal Description:

Number of Acres: Royalty Rate: Current Lessee of Record: Pooling Authority: Overriding Royalty Interest: Working Interest:

Lessor: Date: Recording Information: Legal Description:

Number of Acres: Royalty Rate: Current Lessee of Record: Pooling Authority: Overriding Royalty Interest: Working Interest:

Lessor:

Date: Recording Information: Legal Description:

Number of Acres: Royalty Rate: Current Lessee of Record: Pooling Authority: Overriding Royalty Interest: Working Interest: Tap Rock Resources II, LLC

Bill Kinyon and Gail Kinyon, Co-Trustees of the Bill and Gail Kinyon Revocable Trust under Trust Agreement dated January 15, 1991 April 15, 2017 Book 2114, Page 657 Township 25 South, Range 36 East Section 18: NW/4NE/4 40 gross acres 20% Tap Rock Resources II, LLC Yes Constitution Resources II, LP

Tap Rock Resources II, LLC

The Louise I. Acree Trust June 19, 2017 Book 2122, Page 829 Township 25 South, Range 36 East Section 18: NW/4NE/4 40 gross acres 20% Tap Rock Resources II, LLC Yes Constitution Resources II, LP

Tap Rock Resources II, LLC

Estate of Jill Schwanke, Deceased, Jennie L. Crable, as Personal Representative October 2, 2017 Book 2124, Page 802 Township 25 South, Range 36 East Section 18: NW/4NE/4 40 gross acres 20% Tap Rock Resources II, LLC Yes Constitution Resources II, LP

Tap Rock Resources II, LLC

Lessor: Meridian 102, LP June 22, 2017 Date: Book 2117, Page 113 **Recording Information:** Legal Description: Township 25 South, Range 36 East Section 18: NW/4NE/4 Number of Acres: 40 gross acres **Royalty Rate:** 25% Current Lessee of Record: Tap Rock Resources II, LLC Yes Pooling Authority: **Overriding Royalty** N/A Interest: Working Interest: Tap Rock Resources II, LLC Lessor: Ryan Moore, Trustee for the Ryan Moore SSMTT GST Exempt Trust and the Ryan Moore SSMTT Non-Exempt Trust, both revised and restated December 22, 2008 Date: November 9, 2017 Book 2125, Page 701 **Recording Information:** Township 25 South, Range 36 East Legal Description: Section 18: NW/4NE/4 Number of Acres: 40 gross acres 25% **Royalty Rate:** Current Lessee of Record: Tap Rock Resources II, LLC **Pooling Authority:** Yes **Overriding Royalty** N/A Interest: Working Interest: Tap Rock Resources II, LLC The Haskell Foundation Lessor: Date: December 4, 2017 **Recording Information:** Book 2127, Page 214 Legal Description: Township 25 South, Range 36 East Section 18: NW/4NE/4 40 gross acres Number of Acres: Royalty Rate: 25% Current Lessee of Record: Tap Rock Resources II, LLC **Pooling Authority:**

Yes N/A

Tap Rock Resources II, LLC

Overriding Royalty

Working Interest:

Interest:

Lessor:

Date: Recording Information: Legal Description:

Number of Acres: Royalty Rate: Current Lessee of Record: Pooling Authority: Overriding Royalty Interest: Working Interest:

Lessor: Date: Recording Information: Legal Description:

Number of Acres: Royalty Rate: Current Lessee of Record: Pooling Authority: Overriding Royalty Interest: Working Interest:

Lessor: Date: Recording Information: Legal Description:

Number of Acres: Royalty Rate: Current Lessee of Record: Pooling Authority: Overriding Royalty Interest: Working Interest:

Lessor: Date: Recording Information: Legal Description: Norman W. Krouskop, Jr., and Lucy M. Krouskop, as Co-Trustees of Trust B formerly a part of the Krouskop Family Trust December 18, 2017 Book 2129, Page 12 Township 25 South, Range 36 East Section 18: NW/4NE/4 40 gross acres 25% Tap Rock Resources II, LLC Yes N/A

Tap Rock Resources II, LLC

Jere L. Berry January 2, 2018 Book 2129, Page 329 Township 25 South, Range 36 East Section 18: NW/4NE/4 40 gross acres 25% Tap Rock Resources II, LLC Yes N/A

Tap Rock Resources II, LLC

John W. Brown January 2, 2018 Book 2128, Page 388 Township 25 South, Range 36 East Section 18: NW/4NE/4 40 gross acres 25% Tap Rock Resources II, LLC Yes N/A

Tap Rock Resources II, LLC

James W. Brown January 2, 2018 Book 2129, Page 236 Township 25 South, Range 36 East Number of Acres: Royalty Rate: Current Lessee of Record: Pooling Authority: Overriding Royalty Interest: Working Interest:

Lessor: Date: Recording Information: Legal Description:

Number of Acres: Royalty Rate: Current Lessee of Record: Pooling Authority: Overriding Royalty Interest: Working Interest:

Lessor: Date: Recording Information: Legal Description:

Number of Acres: Royalty Rate: Current Lessee of Record: Pooling Authority: Overriding Royalty Interest: Working Interest:

Lessor: Date: Recording Information: Legal Description:

Number of Acres: Royalty Rate: Current Lessee of Record: Pooling Authority: Overriding Royalty Interest: Section 18: NW/4NE/4 40 gross acres 25% Tap Rock Resources II, LLC Yes N/A

Tap Rock Resources II, LLC

Jo Anne Blount January 2, 2018 Book 2129, Page 13 Township 25 South, Range 36 East Section 18: NW/4NE/4 40 gross acres 25% Tap Rock Resources II, LLC Yes N/A

Tap Rock Resources II, LLC

QEP Energy Company April 1, 2019 Book 2148, Page 696 Township 25 South, Range 36 East Section 18: NW/4NE/4 40 gross acres 25% Tap Rock Resources II, LLC Yes N/A

Tap Rock Resources II, LLC

The Estate of Louise Heard Kincaid Unleased N/A Township 25 South, Range 36 East Section 18: NW/4NE/4 40 gross acres N/A N/A N/A N/A

Tract No. 2

Lessor: Date: **Recording Information:** Legal Description: Number of Acres: **Royalty Rate:** Current Lessee of Record: **Pooling Authority: Overriding Royalty** Interest: Working Interest: Lessor: Date: **Recording Information:** Legal Description: Number of Acres: **Royalty Rate:** Current Lessee of Record: Pooling Authority: **Overriding Royalty** Interest: Working Interest: Lessor: Date: **Recording Information:** Legal Description:

Number of Acres: Royalty Rate: Current Lessee of Record: Pooling Authority: Overriding Royalty Interest: Working Interest: Michael Harrison Moore June 6, 2017 Book 2111, Page 976 Township 25 South, Range 36 East Section 18: SW/4NE/4 40 gross acres 25% Tap Rock Resources II, LLC Yes N/A

Tap Rock Resources II, LLC

Eileen Heard June 8, 2017 Book 2111, Page 951 Township 25 South, Range 36 East Section 18: SW/4NE/4 40 gross acres 25% Tap Rock Resources II, LLC Yes N/A

Tap Rock Resources II, LLC

Estate of Hazel K. Lefler July 28, 2017 Book 2121, Page 913 Township 25 South, Range 36 East Section 18: SW/4NE/4 40 gross acres 25% Tap Rock Resources II, LLC Yes N/A

Tap Rock Resources II, LLC

Lessor: Date: Recording Information: Legal Description:

Number of Acres: Royalty Rate: Current Lessee of Record: Pooling Authority: Overriding Royalty Interest: Working Interest:

Lessor: Date: Recording Information: Legal Description:

Number of Acres: Royalty Rate: Current Lessee of Record: Pooling Authority: Overriding Royalty Interest: Working Interest:

Lessor: Date: Recording Information: Legal Description:

Number of Acres: Royalty Rate: Current Lessee of Record: Pooling Authority: Overriding Royalty Interest: Working Interest:

Lessor: Date: Recording Information: Legal Description:

Number of Acres:

Dorothy Hall Ford July 28, 2017 Book 2121, Page 911 Township 25 South, Range 36 East Section 18: SW/4NE/4 40 gross acres 25% Tap Rock Resources II, LLC Yes N/A

Tap Rock Resources II, LLC

Sean Fulton Hall July 28, 2017 Book 2123, Page 61 Township 25 South, Range 36 East Section 18: SW/4NE/4 40 gross acres 25% Tap Rock Resources II, LLC Yes N/A

Tap Rock Resources II, LLC

Charles Hall July 28, 2017 Book 2121, Page 912 Township 25 South, Range 36 East Section 18: SW/4NE/4 40 gross acres 25% Tap Rock Resources II, LLC Yes N/A

Tap Rock Resources II, LLC

Kevin Morris Hall July 28, 2017 Book 2121, Page 919 Township 25 South, Range 36 East Section 18: SW/4NE/4 40 gross acres

25% **Royalty Rate:** Current Lessee of Record: Pooling Authority: Yes **Overriding Royalty** N/A Interest: Working Interest: Lessor: Date: **Recording Information:** Legal Description: Number of Acres: **Royalty Rate:** 25% Current Lessee of Record: Pooling Authority: Yes **Overriding Royalty** N/A Interest: Working Interest: Lessor: Date: **Recording Information:** Legal Description: Number of Acres: 25% **Royalty Rate:** Current Lessee of Record: Pooling Authority: Yes **Overriding Royalty** N/A Interest: Working Interest: Lessor: Date: **Recording Information:** Legal Description: Number of Acres: **Royalty Rate:** Current Lessee of Record: Pooling Authority: Yes **Overriding Royalty** N/A Interest: Working Interest:

25% Tap Rock Resources II, LLC Yes N/A

Tap Rock Resources II, LLC

Jason Hamilton Fowler July 28, 2017 Book 2123, Page 69 Township 25 South, Range 36 East Section 18: SW/4NE/4 40 gross acres 25% Tap Rock Resources II, LLC Yes N/A

Tap Rock Resources II, LLC

Aaron Lee Fowler July 28, 2017 Book 2121, Page 918 Township 25 South, Range 36 East Section 18: SW/4NE/4 40 gross acres 25% Tap Rock Resources II, LLC Yes N/A

Tap Rock Resources II, LLC

Gary Sewell Hall July 28, 2017 Book 2121, Page 917 Township 25 South, Range 36 East Section 18: SW/4NE/4 40 gross acres 25% Tap Rock Resources II, LLC Yes N/A

Tap Rock Resources II, LLC

Lessor: Date: Recording Information: Legal Description:

Number of Acres: Royalty Rate: Current Lessee of Record: Pooling Authority: Overriding Royalty Interest: Working Interest:

Lessor: Date: Recording Information: Legal Description:

Number of Acres: Royalty Rate: Current Lessee of Record: Pooling Authority: Overriding Royalty Interest: Working Interest:

Lessor: Date: Recording Information: Legal Description:

Number of Acres: Royalty Rate: Current Lessee of Record: Pooling Authority: Overriding Royalty Interest: Working Interest:

Lessor:

Date: Recording Information: Legal Description:

Number of Acres:

Christopher Chesser August 23, 2017 Book 2121, Page 884 Township 25 South, Range 36 East Section 18: SW/4NE/4 40 gross acres 25% Tap Rock Resources II, LLC Yes N/A

Tap Rock Resources II, LLC

David Chesser August 23, 2017 Book 2121, Page 883 Township 25 South, Range 36 East Section 18: SW/4NE/4 40 gross acres 25% Tap Rock Resources II, LLC Yes N/A

Tap Rock Resources II, LLC

Weslaco First United Methodist Church September 5, 2017 Book 2124, Page 500 Township 25 South, Range 36 East Section 18: SW/4NE/4 40 gross acres 25% Tap Rock Resources II, LLC Yes N/A

Tap Rock Resources II, LLC

First United Methodist Church, Panhandle, TX October 17, 2017 Book 2126, Page 152 Township 25 South, Range 36 East Section 18: SW/4NE/4 40 gross acres

Royalty Rate:	25%
Current Lessee of Record:	Tap Rock Resources II, LLC
Pooling Authority:	Yes
Overriding Royalty	N/A
Interest:	
Working Interest:	Tap Rock Resources II, LLC
	-
Lessor:	Blocker Family Trust created by Trust
	Agreement dated December 15, 1994,
	DeAlva E. Blocker as Trustee
Date:	March 30, 2017
Recording Information:	Book 2114, Page 656
Legal Description:	Township 25 South, Range 36 East
	Section 18: SW/4NE/4
Number of Acres:	40 gross acres
Royalty Rate:	20%
Current Lessee of Record:	Tap Rock Resources II, LLC
Pooling Authority:	Yes
Overriding Royalty	Constitution Resources II, LP
Interest:	
Working Interest:	Tap Rock Resources II, LLC
Lessor:	Bill Kinyon and Gail Kinyon, Co-Trustees
Le3501.	of the Bill and Gail Kinyon Revocable Trust
	•
	under Trust Agreement dated January 15,
Date:	under Trust Agreement dated January 15, 1991
Date: Recording Information:	under Trust Agreement dated January 15, 1991 April 15, 2017
Recording Information:	under Trust Agreement dated January 15, 1991 April 15, 2017 Book 2114, Page 657
	under Trust Agreement dated January 15, 1991 April 15, 2017
Recording Information:	under Trust Agreement dated January 15, 1991 April 15, 2017 Book 2114, Page 657 Township 25 South, Range 36 East Section 18: SW/4NE/4
Recording Information: Legal Description: Number of Acres:	under Trust Agreement dated January 15, 1991 April 15, 2017 Book 2114, Page 657 Township 25 South, Range 36 East
Recording Information: Legal Description:	under Trust Agreement dated January 15, 1991 April 15, 2017 Book 2114, Page 657 Township 25 South, Range 36 East Section 18: SW/4NE/4 40 gross acres
Recording Information: Legal Description: Number of Acres: Royalty Rate: Current Lessee of Record:	under Trust Agreement dated January 15, 1991 April 15, 2017 Book 2114, Page 657 Township 25 South, Range 36 East Section 18: SW/4NE/4 40 gross acres 20%
Recording Information: Legal Description: Number of Acres: Royalty Rate:	under Trust Agreement dated January 15, 1991 April 15, 2017 Book 2114, Page 657 Township 25 South, Range 36 East Section 18: SW/4NE/4 40 gross acres 20% Tap Rock Resources II, LLC
Recording Information: Legal Description: Number of Acres: Royalty Rate: Current Lessee of Record: Pooling Authority:	under Trust Agreement dated January 15, 1991 April 15, 2017 Book 2114, Page 657 Township 25 South, Range 36 East Section 18: SW/4NE/4 40 gross acres 20% Tap Rock Resources II, LLC Yes
Recording Information: Legal Description: Number of Acres: Royalty Rate: Current Lessee of Record: Pooling Authority: Overriding Royalty	under Trust Agreement dated January 15, 1991 April 15, 2017 Book 2114, Page 657 Township 25 South, Range 36 East Section 18: SW/4NE/4 40 gross acres 20% Tap Rock Resources II, LLC Yes
Recording Information: Legal Description: Number of Acres: Royalty Rate: Current Lessee of Record: Pooling Authority: Overriding Royalty Interest: Working Interest:	under Trust Agreement dated January 15, 1991 April 15, 2017 Book 2114, Page 657 Township 25 South, Range 36 East Section 18: SW/4NE/4 40 gross acres 20% Tap Rock Resources II, LLC Yes Constitution Resources II, LP Tap Rock Resources II, LLC
Recording Information: Legal Description: Number of Acres: Royalty Rate: Current Lessee of Record: Pooling Authority: Overriding Royalty Interest: Working Interest: Lessor:	under Trust Agreement dated January 15, 1991 April 15, 2017 Book 2114, Page 657 Township 25 South, Range 36 East Section 18: SW/4NE/4 40 gross acres 20% Tap Rock Resources II, LLC Yes Constitution Resources II, LP Tap Rock Resources II, LLC The Louise I. Acree Trust
Recording Information: Legal Description: Number of Acres: Royalty Rate: Current Lessee of Record: Pooling Authority: Overriding Royalty Interest: Working Interest: Lessor: Date:	under Trust Agreement dated January 15, 1991 April 15, 2017 Book 2114, Page 657 Township 25 South, Range 36 East Section 18: SW/4NE/4 40 gross acres 20% Tap Rock Resources II, LLC Yes Constitution Resources II, LP Tap Rock Resources II, LLC The Louise I. Acree Trust June 19, 2017
Recording Information: Legal Description: Number of Acres: Royalty Rate: Current Lessee of Record: Pooling Authority: Overriding Royalty Interest: Working Interest: Lessor: Date: Recording Information:	under Trust Agreement dated January 15, 1991 April 15, 2017 Book 2114, Page 657 Township 25 South, Range 36 East Section 18: SW/4NE/4 40 gross acres 20% Tap Rock Resources II, LLC Yes Constitution Resources II, LP Tap Rock Resources II, LLC The Louise I. Acree Trust June 19, 2017 Book 2122, Page 829
Recording Information: Legal Description: Number of Acres: Royalty Rate: Current Lessee of Record: Pooling Authority: Overriding Royalty Interest: Working Interest: Lessor: Date:	under Trust Agreement dated January 15, 1991 April 15, 2017 Book 2114, Page 657 Township 25 South, Range 36 East Section 18: SW/4NE/4 40 gross acres 20% Tap Rock Resources II, LLC Yes Constitution Resources II, LLC Yes Tap Rock Resources II, LLC The Louise I. Acree Trust June 19, 2017 Book 2122, Page 829 Township 25 South, Range 36 East
Recording Information: Legal Description: Number of Acres: Royalty Rate: Current Lessee of Record: Pooling Authority: Overriding Royalty Interest: Working Interest: Lessor: Date: Recording Information: Legal Description:	under Trust Agreement dated January 15, 1991 April 15, 2017 Book 2114, Page 657 Township 25 South, Range 36 East Section 18: SW/4NE/4 40 gross acres 20% Tap Rock Resources II, LLC Yes Constitution Resources II, LLC Tap Rock Resources II, LLC The Louise I. Acree Trust June 19, 2017 Book 2122, Page 829 Township 25 South, Range 36 East Section 18: SW/4NE/4
Recording Information: Legal Description: Number of Acres: Royalty Rate: Current Lessee of Record: Pooling Authority: Overriding Royalty Interest: Working Interest: Lessor: Date: Recording Information:	under Trust Agreement dated January 15, 1991 April 15, 2017 Book 2114, Page 657 Township 25 South, Range 36 East Section 18: SW/4NE/4 40 gross acres 20% Tap Rock Resources II, LLC Yes Constitution Resources II, LLC Yes Tap Rock Resources II, LLC The Louise I. Acree Trust June 19, 2017 Book 2122, Page 829 Township 25 South, Range 36 East

N R Current Lessee of Record: 20% Tap Rock Resources II, LLC

Pooling Authority: Overriding Royalty Interest: Working Interest:

Lessor: Date: Recording Information: Legal Description:

Number of Acres: Royalty Rate: Current Lessee of Record: Pooling Authority: Overriding Royalty Interest: Working Interest:

Lessor: Date: Recording Information:

Legal Description:

Number of Acres: Royalty Rate: Current Lessee of Record: Pooling Authority: Overriding Royalty Interest: Working Interest:

Lessor:

Date: Recording Information: Legal Description:

Number of Acres: Royalty Rate: Current Lessee of Record: Pooling Authority: Overriding Royalty Interest: Yes Constitution Resources II, LP

Tap Rock Resources II, LLC

Meridian 102, LP June 22, 2017 Book 2117, Page 113 Township 25 South, Range 36 East Section 18: SW/4NE/4 40 gross acres 25% Tap Rock Resources II, LLC Yes N/A

Tap Rock Resources II, LLC

Kimberly Anne Caylor March 13, 2013 Book 1835, Page 288 Amendment Book 2102, Page 757 Township 25 South, Range 36 East Section 18: SW/4NE/4 40 gross acres 18.75% Advance Energy Partners Hat Mesa, LLC Yes Viper Energy Partners, LLC

Advance Energy Partners Hat Mesa, LLC

Ryan Moore, Trustee for the Ryan Moore SSMTT GST Exempt Trust and the Ryan Moore SSMTT Non-Exempt Trust, both revised and restated December 22, 2008 November 9, 2017 Book 2125, Page 701 Township 25 South, Range 36 East Section 18: SW/4NE/4 40 gross acres 25% Tap Rock Resources II, LLC Yes N/A

•

Working Interest:	Tap Rock Resources II, LLC
Lessor:	Norman W. Krouskop, Jr., and Lucy M. Krouskop, as Co-Trustees of Trust B formerly a part of the Krouskop Family Trust
Date:	December 18, 2017
Recording Information:	Book 2129, Page 12
Legal Description:	Township 25 South, Range 36 East
	Section 18: SW/4NE/4
Number of Acres:	40 gross acres
Royalty Rate:	25%
Current Lessee of Record:	Tap Rock Resources II, LLC
Pooling Authority:	Yes
Overriding Royalty	N/A
Interest:	
Working Interest:	Tap Rock Resources II, LLC
Lessor:	The Estate of Louise Heard Kincaid
Date:	Unleased
Recording Information:	N/A
Legal Description:	Township 25 South, Range 36 East
	Section 18: SW/4NE/4
Number of Acres:	40 gross acres
Royalty Rate:	N/A
Current Lessee of Record:	N/A
Pooling Authority:	N/A
Overriding Royalty	N/A
Interest:	
Working Interest:	The Estate of Louise Heard Kincaid
Tra	act No. 3
Lessor:	Southwestern Baptist Theological Seminary
Date:	June 6, 2017
Recording Information:	Book 2117, Page 605
Legal Description:	Township 25 South, Range 36 East
	Section 18: NW/4SE/4
Number of Acres:	40 gross acres
Royalty Rate:	25%
Current Lessee of Record:	Tap Rock Resources II, LLC
Pooling Authority:	Yes
Overriding Royalty	N/A
Interest:	
Working Interest:	Tap Rock Resources II, LLC

Lessor:

June 28, 2017 Date: Book 2116, Page 415 **Recording Information:** Legal Description: Township 25 South, Range 36 East Section 18: NW/4SE/4 Number of Acres: 40 gross acres Royalty Rate: 25% Current Lessee of Record: Tap Rock Resources II, LLC Pooling Authority: Yes **Overriding Royalty** Constitution Resources II, LP KWF Enterprises, LP Interest: HED Enterprises, LP Exile Royalty Company, LLC Michael A. Kulenguski Carol A. Noonan Aaron Childress Hunter G. Davis Working Interest: Tap Rock Resources II, LLC Barbara B. Broeder Lessor: June 30, 2017 Date: **Recording Information:** Book 2117, Page 559 Township 25 South, Range 36 East Legal Description: Section 18: NW/4SE/4 Number of Acres: 40 gross acres 25% **Royalty Rate:** Current Lessee of Record: Tap Rock Resources II, LLC Pooling Authority: Yes **Overriding Royalty** N/A Interest: Tap Rock Resources II, LLC Working Interest: C&D Barnhill Family Limited Partnership Lessor: June 30, 2017 Date: Book 2120, Page 477 **Recording Information:** Township 25 South, Range 36 East Legal Description: Section 18: NW/4SE/4 Number of Acres: 40 gross acres **Royalty Rate:** 25% Current Lessee of Record: Tap Rock Resources II, LLC **Pooling Authority:** Yes **Overriding Royalty** N/A Interest: Working Interest: Tap Rock Resources II, LLC Nancy I. Farmer Lessor:

University of the Southwest

•

Date: Recording Information: Legal Description:

Number of Acres: Royalty Rate: Current Lessee of Record: Pooling Authority: Overriding Royalty Interest: Working Interest:

Lessor: Date: Recording Information: Legal Description:

Number of Acres: Royalty Rate: Current Lessee of Record: Pooling Authority: Overriding Royalty Interest: Working Interest:

Lessor: Date: Recording Information: Legal Description:

Number of Acres: Royalty Rate: Current Lessee of Record: Pooling Authority: Overriding Royalty Interest: Working Interest:

Lessor: Date: Recording Information: Legal Description:

Number of Acres: Royalty Rate: Current Lessee of Record: July 1, 2017 Book 2121, Page 827 Township 25 South, Range 36 East Section 18: NW/4SE/4 40 gross acres 25% Tap Rock Resources II, LLC Yes N/A

Tap Rock Resources II, LLC

J. L. Burke, III July 1, 2017 Book 2121, Page 843 Township 25 South, Range 36 East Section 18: NW/4SE/4 40 gross acres 25% Tap Rock Resources II, LLC Yes N/A

Tap Rock Resources II, LLC

Marilyn Burke Salter July 1, 2017 Book 2121, Page 840 Township 25 South, Range 36 East Section 18: NW/4SE/4 40 gross acres 25% Tap Rock Resources II, LLC Yes N/A

Tap Rock Resources II, LLC

Beverly B. Blair July 4, 2017 Book 2121, Page 841 Township 25 South, Range 36 East Section 18: NW/4SE/4 40 gross acres 25% Tap Rock Resources II, LLC

Pooling Authority:	Yes
Overriding Royalty	N/A
Interest:	
Working Interest:	Tap Rock Resources II, LLC

Lessor: Date: Recording Information: Legal Description:

Number of Acres: Royalty Rate: Current Lessee of Record: Pooling Authority: Overriding Royalty Interest: Working Interest:

Lessor:

Date: Recording Information: Legal Description:

Number of Acres: Royalty Rate: Current Lessee of Record: Pooling Authority: Overriding Royalty Interest: Working Interest:

Lessor:

Date: Recording Information: Legal Description:

Number of Acres: Royalty Rate: Current Lessee of Record: Pooling Authority: Overriding Royalty Interest: Texas Tech University July 5, 2017 Book 2121, Page 922 Township 25 South, Range 36 East Section 18: NW/4SE/4 40 gross acres 25% Tap Rock Resources II, LLC Yes N/A

Tap Rock Resources II, LLC

CMG Oil Properties, LLC, Trust of Oklahoma (TCO) as Agent August 17, 2017 Book 2121, Page 968 Township 25 South, Range 36 East Section 18: NW/4SE/4 40 gross acres 25% Tap Rock Resources II, LLC Yes N/A

Tap Rock Resources II, LLC

Mason Energy Corporation, Trust of Oklahoma (TCO) as Agent August 17, 2017 Book 2121, Page 967 Township 25 South, Range 36 East Section 18: NW/4SE/4 40 gross acres 25% Tap Rock Resources II, LLC Yes N/A

•

Working Interest:	Tap Rock Resources II, LLC
Lessor:	James L. Matthews, Trustee of the James Laurence Matthews Trust of 1990
Date:	August 21, 2017
Recording Information:	Book 2123, Page 165
Legal Description:	Township 25 South, Range 36 East
Legar Description.	Section 18: NW/4SE/4
Number of Acres:	40 gross acres
Royalty Rate:	20%
Current Lessee of Record:	Tap Rock Resources II, LLC
Pooling Authority:	Yes
Overriding Royalty	Constitution Resources II, LP
Interest:	KWF Enterprises, LP
interest.	HED Enterprises, LP
	Exile Royalty Company, LLC
	Michael A. Kulenguski
	Carol A. Noonan
	Aaron Childress
	Hunter G. Davis
Working Interest:	Tap Rock Resources II, LLC
	- IF
Lessor:	Robert R. Matthews, Trustee of the Robert
	R. Matthews Inter Vivos Revocable Trust
	u/t/a dated 4/4/1995
Date:	August 21, 2017
Recording Information:	Book 2123, Page 164
Legal Description:	Township 25 South, Range 36 East
	Section 18: NW/4SE/4
Number of Acres:	40 gross acres
Royalty Rate:	20%
Current Lessee of Record:	Tap Rock Resources II, LLC
Pooling Authority:	Yes
Overriding Royalty	Constitution Resources II, LP
Interest:	KWF Enterprises, LP
	HED Enterprises, LP
	Exile Royalty Company, LLC
	Michael A. Kulenguski
	Carol A. Noonan
	Aaron Childress
	Hunter G. Davis
Working Interest:	Tap Rock Resources II, LLC
Lessor:	The Allar Company
Date:	October 10, 2017
Recording Information:	Book 2124, Page 319
6	, , ,

Legal Description: Township 25 South, Range 36 East Section 18: NW/4SE/4 40 gross acres Number of Acres: 25% **Royalty Rate:** Current Lessee of Record: Tap Rock Resources II, LLC Pooling Authority: Yes **Overriding Royalty** N/A Interest: Working Interest: Tap Rock Resources II, LLC Lessor: The Board of Regents of the Texas A&M University System, an agency of the State of Texas, for the benefit of West Texas A&M University f/k/a West Texas State University Date: May 1, 2019 **Recording Information:** Book 2150, Page 539 Legal Description: Township 25 South, Range 36 East Section 18: NW/4SE/4 Number of Acres: 40 gross acres **Royalty Rate:** 25% Current Lessee of Record: Tap Rock Resources II, LLC Pooling Authority: Yes **Overriding Royalty** N/A Interest: Working Interest: Tap Rock Resources II, LLC Lessor: COG Operating LLC and Concho Oil & Gas LLC August 6, 2019 Date: **Recording Information:** Book 2156, Page 623 Township 25 South, Range 36 East Legal Description: Section 18: NW/4SE/4 Number of Acres: 40 gross acres Royalty Rate: 25% Current Lessee of Record: Tap Rock Resources II, LLC Pooling Authority: Yes **Overriding Royalty** N/A Interest: Working Interest: Tap Rock Resources II, LLC Lessor: Ohio State University Date: Unleased **Recording Information:** N/A Legal Description: Township 25 South, Range 36 East Section 18: NW/4SE/4 Number of Acres: 40 gross acres

Royalty Rate:	N/A
Current Lessee of Record:	N/A
Pooling Authority:	N/A
Overriding Royalty	N/A
Interest:	
Working Interest:	Ohio

Ohio State University

Tract No. 4

Lessor:

Date: Recording Information: Legal Description:

Number of Acres: Royalty Rate: Current Lessee of Record: Pooling Authority: Overriding Royalty Interest: Working Interest:

Lessor: Date: Recording Information: Legal Description:

Number of Acres: Royalty Rate: Current Lessee of Record: Pooling Authority: Overriding Royalty Interest: Working Interest:

Lessor: Date: Recording Information: Legal Description:

Number of Acres: Royalty Rate: Current Lessee of Record: Pooling Authority: Overriding Royalty Interest: The Southwestern Baptist Theological Seminary June 6, 2017 Book 2117, Page 605 Township 25 South, Range 36 East Section 18: SW/4SE/4 40 gross acres 25% Tap Rock Resources II, LLC Yes N/A

Tap Rock Resources II, LLC

Shamrock Royalty, LLC June 6, 2017 Book 2117, Page 580 Township 25 South, Range 36 East Section 18: SW/4SE/4 40 gross acres 25% Tap Rock Resources II, LLC Yes N/A

Tap Rock Resources II, LLC

Jeanene Hall June 27, 2017 Book 2126, Page 153 Township 25 South, Range 36 East Section 18: SW/4SE/4 40 gross acres 25% Tap Rock Resources II, LLC Yes N/A Working Interest:

Lessor: Date: Recording Information: Legal Description:

Number of Acres: Royalty Rate: Current Lessee of Record: Pooling Authority: Overriding Royalty Interest:

Working Interest:

Lessor: Date: Recording Information: Legal Description:

Number of Acres: Royalty Rate: Current Lessee of Record: Pooling Authority: Overriding Royalty Interest: Working Interest:

Lessor: Date: Recording Information: Legal Description:

Number of Acres: Royalty Rate: Current Lessee of Record: Pooling Authority: Overriding Royalty Interest: Working Interest: Tap Rock Resources II, LLC

University of the Southwest June 28, 2017 Book 2120, Page 469 Township 25 South, Range 36 East Section 18: SW/4SE/4 40 gross acres 20% Tap Rock Resources II, LLC Yes Constitution Resources II, LP KWF Enterprises, LP HED Enterprises, LP Exile Royalty Company, LLC Michael A. Kulenguski Carol A. Noonan Aaron Childress Hunter G. Davis Tap Rock Resources II, LLC

Nancy I. Farmer July 1, 2017 Book 2121, Page 827 Township 25 South, Range 36 East Section 18: SW/4SE/4 40 gross acres 25% Tap Rock Resources II, LLC Yes N/A

Tap Rock Resources II, LLC

J. L. Burke, III July 1, 2017 Book 2121, Page 843 Township 25 South, Range 36 East Section 18: SW/4SE/4 40 gross acres 25% Tap Rock Resources II, LLC Yes N/A

Tap Rock Resources II, LLC

Lessor: Date: Recording Information: Legal Description:

Number of Acres: Royalty Rate: Current Lessee of Record: Pooling Authority: Overriding Royalty Interest: Working Interest:

Lessor: Date: Recording Information: Legal Description:

Number of Acres: Royalty Rate: Current Lessee of Record: Pooling Authority: Overriding Royalty Interest: Working Interest:

Lessor: Date: Recording Information: Legal Description:

Number of Acres: Royalty Rate: Current Lessee of Record: Pooling Authority: Overriding Royalty Interest: Working Interest:

Lessor: Date: Recording Information: Legal Description:

Number of Acres: Royalty Rate: Marilyn Burke Salter July 1, 2017 Book 2121, Page 840 Township 25 South, Range 36 East Section 18: SW/4SE/4 40 gross acres 25% Tap Rock Resources II, LLC Yes N/A

Tap Rock Resources II, LLC

Beverly B. Blair July 4, 2017 Book 2121, Page 841 Township 25 South, Range 36 East Section 18: SW/4SE/4 40 gross acres 25% Tap Rock Resources II, LLC Yes N/A

Tap Rock Resources II, LLC

Texas Tech University July 5, 2017 Book 2121, Page 922 Township 25 South, Range 36 East Section 18: SW/4SE/4 40 gross acres 25% Tap Rock Resources II, LLC Yes N/A

Tap Rock Resources II, LLC

William K. Hollis July 7, 2017 Book 2123, Page 70 Township 25 South, Range 36 East Section 18: SW/4SE/4 40 gross acres 25% Current Lessee of Record: Yes Pooling Authority: **Overriding Royalty** N/A Interest: Working Interest: Lessor: Date: **Recording Information:** Legal Description: Number of Acres: 25% **Royalty Rate:** Current Lessee of Record: Pooling Authority: Yes N/A **Overriding Royalty** Interest: Working Interest: Lessor: Date: **Recording Information:** Legal Description: Number of Acres: 25% Royalty Rate: Current Lessee of Record: **Pooling Authority:** Yes **Overriding Royalty** N/A Interest: Working Interest: Lessor: Date: **Recording Information:** Legal Description: Number of Acres: 25% **Royalty Rate:** Current Lessee of Record: Pooling Authority: Yes **Overriding Royalty** N/A Interest: Working Interest:

Tap Rock Resources II, LLC

Tap Rock Resources II, LLC

Michael Freck July 7, 2017 Book 2121, Page 900 Township 25 South, Range 36 East Section 18: SW/4SE/4 40 gross acres Tap Rock Resources II, LLC

Tap Rock Resources II, LLC

Shawn Freck July 7, 2017 Book 2121, Page 901 Township 25 South, Range 36 East Section 18: SW/4SE/4 40 gross acres Tap Rock Resources II, LLC

Tap Rock Resources II, LLC

Robert L. Freck July 7, 2017 Book 2121, Page 903 Township 25 South, Range 36 East Section 18: SW/4SE/4 40 gross acres Tap Rock Resources II, LLC

Tap Rock Resources II, LLC

Lessor:

Karen Freck Rognerud

Date: Recording Information: Legal Description:

Number of Acres: Royalty Rate: Current Lessee of Record: Pooling Authority: Overriding Royalty Interest: Working Interest:

Lessor: Date: Recording Information: Legal Description:

Number of Acres: Royalty Rate: Current Lessee of Record: Pooling Authority: Overriding Royalty Interest: Working Interest:

Lessor: Date: Recording Information: Legal Description:

Number of Acres: Royalty Rate: Current Lessee of Record: Pooling Authority: Overriding Royalty Interest: Working Interest:

Lessor: Date: Recording Information: Legal Description:

Number of Acres: Royalty Rate: Current Lessee of Record: July 7, 2017 Book 2121, Page 905 Township 25 South, Range 36 East Section 18: SW/4SE/4 40 gross acres 25% Tap Rock Resources II, LLC Yes N/A

Tap Rock Resources II, LLC

Michael Hall Medlin July 7, 2017 Book 2120, Page 476 Township 25 South, Range 36 East Section 18: SW/4SE/4 40 gross acres 25% Tap Rock Resources II, LLC Yes N/A

Tap Rock Resources II, LLC

Jerry Billington July 7, 2017 Book 2120, Page 474 Township 25 South, Range 36 East Section 18: SW/4SE/4 40 gross acres 25% Tap Rock Resources II, LLC Yes N/A

Tap Rock Resources II, LLC

James Davis July 7, 2017 Book 2121, Page 896 Township 25 South, Range 36 East Section 18: SW/4SE/4 40 gross acres 25% Tap Rock Resources II, LLC

•

Pooling Authority:	Yes
Overriding Royalty	N/A
Interest:	
Working Interest:	Tap Rock Resources II, LLC
Lessor:	Allen Clay Davis
Date:	July 7, 2017
Recording Information:	Book 2121, Page 895
Legal Description:	Township 25 South, Range 36 East Section 18: SW/4SE/4
Number of Acres:	40 gross acres
Royalty Rate:	25%
Current Lessee of Record:	Tap Rock Resources II, LLC
Pooling Authority:	Yes
Overriding Royalty	N/A
Interest: Working Interest:	Tap Rock Resources II, LLC
working interest.	Tap Rock Resources II, LEC
Lessor:	Donna Davis Hammack
Date:	July 7, 2017
Recording Information:	Book 2121, Page 898
Legal Description:	Township 25 South, Range 36 East Section 18: SW/4SE/4
Number of Acres:	40 gross acres
Royalty Rate:	25%
Current Lessee of Record:	Tap Rock Resources II, LLC
Pooling Authority:	Yes
Overriding Royalty	N/A
Interest: Working Interest:	Tap Rock Resources II, LLC
working interest.	
Lessor:	Georgia Davis Griffith
Date:	July 7, 2017
Recording Information:	Book 2121, Page 904 Township 25 South, Range 36 East
Legal Description:	Section 18: SW/4SE/4
Number of Acres:	40 gross acres
Royalty Rate:	25%
Current Lessee of Record:	Tap Rock Resources II, LLC
Pooling Authority:	Yes
Overriding Royalty	N/A
Interest: Working Interest:	Tap Rock Resources II, LLC
, orking interest.	
Lessor:	Terry Lynn Holt
Date:	July 7, 2017

Recording Information: Legal Description: Number of Acres:

Royalty Rate: Current Lessee of Record: Pooling Authority: Overriding Royalty Interest: Working Interest:

Lessor: Date: Recording Information: Legal Description:

Number of Acres: Royalty Rate: Current Lessee of Record: Pooling Authority: Overriding Royalty Interest: Working Interest:

Lessor: Date: Recording Information: Legal Description:

Number of Acres: Royalty Rate: Current Lessee of Record: Pooling Authority: Overriding Royalty Interest: Working Interest:

Lessor: Date: Recording Information: Legal Description:

Number of Acres: Royalty Rate: Current Lessee of Record: Pooling Authority: Book 2121, Page 902 Township 25 South, Range 36 East Section 18: SW/4SE/4 40 gross acres 25% Tap Rock Resources II, LLC Yes N/A

Tap Rock Resources II, LLC

Charlotte Susanne E. Garza July 7, 2017 Book 2121, Page 916 Township 25 South, Range 36 East Section 18: SW/4SE/4 40 gross acres 25% Tap Rock Resources II, LLC Yes N/A

Tap Rock Resources II, LLC

Norma Baird Loving, a widow July 28, 2017 Book 2121, Page 837 Township 25 South, Range 36 East Section 18: SW/4SE/4 40 gross acres 25% Tap Rock Resources II, LLC Yes N/A

Tap Rock Resources II, LLC

Weldon R. Baird July 28, 2017 Book 2121, Page 839 Township 25 South, Range 36 East Section 18: SW/4SE/4 40 gross acres 25% Tap Rock Resources II, LLC Yes

•

Overriding Royalty Interest:	N/A
Working Interest:	Tap Rock Resources II, LLC
working interest.	Tap Rock Resources II, DEC
Lessor:	Leland E. Davis and Judith E. Davis, Co-
	Trustees of the Lee and Judy Davis
	Revocable Trust
Date:	August 14, 2017
Recording Information:	Book 2123, Page 64
Legal Description:	Township 25 South, Range 36 East
5 1	Section 18: SW/4SE/4
Number of Acres:	40 gross acres
Royalty Rate:	25%
Current Lessee of Record:	Tap Rock Resources II, LLC
Pooling Authority:	Yes
Overriding Royalty	N/A
Interest:	
Working Interest:	Tap Rock Resources II, LLC
Lessor:	The Board of Regents of the Texas A&M
	University System, an agency of the State of
	Texas, for the benefit of West Texas A&M
	University f/k/a West Texas State Universit
Date:	May 1, 2019
Recording Information:	Book 2150, Page 539
Legal Description:	Township 25 South, Range 36 East
	Section 18: SW/4SE/4
Number of Acres:	40 gross acres
Royalty Rate:	25%
Current Lessee of Record:	Tap Rock Resources II, LLC
Pooling Authority:	Yes
Overriding Royalty	N/A
Interest:	
Working Interest:	Tap Rock Resources II, LLC
Lessor:	Ohio State University
Date:	Unleased
Recording Information:	N/A
Legal Description:	Township 25 South, Range 36 East Section 18: SW/4SE/4
Number of Acres:	40 gross acres
Royalty Rate:	N/Ă
Current Lessee of Record:	N/A
Pooling Authority:	N/A
Overriding Royalty	N/A
Interest:	

Working Interest:

Ohio State University

Tract No. 5

Federal Lease No.: Lessor: Date: Recording Information: Legal Description:

Number of Acres: Royalty Rate: Current Lessee of Record: Overriding Royalty Interest:

Record Title: Working Interest: NMNM 127449 United States of America December 1, 2011 Book 2140, Page 910 Township 25 South, Range 36 East Section 19: W/2E/2 160 gross acres 12.5% EOG Resources Inc. Franklin Mountain Royalty Investments, LLC; Prevail Energy, LLC; Rheiner Holdings, LLC; Monticello Minerals, LLC; Cayuga Royalties EOG Resources Inc. Tap Rock Resources II, LLC

RECAPITULATION

Tract No.	No. of Acres Committed	Percentage of Interest in Communitized Area
1	40	12.500000%
2	40	12.500000%
3	40	12.500000%
4	40	12.500000%
5	160	50.00000%
Total	320	100.0000%

.


Exhibit 3

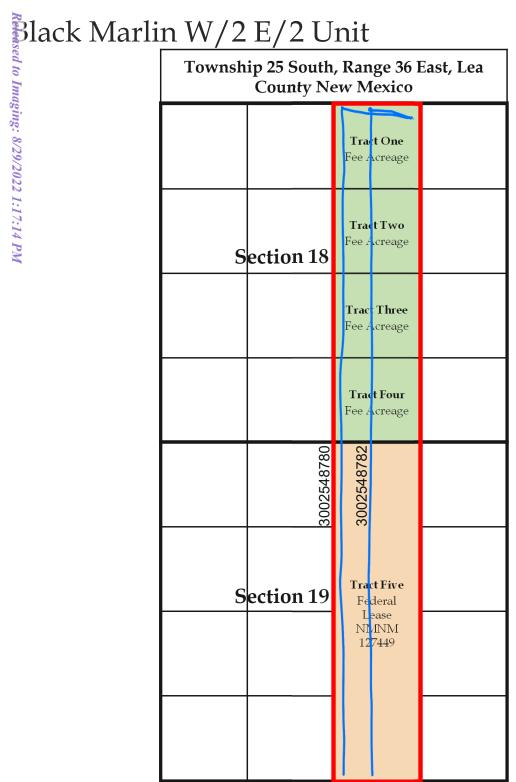
APPLICATION TO POOL COMMINGLE, STORAGE AND SALES FOR OIL AND GAS PRODUCTION AT BLACK MARLIN


WellName	Well	Туре	Mineral	Surface	Status	Unit Sectio	nTowns		Anticipated Production	Anticipated Online Date C	jii (BOD)	GAS	Gravity	
	Number	., 100	Owner	Owner		Letter			Type	ranapama onnic pare	1000	(MCFD)	- unit	BTU/cf
BLACK MARLIN FEDERAL COM	#203H	Oil	Federal	Private	New	B	L8 25S	36E	Oil, Gas, Produced Water	2/1/2022	1225	1470	41	1295
BLACK MARLIN FEDERAL COM	#204H	Oï	Federal	Private	Active	8	L8 255	36E	Oil, Gas, Produced Water	1/29/2022	480	830	41	1295
BLACK MARLIN FEDERAL COM	#213H	Oil	Federal	Private	New	0	L9 25S	36E	Oil, Gas, Produced Water	1/26/2022	1450	1420	61	1332
BLACK MARLIN FEDERAL COM	#214H	Oil	Federal	Private	Active		18 25S	36E	Oil, Gas, Produced Water	2/1/2022	505	780	61	1332
BLACK MARLIN FEDERAL COM	#216H	Oil	Federal	Private	New		18 25S	36E	Oil, Gas, Produced Water	2/1/2022	1030	1900	61	1332
		WellName BLACK MARLIN FEDERAL COM BLACK MARLIN FEDERAL COM BLACK MARLIN FEDERAL COM BLACK MARLIN FEDERAL COM	WellName BLACK MARLIN FEDERAL COM BLACK MARLIN FEDERAL COM BLACK MARLIN FEDERAL COM BLACK MARLIN FEDERAL COM	Weil Name Weil Type Omneral 0 BLACK MARLIN FEDERAL COM #203H Oil Federal 6 BLACK MARLIN FEDERAL COM #204H Oil Federal 8 BLACK MARLIN FEDERAL COM #214H Oil Federal 9 BLACK MARLIN FEDERAL COM #214H Oil Federal 9 BLACK MARLIN FEDERAL COM #214H Oil Federal 11 BLACK MARLIN FEDERAL COM #214H Oil Federal	Weil Name Weil Type Omneral 0 BLACK MARLIN FEDERAL COM #203H Oil Federal 6 BLACK MARLIN FEDERAL COM #204H Oil Federal 8 BLACK MARLIN FEDERAL COM #214H Oil Federal 9 BLACK MARLIN FEDERAL COM #214H Oil Federal 9 BLACK MARLIN FEDERAL COM #214H Oil Federal 11 BLACK MARLIN FEDERAL COM #214H Oil Federal	WellName Well Type Mineral Status 0 BLACK MARLIN FEDERAL COM #203H OI Federal Private New 6 BLACK MARLIN FEDERAL COM #203H OI Federal Private Active 8 BLACK MARLIN FEDERAL COM #203H OI Federal Private Active 8 BLACK MARLIN FEDERAL COM #213H OII Federal Private Active 7 BLACK MARLIN FEDERAL COM #214H OII Federal Private Active 9 BLACK MARLIN FEDERAL COM #214H OII Federal Private Network 1 BLACK MARLIN FEDERAL COM #214H OII Federal Private Network 1 BLACK MARLIN FEDERAL COM #216H OII Federal Private Network	WeilName Weil Type Mineral Status Letter Section 0 BLACK MARLIN FEDERAL COM #203H OII Federal Private New B 6 BLACK MARLIN FEDERAL COM #203H OII Federal Private New B 8 BLACK MARLIN FEDERAL COM #204H OII Federal Private Active B 8 BLACK MARLIN FEDERAL COM #214H OII Federal Private Active B 9 BLACK MARLIN FEDERAL COM #214H OII Federal Private Active B 9 BLACK MARLIN FEDERAL COM #214H OII Federal Private New B 9 BLACK MARLIN FEDERAL COM #216H OII Federal Private New B	Weil Name Weil Type Mineral Surface Startus Letter Section 0 BLACK MARLIN FEDERAL COM #233H OII Federal Private New B 18 6 BLACK MARLIN FEDERAL COM #234H OII Federal Private Active B 18 7 BLACK MARLIN FEDERAL COM #234H OII Federal Private Active B 18 8 BLACK MARLIN FEDERAL COM #214H OII Federal Private Active B 18 9 BLACK MARLIN FEDERAL COM #214H OII Federal Private New B 18 10 Federal Private New B 18	Weil Name Weil Type Owneral Startace Startace Townshi 0 BLACK MARLIN FEDERAL COM #233H Oil Federal Private New B 18 255 0 BLACK MARLIN FEDERAL COM #234H Oil Federal Private New B 18 255 0 BLACK MARLIN FEDERAL COM #234H Oil Federal Private Active B 18 255 0 BLACK MARLIN FEDERAL COM #213H Oil Federal Private Active B 18 255 1 BLACK MARLIN FEDERAL COM #213H Oil Federal Private New B 18 255 1 BLACK MARLIN FEDERAL COM #216H Oil Federal Private New B 18 255 1 BLACK MARLIN FEDERAL COM #216H Oil Federal Private New B 18 255	Weil Name Weil Type Mineral Surface Status Letter Section Townshi Range 0 BLACK MARLIN FEDERAL COM #233H OII Federal Private New 8 18 255 36E 0 6 BLACK MARLIN FEDERAL COM #234H OII Federal Private Active 8 18 255 36E 0 6 BLACK MARLIN FEDERAL COM #234H OII Federal Private Active 8 18 255 36E 0 7 BLACK MARLIN FEDERAL COM #213H OII Federal Private New 8 18 255 36E 0 7 BLACK MARLIN FEDERAL COM #213H OII Federal Private New 8 18 255 36E 0 9 BLACK MARLIN FEDERAL COM #216H OII Federal Private New 8 18 255 36E 0 <tr< td=""><td>Well Name Well Type Mineral Surface Surface Townshi Range Anticipated Production Anticipated Production</td><td>Well Name Well Type Owner/ Owner Surface Type Ownshi Rage Anticipated Production Antipated Online Date Oil (0 BLACK MARLIN FEDERAL COM #203H Oil Federal Private New B 18 255 36E Oil, Gas, Produced Water 2/1/2022 2/1/2022 0 BLACK MARLIN FEDERAL COM #204H Oil Federal Private Active B 18 255 36E Oil, Gas, Produced Water 2/1/2022 2/1/</td><td>Well Name Well Type Owner Startage Foundation Anticipated Production Anticipated Production Anticipated Production Anticipated Production Gong <th< td=""><td>Well Name Well Number Type Mineral Surface Surface</td></th<></td></tr<>	Well Name Well Type Mineral Surface Surface Townshi Range Anticipated Production Anticipated Production	Well Name Well Type Owner/ Owner Surface Type Ownshi Rage Anticipated Production Antipated Online Date Oil (0 BLACK MARLIN FEDERAL COM #203H Oil Federal Private New B 18 255 36E Oil, Gas, Produced Water 2/1/2022 2/1/2022 0 BLACK MARLIN FEDERAL COM #204H Oil Federal Private Active B 18 255 36E Oil, Gas, Produced Water 2/1/2022 2/1/	Well Name Well Type Owner Startage Foundation Anticipated Production Anticipated Production Anticipated Production Anticipated Production Gong Gong <th< td=""><td>Well Name Well Number Type Mineral Surface Surface</td></th<>	Well Name Well Number Type Mineral Surface Surface

Released to Imaging: 8/29/2022 1:17:14 PM

Black Marli	n E/2	E /2 Ur	nit	
ed to Ima	Townsh	ip 25 South County No	, Range 36 l ew Mexico	East, Lea
çing: 8/29/2022				Tract One Fee Acreage
RBlack Marli RBlack Marli		Sect	ion 18	Tract Two Fee Acreage
				Trac : Three Fee Acreage
			83	976 977
			3002548783	3002546976 3002546977
		Sect	ion 19	Tract Fou : Federal Lease NNINM
				127449







ADDR1	ADDR2	ADDR3	ADDR4	ADDR5
Office of Natural Resources Revenue	PO Box 25627	Denver	CO	80225-0627
Penrock Oil Corporation	PO Box 2769	Hobbs	NM	88241
Eileen Heard	10317 S Del Rey Dr	Yuma	AZ	85367
Michael Harrison Moore	PO Box 205576	Dallas	TX	75320
The Southwestern Baptist	10 00x 200070	Dullus	IA	75520
Theological, Seminary A TX NP c/o	1717 Main Street Ste 1400	Dallas	тх	75201
Highground Advisors		Danas	17	,5201
Dorothy Louise Hall	2040 43rd Ave E Unit 512	Seattle	WA	98112
Charles Morris Hall	8723 N Moonfire Dr	Tucson	AZ	85743
Christopher Chesser	801 West Taos Street	Hobbs	NM	88240
David Chesser	PO Box 1086	Jal	NM	88252
University of the Southwest				
Foundation	6610 N Lovington Hwy	Hobbs	NM	88240
Texas Tech University, Farmers	6421 Camp Bowie Blvd.,	E	-	76446
National Co Agent	Suite 314	Fort Worth	ТХ	76116
Jeffery Frank Skinner	140 Tamarack Drive	Athens	GA	30605
Rebecca A Crain	625 Country Club Dr	Heath	ТХ	75032
	8715 S Doubleheader Ranch	Morrison	<u> </u>	20465
Bryan T Finn	Rd	Morrison	CO	80465
William S Finn	117 Hurstwood Ct	Ann	ТΧ	75409
Nathan N Stiles	PO Box 336	Allen	ТΧ	75013
Kevin Morris Hall	5136 Cedar St	Gulfbreeze	FL	32563
Aaron Lee Fowler	35269 Gatu Court	Wildomar	CA	92595
Gary Sewell Hall	500 Westover Dr #17863	Sanford	NC	27330
Jason Hamilton Fowler	129 Caroline Avenue, Apt 7	Pikeville	KY	41501
Sean Fulton Hall	1916 Starlight Dr	Marietta	GA	30062
Weslaco First United Methodist	520 S Illinois Avenue	Weslaco	тх	78596
Church		Weshalo	17	,0550
First United Methodist Church	600 Main Street, PO Box 549	Panhandle	тх	79068
Panhandle				,,,,,,,,,,,,,,,,,,,,,,,,,,,,,,,,,,,,,,,
Haskell Foundation	155 Indian Avenue, Box, BOX	Lawrence	KS	66046
	5019			
Jere L Berry	1051 SW Cherry Blossom	Palm City	FL	34990
Joanne Blount	PO Box 165	Glenwood	NM	88039
James W Brown	PO Box 69	Elephant Butte	NM	87935
John W Brown	10829 Lowe NE	Albuquerque	NM	87111
Blocker Family Trust	10430 Sunnyland Dr	Tuscaloosa	AL	35405
Beverly B Blair	2635 Bamboo Drive	Lake Havasu City	AZ	86403
J L Burke III	8928 Meadowknoll Drive	Dallas	ТХ	75243
Marilyn Burke Salter	20031 82ND Avenue W	Edmonds	WA	98026
Nancy I Farmer	5136 E 35TH Street	Tulsa	OK	74135
Bill and Gail Kinyon Revocable Trust	1717 Colonial Parkway	Clovis	NM	88101
James L Tucker	PO Box 143	Jal	NM	88252
Robert Arthur Singleton	1325 FM 637	Corsicana	TX	75109
Sherri Singleton Ross	PO Box R	Frost	ТХ	76641



Jennie L Mendelzon, Donald Lee Schwanke as AIF	909 Palm Ave	La Feria	тх	78559
Kay Lynne Skinner	1714 86th Street NW	Bradenton	FL	34209
Norman K Krouskop Jr & Lucy M Krouskop Co Trustees of Trust B	4710 Sate Highway 11 West	Pittsburgh	тх	75686
Meridian 102 LP, Providence Energy LTD as AIF	16400 North Dallas Parkway, Suite 400	Dallas	ТХ	75248
The Board of Regents of the Texas A&M, Univ Sys FBO West Texas A&N Univ	301 Tarrow Street, Moore/Connally Building 6th Floor	College Station	ТХ	77840-7896
Sandia Minerals LLC	44 Cook Street, Suite 1000	Denver	CO	80206
Cayuga Royalties LLC	PO Box 540711	Houston	ТХ	77254
Monticello Minerals LLC	4128 Bryn Mawr Dr	Dallas	ТХ	75225
Prevail Energy LLC	, 521 Dexter St	Denver	CO	80220
Rheiner Holdings LLC	PO Box 980552	Houston	ТХ	77098
David A Lefler	1926 Borland Road	Pittsburgh	PA	15243
Susan L Peterson	22 Gardner Hill Road	Greenville	PA	16125
Kristine R Cundiff	9 Tanager Dr	McKees Rocks	PA	15136
Michelle Jarvis	121 Minnock Dr	Pittsburgh	PA	15237
Franklin Mountain Royalty Investments LLC	P.O. Box 6977	Denver	СО	80206
Buffalo Bayou Resources LLC	1021 Main St Ste 1930	Houston	тх	77002
Randal Eric Singleton	187 Caddo Trail	Corsicana	тх	75109
Advance Energy Partners Hat Mesa	11490 Westheimer Road, Suite 950	Houston	тх	77077
KWF Enterprises LP	4925 Greenville Ave Ste 500	Dallas	тх	75206
HED Enterprises LP	4925 Greenville Ave Ste 500	Dallas	ТХ	75206
Michael A Kulenguski	279 Jones Mountain Rd	Madison	VA	22727
Carol A Noonan	285 N Dogwood Trl	Kitty Hawk	NC	27949
Aaron Childress	1400 McDonald St	Midland	ТХ	79703
Hunter G Davis	4408 Long Chap Dr Apt 5	Austin	тх	78746
Estate of Louise Heard Kincaid, c/o Eileen Heard	10317 Del Rey Dr	Yuma	AZ	85367
	262 Comine Del Olme	Canta Fa		97501
Kimberly Anne Caylor	263 Camino Del Olmo	Santa Fe	NM	87501
D Ann Widmayer	619 Apple Dr	Cortez	CO TV	81321
Estate of CS Ham, c/o Carl S Ham Jr	4100 SE 1000	Andrews	ТХ	79714
The Ohio State University, c/o Real Estate & Property Management	53 W 11th St	Columbus		43201
Constitution Resources II LP	2901 Via Fortuna, Suite 600	Austin	ТХ	78746
Viper Energy Partners LLC	515 Central Park Drive Suite 100	Oklahoma City	ОК	73105
Desert Partners VII LP	PO Box 3579	Midland	ТХ	79702
Pheasant Energy LLC	PO Box 471458	Fort Worth	ТХ	76147
Exile Royalty Company LLC	515 Houston Street Suite 631	Fort Worth	ТХ	76102
Tap Rock Resources II	523 Park Point Dr Ste 200	Golden	CO	80401
Veritas Permian Resources LLC	PO Box 10850	Fort Worth	ТХ	76114
		-		

Allen Clay Davis	PO Box 962	Ardmore	OK	73402
Barbara B Broeder	300 71st St Ste 303	Miami Beach	FL	33141
C&D Barnhill Family Limited Partnership	PO Box 1948	Santa Fe	NM	87504
Charlotte Susanne E Garza	324 Heneretta Drive	Hurst	ТΧ	76054
CMG Oil Properties LLC	PO Box 3627	Tulsa	ОК	74101-3627
COG Operating LLC	600 W Illinois Ave	Midland	ТΧ	79701-4882
Concho Oil & Gas LLC	600 West Illinois Avenue	Midland	ТΧ	79701
Donna Kay Hammack	2911 Sable Crossing	San Antonio	ТΧ	78232
Georgia Davis Griffith	3302 Trailing Heart Rd	Roswell	NM	88201
Temer & Matthews Rev Trust, James				
L Matthew and Michele E Temer, Trustees	6736 Pasilla Rd NE	Rio Rancho	NM	87144
James M Davis	PO Box 4251	Midland	ТХ	79704
Jeanene Hall	613 D Bullock Ave	Socrocco	NM	87801
Jerry Billington	208 Mable Ave	Princeton	ТХ	75407
Karen Freck Rogneruf	30104 Cibolo Oaks	Fair Oaks Ranch	ТХ	78015
The Lee and Judy Davis Revocable			17	,0010
Trust, Leland E Davis and Judith E	625 9th Ave. SE	St. Cloud	MN	56304
Davis, Co-Trustees				50001
Mason Energy Corporation	PO Box 3627	Tulsa	ОК	74101-3627
Michael Freck	PO Box 5121	Sam Rayburn	TX	75951
Michael Hall Medlin	PO Box 506	Boerne	ТΧ	78006
Norma Baird Loving	2009 Crockett Court	Irving	ТΧ	75038
Page Baird	736 Mulberry Lane	Desoto	ТΧ	75115
Robert L Freck	, 538 4th St	Gretna	LA	70053
Robert R Matthews Inter Vivos				
Revocable Trust, Robert R Matthews,	4616 E. 54th St. Apt 216	Tulsa	ОК	74135
Trustee	·			
Shamrock Royalty LP	200 W Hwy 6 #320	Waco	ТΧ	76712
Shawn Freck	40578 N High Meadows Dr	San Tan Valley	AZ	85140
Terry Lynn Holt	1922 Vintage Dr	Corinth	ТΧ	76210
William K Hollis	1610 Heritage Lane	Mission	ТΧ	78572
Frances Herman	PO Box 61	Mukilteo	WA	98275
The Allar Company	PO Box 1567	Graham	ТΧ	76450
Hazel (Hogan) Riffel	PO Box 310422	New Braunfels	ТΧ	78131
Henry A Felt Jr	252 Fairmount Ave	Glen Rock	NJ	07452
Jerry Haynes	16125 Southeast 65th St	Ocklawaha	FL	32179
Joseph Leroy Haynes	1226 E. Walnut Street	Galion	OH	44833
Joseph Mark Gregory	8905 Random Rd	Fort Worth	ТΧ	76179
Lucy K Schmitt	5 Lehigh Ct	Columbia	SC	29223
Standard Royalty Corporation	5308 Jullington Creek Rd	Jacksonville	FL	32258
Richard J. Turnball	621 N Moccasin Pl	Sapula	ОК	74066
Tim Elmore	10013 Thompson Ave	Yukon	ОК	73099
Ken Elmore	15536 SE 89th St	Choctaw	ОК	73020
Claudia Louise Walsh	5600 Grandview Blvd	Mound	MI	55364
Clinton Craig Lewis	4801 W Yost Rd	Stillwater	ОК	74075

	201 Calle sists Dr. #200	l la manata a d	NG	20442
David Kenyon Lewis	201 Collegiate Dr, #206 57552 Twentynine Palms	Hampstead	NC	28443
John Walter Lewis	Hwy, Box 68	Yucca Valley	CA	92284
Sherri Lynn Lewis Bevan	54732 Benecia Trail	Yucca Valley	CA	92284
Polly Ann Bradley	33 Summer St	Nahant	MA	01908
Lourene Christopherson	546 S Sandusky	Tulsa	ОК	74112
Frances Lee Wisner	7798 Oakland Hills Ln	Frisco	ТХ	75036
Patricia Marie Acker	903 Golden Bear Ln	Kingswood	ТХ	77339
Christine F. Bram	1237 Mesa Crest Dr	Haslett	ТХ	76052
John B. Swan	3809 Southwest Warwick Town Rd	Topeka	KS	66601
Terry Carter Lentz	4431 S Caitlan Ave	Fort Mohave	AZ	86426
Robert L. Tester	26010 Moreno Dr	Valencia	CA	91355
Cynthia C. Tester	PO Box 5111	Snowmass Village	СО	81615
Shawn B. Tester	26010 Moreno Dr	Valencia	CA	91355
Sharon Kemmer	6009 E Seaside Walk #1	Long Beach	CA	90803
Gary Kemmer	31357 Corte Sonora	Temecula	CA	92592
Shriners Hospitals for Children	5540 Preston Rd	Dallas	ТХ	75205
Patricia Ann Rogosich	210 W Ramona Ave	Colorado Springs	СО	80905
Deborah Ann Rogosich	603 E Boulder St	Colorado Springs	СО	80903
Lee Ann Mager Morris	19447 Newcom Knoll	Lawrenceburg	IN	47025
Mary Dorothy Mager Silverman	2828 Hood St, Apt 1006	Dallas	ТХ	75219
Molly Jane Mager Fruin	19447 Newcom Knoll	Lawrenceburg	IN	47025
Michael Robert Vaughn	8902 Wildspruce Dr	Houston	ТХ	77088
Patch Energy LLC	PO Box 51068	Midland	ТХ	79710
Candlewood Resources LLC	PO Box 2402	Midland	ТХ	79702
Subterra Resources, LLC	6208 Driftwood Dr	Midland	ТХ	79707
Playa Resources, LLC	3213 Boyd Ave	Midland	ТХ	79705
Elisa Delgado	2 Paseo Galisteo	Santa Fe	NM	87508
Candace Delgado	PO Box 153	Moriarty	NM	87035
Henrietta Delgado Bratcher	611 Hudson St	Silver City	NM	88061
Sylvia Delgado	555 Exchange St	Geneva	NY	14456
Terry Herrmann	800593 South Hwy 18	Agra	ОК	74824
Curtis Herrmann	810492 South Hwy 18	Agra	ОК	74824
Linda Herrmann Fick	790273 South 3460 Rd	Agra	ОК	74824
Lora Jackson	790191 South 3450 Rd	Agra	ОК	74824
Kyle Herrmann	345324 East 800 Rd	Agra	ОК	74824
Greg Greenfield	1310 Steele Ave	Chandler	ОК	74834
Tamara Gale Greenfield Deaton	318 Kiowa Dr East	Gainesville	ТХ	76240
Yvonne Thompson Myers	2610 West Hwy 130	New Castle	ОК	73065
Cheryl Lynn Thompson Morris	760 Ash Mesa Rd	Delta	СО	81416
Brenda Kay Thompson Solomon	14708 May Ave	Oklahoma City	ОК	73170
Fred Thompson	810298 South Hwy 18	Agra	ОК	74824
Shandon L. Greenfield, Trustee of the	-			
Dianna Greenfield Rev Living Trust		Cuchin-	OK	74000
FBO Shandon Greenfield and Teigun	3522 E Deep Rock Rd	Cushing	ОК	74023
Greenfield				

Bureau of Land Management	301 Dinosaur Trail	Santa Fe	NM	87508
Bureau of Land Management	620 E Greene St.	Carlsbad	NM	88220



Adam G. Rankin Phone (505) 954-7294 Fax (505) 819-5579 AGRankin@hollandhart.com

February 8, 2022

<u>CERTIFIED MAIL</u> <u>RETURN RECEIPT REQUESTED</u>

TO: ALL AFFECTED PARTIES

Re: Application of Tap Rock Operating, LLC for administrative approval to surface commingle (lease commingle) oil and gas production at the Black Marlin Tank Battery located in the N/2 NE/4 of Section 18, Township 25 South, Range 36 East, and to add additional wells.

Ladies and Gentlemen:

Enclosed is a copy of the above-referenced application, which was filed with the New Mexico Oil Conservation Division on this date. Any objection to this application must be filed in writing within twenty days from this date at the Division's Santa Fe office located at 1220 South St. Francis Drive, Santa Fe, New Mexico, 87505. If no objection is received within this twenty-day period, this application may be approved administratively by the Division.

If you have any questions about this application, please contact the following:

Jeff Trlica Regulatory Analyst Tap Rock Operating, LLC (720) 772-5910

Sincerely,

Adam G. Rankin ATTORNEY FOR TAP ROCK OPERATING, LLC

Parent	Mail	Company	Name	Address 1	Address 2	City	ST	Zip	MailClass	TrackingNo	Well
ID	Date					-		•		-	
31309	02/08/		William K Hollis	1610 Heritage Ln		Mission	TX	78572-	Certified with	941481189876	71800 - Exhibit 4 -
	2022							4528	Return Receipt	5844147045	Black Marlin
									(Signature)		Ownership
											18202451v1 - 99
31309	02/08/		Terry Lynn Holt	1922 Vintage Dr		Corinth	ТХ	76210-	Certified with	941481189876	71800 - Exhibit 4 -
	2022							2803	Return Receipt	5844147090	Black Marlin
									(Signature)		Ownership
											18202451v1 - 98
31309	02/08/		Shawn Freck	40578 N High		San Tan	AZ	85140-	Certified with	941481189876	71800 - Exhibit 4 -
	2022			Meadows Dr		Valley		5648	Return Receipt	5844147007	Black Marlin
									(Signature)		Ownership
											18202451v1 - 97
31309	02/08/		Shamrock Royalty LP	200 W State		Waco	тх	76712-	Certified with	941481189876	71800 - Exhibit 4 -
	2022			Highway 6 Ste 320				3983	Return Receipt	5844147021	Black Marlin
									(Signature)		Ownership
											18202451v1 - 96
31309		Robert R Matthews	Robert R Matthews,	4616 E 54th St Apt		Tulsa	ОК	74135-	Certified with		71800 - Exhibit 4 -
	2022	Inter Vivos Revocable	Trustee	216				6212	Return Receipt	5844147069	Black Marlin
		Trust,							(Signature)		Ownership
	·										18202451v1 - 95
31309	02/08/		Robert L Freck	538 4th St		Gretna	LA	70053-	Certified with	941481189876	71800 - Exhibit 4 -
	2022							5924	Return Receipt	5844147052	Black Marlin
									(Signature)		Ownership
						-					18202451v1 - 94
31309	02/08/		Page Baird	736 Mulberry Ln		Desoto	ТХ	75115-	Certified with	941481189876	71800 - Exhibit 4 -
	2022							1425	Return Receipt	5844147014	Black Marlin
									(Signature)		Ownership
											18202451v1 - 93
31309	02/08/		Norma Baird Loving	2009 Crockett Ct		Irving	ТХ	75038-	Certified with	941481189876	71800 - Exhibit 4 -
	2022							6227	Return Receipt	5844147335	Black Marlin
									(Signature)		Ownership
21200	02/00/					Deers -		70000		041401400076	18202451v1 - 92
31309	02/08/		Michael Hall Medlin	PO Box 506		Boerne	ТХ	78006-	Certified with		71800 - Exhibit 4 -
	2022							0506	Return Receipt	5844147342	Black Marlin
									(Signature)		Ownership
											18202451v1 - 91

Parent	Mail	Company	Name	Address 1	Address 2	City	ST	Zip	MailClass	TrackingNo	Well
ID	Date			1	1	1				1	
31309	02/08/		Michael Freck	PO Box 5121		Jasper	ТХ	75951-	Certified with		71800 - Exhibit 4 -
	2022							7701	Return Receipt	5844147397	Black Marlin
									(Signature)		Ownership
											18202451v1 - 90
31309	02/08/		David Chesser	PO Box 1086		Jal	NM	88252-	Certified with	941481189876	71800 - Exhibit 4 -
	2022							1086	Return Receipt	5844148066	Black Marlin
									(Signature)		Ownership
24200	02/00/		NA	DO Day 2027		Tulas	01	744.04		044404400076	18202451v1 - 9 71800 - Exhibit 4 -
31309	02/08/		Mason Energy	PO Box 3627		Tulsa	ОК	74101-	Certified with		
	2022		Corporation					3627	Return Receipt	5844147328	Black Marlin
									(Signature)		Ownership
24200	02/00/	The Lee and Looks	Laland C Davis and	COT Oth Aug CT		Ct. Classel		56204	Certified with	941481189876	18202451v1 - 89 71800 - Exhibit 4 -
31309		The Lee and Judy	Leland E Davis and	625 9th Ave. SE		St Cloud		56304			
	2022	Davis Revocable Trust,	,						Return Receipt	5844147366	Black Marlin
			Trustees						(Signature)		Ownership
31309	02/08/		Karen Freck Rogneruf	30104 Cibolo Oaks		Fair Oaks	тх	78015-	Certified with	941481189876	18202451v1 - 88 71800 - Exhibit 4 -
51309	2022		Kalen Fleck Rogherun			Ranch	1	4326	Return Receipt	5844147311	Black Marlin
	2022					Nation		4520		5644147511	
									(Signature)		Ownership
31309	02/08/		Jerry Billington	208 Mabel Ave		Princeton	тх	75407-	Certified with	941481189876	18202451v1 - 87 71800 - Exhibit 4 -
51505	2022		Jerry Dinington			Thileeton		9443	Return Receipt	5844147175	Black Marlin
	2022							9445	· · ·	5644147175	Ownership
									(Signature)		18202451v1 - 86
31309	02/08/		Jeanene Hall	613 Bullock Ave		Socorro	NM	87801-	Certified with	941481189876	71800 - Exhibit 4 -
01000	2022			Apt D		0000110		4965	Return Receipt	5844147137	Black Marlin
	2022							-505	(Signature)	5044147157	Ownership
									(Signature)		18202451v1 - 85
31309	02/08/		James M Davis	PO Box 4251		Midland	тх	79704-	Certified with	941481189876	71800 - Exhibit 4 -
	2022							4251	Return Receipt	5844147144	Black Marlin
									(Signature)		Ownership
									(Signature)		18202451v1 - 84
31309	02/08/	Temer & Matthews	James L Matthew and	6736 Pasilla Rd NE		Rio Rancho	NM	87144-	Certified with	941481189876	71800 - Exhibit 4 -
	2022	Rev Trust,	Michele E Temer,					4950	Return Receipt	5844147199	Black Marlin
		,	Trustees						(Signature)		Ownership
									, , ,		18202451v1 - 83

Parent	Mail	Company	Name	Address 1	Address 2	City	ST	Zip	MailClass	TrackingNo	Well
ID	Date		1		1	1			1		
31309	02/08/		Georgia Davis Griffith	3302 Trailing		Roswell	NM	88201-	Certified with	941481189876	71800 - Exhibit 4 -
	2022			Heart Rd				6772	Return Receipt	5844147106	Black Marlin
									(Signature)		Ownership
											18202451v1 - 82
31309	02/08/		Donna Kay Hammack	2911 Sable Xing		San Antonio	ТХ	78232-	Certified with	941481189876	71800 - Exhibit 4 -
	2022							4190	Return Receipt	5844147168	Black Marlin
									(Signature)		Ownership
											18202451v1 - 81
31309	02/08/		Concho Oil & Gas LLC	600 W Illinois Ave		Midland	ТХ	79701-	Certified with	941481189876	71800 - Exhibit 4 -
	2022							4882	Return Receipt	5844147151	Black Marlin
									(Signature)		Ownership
											18202451v1 - 80
31309	02/08/		Christopher Chesser	801 W Taos St		Hobbs	NM	88240-	Certified with	941481189876	71800 - Exhibit 4 -
	2022							1189	Return Receipt	5844148059	Black Marlin
									(Signature)		Ownership
											18202451v1 - 8
31309	02/08/		COG Operating LLC	600 W Illinois Ave		Midland	ТХ	79701-	Certified with	941481189876	71800 - Exhibit 4 -
	2022							4882	Return Receipt	5844147113	Black Marlin
									(Signature)		Ownership
											18202451v1 - 79
31309	02/08/		CMG Oil Properties LLC	PO Box 3627		Tulsa	ОК	74101-	Certified with	941481189876	71800 - Exhibit 4 -
	2022							3627	Return Receipt	5844147670	Black Marlin
									(Signature)		Ownership
											18202451v1 - 78
31309	02/08/		Charlotte Susanne E	324 Heneretta Dr		Hurst	тх	76054-	Certified with	941481189876	71800 - Exhibit 4 -
	2022		Garza					2242	Return Receipt	5844147632	Black Marlin
									(Signature)		Ownership
											18202451v1 - 77
31309	02/08/		C&D Barnhill Family	PO Box 1948		Santa Fe	NM	87504-	Certified with	941481189876	71800 - Exhibit 4 -
	2022		Limited Partnership					1948	Return Receipt	5844147687	Black Marlin
									(Signature)		Ownership
24225	00 /05 /							00111			18202451v1 - 76
31309	02/08/		Barbara B Broeder	300 71st St Ste		Miami Beach	FL	33141-	Certified with	941481189876	71800 - Exhibit 4 -
	2022			303				3075	Return Receipt	5844147649	Black Marlin
									(Signature)		Ownership
											18202451v1 - 75

Parent	Mail	Company	Name	Address 1	Address 2	City	ST	Zip	MailClass	TrackingNo	Well
ID	Date										
31309	02/08/		Allen Clay Davis	PO Box 962		Ardmore	ОК	73402-	Certified with	941481189876	71800 - Exhibit 4 -
	2022							0962	Return Receipt	5844147694	Black Marlin
									(Signature)		Ownership
											18202451v1 - 74
31309	02/08/		Veritas Permian	PO Box 10850		Fort Worth	ТΧ	76114-	Certified with	941481189876	71800 - Exhibit 4 -
	2022		Resources LLC					0850	Return Receipt	5844147601	Black Marlin
									(Signature)		Ownership
											18202451v1 - 73
31309	02/08/		Tap Rock Resources II	523 Park Point Dr		Golden	со	80401-	Certified with	941481189876	71800 - Exhibit 4 -
	2022			Ste 200				9387	Return Receipt	5844147625	Black Marlin
									(Signature)		Ownership
											18202451v1 - 72
31309	02/08/		Exile Royalty Company			Fort Worth	тх	76102-	Certified with		71800 - Exhibit 4 -
	2022		LLC	Ste 631				3981	Return Receipt	5844147663	Black Marlin
									(Signature)		Ownership
											18202451v1 - 71
31309	02/08/		Pheasant Energy LLC	PO Box 471458		Fort Worth	ТΧ	76147-	Certified with	941481189876	71800 - Exhibit 4 -
	2022							1458	Return Receipt	5844147656	Black Marlin
									(Signature)		Ownership
24200	02/02/			0700 N NA C		-		05740		0.44.404.400.076	18202451v1 - 70
31309	02/08/		Charles Morris Hall	8723 N Moonfire		Tucson	AZ	85743-	Certified with	941481189876	71800 - Exhibit 4 -
	2022			Dr				1529	Return Receipt	5844148011	Black Marlin
									(Signature)		Ownership
21200	02/08/		Desert Partners VII LP	PO Box 3579		Midland	тх	79702-	Certified with	941481189876	18202451v1 - 7 71800 - Exhibit 4 -
31309			Desert Partners VII LP	PO BOX 3579		wiidiand					
	2022							3579	Return Receipt	5844147618	Black Marlin
									(Signature)		Ownership
31309	02/08/		Viper Energy Partners	515 Central Park		Oklahoma	ОК	73105-	Certified with	941481189876	18202451v1 - 69 71800 - Exhibit 4 -
51209	2022		LLC	Dr Ste 100			UK	1756		5844147977	Black Marlin
	2022			DI SLE 100		City		1/30	Return Receipt	5844147977	
									(Signature)		Ownership
31309	02/08/		Constitution Resources	2901 Via Fortuna		Austin	тх	78746-	Certified with	941481189876	18202451v1 - 68 71800 - Exhibit 4 -
51505	2022		II LP	Ste 600		, (35(11)		7710	Return Receipt	5844147939	Black Marlin
	2022						1	1,10	(Signature)	5577777555	Ownership
											18202451v1 - 67
									1	1	1820245171 - 67

Parent	Mail	Company	Name	Address 1	Address 2	City	ST	Zip	MailClass	TrackingNo	Well
ID	Date										
31309	02/08/	The Ohio State	c/o Real Estate &	53 W 11th Ave		Columbus	ОН	43201-	Certified with	941481189876	71800 - Exhibit 4 -
	2022	University,	Property Management					2013	Return Receipt	5844147984	Black Marlin
									(Signature)		Ownership
											18202451v1 - 66
31309	02/08/		Estate of CS Ham, c/o	4100 SE 1000		Andrews	ТХ	79714-	Certified with	941481189876	71800 - Exhibit 4 -
	2022		Carl S Ham Jr					6064	Return Receipt	5844147946	Black Marlin
									(Signature)		Ownership
											18202451v1 - 65
31309	02/08/		D Ann Widmayer	619 Apple Dr		Cortez	со	81321-	Certified with		71800 - Exhibit 4 -
	2022							4060	Return Receipt	5844147991	Black Marlin
									(Signature)		Ownership
	00/00/					a . r		07504		0.44.404.400.076	18202451v1 - 64
31309	02/08/		Kimberly Anne Caylor	263 Camino Del		Santa Fe	NM	87501-	Certified with		71800 - Exhibit 4 -
	2022			Olmo				2377	Return Receipt	5844147922	Black Marlin
									(Signature)		Ownership
31309	02/08/	Estate of Louise Heard	ala Filoon Hoard	10317 S Del Rey		Yuma	AZ	85367-	Certified with	941481189876	18202451v1 - 63 71800 - Exhibit 4 -
51209	2022	Kincaid,		Dr		fullia	AZ	7315		5844147960	Black Marlin
	2022	KINCalu,						/312	Return Receipt	5844147960	
									(Signature)		Ownership 18202451v1 - 62
31309	02/08/		Hunter G Davis	4408 Long Champ		Austin	тх	78746-	Certified with	941481189876	71800 - Exhibit 4 -
51505	2022			Dr Apt 5		Austin		1172	Return Receipt	5844147953	Black Marlin
	2022							11/2	(Signature)	5044147555	Ownership
									(Signature)		18202451v1 - 61
31309	02/08/		Aaron Childress	1400 McDonald St		Midland	тх	79703-	Certified with	941481189876	71800 - Exhibit 4 -
	2022							4922	Return Receipt	5844147915	Black Marlin
	-								(Signature)		Ownership
									(8		18202451v1 - 60
31309	02/08/		Dorothy Louise Hall	2040 43rd Ave E		Seattle	WA	98112-	Certified with	941481189876	71800 - Exhibit 4 -
	2022			Apt 512				2776	Return Receipt	5844148370	Black Marlin
									(Signature)		Ownership
											18202451v1 - 6
31309	02/08/		Carol A Noonan	285 N Dogwood		Kitty Hawk	NC	27949-	Certified with	941481189876	71800 - Exhibit 4 -
	2022			Trl				3138	Return Receipt	5844147779	Black Marlin
									(Signature)		Ownership
											18202451v1 - 59

Parent	Mail	Company	Name	Address 1	Address 2	City	ST	Zip	MailClass	TrackingNo	Well
ID	Date										
31309	02/08/		Michael A Kulenguski	279 Jones		Madison	VA	22727-	Certified with	941481189876	71800 - Exhibit 4 -
	2022			Mountain Rd				3348	Return Receipt	5844147731	Black Marlin
									(Signature)		Ownership
											18202451v1 - 58
31309	02/08/		HED Enterprises LP	4925 Greenville		Dallas	ΤХ	75206-	Certified with	941481189876	71800 - Exhibit 4 -
	2022			Ave Ste 500				4031	Return Receipt	5844147786	Black Marlin
									(Signature)		Ownership
											18202451v1 - 57
31309	02/08/		KWF Enterprises LP	4925 Greenville		Dallas	ТΧ	75206-	Certified with	941481189876	71800 - Exhibit 4 -
	2022			Ave Ste 500				4031	Return Receipt	5844147748	Black Marlin
									(Signature)		Ownership
											18202451v1 - 56
31309	02/08/		Advance Energy	11490		Houston	ТΧ	77077-	Certified with	941481189876	71800 - Exhibit 4 -
	2022		Partners Hat Mesa LLC	Westheimer Rd				6841	Return Receipt	5844147793	Black Marlin
				Ste 950					(Signature)		Ownership
					_						18202451v1 - 55
31309	02/08/		Randal Eric Singleton	187 Caddo Trl		Corsicana	ТΧ	75109-	Certified with	941481189876	71800 - Exhibit 4 -
	2022							0585	Return Receipt	5844147724	Black Marlin
									(Signature)		Ownership
											18202451v1 - 54
31309	02/08/		Buffalo Bayou	1021 Main St Ste		Houston	ТΧ	77002-	Certified with	941481189876	71800 - Exhibit 4 -
	2022		Resources LLC	1930				6533	Return Receipt	5844147762	Black Marlin
									(Signature)		Ownership
24200	02/00/		Fuendalia Manustaia	DO D (077		Damage		00206		044404400076	18202451v1 - 53
31309	02/08/		Franklin Mountain	PO Box 6977		Denver	со	80206-	Certified with		71800 - Exhibit 4 -
	2022		Royalty Investments					0977	Return Receipt	5844147717	Black Marlin
			LLC						(Signature)		Ownership
21200	02/08/		Michelle Jarvis	121 Minnock Dr		Dittahunah	PA	15237-	Certified with	941481189876	18202451v1 - 52 71800 - Exhibit 4 -
31309			Iviichelle Jarvis	121 Minnock Dr		Pittsburgh	PA				
	2022							1815	Return Receipt	5844147830	Black Marlin
									(Signature)		Ownership
31309	02/08/		Kristine R Cundiff	9 Tanager Dr		Mc Kees	PA	15136-	Certified with	941481189876	18202451v1 - 51 71800 - Exhibit 4 -
21203	2022			andger Di			PA	1743			Black Marlin
	2022					Rocks		1/43	Return Receipt	5844147885	
									(Signature)		Ownership
											18202451v1 - 50

Parent	Mail	Company	Name	Address 1	Address 2	City	ST	Zip	MailClass	TrackingNo	Well
ID	Date									-	
31309	02/08/	The Southwestern	A TX NP c/o	1717 Main St Ste		Dallas	ТХ	75201-	Certified with	941481189876	71800 - Exhibit 4 -
	2022	Baptist Theological,	Highground Advisors	1400				4622	Return Receipt	5844148332	Black Marlin
		Seminary							(Signature)		Ownership
		-									18202451v1 - 5
31309	02/08/		Susan L Peterson	22 Gardner Hill Rd		Greenville	PA	16125-	Certified with	941481189876	71800 - Exhibit 4 -
	2022							9409	Return Receipt	5844147847	Black Marlin
									(Signature)		Ownership
							_				18202451v1 - 49
31309	02/08/		David A Lefler	1926 Borland Rd		Pittsburgh	PA	15243-	Certified with	941481189876	71800 - Exhibit 4 -
	2022							1528	Return Receipt	5844147892	Black Marlin
									(Signature)		Ownership
							_				18202451v1 - 48
31309	02/08/		Rheiner Holdings LLC	PO Box 980552		Houston	ТΧ	77098-	Certified with	941481189876	71800 - Exhibit 4 -
	2022							0552	Return Receipt	5844147809	Black Marlin
									(Signature)		Ownership
											18202451v1 - 47
31309	02/08/		Prevail Energy LLC	521 Dexter St		Denver	со	80220-	Certified with		71800 - Exhibit 4 -
	2022							5035	Return Receipt	5844147823	Black Marlin
									(Signature)		Ownership
											18202451v1 - 46
31309	02/08/		Monticello Minerals	4128 Bryn Mawr		Dallas	тх	75225-	Certified with	941481189876	71800 - Exhibit 4 -
	2022		LLC	Dr				6736	Return Receipt	5844147861	Black Marlin
									(Signature)		Ownership
24200	02/00/			DO D 540744			-	77254		0.44.404.400.076	18202451v1 - 45
31309	02/08/		Cayuga Royalties LLC	PO Box 540711		Houston	тх	77254-	Certified with	941481189876	71800 - Exhibit 4 -
	2022							0711	Return Receipt	5844147854	Black Marlin
									(Signature)		Ownership
21200	02/00/		Candia Minanala II C			Denver		00200	Certified with	041401100070	18202451v1 - 44 71800 - Exhibit 4 -
31309	02/08/		Sandia Minerals LLC	44 Cook St Ste		Denver	со	80206-		941481189876	
	2022			1000				5827	Return Receipt	5844147816	Black Marlin
									(Signature)		Ownership
31309	02/00/	The Board Of Regents	Liniv Svs EBO Wast	301 Tarrow St Fl 6	Moore/Conn	Collego	тх	77840-	Certified with	941481189876	18202451v1 - 43 71800 - Exhibit 4 -
31303	2022	Of The Texas A&M,	Texas A&M Univ		-	-	 ^	7896			Black Marlin
	2022	OF THE TEXAS A&IVI,			ally Building	Station		1090	Return Receipt	5844147274	
									(Signature)		Ownership
											18202451v1 - 42

Parent	Mail	Company	Name	Address 1	Address 2	City	ST	Zip	MailClass	TrackingNo	Well
ID	Date					-				-	
31309	02/08/		Meridian 102 LP,	16400 Dallas Pkwy		Dallas	ΤХ	75248-	Certified with	941481189876	71800 - Exhibit 4 -
	2022		Providence Energy LTD	Ste 400				2643	Return Receipt	5844147236	Black Marlin
			as AIF						(Signature)		Ownership
											18202451v1 - 41
31309	02/08/	Co Trustees of Trust B	Norman K Krouskop Jr	4710 Sate		Pittsburgh	ТΧ	75686	Certified with	941481189876	71800 - Exhibit 4 -
	2022		& Lucy M Krouskop	Highway 11 West					Return Receipt	5844147281	Black Marlin
									(Signature)		Ownership
											18202451v1 - 40
31309	02/08/		Michael Harrison	PO Box 205576		Dallas	ТΧ	75320-	Certified with	941481189876	71800 - Exhibit 4 -
	2022		Moore					5576	Return Receipt	5844148387	Black Marlin
									(Signature)		Ownership
											18202451v1 - 4
31309	02/08/		Kay Lynne Skinner	1714 86th St NW		Bradenton	FL	34209-	Certified with		71800 - Exhibit 4 -
	2022							9317	Return Receipt	5844147243	Black Marlin
									(Signature)		Ownership
											18202451v1 - 39
31309	02/08/		Jennie L Mendelzon,	909 Palm Ave		La Feria	ТΧ	78559-	Certified with		71800 - Exhibit 4 -
	2022		Donald Lee Schwanke					5113	Return Receipt	5844147298	Black Marlin
			as AIF						(Signature)		Ownership
											18202451v1 - 38
31309	02/08/		Sherri Singleton Ross	PO Box R		Frost	тх	76641-	Certified with		71800 - Exhibit 4 -
	2022							0917	Return Receipt	5844147205	Black Marlin
									(Signature)		Ownership
	00/00/			1005 5 007				75400	0	0.44.404.400.076	18202451v1 - 37
31309	02/08/		Robert Arthur	1325 Fm 637		Corsicana	ТΧ	75109-	Certified with	941481189876	71800 - Exhibit 4 -
	2022		Singleton					0645	Return Receipt	5844147229	Black Marlin
									(Signature)		Ownership
	00/00/			20.2.442				00050		0.44.404.400.076	18202451v1 - 36
31309	02/08/		James L Tucker	PO Box 143		Jal	NM	88252-	Certified with		71800 - Exhibit 4 -
	2022							0143	Return Receipt	5844147267	Black Marlin
									(Signature)		Ownership
21200	02/02/					Clauria		00101		041401400076	18202451v1 - 35
31309	02/08/		Bill and Gail Kinyon	1717 Colonial		Clovis	NM	88101-	Certified with		71800 - Exhibit 4 -
	2022		Revocable Trust	Pkwy				3113	Return Receipt	5844147250	Black Marlin
									(Signature)		Ownership
											18202451v1 - 34

Parent	Mail	Company	Name	Address 1	Address 2	City	ST	Zip	MailClass	TrackingNo	Well
ID	Date										
31309	02/08/		Nancy I Farmer	5136 E 35th St		Tulsa	ОК	74135-	Certified with	941481189876	71800 - Exhibit 4 -
	2022							5218	Return Receipt	5844147212	Black Marlin
									(Signature)		Ownership
											18202451v1 - 33
31309	02/08/		Marilyn Burke Salter	20031 82nd Ave		Edmonds	WA	98026-	Certified with	941481189876	71800 - Exhibit 4 -
	2022			W				6720	Return Receipt	5844148578	Black Marlin
									(Signature)		Ownership
											18202451v1 - 32
31309	02/08/		J L Burke III	8928		Dallas	тх	75243-	Certified with	941481189876	71800 - Exhibit 4 -
	2022			Meadowknoll Dr				7517	Return Receipt	5844148530	Black Marlin
									(Signature)		Ownership
											18202451v1 - 31
31309	02/08/		Beverly B Blair	2635 Bamboo Dr		Lake Havasu	AZ	86403-	Certified with	941481189876	71800 - Exhibit 4 -
	2022					City		3804	Return Receipt	5844148585	Black Marlin
									(Signature)		Ownership
											18202451v1 - 30
31309	02/08/		Eileen Heard	10317 S Del Rey		Yuma	AZ	85367-	Certified with	941481189876	71800 - Exhibit 4 -
	2022			Dr				7315	Return Receipt	5844148349	Black Marlin
									(Signature)		Ownership
											18202451v1 - 3
31309	02/08/		Blocker Family Trust	10430 Sunnyland		Tuscaloosa	AL	35405-	Certified with	941481189876	71800 - Exhibit 4 -
	2022			Dr				8964	Return Receipt	5844148547	Black Marlin
									(Signature)		Ownership
24200	02/00/			10020 Laura Ct NE		A 11		07444		044404400076	18202451v1 - 29 71800 - Exhibit 4 -
31309	02/08/		John W Brown	10829 Lowe St NE		Albuquerque	NIVI		Certified with	941481189876	
	2022							1836	Return Receipt	5844148592	Black Marlin
									(Signature)		Ownership
31309	02/08/		James W Brown	PO Box 69		Elephant		87935-	Certified with	941481189876	18202451v1 - 28 71800 - Exhibit 4 -
31309	2022		James w Brown	PO BOX 09							
	2022					Butte		0069	Return Receipt	5844148509	Black Marlin
									(Signature)		Ownership
31309	02/08/		Joanne Blount	PO Box 165		Glenwood		88039-	Certified with	941481189876	18202451v1 - 27 71800 - Exhibit 4 -
31303	2022					Gienwood		0165	Return Receipt	5844148523	Black Marlin
	2022							0102		2044140222	
									(Signature)		Ownership
											18202451v1 - 26

Parent	Mail	Company	Name	Address 1	Address 2	City	ST	Zip	MailClass	TrackingNo	Well
ID	Date										
31309	02/08/		Jere L Berry	1051 SW Cherry		Palm City	FL	34990-	Certified with	941481189876	71800 - Exhibit 4 -
	2022			Blossom Ln				1379	Return Receipt	5844148561	Black Marlin
									(Signature)		Ownership
											18202451v1 - 25
31309	02/08/		Haskell Foundation	155 Indian Ave no		Lawrence	KS	66046-	Certified with	941481189876	71800 - Exhibit 4 -
	2022			5019				4817	Return Receipt	5844148516	Black Marlin
									(Signature)		Ownership
											18202451v1 - 24
31309	02/08/		First United Methodist	PO Box 549	600 Main	Panhandle	ТΧ	79068-	Certified with	941481189876	71800 - Exhibit 4 -
	2022		Church Panhandle		Street			0549	Return Receipt	5844148479	Black Marlin
									(Signature)		Ownership
											18202451v1 - 23
31309	02/08/		Weslaco First United	520 S Illinois Ave		Weslaco	тх	78596-	Certified with		71800 - Exhibit 4 -
	2022		Methodist Church					6240	Return Receipt	5844148486	Black Marlin
									(Signature)		Ownership
	00/00/									0.44.404.400.076	18202451v1 - 22
31309	02/08/		Sean Fulton Hall	1916 Starlight Dr		Marietta	GA	30062-	Certified with		71800 - Exhibit 4 -
	2022							1842	Return Receipt	5844148448	Black Marlin
									(Signature)		Ownership
24200	02/00/		Lesse Hendler Friday			Dilessille	101	44504		044404400076	18202451v1 - 21
31309	02/08/		Jason Hamilton Fowler	129 Caroline Ave		Pikeville	KY	41501-	Certified with	941481189876	71800 - Exhibit 4 -
	2022			Apt 7				1101	Return Receipt	5844148400	Black Marlin
									(Signature)		Ownership
31309	02/08/		Penrock Oil	PO Box 2769		Hobbs		88241-	Certified with	941481189876	18202451v1 - 20 71800 - Exhibit 4 -
21203	2022			PO BOX 2709		HUDDS		2769	Return Receipt	5844148394	Black Marlin
	2022		Corporation					2709		5644146594	
									(Signature)		Ownership
31309	02/08/		Gary Sewell Hall	500 Westover Dr		Sanford	NC	27330-	Certified with	941481189876	18202451v1 - 2 71800 - Exhibit 4 -
51505	2022		Gury Sewen Hun	no 17863		Samora		8941	Return Receipt	5844148424	Black Marlin
	2022			10 17805				0541	(Signature)	5044140424	Ownership
									(Signature)		18202451v1 - 19
31309	02/08/		Aaron Lee Fowler	35269 Gatu Ct		Wildomar	CA	92595-	Certified with	941481189876	71800 - Exhibit 4 -
	2022							9694	Return Receipt	5844148462	Black Marlin
									(Signature)		Ownership
											18202451v1 - 18

Parent	Mail	Company	Name	Address 1	Address 2	City	ST	Zip	MailClass	TrackingNo	Well
ID	Date										
31309	02/08/		Kevin Morris Hall	5136 Cedar St		Gulf Breeze	FL	32563-	Certified with	941481189876	71800 - Exhibit 4 -
	2022							8847	Return Receipt	5844148455	Black Marlin
									(Signature)		Ownership
											18202451v1 - 17
31309	02/08/		Nathan N Stiles	PO Box 336		Allen	ТХ	75013-	Certified with	941481189876	71800 - Exhibit 4 -
	2022							0006	Return Receipt	5844148417	Black Marlin
									(Signature)		Ownership
											18202451v1 - 16
31309	02/08/		Bureau of Land	620 E Greene St		Carlsbad	NM	88220-	Certified with	941481189876	71800 - Exhibit 4 -
	2022		Management					6292	Return Receipt	5844146697	Black Marlin
									(Signature)		Ownership
											18202451v1 - 157
31309	02/08/		Bureau of Land	301 Dinosaur Trl		Santa Fe	NM	87508-	Certified with	941481189876	71800 - Exhibit 4 -
	2022		Management					1560	Return Receipt	5844146604	Black Marlin
									(Signature)		Ownership
						-					18202451v1 - 156
31309		Greenfield Rev Living		3522 E Deep Rock	Greenfield	Cushing	ок	74023-	Certified with		71800 - Exhibit 4 -
	2022	Trust FBO Shandon	Trustee of the Dianna	Rd	and Teigun			6414	Return Receipt	5844146628	Black Marlin
					Greenfield				(Signature)		Ownership
											18202451v1 - 155
31309	02/08/		Fred Thompson	810298 S Highway		Agra	ок	74824-	Certified with	941481189876	71800 - Exhibit 4 -
	2022			18				8445	Return Receipt	5844146666	Black Marlin
									(Signature)		Ownership
	aa (aa (-			0.44.404.400.076	18202451v1 - 154
31309	02/08/			14708 S May Ave		Oklahoma	ОК	73170-	Certified with	941481189876	71800 - Exhibit 4 -
	2022		Solomon			City		5500	Return Receipt	5844146611	Black Marlin
									(Signature)		Ownership
21200	02/00/		Chamilting The second			Dalta	60	01446		041401400076	18202451v1 - 153
31309	02/08/		Cheryl Lynn Thompson	760 Ash Mesa Rd		Delta	СО	81416-	Certified with	941481189876	71800 - Exhibit 4 -
	2022		Morris					8770	Return Receipt	5844146970	Black Marlin
									(Signature)		Ownership
21200	02/08/		Vuenne Thempser	2610 W/ Highway		Nowoostla	01	73065-	Certified with	941481189876	18202451v1 - 152 71800 - Exhibit 4 -
31309	02/08/		Yvonne Thompson	2610 W Highway		Newcastle	ОК				
	2022		Myers	130				6188	Return Receipt	5844146932	Black Marlin
									(Signature)		Ownership
											18202451v1 - 151

Parent	Mail	Company	Name	Address 1	Address 2	City	ST	Zip	MailClass	TrackingNo	Well
ID	Date										
31309	02/08/		Tamara Gale	318 Kiowa Dr E		Gainesville	TX	76240-	Certified with	941481189876	71800 - Exhibit 4 -
	2022		Greenfield Deaton					9562	Return Receipt	5844146987	Black Marlin
									(Signature)		Ownership
											18202451v1 - 150
31309	02/08/		William S Finn	117 Hurstwood Ct		Anna	ТХ	75409-	Certified with		71800 - Exhibit 4 -
	2022							0016	Return Receipt	5844148035	Black Marlin
									(Signature)		Ownership
											18202451v1 - 15
31309	02/08/		Greg Greenfield	1310 Steele Ave		Chandler	ОК	74834-	Certified with		71800 - Exhibit 4 -
	2022							4218	Return Receipt	5844146949	Black Marlin
									(Signature)		Ownership
24200	02/00/			245224 5 000 D-1		A	01	74024		0.44.404.400.076	18202451v1 - 149
31309	02/08/		Kyle Herrmann	345324 E 800 Rd		Agra	OK	74824-	Certified with		71800 - Exhibit 4 -
	2022							3002		5844146994	Black Marlin
									(Signature)		Ownership
31309	02/08/		Lora Jackson	790191 S 3450 Rd		Agra	ОК	74824-	Certified with	941481189876	18202451v1 - 148 71800 - Exhibit 4 -
51505	2022			790191 3 3430 Ku		Agra		2202		5844146901	Black Marlin
	2022							2202		5644140901	Ownership
									(Signature)		18202451v1 - 147
31309	02/08/		Linda Herrmann Fick	790273 S 3460 Rd		Agra	ок	74824-	Certified with	941481189876	71800 - Exhibit 4 -
01000	2022							6354	Return Receipt	5844146925	Black Marlin
	2022							000	(Signature)	5011110525	Ownership
											18202451v1 - 146
31309	02/08/		Curtis Herrmann	810492 S Highway		Agra	ОК	74824-	Certified with	941481189876	71800 - Exhibit 4 -
	2022			18		_		8432	Return Receipt	5844146963	Black Marlin
									(Signature)		Ownership
											18202451v1 - 145
31309	02/08/		Terry Herrmann	800593 South Hwy	,	Agra	ОК	74824	Certified with	941481189876	71800 - Exhibit 4 -
	2022			18					Return Receipt	5844146956	Black Marlin
									(Signature)		Ownership
											18202451v1 - 144
31309	02/08/		Sylvia Delgado	555 Exchange St		Geneva	NY	14456-	Certified with		71800 - Exhibit 4 -
	2022							3440	Return Receipt	5844146918	Black Marlin
									(Signature)		Ownership
											18202451v1 - 143

Parent		Company	Name	Address 1	Address 2	City	ST	Zip	MailClass	TrackingNo	Well
ID 31309	Date 02/08/		Henrietta Delgado	611 N Hudson St	1	Silver City	NM	88061-	Certified with	941481189876	71800 - Exhibit 4 -
01000	2022		Bratcher			Sirver enty		5436		5844146772	Black Marlin
	2022		Bratefiel					5450	(Signature)	5011110//2	Ownership
											18202451v1 - 142
31309	02/08/		Candace Delgado	PO Box 153		Moriarty	NM	87035-	Certified with	941481189876	71800 - Exhibit 4 -
	2022							0153	Return Receipt	5844146734	Black Marlin
									(Signature)		Ownership
											18202451v1 - 141
31309	02/08/		Elisa Delgado	2 Paseo Galisteo		Santa Fe	NM	87508-	Certified with		71800 - Exhibit 4 -
	2022							5958	Return Receipt	5844146789	Black Marlin
									(Signature)		Ownership
	·										18202451v1 - 140
31309	02/08/		Bryan T Finn	8715 S		Morrison	со	80465-	Certified with		71800 - Exhibit 4 -
	2022			Doubleheader				2518		5844148080	Black Marlin
				Ranch Rd					(Signature)		Ownership
21200	02/08/			2212 David Avia			TV	70705		941481189876	18202451v1 - 14
31309	02/08/		Playa Resources, LLC	3213 Boyd Ave		Midland	тх	79705-	Certified with		71800 - Exhibit 4 -
	2022							8202		5844146741	Black Marlin
									(Signature)		Ownership
31309	02/08/		Subterra Resources,	6208 Driftwood Dr		Midland	тх	79707-	Certified with	941481189876	18202451v1 - 139 71800 - Exhibit 4 -
51505	2022		LLC			Wildiand		1603	Return Receipt	5844146796	Black Marlin
	2022							1003	(Signature)	5844140790	Ownership
									(Signature)		18202451v1 - 138
31309	02/08/		Candlewood	PO Box 2402		Midland	тх	79702-	Certified with	941481189876	71800 - Exhibit 4 -
	2022		Resources LLC					2402	Return Receipt	5844146703	Black Marlin
									(Signature)		Ownership
											18202451v1 - 137
31309	02/08/		Patch Energy LLC	PO Box 51068		Midland	ΤХ	79710-	Certified with	941481189876	71800 - Exhibit 4 -
	2022							1068	Return Receipt	5844146765	Black Marlin
									(Signature)		Ownership
											18202451v1 - 136
31309	02/08/		Michael Robert	8902 Wildspruce		Houston	ТΧ	77088-	Certified with		71800 - Exhibit 4 -
	2022		Vaughn	Dr				1438	Return Receipt	5844146758	Black Marlin
									(Signature)		Ownership
											18202451v1 - 135

Parent	Mail	Company	Name	Address 1	Address 2	City	ST	Zip	MailClass	TrackingNo	Well
ID	Date									_	
31309	02/08/		Molly Jane Mager	19447 Newcom		Lawrencebur	IN	47025-	Certified with	941481189876	71800 - Exhibit 4 -
	2022		Fruin	Knl		g		8948	Return Receipt	5844146710	Black Marlin
									(Signature)		Ownership
											18202451v1 - 134
31309	02/08/		Mary Dorothy Mager	2828 Hood St Apt		Dallas	тх	75219-	Certified with	941481189876	71800 - Exhibit 4 -
	2022		Silverman	1006				7809	Return Receipt	5844146833	Black Marlin
									(Signature)		Ownership
											18202451v1 - 133
31309	02/08/		Lee Ann Mager Morris	19447 Newcom		Lawrencebur	IN	47025-	Certified with	941481189876	71800 - Exhibit 4 -
	2022			Knl		g		8948	Return Receipt	5844146888	Black Marlin
									(Signature)		Ownership
									-		18202451v1 - 132
31309	02/08/		Deborah Ann Rogosich	603 E Boulder St		Colorado	СО		Certified with		71800 - Exhibit 4 -
	2022					Springs		3124	Return Receipt	5844146840	Black Marlin
									(Signature)		Ownership
	00/00/			242142			~~	00005		0.44.404.400.076	18202451v1 - 131
31309	02/08/		Patricia Ann Rogosich	210 W Ramona		Colorado	со	80905-	Certified with		71800 - Exhibit 4 -
	2022			Ave		Springs		2124	•	5844146895	Black Marlin
									(Signature)		Ownership
21200	02/00/		Debesse A Crein	COE Country Club		Usath	тх	75022	Certified with	941481189876	18202451v1 - 130
31309	02/08/		Rebecca A Crain	625 Country Club		Heath		75032-			71800 - Exhibit 4 -
	2022			Dr				5849	Return Receipt	5844148042	Black Marlin
									(Signature)		Ownership
31309	02/08/		Shriners Hospitals for	5540 Preston Rd		Dallas	тх	75205-	Certified with	941481189876	18202451v1 - 13 71800 - Exhibit 4 -
31309	2022		Children	JJ40 FTEStoff Ru		Dallas	17	2637	Return Receipt	5844146802	Black Marlin
	2022		Children					2037	•	3844140802	Ownership
									(Signature)		18202451v1 - 129
31309	02/08/		Gary Kemmer	31357 Corte		Temecula	CA	92592-	Certified with	941481189876	71800 - Exhibit 4 -
01000	2022			Sonora			0, 1	6428	Return Receipt	5844146826	Black Marlin
	2022			Soliola				0420	(Signature)	5044140020	Ownership
											18202451v1 - 128
31309	02/08/		Sharon Kemmer	6009 E Seaside		Long Beach	CA	90803-	Certified with	941481189876	71800 - Exhibit 4 -
	2022			Walk Apt 1		Ŭ		5710	Return Receipt	5844146864	Black Marlin
				'					(Signature)		Ownership
											18202451v1 - 127

Parent		Company	Name	Address 1	Address 2	City	ST	Zip	MailClass	TrackingNo	Well
ID	Date	1	1	1	,	1		1	1	,	
31309	02/08/		Shawn B. Tester	26010 Moreno Dr		Valencia	CA	91355-	Certified with		71800 - Exhibit 4 -
	2022							2143	Return Receipt	5844146857	Black Marlin
									(Signature)		Ownership
											18202451v1 - 126
31309	02/08/		Cynthia C. Tester	PO Box 5111		Snowmass	со	81615-	Certified with		71800 - Exhibit 4 -
	2022					Village		5111	Return Receipt	5844146819	Black Marlin
									(Signature)		Ownership
24200	02/00/		Dahanti Tastan	20010 Managa Da			C A	01255		044404400076	18202451v1 - 125
31309	02/08/		Robert L. Tester	26010 Moreno Dr		Valencia	CA	91355-	Certified with		71800 - Exhibit 4 -
	2022							2143	Return Receipt	5844146277	Black Marlin
									(Signature)		Ownership
31309	02/08/		Town Conton Lonto	4431 S Caitlan Ave		Fort Mohave	47	86426-	Certified with	941481189876	18202451v1 - 124 71800 - Exhibit 4 -
31309			Terry Carter Lentz	4431 S Caltian Ave		Fort Monave	AZ				
	2022							5356		5844146284	Black Marlin
									(Signature)		Ownership
31309	02/08/		John B. Swan	3809 SW Worwick		Topeka	KS	66610-	Certified with	941481189876	18202451v1 - 123 71800 - Exhibit 4 -
31309	2022		John B. Swan	Town Rd		Торека		1467		5844146246	Black Marlin
	2022							1407	(Signature)	5644140240	Ownership
									(Signature)		0wnersnip 18202451v1 - 122
31309	02/08/		Christine F. Bram	1237 Mesa Crest		Haslet	тх	76052-	Certified with	941481189876	71800 - Exhibit 4 -
51505	2022			Dr		Tustee		6124	Return Receipt	5844146291	Black Marlin
	2022							0124	(Signature)	5044140251	Ownership
									(Signature)		18202451v1 - 121
31309	02/08/		Patricia Marie Acker	903 Golden Bear		Kingwood	тх	77339-	Certified with	941481189876	71800 - Exhibit 4 -
	2022			Ln				2913	Return Receipt	5844146208	Black Marlin
									(Signature)		Ownership
											18202451v1 - 120
31309	02/08/		Jeffery Frank Skinner	140 Tamarack Dr	1	Athens	GA	30605-	Certified with	941481189876	71800 - Exhibit 4 -
	2022							4515	Return Receipt	5844148097	Black Marlin
								_	(Signature)		Ownership
											18202451v1 - 12
31309	02/08/		Frances Lee Wisner	7798 Oakland Hills		Frisco	ΤХ	75036-	Certified with	941481189876	71800 - Exhibit 4 -
	2022			Ln				3093	Return Receipt	5844146222	Black Marlin
									(Signature)		Ownership
									· • · ·		18202451v1 - 119

Parent		Company	Name	Address 1	Address 2	City	ST	Zip	MailClass	TrackingNo	Well
ID	Date		1	1	1	1 .		1		1	
31309	02/08/		Lourene	546 S Sandusky		Tulsa	ОК		Certified with		71800 - Exhibit 4 -
	2022		Christopherson	Ave				4128		5844146260	Black Marlin
									(Signature)		Ownership
											18202451v1 - 118
31309	02/08/		Polly Ann Bradley	33 Summer St		Nahant	MA	01908-	Certified with		71800 - Exhibit 4 -
	2022							1436	Return Receipt	5844146253	Black Marlin
									(Signature)		Ownership
21200	02/00/			5 4722 David a Tal			C A	00004		044404400076	18202451v1 - 117 71800 - Exhibit 4 -
31309	02/08/		Sherri Lynn Lewis	54732 Benecia Trl		Yucca Valley	CA	92284-	Certified with		
	2022		Bevan					2304	Return Receipt	5844146215	Black Marlin
									(Signature)		Ownership
21200	02/08/		John Walter Lewis	57552 29 Palms		Vicees Valley	C A	92284-	Certified with	941481189876	18202451v1 - 116 71800 - Exhibit 4 -
31309			John Walter Lewis			Yucca Valley	CA				
	2022			Hwy no 68				2934		5844147588	Black Marlin
									(Signature)		Ownership
31309	02/08/		David Kenyon Lewis	201 Collegiate Dr		Hampstead	NC	28443-	Certified with	941481189876	18202451v1 - 115 71800 - Exhibit 4 -
31309	2022		David Kellyoli Lewis	Apt 206		nampsteau	NC	0828		5844147595	Black Marlin
	2022			Apt 200				0828		5644147595	Ownership
									(Signature)		0wnersnip 18202451v1 - 114
31309	02/08/		Clinton Craig Lewis	4801 W Yost Rd		Stillwater	ОК	74075-	Certified with	941481189876	1820245101 - 114 71800 - Exhibit 4 -
51505	2022		clinton craig Lewis	4001 10 1050 110		Stillwater		1148	Return Receipt	5844147526	Black Marlin
	2022							1140	(Signature)	5044147520	Ownership
									(Signature)		18202451v1 - 113
31309	02/08/		Claudia Louise Walsh	5600 Grandview		Mound	MN	55364-	Certified with	941481189876	71800 - Exhibit 4 -
	2022			Blvd				1000	Return Receipt	5844147557	Black Marlin
									(Signature)		Ownership
											18202451v1 - 112
31309	02/08/		Ken Elmore	15536 SE 89th St		Choctaw	ОК	73020-	Certified with	941481189876	71800 - Exhibit 4 -
	2022							4506	Return Receipt	5844147472	Black Marlin
	-								(Signature)		Ownership
									(8		18202451v1 - 111
31309	02/08/		Tim Elmore	10013 Thompson		Yukon	ОК	73099-	Certified with	941481189876	71800 - Exhibit 4 -
	2022			Ave				7926	Return Receipt	5844147434	Black Marlin
									(Signature)		Ownership
									, ,		18202451v1 - 110

Parent	Mail	Company	Name	Address 1	Address 2	City	ST	Zip	MailClass	TrackingNo	Well
ID	Date							•		-	
31309	02/08/	Texas Tech University,	Farmers National Co	6421 Camp Bowie		Fort Worth	ΤХ	76116-	Certified with	941481189876	71800 - Exhibit 4 -
	2022		Agent	Blvd Ste 314				5467	Return Receipt	5844148004	Black Marlin
									(Signature)		Ownership
											18202451v1 - 11
31309	02/08/		Richard J. Turnball	621 N Moccasin Pl		Sapulpa	ОК	74066-	Certified with	941481189876	71800 - Exhibit 4 -
	2022							3221	Return Receipt	5844147489	Black Marlin
									(Signature)		Ownership
											18202451v1 - 109
31309	02/08/		Standard Royalty	5308 Julington		Jacksonville	FL	32258-	Certified with	941481189876	71800 - Exhibit 4 -
	2022		Corporation	Creek Rd				3467	Return Receipt	5844147441	Black Marlin
									(Signature)		Ownership
24200	02/00/		Lucia K Caluadat			Calumatia	66	20222	Countifier of south to	044404400076	18202451v1 - 108
31309	02/08/		Lucy K Schmitt	5 Lehigh Ct		Columbia	SC	29223-	Certified with	941481189876	71800 - Exhibit 4 -
	2022							8413	Return Receipt	5844147496	Black Marlin
									(Signature)		Ownership
31309	02/08/		Joseph Mark Gregory	8905 Random Rd		Fort Worth	тх	76179-	Certified with	941481189876	18202451v1 - 107 71800 - Exhibit 4 -
51505	2022		soseph wark dregory					2733	Return Receipt	5844147403	Black Marlin
	2022							2755	(Signature)	5044147405	Ownership
									(Signature)		18202451v1 - 106
31309	02/08/		Joseph Leroy Haynes	1226 E Walnut St		Galion	ОН	44833-	Certified with	941481189876	71800 - Exhibit 4 -
	2022							2946	Return Receipt	5844147427	Black Marlin
									(Signature)		Ownership
									, ,		18202451v1 - 105
31309	02/08/		Jerry Haynes	16125 SE 65th		Ocklawaha	FL	32179-	Certified with	941481189876	71800 - Exhibit 4 -
	2022			Street Rd				2972	Return Receipt	5844147465	Black Marlin
									(Signature)		Ownership
											18202451v1 - 104
31309	02/08/		Henry A Felt Jr	252 Fairmount		Glen Rock	NJ	07452-	Certified with	941481189876	71800 - Exhibit 4 -
	2022			Ave				3609	Return Receipt	5844147458	Black Marlin
									(Signature)		Ownership
							-				18202451v1 - 103
31309	02/08/		Hazel Hogan Riffel	PO Box 310422		New	ТХ	78131-	Certified with	941481189876	71800 - Exhibit 4 -
	2022					Braunfels		0422	Return Receipt	5844147410	Black Marlin
									(Signature)		Ownership
											18202451v1 - 102

Parent	Mail	Company	Name	Address 1	Address 2	City	ST	Zip	MailClass	TrackingNo	Well
ID	Date										
31309	02/08/		The Allar Company	PO Box 1567		Graham	ΤХ	76450-	Certified with	941481189876	71800 - Exhibit 4 -
	2022							7567	Return Receipt	5844147076	Black Marlin
									(Signature)		Ownership
											18202451v1 - 101
31309	02/08/		Frances Herman	PO Box 61		Mukilteo	WA	98275-	Certified with	941481189876	71800 - Exhibit 4 -
	2022							0061	Return Receipt	5844147038	Black Marlin
									(Signature)		Ownership
											18202451v1 - 100
31309	02/08/		University of the	6610 N Lovington		Hobbs	NM	88240-	Certified with	941481189876	71800 - Exhibit 4 -
	2022		Southwest Foundation	Hwy				9120	Return Receipt	5844148028	Black Marlin
									(Signature)		Ownership
											18202451v1 - 10
31309	02/08/		Office of Natural	PO Box 25627		Denver	CO	80225-	Certified with	941481189876	71800 - Exhibit 4 -
	2022		Resources Revenue					0627	Return Receipt	5844148301	Black Marlin
									(Signature)		Ownership
											18202451v1 - 1

Affidavit of Publication

STATE OF NEW MEXICO COUNTY OF LEA

Daniel Russell, Publisher of the Hobbs lews-Sun, a newspaper published at lobbs, New Mexico, solemnly swear that he clipping attached hereto was published n the regular and entire issue of said ewspaper, and not a supplement thereof or a period of 1 issue(s).

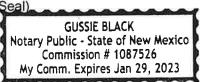
> Beginning with the issue dated February 09, 2022 and ending with the issue dated February 09, 2022.

ublisher

worn and subscribed to before me this th day of February 2022.

Business Manager

ly commission expires anuary 29, 2023



his newspaper is duly qualified to publish egal notices or advertisements within the neaning of Section 3, Chapter 167, Laws of 937 and payment of fees for said

LEGAL NOTICE February 9, 2022

Legal Notice (Publication)

<page-header><section-header><section-header><section-header>

Application of Tap Rock Operating, LLC for administrative approval to surface commingle (lease commingle) oil and gas production at the Black Marlin Tank Battery located in the N/2 NE/4 of Section 18, Township 25 South, Range 36 East, and to add additional wells. Tap Rock Operating, LLC (OGRID No. 372043), pursuant to 19.15.12.10 NMAC, seeks administrative approval to surface commingle (lease commingle) diversely owned oil and gas production at the Black Marlin Tank Battery in all existing and future infill wells drilled in the following spacing units:

(a) The 320-acre spacing unit comprised of the E/2 E/2 of Sections 18 and 19 in the Jal; Wolfcamp, West; [33813]. The spacing unit is currently dedicated to the following horizontal wells: the Black Marlin Federal Com 216H well (API. No. 30-025-48783), Black Marlin Federal Com 204H well (API. No. 30-025-46976), Black Marlin Federal Com 214H well (API. No. 30-025-46977);

(b) The 320-acre spacing unit comprised of the W/2 E/2 of Sections 18 and 19 in the Jal; Wolfcamp, West; [33813]. The spacing unit is currently dedicated to the following horizontal wells: the Black Marlin Federal Com 203H well (API. No. 30-025-48780), Black Marlin Federal Com 213H well (API. No. 30-025-48780). 48782); and

(c) Pursuant to 19.15.12.10.C(4)(g), future Jal; Wolfcamp, West; [33813] spacing units within the E/2 of Sections 18 and 19 connected to the Black Marlin Tank Battery with notice provided only to the owners of interests to be added.

Released to Imaging: 8/29/2022 1:17:14 PMy objection to this application must be filed in writing within twenty days from date of publication with the New Mexico Oil Conservation Division, 1220 South St. Francis Drive, Santa Fe, New Mexico, 87505. If no

From:	Engineer, OCD, EMNRD
То:	Adam Rankin; Paula M. Vance
Cc:	McClure, Dean, EMNRD; Kautz, Paul, EMNRD; Wrinkle, Justin, EMNRD; Powell, Brandon, EMNRD; lisa@rwbyram.com; Paradis, Kyle O; Walls, Christopher
Subject:	Approved Administrative Order CTB-1047
Date:	Monday, August 29, 2022 12:44:06 PM
Attachments:	CTB1047 Order.pdf

NMOCD has issued Administrative Order CTB-1047 which authorizes Tap Rock Operating, LLC (372043) to surface commingle or off-lease measure, as applicable, the following wells:

Well API	Well Name	UL or Q/Q	S-T-R	Pool
30-025-48783	Black Marlin Federal Com #216H	E/2 E/2	18-25S-36E	33813
	Black Mariin Federal Com #210H	E/2 E/2	19-25S-36E	33013
30-025-46976	Diach Marilin Federal Come #20411	E/2 E/2	18-25S-36E	22012
	Black Marlin Federal Com #204H	E/2 E/2	19-25S-36E	33813
30-025-46977	Black Marlin Federal Com #214H	E/2 E/2	18-25S-36E	22012
		E/2 E/2	19-25S-36E	33813
30-025-48780		W/2 E/2	18-25S-36E	22012
	Black Marlin Federal Com #203H	W/2 E/2	19-25S-36E	33813
30-025-48782		W/2 E/2	18-25S-36E	22012
	Black Marlin Federal Com #213H	W/2 E/2	19-25S-36E	33813

The administrative order is attached to this email and can also be found online at OCD Imaging.

Please review the content of the order to ensure you are familiar with the authorities granted and any conditions of approval. If you have any questions regarding this matter, please contact me.

Dean McClure Petroleum Engineer, Oil Conservation Division New Mexico Energy, Minerals and Natural Resources Department (505) 469-8211

From:	Adam Rankin
To:	McClure, Dean, EMNRD
Cc:	Paula M. Vance
Subject:	RE: [EXTERNAL] Surface Commingling Application CTB-1047 (Black Marlin)
Date:	Monday, August 8, 2022 5:48:47 PM
Attachments:	image001.png image002.png image003.png image004.png image005.png image006.png

Dean,

Tap Rock's initial estimate of an oil gravity of 61 API for the 213H, 214H, and 216H is no longer accurate. The API for <u>all</u> the wells is approximately 43.1.

From: McClure, Dean, EMNRD <Dean.McClure@state.nm.us>
Sent: Monday, August 8, 2022 10:43 AM
To: Paula M. Vance <PMVance@hollandhart.com>
Cc: Adam Rankin <AGRankin@hollandhart.com>
Subject: RE: [EXTERNAL] Surface Commingling Application CTB-1047 (Black Marlin)

External Email

Paula,

Is it still believed that wells 213H, 214H, and 216H will produce oil with a gravity of 61 API? If so, then please confirm that the commingling of this production with that from 203H and 204H will not reduce the value of that production.

Dean McClure Petroleum Engineer, Oil Conservation Division New Mexico Energy, Minerals and Natural Resources Department (505) 469-8211

From: Paula M. Vance <<u>PMVance@hollandhart.com</u>>
Sent: Monday, July 25, 2022 5:42 PM
To: McClure, Dean, EMNRD <<u>Dean.McClure@state.nm.us</u>>
Cc: Adam Rankin <<u>AGRankin@hollandhart.com</u>>
Subject: [EXTERNAL] Surface Commingling Application CTB-1047 (Black Marlin)

CAUTION: This email originated outside of our organization. Exercise caution prior to clicking on links or opening attachments.

Dean,

Good afternoon.

I'm following up on an email that you sent to Adam regarding Exhibit 3 and the oil gravity in the above-referenced commingling application.

The feedback we received is that the 61 api gravity provided was the best estimate based on data at the time, before the wells actually were on production. The most recent Black Marlin CTB api gravity was 43, taken on 3/8/22.

Let me know if you have any other follow-up questions.

Kind Regards, Paula M. Vance

Paula M. Vance Associate, Holland & Hart LLP 110 N. Guadalupe Street, Suite 1, Santa Fe, NM 87501 T 505.988.4421 F 505.216.0733 M 337.280.9055

HOLLAND&HART



CONFIDENTIALITY NOTICE: This message is confidential and may be privileged. If you believe that this email has been sent to you in error, please reply to the sender that you received the message in error; then please delete this e-mail.

STATE OF NEW MEXICO ENERGY, MINERALS AND NATURAL RESOURCES DEPARTMENT OIL CONSERVATION DIVISION

APPLICATION FOR SURFACE COMMINGLINGSUBMITTED BY TAP ROCK OPERATING, LLCORDER NO. CTB-1047

<u>ORDER</u>

The Director of the New Mexico Oil Conservation Division ("OCD"), having considered the application and the recommendation of the OCD Engineering Bureau, issues the following Order.

FINDINGS OF FACT

- 1. Tap Rock Operating, LLC ("Applicant") submitted a complete application to surface commingle the oil and gas production from the pools, leases, and wells identified in Exhibit A ("Application").
- 2. Applicant proposed a method to allocate the oil and gas production to the pools, leases, and wells to be commingled.
- 3. To the extent that ownership is identical, Applicant submitted a certification by a licensed attorney or qualified petroleum landman that the ownership in the pools, leases, and wells to be commingled is identical as defined in 19.15.12.7.B. NMAC.
- 4. To the extent that ownership is diverse, Applicant provided notice of the Application to all persons owning an interest in the oil and gas production to be commingled, including the owners of royalty and overriding royalty interests, regardless of whether they have a right or option to take their interests in kind, and those persons either submitted a written waiver or did not file an objection to the Application.
- 5. Applicant provided notice of the Application to the Bureau of Land Management ("BLM") or New Mexico State Land Office ("NMSLO"), as applicable.
- 6. Applicant in the notice for the Application stated that it sought authorization to prospectively include additional pools, leases, and wells in accordance with 19.15.12.10.C.(4)(g) NMAC.
- 7. Applicant stated that it sought authorization to surface commingle and off-lease measure, as applicable, oil and gas production from wells which have not yet been approved to be drilled, but will produce from a pool and lease identified in Exhibit A.

CONCLUSIONS OF LAW

8. OCD has jurisdiction to issue this Order pursuant to the Oil and Gas Act, NMSA 1978, §§ 70-2-6, 70-2-11, 70-2-12, 70-2-16, and 70-2-17, 19.15.12. NMAC, and 19.15.23. NMAC.

Order No. CTB-1047

- 9. Applicant satisfied the notice requirements for the Application in accordance with 19.15.12.10.A.(2) NMAC, 19.15.12.10.C.(4)(c) NMAC, and 19.15.12.10.C.(4)(e) NMAC, as applicable.
- 10. Applicant satisfied the notice requirements for the Application in accordance with 19.15.23.9.A.(5) NMAC and 19.15.23.9.A.(6) NMAC, as applicable.
- 11. Applicant's proposed method of allocation, as modified herein, complies with 19.15.12.10.B.(1) NMAC or 19.15.12.10.C.(1) NMAC, as applicable.
- 12. Commingling of oil and gas production from state, federal, or tribal leases shall not commence until approved by the BLM or NMSLO, as applicable, in accordance with 19.15.12.10.B.(3) NMAC and 19.15.12.10.C.(4)(h) NMAC.
- 13. Applicant satisfied the notice requirements for the subsequent addition of pools, leases, and wells in the notice for the Application, in accordance with 19.15.12.10.C.(4)(g) NMAC. Subsequent additions of pools, leases, and wells within Applicant's defined parameters, as modified herein, will not, in reasonable probability, reduce the commingled production's value or otherwise adversely affect the interest owners in the production to be added.
- 14. By granting the Application with the conditions specified below, this Order prevents waste and protects correlative rights, public health, and the environment.

<u>ORDER</u>

1. Applicant is authorized to surface commingle oil and gas production from the pools, leases, and wells identified in Exhibit A.

Applicant is authorized to store and measure oil and gas production off-lease from the pools, leases, and wells identified in Exhibit A at a central tank battery described in Exhibit A.

Applicant is authorized to surface commingle oil and gas production from wells not included in Exhibit A but that produce from a pool and lease identified in Exhibit A.

Applicant is authorized to store and measure oil and gas production off-lease from wells not included in Exhibit A but that produce from a pool and lease identified in Exhibit A at a central tank battery described in Exhibit A.

- 2. The allocation of oil and gas production to wells not included in Exhibit A but that produce from a pool and lease identified in Exhibit A shall be determined in the same manner as to wells identified in Exhibit A that produce from that pool and lease, provided that if more than one allocation method is being used or if there are no wells identified in Exhibit A that produce from the pool and lease, then allocation of oil and gas production to each well not included in Exhibit A shall be determined by OCD prior to commingling production from it with the production from another well.
- 3. The oil and gas production for each well identified in Exhibit A shall be separated and metered prior to commingling.

- 4. Applicant shall measure and market the commingled oil at a central tank battery described in Exhibit A in accordance with this Order and 19.15.18.15. NMAC or 19.15.23.8. NMAC.
- 5. Applicant shall measure and market the commingled gas at a well pad, central delivery point, central tank battery, or gas title transfer meter described in Exhibit A in accordance with this Order and 19.15.19.9. NMAC, provided however that if the gas is vented or flared, and regardless of the reason or authorization pursuant to 19.15.28.8.B. NMAC for such venting or flaring, Applicant shall measure or estimate the gas in accordance with 19.15.28.8.E. NMAC.
- 6. Applicant shall calibrate the meters used to measure or allocate oil and gas production in accordance with 19.15.12.10.C.(2) NMAC.
- 7. If the commingling of oil and gas production from any pool, lease, or well reduces the value of the commingled oil and gas production to less than if it had remained segregated, no later than sixty (60) days after the decrease in value has occurred Applicant shall submit a new surface commingling application to OCD to amend this Order to remove the pool, lease, or well whose oil and gas production caused the decrease in value. If Applicant fails to submit a new application, this Order shall terminate on the following day, and if OCD denies the application, this Order shall terminate on the date of such action.
- 8. Applicant may submit an application to amend this Order to add pools, leases, and subsequently drilled wells with spacing units adjacent to or within the tracts commingled by this Order by submitting a Form C-107-B in accordance with 19.15.12.10.C.(4)(g) NMAC, provided the pools, leases, and subsequently drilled wells are within the identified parameters included in the Application.
- 9. If a well is not included in Exhibit A but produces from a pool or lease identified in Exhibit A, then Applicant shall submit Forms C-102 and C-103 to the OCD Engineering Bureau after the well has been approved to be drilled and prior to off-lease measuring or commingling oil or gas production from it with the production from another well. The Form C-103 shall reference this Order and identify the well, proposed method to determine the allocation of oil and gas production to it, and the location(s) that commingling of its production will occur.
- 10. Applicant shall not commence commingling oil or gas production from state, federal, or tribal leases until approved by the BLM or NMSLO, as applicable.
- 11. If OCD determines that Applicant has failed to comply with any provision of this Order, OCD may take any action authorized by the Oil and Gas Act or the New Mexico Administrative Code (NMAC).
- 12. OCD retains jurisdiction of this matter and reserves the right to modify or revoke this Order as it deems necessary.

STATE OF NEW MEXICO OIL CONSERVATION DIVISION



8/29/2022

DATE: _____

ADRIENNE E. SANDOVAL DIRECTOR

Order No. CTB-1047

.

	State of New M Energy, Minerals and Natural R			
	Exhibit	•	·	
	Order: CTB-1047			
	Operator: Tap Rock Op	erating, LLC (372043))	
	Central Tank Battery: Black Marlin			
Cent	ral Tank Battery Location: UL A B, Secti	•	outh, Range 36 E	Cast
	Transfer Meter Location: UL A B, Secti	· · · · · · · · · · · · · · · · · · ·		
	Pools			
		Pool Name	Pool Code	
JAL; WOLFCAMP, WEST		33813		
	Leases as defined in 19.1	5.12.7(C) NMAC		
	Lease	UL or Q/Q	S-T-R	
		E/2 E/2	18-25S-36E	
	CA Wolfcamp NMNM 143300	E/2 E/2	19-25S-36E	
	CA Welfeeme NMNM 142119	W/2 E/2	18-25S-36E	
	CA Wolfcamp NMNM 143118	W/2 E/2	19-25S-36E	
	Wells			
Well API	Well Name	UL or Q/Q	S-T-R	Pool
30-025-48783	Black Marlin Federal Com #216H	E/2 E/2	18-25S-36E	33813
	Diack marini Feuci ai Com $\pi 21011$	E/2 E/2	19-25S-36E	
30-025-46976	Black Marlin Federal Com #204H	E/2 E/2	18-25S-36E	33813
50 025 40770		E/2 E/2	19-25S-36E	00010
30-025-46977	Black Marlin Federal Com #214H	E/2 E/2	18-25S-36E	33813
		E/2 E/2	19-25S-36E	
30-025-48780	Black Marlin Federal Com #203H	W/2 E/2	18-25S-36E	33813
		W/2 E/2	19-25S-36E	
30-025-48782	Black Marlin Federal Com #213H	W/2 E/2	18-25S-36E	33813
56-025-70/02		W/2 E/2	19-25S-36E	

ORDER NO. CTB-1047

.

District I 1625 N. French Dr., Hobbs, NM 88240 Phone:(575) 393-6161 Fax:(575) 393-0720 District II

811 S. First St., Artesia, NM 88210 Phone:(575) 748-1283 Fax:(575) 748-9720

District III

1000 Rio Brazos Rd., Aztec, NM 87410 Phone:(505) 334-6178 Fax:(505) 334-6170

District IV

CONDITIONS

1220 S. St Francis Dr., Santa Fe, NM 87505 Phone: (505) 476-3470 Fax: (505) 476-3462

State of New Mexico Energy, Minerals and Natural Resources Oil Conservation Division 1220 S. St Francis Dr. Santa Fe, NM 87505

CONDITIONS

Operator:	OGRID:
TAP ROCK OPERATING, LLC	372043
523 Park Point Drive	Action Number:
Golden, CO 80401	81875
	Action Type:
	[C-107] Surface Commingle or Off-Lease (C-107B)

Comprisione		
Created By		Condition
		Date
dmcclure	Please review the content of the order to ensure you are familiar with the authorities granted and any conditions of approval. If you have any questions regarding this matter, please contact me.	8/29/2022

Page 144 of 144

Action 81875