RECEIVED:	REVIEWER:	TYPE:	APP NO:
		ABOVE THIS TABLE FOR OCD DIV	/ISION USE ONLY
	- Geologia	O OIL CONSERVA cal & Engineering ancis Drive, Santo	Bureau –
	ADMINISTR	ATIVE APPLICATION	ON CHECKLIST
THIS C		L ADMINISTRATIVE APPLICAT QUIRE PROCESSING AT THE [TIONS FOR EXCEPTIONS TO DIVISION RULES AND DIVISION LEVEL IN SANTA FE
	al Resource Production, LLC		OGRID Number: 372165
	bago 30 State Com #602H		API: 30-025-50273
Ojo Chiso; Bone S	Spring, South pool		Pool Code: 97293
) TYPE OF APPLI A. Location	CATION: Check those - Spacing Unit – Simult	INDICATED BELOwhich apply for [A] aneous Dedication	
[II] Inject NOTIFICATION A. Offset B. Royal C. Applic	mingling – Storage – M DHC	LC PC OI Ire Increase – Enha WD IPI EC those which apply. ders wners, revenue owned notice	nced Oil Recovery OR
E. Notific F. Surfac G. For all	cation and/or concurre cation and/or concurre ce owner I of the above, proof of tice required	ent approval by BL <i>I</i>	I COMPLETE
administrative understand th	approval is accurate of	and complete to th ken on this applica	omitted with this application for ne best of my knowledge. I also tion until the required information and
No	ote: Statement must be comple	ted by an individual with ı	managerial and/or supervisory capacity.
			8/23/2022
aula M. Vance			Date
rint or Type Name			
DA			505-954-7286 Phone Number
takhir	Mineral Control of the Control of th		DMVance@hallandhaut.com
			PMVance@hollandhart.com

e-mail Address

Signature



Paula M. Vance Phone (505) 954-7286 PMVance@hollandhart.com

August 23, 2022

VIA ONLINE FILING

Adrienne Sandoval
Oil Conservation Division
Energy, Minerals and Natural
Resources Department
1220 South Saint Francis Drive
Santa Fe, New Mexico 87505

Re: Centennial Resource Production, LLC

Request for Administrative Approval of Unorthodox Well Location

Winnebago 30 State Com #602H well E/2 W/2 of Sections 19 and 30, T22S, R35E Lea County, New Mexico Ojo Chiso; Bone Spring, South pool [97293] API No. 30-025-50273

Dear Ms. Sandoval:

Centennial Resource Production, LLC (OGRID No. 372165), pursuant to Division Rules 19.15.16.15(C)(6) and 19.15.15.13 NMAC and applicable rules governing acreage and well location requirements for the Ojo Chiso; Bone Spring, South pool [97293], seeks administrative approval of an unorthodox well location for its **Winnebago 30 State Com #602H well** (API No. 30-025-50273), in a 320-acre, more or less, spacing unit underlying the E/2 W/2 of Sections 19 and 30, T22S, R35E, Lea County, New Mexico.

The proposed location is as follows:

- Surface location: 300' FSL and 1100' FWL (Lot 4) of Section 30
- Bottom hole location: 100' FNL and 1905' FWL (Unit C) of Section 19
- First take point: 100' FSL and 1405' FWL (Unit N) of Section 30
- Last take point: 100' FNL and 1905' FWL (Unit C) of Section 19

Since this acreage is governed by the Division's statewide rules, the completed interval for this well will be unorthodox because it is closer than the standard offsets to the western boundary of the spacing unit – thus encroaching on the W/2 W/2 of Sections 19 and 30, T22S, R35E. As explained in the engineering statement included as **Exhibit A**, approval of the unorthodox,

completed interval will allow Centennial to use its preferred well spacing plan for horizontal wells in this area, which will maximize recovery and prevent waste.

Exhibit B is a Form C-102 showing the proposed Winnebago 30 State Com #602H well encroaches on the spacing unit/tracts to the west in the W/2 W/2 of Sections 19 and 30, T22S, R35E.

Exhibit C is a plat for Sections 19 and 30, T22S, R35E, that shows the proposed Winnebago 30 State Com #602H well in relation to the adjoining spacing unit/tracts to the west. Exhibit C also includes an ownership list for the affected spacing unit to the west, showing that it is owned by Centennial, as the working interest owner. In addition, the exhibit identifies that these are State leases. Accordingly, the "affected persons" ¹ are the applicant, Centennial Resource Production, LLC, and the New Mexico State Land Office.

Exhibit D is a spreadsheet listing all affected persons and includes tracking information demonstrating that each of the affected persons was sent a copy of this application with all attachments by certified mail advising that any objections must be filed in writing with the Division within 20 days from the date the Division receives the application. The following are the affected persons:

Type	Affected Party	Location
Operator/	Centennial Resource Production, LLC	W/2 of
Working		Sections 19
Interest		and 30
Federal/State	New Mexico State Land Office	W/2 of
Mineral		Sections 19
Interest		and 30

Your attention to this matter is appreciated.

Sincerely,

Paula M. Vance

Pakhir

ATTORNEY FOR

CENTENNIAL RESOURCE PRODUCTION, LLC

¹ See NMAC §§ 19.15.2.7.A(8) [defining "affected persons" as, "in the absence of an operator, or with respect to an application wherein the operator of the spacing unit or identified tract is the applicant, each working interest owner"] and 19.15.4.12.A(2)(a).



1001 17th Street, Suite 1800 Denver, Colorado 80202

August 1, 2022

Re: Winnebago 30 State Com 602H

SHL: 300' FSL Sec. 30 & 1,100' FWL Sec. 30 T22S R35E BHL: 100' FNL Sec. 19 & 1,905 FWL Sec. 19 T22S R35E

Lea County, New Mexico

To Whom it May Concern,

Centennial Resource Production, LLC respectfully requests administrative approval on a non-standard location for the Winnebago 30 State Com 602H to allow the completed interval to be less than 330 feet from the western boundary of the existing 320.00-acre horizontal spacing unit. This well is located in the Ojo Chiso; Bone Spring, South pool [97293]. Due to the current spacing of the producing wells in this section, Centennial has planned the Winnebago 30 State Com 601H, 602H, 603H, 604H and 605H wells with at least 825 feet of spacing between each well. This spacing pattern causes the Winnebago 30 State Com 602H to be drilled less than 330 feet from the western boundary of the spacing unit. Centennial requests approval of this non-standard location to avoid causing wasted resources and reducing the production of the wells listed above.

Sincerely,

Grayson Viles

Sr. Reservoir Engineer

Centennial Resource Production, LLC

<u>District I</u> 1625 N. French Dr., Hobbs, NM 88240 Phone: (575) 393-6161 Fax: (575) 393-0720

District II 811 S. First St., Artesia, NM 88210 Phone: (575) 748-1283 Fax: (575) 748-9720 District III 1000 Rio Brazos Road, Aztec, NM 87410

Phone: (505) 334-6178 Fax: (505) 334-6170 District IV 1220 S. St. Francis Dr., Santa Fe, NM 87505 Phone: (505) 476-3460 Fax: (505) 476-3462

State of New Mexico Energy, Minerals & Natural Resources Department OIL CONSERVATION DIVISION 1220 South St. Francis Dr. Santa Fe, NM 87505

Form C-102 Revised August 1, 2011 Submit one copy to appropriate District Office

■ AMENDED REPORT

WELL LOCATION AND ACREAGE DEDICATION PLAT

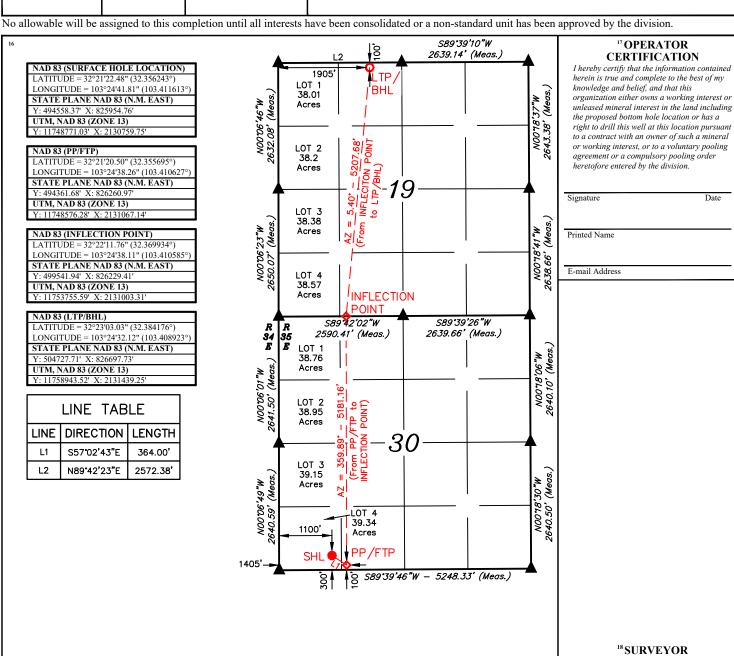
¹ API Number		² Pool Code	³ Pool Name	³ Pool Name				
⁴ Property Code			I operty Name GO 30 STATE COM	⁶ Well Number 602H				
7 OGRID No.			perator Name DURCE PRODUCTION, LLC	⁹ Elevation 3455.2'				

¹⁰ Surface Location

ſ	UL or lot no.	Section	Township	Range	Lot Idn	Feet from the	North/South line	Feet from the	East/West line	County
- [4	30	22S	35E		300	SOUTH	1100	WEST	LEA

¹¹Bottom Hole Location If Different From Surface

UL or lot no. C	Secti 19	ion)	Township 22S	Range 35E	Lot Idn	Fe	eet from the 100	North/South line NORTH	Feet from the 1905	East/West line WEST	County LEA
12 Dedicated Acre	es	13 J 0	int or Infill	14 Conso	lidation Code		15 Order No.				



CERTIFICATION

I hereby certify that the well location shown on this plat was plotted from field notes of actual surveys made by me or under my supervision, and that the same is true and correct to the best of my belief.

May 19, 2022

Date of Survey

Signature and Seal of Professional Surveyor:





EXHIBIT B



DRAWN BY: Z.T. 07-22-19 REV: 3 06-28-22 D.M.C. (WELL BORE CHANGES)

SURFACE HOLE LOCATION = PP/FTP/INFLECTION POINT

= LTP/BHL

 \triangle = SECTION CORNER LOCATED Released to Imaging: 9/27/2022 10:15:32 AM

Winnebago 30 State Com 602H NSL Map W/2 Sections 19 and 30, Township 22 South, Range 35 East, Lea County, New Mexico

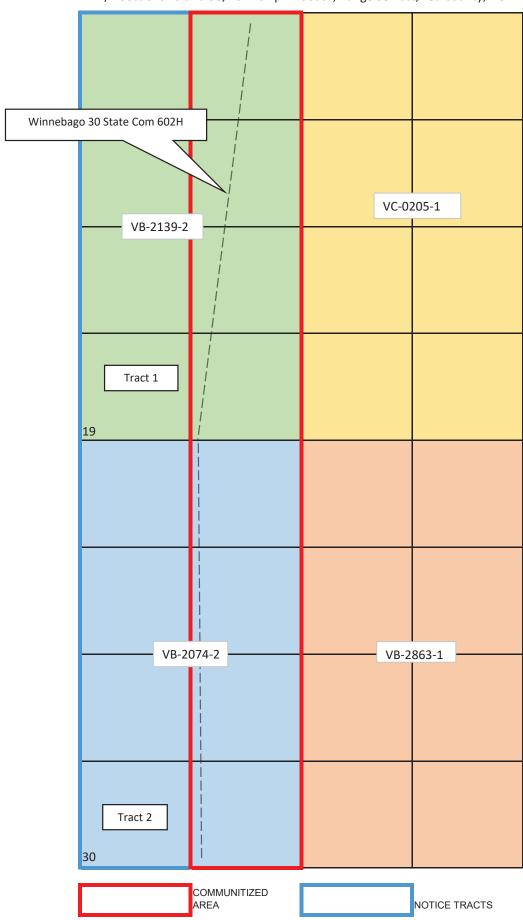


EXHIBIT C

Winnebago 30 State Com 602H NSL Notice List 7-11-2022

Tract 1: (W/2 W/2 Section 19)

Centennial Resource Production, LLC 1001 17th Street, Suite 1800 Denver, CO 80202

New Mexico State Land Office 310 Old Santa Fe Trail Santa Fe, NM 87501

Tract 2: (W/2 W/2 Section 30)

Centennial Resource Production, LLC 1001 17th Street, Suite 1800 Denver, CO 80202

New Mexico State Land Office 310 Old Santa Fe Trail Santa Fe, NM 87501

EXHIBIT D



Paula M. Vance Phone (505) 954-7286 PMVance@hollandhart.com

August 23, 2022

<u>VIA CERTIFIED MAIL</u> RETURN RECEIPT REQUESTED

TO: NEW MEXICO STATE LAND OFFICE

Re: Centennial Resource Production, LLC

Request for Administrative Approval of Unorthodox Well Location

Winnebago 30 State Com #602H well E/2 W/2 of Sections 19 and 30, T22S, R35E Lea County, New Mexico Ojo Chiso; Bone Spring, South pool [97293] API No. 30-025-50273

Ladies and Gentlemen:

Enclosed is a copy of the above-referenced application which was filed with the New Mexico Oil Conservation Division on this date. Any objection to this application must be filed in writing within twenty days from this date with the applicant and the New Mexico Oil Conservation Division, 1220 South St. Francis Drive, Santa Fe, New Mexico, 87505. If no objection is received within this twenty-day period, this application may be approved administratively by the Division.

If you have any questions about this application, please contact the following:

Gavin Smith Centennial Resource Production, LLC (720) 499-1474 Gavin.Smith@cdevinc.com

Sincerely,

Paula M. Vance

ATTORNEY FOR

CENTENNIAL RESOURCE PRODUCTION, LLC



Shipment Confirmation Acceptance Notice

Note to Mailer: The labels and volume associated to this form online, must match the labeled packages being presented to the USPS® employee with this form.

> CDEV - Winnebago 30 State Com 602H NSL CM# 94344.0001

Shipment Date:	08/23/2022
Shipped From:	
Name:	HOLLAND & HART LLP (1)
Address:	110 N GUADALUPE ST # 1
City:	SANTA FE
State:	NM ZIP+4® 87501

Type of Mail	Volume
Priority Mail Express®*	
Priority Mail®	0
First-Class Package Service®	
Returns	
International*	
Other	1
Total	1

^{*}Start time for products with service guarantees will begin when mail arrives at the local Post Office™ and items receive individual processing and acceptance scans.

B. USPS Action

Note to RSS Clerk:

- 1. Home screen > Mailing/Shipping > More
- Select Shipment Confirm
 Scan or enter the barcode/label number from PS Form 5630
- Confirm the volume count message by selecting Yes or No
 Select Pay and End Visit to complete transaction

USPS EMPLOYEE: Please scan upon pickup or receipt of mail. Leave form with customer or in customer's mail receptacle.

USPS SCAN AT ACCEPTANCE

9275 0901 1935 6200 0038 8440 95



POSTAL SER	POSIZE SERVICE ® FIIII Mailing BOOK FOI ACCOUNTABLE Mail															
Name and Address of	Sender	Check type of mail or service														
HOLLAND & HART I	LLP (1)	☐ Adult Signature Required	□ Priority Mail Express													
110 N GUADALUPE		☐ Adult Signature Restricted Delivery	☐ Registered Mail	Aff	ix Stam	p Here										
SANTA FE NM 8750		▼ Certified Mail	☐ Return Receipt for	(for	additiona	al copies o	of this receipt)	-								
		☐ Certified Mail Restricted Delivery	Merchandise	Pos	stmark w	ith Date o	of Receipt.									
		☐ Collect on Delivery (COD)	☐ Signature Confirmation													
		☐ Insured Mail	☐ Signature Confirmation													
		☐ Priority Mail	Restricted Delivery													
USPS Tracking	g/Article Number	Addressee (Name, Street, City,	State, & ZIP Code™)	Postage		Handling			Due	ASR	ASRD Fee	RD	RR	SC Fee	SCRD	SH
					Service) Fee	Charge	if Registered	Value	Sender if COD	Fee	ree	Fee	Fee	ree	Fee	Fee
1. 9214 8901 9403 8387	7 4574 82	New Mexico State Land Office		0.57	4.00								2.00			
		310 Old Santa Fe Trail														
		Santa Fe NM 87501				Ф										
						Ine										
						e /										
				-		Ξ.									>	
						00									very	
											->-					
				-		20					eliver				Del	
				-		₩.				70					ਰ	
				-		Vel				iired	Õ			OU	cte	
						0				=	8	-2		onfirmation		0
				-		and				Redu	cte	Ne Ne	idi	H.	estri	≟
				1		1					estricte	Deliver	Receipt	fir	R	р
				1		eq				ure	es		Re	OL	L C	Handlin
						gister				Signati	Or C	tec	n	9	ıţi	
]		S				g	l e	<u>i</u>	ın	ıre	Ξ 3	<u>S</u>
						60				S	nature	estricte	Return	nature	nfirmati	pecial
						Re				+		E E	-			S
				-		=				Adu	Sig			Sig	Ö	
				-		Ф				A					9	
				-		arg					dult				ature	
						<u>na</u>					4					
				-		S									Sigi	
				-		D U									(0)	
				1		=										
						Handlii										
				1		Ŧ										
				1												
				1												
Total Number of Pieces Listed by Sender	Total Number of Pieces Received at Post Office	Postmaster, Per (Name of re	ceiving employee)													

District I
1625 N. French Dr., Hobbs, NM 88240
Phone: (575) 393-6161 Fax: (575) 393-0720

District II

811 S. First St., Artesia, NM 88210 Phone:(575) 748-1283 Fax:(575) 748-9720 District III 1000 Rio Brazos Rd., Aztec, NM 87410

Phone:(505) 334-6178 Fax:(505) 334-6170 1220 S. St Francis Dr., Santa Fe, NM 87505 Phone:(505) 476-3470 Fax:(505) 476-3462

State of New Mexico Energy, Minerals and Natural Resources Oil Conservation Division 1220 S. St Francis Dr. **Santa Fe, NM 87505**

CONDITIONS

Action 137132

CONDITIONS

Operator:	OGRID:
CENTENNIAL RESOURCE PRODUCTION, LLC	372165
1001 17th Street, Suite 1800	Action Number:
Denver, CO 80202	137132
	Action Type:
	[UF-NSL] Non-Standard Location (NSL)

CONDITIONS

Create	d Condition	Condition
Ву		Date
llowe	NSL - 8430 is approved. The approved Order can be retrieved at the following OCD website link. https://ocdimage.emnrd.nm.gov/imaging/AEOrderCriteria.aspx	8/24/2022