<u>District I</u> 1625 N. French Drive, Hobbs, NM 88240 <u>District II</u> 811 S. First St., Artesia, NM 88210

811 S. First St., Artesia, NM 88210

<u>District III</u>
1000 Rio Brazos Road, Aztec, NM 87410

<u>District IV</u>
1220 S. St Francis Dr, Santa Fe, NM 87505

State of New Mexico
Energy, Minerals and Natural Resources Department

Form C-107-B Revised August 1, 2011

OIL CONSERVATION DIVISION

1220 S. St Francis Drive Santa Fe, New Mexico 87505 Submit the original application to the Santa Fe office with one copy to the appropriate District Office.

APPLICA	TION FOR SUI	RFACE (COMMINGLING	G (DIVERSE	OWNERSHIP)	
OPERATOR NAME:	OXY USA WTP LIN					
OPERATOR ADDRESS:	5 GREENWAY PLA	AZA SUIT	E 110, HOUSTON TX	77046		
APPLICATION TYPE:			🗖		(0.1.10	
☐ Pool Commingling ☐ Lease (<u> </u>	_		Storage and Measu	rement (Only if not Surface	e Commingled)
LEASE TYPE: Fee		Fede		ha annuanziata (Order No. DI C 546 0	
Have the Bureau of Land Man						
			OL COMMINGLIN ts with the following in			
(1) Pool Names and Codes	Gravities / Non-Comr Production	ningled	Calculated Gravities / BTU of Commingled Production		Calculated Value of Commingled Production	Volumes
SEE ATTACHED						
			_			
(2) Are any wells producing at		s 🖾 No				
(3) Has all interest owners been (4) Measurement type: Measurement type: Mill commingling decrease	etering	ecify) WEL	L TESTS		ing should be approved	
			SE COMMINGLIN ts with the following in			
 Pool Name and Code. Is all production from same Has all interest owners been Measurement type:	source of supply?	Yes N	Io	□Yes □N	Ío	
	(C) P	OOL and	LEASE COMMIN	GLING		
		tach sheet	ts with the following in	nformation		
(1) Complete Sections A and E						
			TORAGE and MEA ets with the following			
(1) Is all production from same		Yes N				
(2) Include proof of notice to a	ll interest owners.					
			DRMATION (for all ts with the following in		ypes)	
(1) A schematic diagram of fac			is with the following fi	iivi mauvn		
(2) A plat with lease boundarie (3) Lease Names, Lease and W	s showing all well and f	acility locat	ions. Include lease number	ers if Federal or St	ate lands are involved.	
I hereby certify that the informati	on above is true and cor	nplete to the	e best of my knowledge an	d belief.		
SIGNATURE:	8		ITLE:_REGULATORY E	NGINEER	DATE:06/28	8/22
TYPE OR PRINT NAMESA	NDRA MUSALLAM_		TELEPHONE	NO.:_713-366-5	106	_
E-MAIL ADDRESS:SAND	RA_MUSALLAM@OX	XY.COM_				

RECEIVED:	REVIEWER:	TYPE:	APP NO:	
		cal & Engineering	ATION DIVISION g Bureau –	OF NEW AGES
	ADMINISTR	ATIVE APPLICAT	ON CHECKLIST	
THIS	CHECKLIST IS MANDATORY FOR AL REGULATIONS WHICH RE		ATIONS FOR EXCEPTIONS T E DIVISION LEVEL IN SANTA	
	SA WTP LIMITED PARTNERSHIP			ID Number: <u>192463</u> 0-015-28720 & MULTIPLE
	ANCHE 3 FEDERAL #1 & MULTI W;UP PENN, SOUTH (ASSOC) & N			Code: 15475 & MULTIPLE
001. <u>21.002.12.11.</u>	,,,,,,,,,,,,,,,,,,,,,,,,,,,,,,,,,,,,,,		1001	Code.
SUBMIT ACCU	RATE AND COMPLETE INF			THE TYPE OF APPLICATION
		INDICATED BELO	OW .	
A. Location	LICATION: Check those on — Spacing Unit — Simult NSL NSP		on	SD
[1] Con [one only for [1] or [1] nmingling – Storage – M DHC	\Box C \Box PC \Box C	- -	ery FOR OCD ONLY
A. Offse B. Royc C. Appl D. Notif E. Notif F. Surfa G. For a	N REQUIRED TO: Check of operators or lease hold alty, overriding royalty ovication requires published ication and/or concurred ication and/or concurred to other the above, proof of other required.	ders vners, revenue ov ed notice ent approval by SI ent approval by BI	vners _O LM	Notice Complete Application Content Complete hed, and/or,
administrative understand t	ON: I hereby certify that the approval is accurate of the hat no action will be taked are submitted to the Div	and complete to ten on this applica	the best of my kno	owledge. I also
1	Note: Statement must be comple	ted by an individual with	n managerial and/or sup	pervisory capacity.
			06/27/2022 Date	
SANDRA MUSALLAM			Dale	
Print or Type Name	•		713-366-5106	
			Phone Number	
SMUXL-			CANIDD A MILICA	LLAM@OVV.COM
Signature			e-mail Address	LLAM@OXY.COM

APPLICATION FOR POOL COMMINGLE AND OFF-LEASE MEASUREMENT Commingling proposal for North Indian Basin Unit (NIBU) 11 Battery

OXY USA WTP LP requests to amend PLC 546-0 for production at NIBU 11 Battery (O 02 T21S R23E). Separators have been added to create individual trains, and wells have been removed due to being P&A'd. Also, oil is no longer expected to be produced at the batteries. As a result, MOC Battery and Station 210 wells will be removed from this permit. MOC will be refiled as a separate OLM permit.

This commingle application includes current and future wells in the leases/CAs and pools listed below.

NORTH INDIAN BASIN UNIT 11 BATTERY

TRAIN #1 - POOL AND LEASE COMMINGLE & OFF-LEASE MEASUREMENT

CA E/2 SEC 3 - PENDING

50% NMNM0384623 (12.5% BLM ROYALTY) & 50% NMNM05608 (12.5% BLM ROYALTY)

POOL DAGGER DRAW; UP PENN, SOUTH (ASSOC) 15475

Well Name	API	Surface Location	Date Online	Oil (BOPD)	Gravity API	Gas (MSCFD)	BTU/cf	Water (BWPD)
COMANCHE FEDERAL 3 NO 1	30-015-28720	G-03-21S-23E	Jun-96	0	43.5	9	1180	0

CA W/2 SEC 3 - PENDING

50% NMNM0384623 (12.5% BLM ROYALTY) & 50% NMNM05608 (12.5% BLM ROYALTY)

POOL INDIAN BASIN; UPPER PENN (PRO GAS) 79040

Well Name	АРІ	Surface Location	Date Online	Oil (BOPD)	Gravity API	Gas (MSCFD)	BTU/cf	Water (BWPD)
NORTH INDIAN BASIN UNIT GAS COM NO 3	30-015-10557	K-03-21S-23E	Dec-92	0	43.5	23	1142	0

TRAIN #2

PA# 70998A

POOL DAGGER DRAW; UP PENN, SOUTH (ASSOC) 15475

Well Name	API	Surface Location	Date Online	Oil (BOPD)	Gravity API	Gas (MSCFD)	BTU/cf	Water (BWPD)
NORTH INDIAN BASIN UNIT #021	30-015-28621	F-11-21S-23E	Oct-95	0	43.5	10	1158	0
NORTH INDIAN BASIN UNIT #024	30-015-28814	D-11-21S-23E	Apr-96	0	43.5	224	1158	0
NORTH INDIAN BASIN UNIT #030*	30-015-29059	A-10-21S-23E	Oct-96	0	43.5	26	1158	0

^{*}Per Order R-10893, Pool is Dagger Draw; Up Penn, South (Assoc)

Removed due to P&A'd - North Indian Basin Unit #020; 30-015-28384

TRAIN #3 - OFF-LEASE MEASUREMENT

CA NM121117 - 37.5% NMNM05608 (BLM 12.5%) & 12.5% NMNM81677 (BLM 12.5%) & 50% NMNM05551 (BLM 12.5%)

POOL INDIAN BASIN; MORROW 78960

Well Name	ADI	Surface Location	Date Online	Date	EST. Oil	Gravity	Gas	BTU/cf	Water
weii Name	API	Surface Location		Online	(BOPD)	API	(MSCFD)	БІО/СІ	(BWPD)
ENCORE 12 INDIAN COM 1	30-015-35632	H-12-21S-23E	Jul-09	Jul-09	0	43.5	402	1085	150

TRAIN #4

PA# 70998B

POOL INDIAN BASIN; MORROW 78960

	Well Name	API	Surface Location	Date Online	Date Online	EST. Oil (BOPD)	Gravity API	Gas (MSCFD)	BTU/cf	Water (BWPD)
ĺ	NORTH INDIAN BASIN UNIT #022	30-015-28583	M-11-21S-23E	Apr-96	Apr-96	0	43.5	81	1075	0

North Indian Basin Unit 11 Battery Process Flow:

Train #1: Comanche Fed 3 #1 and NIBU Gas Com #3 flow to a 6' X 15' three-phase production separator. The vessel is equipped with a gas orifice meter and turbine meters for oil and water, even though the wells do not produce oil or water. The gas meter serves as the BLM FMP meter. To obtain well tests, the Comanche Fed 3 #1 and NIBU Gas Com #3 are shut-in while the other well is being produced.

Gas Production is allocated from the FMP meter back to the each well based on well tests. Wells have been online for at least 25 years and are on an established decline rate. Wells will be tested at least once during a productive month.

Train #2: NIBU #21, 24 and 30 flow to a 6' X 15' three-phase production separator. The vessel is equipped with a gas orifice meter and turbine meters for oil and water, even though the wells do not produce oil or water. The gas meter serves as the BLM FMP meter. For well testing purposes, the NIBU wells flow to a 4' X 15' three-phase test separator which is equipped with a gas orifice meter and turbine meters for oil and water.

Gas Production is allocated from the FMP meter back to the each well based on well tests. Wells have been online for at least 25 years and are on an established decline rate. Wells are in the same lease and pool so are not considered commingled. They will be tested at least annually in line with NMAC 19.15.12.10 B(1)(a).

Train #3: Encore 12 Indian Com 1 flows to a dedicated 6' X 15' three-phase separator. The vessel is equipped with a gas orifice meter and turbine meters for oil and water, even though the well does not produce oil or water. The gas meter serves as the BLM FMP meter.

Train #4: North Indian Basin Unit #022 flows to a dedicated 6' X 15' three-phase separator. The vessel is equipped with a gas orifice meter and turbine meters for oil and water, even though the well does not produce oil. The gas meter serves as the BLM FMP meter. Water is sent to the Indian Basin Disposal System.

Wells to remove:

MOC FEDERAL CENTRAL FACILITY

Well Name	API
MOC FEDERAL NO 2	30-015-27984
MOC FEDERAL NO 5	30-015-28117
MOC FEDERAL NO 3	30-015-28045
BONE FLATS 12 FEDERAL 4	30-015-28675
NORTH INDIAN BASIN UNIT #015	30-015-28305
NORTH INDIAN BASIN UNIT #026	30-015-28752

STATION 210 FACILITY

Well Name	API
NORTH INDIAN BASIN UNIT #001	30-015-10065
NORTH INDIAN BASIN UNIT #004	30-015-10558
NORTH INDIAN BASIN UNIT #005	30-015-10559
NORTH INDIAN BASIN UNIT #008	30-015-26324
NORTH INDIAN BASIN UNIT #009	30-015-27917
NORTH INDIAN BASIN UNIT #036	30-015-31048
NORTH INDIAN BASIN UNIT #031	30-015-30111

Additional Application Components:

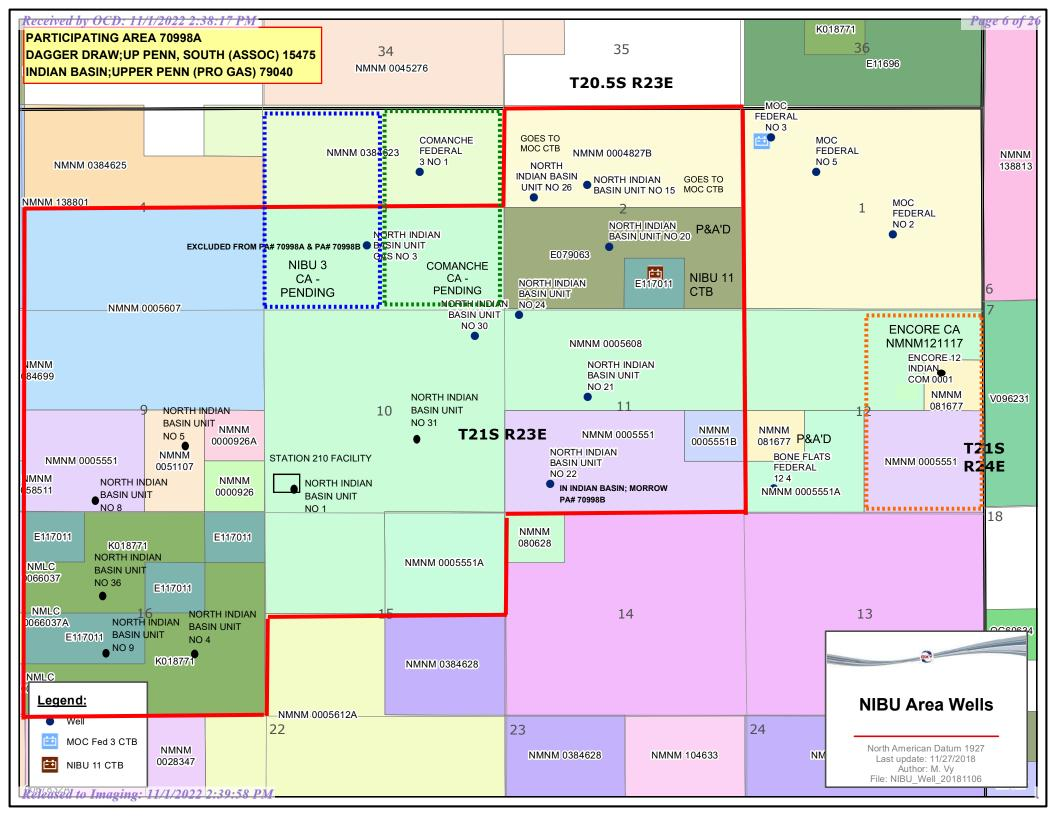
The flow of production is shown in detail on the enclosed facility diagram. Also enclosed is a map detailing facility, lease, and well location.

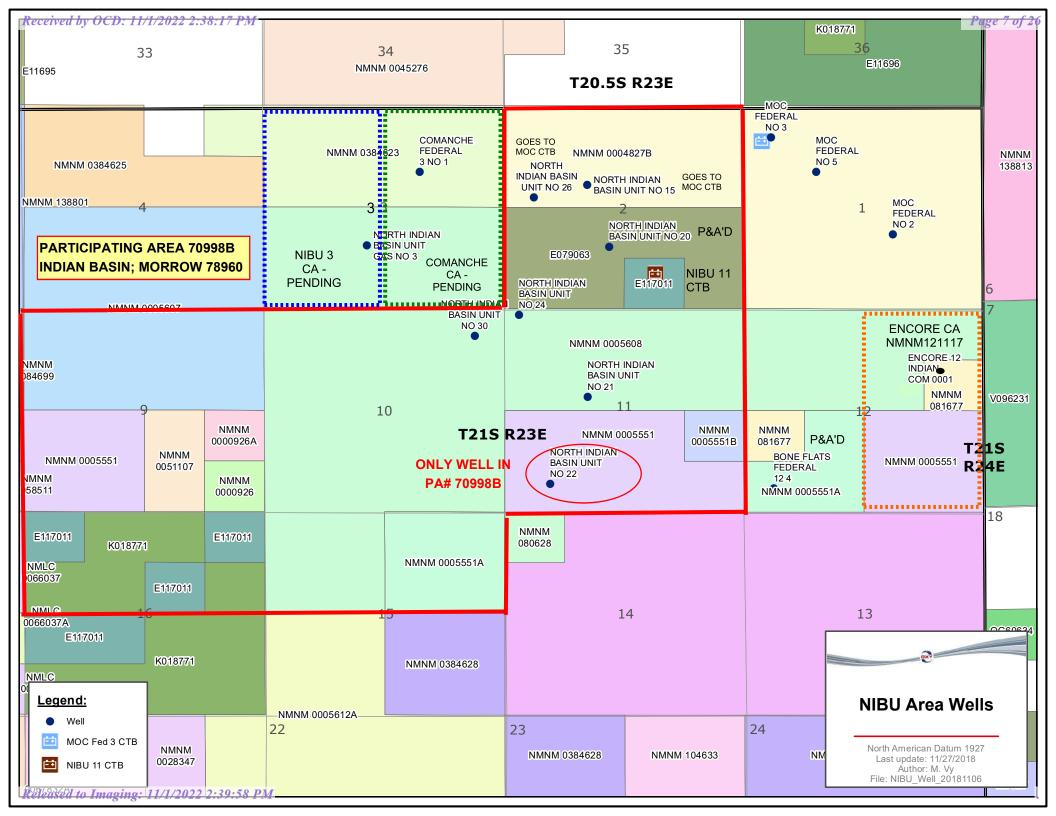
The oil and gas meters are calibrated on a regular basis per API, BLM and NMOCD specifications.

Pursuant to Statewide rule 19.15.12.10(C)(4)(g) OXY WTP LP requests the option to include additional pools or leases within the defined parameters set forth in the Order for future additions.

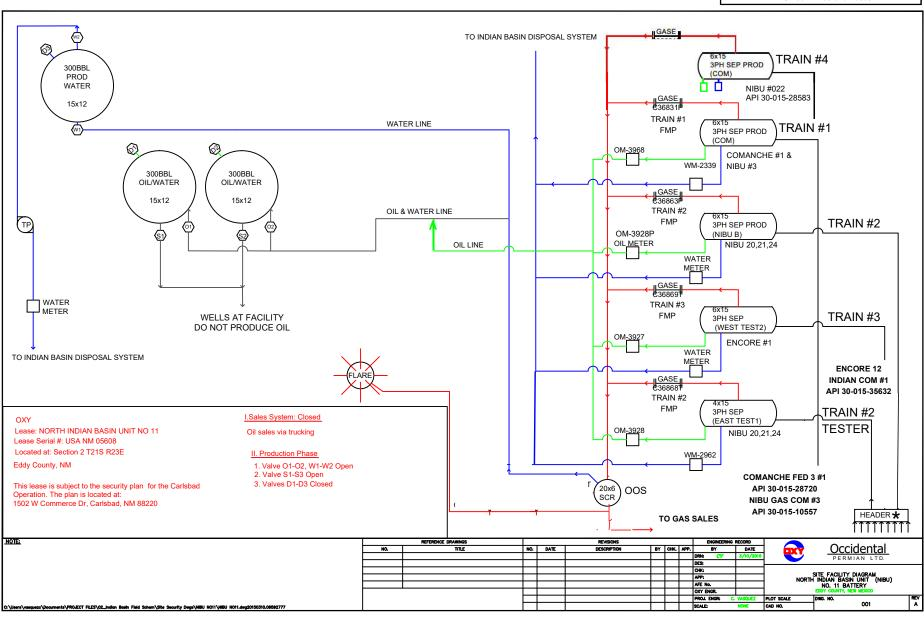
Commingling and off-lease measurement will not reduce the individual wells' production value or otherwise adversely affect the interest owners. It is the most effective means of producing the reserves.

OXY USA WTP LP understands the requested approval will not constitute the granting of any right-of-way or construction rights not granted by the lease instrument.





*NIBU (NORTH INDIAN BASIN UNIT) B HEADER NIBU #21 API 30-015-28621 NIBU #24 API 30-015-28814 NIBU #30 API 30-015-29059



5 Greenway Plaza, Suite 110, Houston, Texas 77046 P.O. Box 4294, Houston, Texas 77210-4294 Direct: 713.366.5106 Sandra_Musallam@oxy.com

June 28, 2022

Re: Application for Surface Commingling and Off-Lease Measurement for Wells at the NIBU 11 Battery in Eddy County, New Mexico.

Dear Interest Owner:

This is to advise you that OXY USA WTP Limited Partnership is filing an amendment to PLC 546-0 surface commingling and off-lease measurement for the wells at the NIBU 11 Battery. A copy of the application submitted to the Division is attached. This commingle request also includes future wells within the same pools and leases/CAs of wells listed in the application.

Any objections or requests for a hearing regarding this application must be submitted to the New Mexico Oil Conservation Division Santa Fe Office within 20 Days from the date of this letter.

Pursuant to Statewide rule 19.15.12.10(C)(4)(g) OXY USA WTP Limited Partnership requests the option to include additional pools or leases within the defined parameters set forth in the order for future additions.

For questions regarding this application, please contact Sandra Musallam at (713) 366-5106.

Respectfully,

OXY USA WTP Limited Partnership Sandra Musallam

Regulatory Engineer – Compliance Lead

Sandra Musallam@oxy.com

MAILED 06/28/2022

						MAILED 06/28/2022
To Company Name	To Name	To Address Line 1	To City	To State	To ZIP	TRACKING
	ALYSSA MARIE STARK	1878 PUTNAM DRIVE	BARTLESVILLE	ОК	74006	_9414811898765878458339
	ANN H STROMBERG	274 SAN LUIS PLACE	CLAREMONT	CA	91711	_9414811898765878458056
	BREITBURN OPERATING LP	1111 BAGBY SUITE 1600	HOUSTON	TX	77002	_9414811898765878458025
	BRIAN PATRICK MCCOY	17732 LONG RIDGE RD	TAMPA	FL	33647	_9414811898765878458094
	DAVID L STARK	315 CHESTNUT ST	LAKE JACKSON	TX	77566	_9414811898765878458087
	DEBORAH ANN STARK WORTHAM	8600 MORNINGSIDE ROAD	GUTHRIE	ОК	73044	_9414811898765878458070
			PALOS VERDES			
	DIANA R MCINTYRE	732 CLOYDEN ROAD	ESTATES	CA	90274	_9414811898765878458452
	EDITH BIVINS	612 WEST LOGAN ST NO 11	CALDWELL	ID	83605	9414811898765878458421
	FIRST CENTURY OIL INC	400 N PENN STE 1000	ROSWELL	NM	88201	9414811898765878458445
	GATES PROPERTIES LTD	PO BOX 81119	MIDLAND	TX	79708	9414811898765878458438
	HANACO LLC	PO BOX 750	BIG HORN	WY	82833	9414811898765878458551
	HANAGAN INVESTMENTS LLC	P O BOX 1737	ROSWELL	NM	88202	9414811898765878458520
	JACK D STARK	9108 CR 1620	FITZHUGH	ОК	74843	9414811898765878458599
	JENANE BERLENE BATES	149 COUNTY ROAD 2017	BARTLESVILLE	ОК	74003	9414811898765878458537
	JOHN W GATES LLC	706 W GRAND AVE	ARTESIA	NM	88210	9414811898765878457219
	JON STROMBERG	138 DEER CREEK RD	EDMOND	OK	73012	9414811898765878457264
	JON STROMBERG REV TR	12101 N MACARTHUR 213	OKLAHOMA CITY	ОК	73162	9414811898765878457226
	KAREN K STARK BARTON	419 S CAROL ST	CARNEGIE	ОК	73015	9414811898765878457295
	KENNETH W IRISH	227 1/2 RHEEM BLVD	MORAGA	CA	94556	9414811898765878457240
	L M STARK	1114 CLYDE STREET	AMARILLO	TX	79106	9414811898765878457271
	LAURA ANN MCCOY	P O BOX 1773	ROSWELL	NM	88202	9414811898765878457851
	LEIF HELTON OLSON ESTATE	2702 56TH ST	LUBBOCK	TX	79413	9414811898765878457820
	LYNNA CAROL WEBB	21711 DAVID AVE	EASTPOINTE	MI	48021	9414811898765878457899
	MARY ADELE STROMBERG PERRY	123 BEACHVIEW WAY	RUNAWAY BAY	TX	76426	9414811898765878457844
	MARY JANE STARK HENDERSON	347 HILLSIDE CIR	BURLESON	TX	76028	9414811898765878457875
	MARY PECK STROMBERG LOY	12812 CASTLEROCK CT	OKLAHOMA CITY	ОК	73142	9414811898765878457752
	MICHAEL FRANCIS MCCOY	6771 MEADE STREET	HOLLYWOOD	FL	33024	9414811898765878457721
	MICHAEL RAY STARK	6510 ELLSWORTH RD	FORT SMITH	AR	72903	9414811898765878457790
	NANCY HELEN CASTILLO	1108 DAHLIA COURT	CALEXICO	CA	92231	9414811898765878457783
PROPERTIES INC	NIGHTENGALE PETROLEUM	2624 GUILFORD LN	OKLAHOMA CITY	OK	73120	9414811898765878457776
	PAMELA FARNHAM	183 PUMA LN	RIDGWAY	CO	81432	9414811898765878457950
	PHYLLIS A STARK	9108 CR 1620	FITZHUGH	ОК	74843	9414811898765878457905
	REGINA KAY REALY	2817 CATHLEEN LN	SHERMAN	TX	75092	9414811898765878457936
HEIRS SPECIAL AGENCY	REX WHEATLEY	P O DRAWER AA	ARTESIA	NM	88211	9414811898765878457615
TIEMO SI ECIMENTOLIVOI	RMA ENERGY LLC	777 TAYLOR ST STE 1055	FORT WORTH	TX	76102	9414811898765878457660
	INVIX EIVENGT EEC	777 17(120)(31 312 1033	TORT WORTH	1/	70102	_3414011030703070437000
ROBERT L BERGMAN TTEE	ROBERT & JACQUELINE BERGMAN RV TR	1230 MECHEM DR APT 14	RUIDOSO	NM	88345	9414811898765878457691
ROBERT H & JACQUELINE R	NODEK STREET BENGIVAN IV III	1230 MEGNEW BRANT 14	Noiboso	INIVI	00343	_5-1-011050705070457051
BERGMAN TRUSTEES	ROBERT H & JACQUELINE R BERGMAN	2515 GAYE DRIVE	ROSWELL	NM	88201	9414811898765878457684
PENGIVIAIN INUSTEES	ROBERT M IRISH	15155 MOORES VALLEY ROAD	YAMHILL	OR	97148	9414811898765878457677
	ROBERT WIRISH RONALD EUGENE STARK	24119 LOTUS DR	KANSASVILLE	WI	53139	9414811898765878457110
	NONALD EUGENE STARK	24113 LOTO3 DK	INAINSASVILLE	I AAI	33133	_3414011030/030/043/110

To Company Name	To Name	To Address Line 1	To City	To State	To ZIP	TRACKING
	RSC RESOURCES LP	9740 W FM 2147 NO 8329	HORSESHOE BAY	TX	78657	_9414811898765878457165
	RUSSELL SANFORD GATES	23 STAFFORD SQUARE	BOYERTOWN	PA	19512	_9414811898765878457196
SIMMONS BANK AGENT &						
TTEE	SABINE ROYALTY TRUST	PO BOX 678600	DALLAS	TX	75267	_9414811898765878457189
	SAM HALE STROMBERG	PO BOX 1412	ARDMORE	OK	73402	_9414811898765878457318
	SARA S JONES	1042 CARLISLE DR	ALLEN	TX	75002	_9414811898765878457363
	SARANN COMPANY	311 W QUAY ST	ARTESIA	NM	88210	_9414811898765878457301
COMMISSIONER OF PUBLIC						
LANDS	STATE OF NEW MEXICO	P O BOX 1148	SANTA FE	NM	87504	_9414811898765878457349
	SUSAN M SHOPE	34 FAIRVIEW STREET	ASHEVILLE	NC	28803	_9414811898765878457332
	SUSAN REESE	1230 MECHEM DRIVE NO 14	RUIDOSO	NM	88345	_9414811898765878457011
CITIZENS BANK & TRUST OF						
ARDMORE OK	T C & JUNE B STROMBERG REV TR	P O BOX 277	ARDMORE	OK	73402	_9414811898765878457059
FIRST NATIONAL BANK TTEE	T C & JUNE B STROMBERG REV TRUST	P O BOX AA	ARTESIA	NM	88211	_9414811898765878457004
	TESSA NICOLE STARK	1878 PUTNAM DRIVE	BARTLESVILLE	OK	74006	_9414811898765878457042
WELLS FARGO BANK NA						
TRUSTEE	THE HILL FOUNDATION	PO BOX 40909	AUSTIN	TX	78704	_9414811898765878457035
		6440 N CENTRAL EXPRESSWAY STE 615 LB				
A TEXAS JOINT VENTURE	WESTWAY PETRO	76	DALLAS	TX	75206	_9414811898765878457417
	WILLIAM ALLEN GATES	208 WREN DRIVE	GREENSBURG	PA	15601	_9414811898765878457462
	WILLIAM DOUGLASS MCCOY	8803 BRAUN VALLEY	SAN ANTONIO	TX	78254	_9414811898765878457400
	WILLIAM H STROMBERG JR	10 WEST MAIN STE 506	ARDMORE	ОК	73401	_9414811898765878457448

District I
PO Box 1980, Hobbs, NM 88241-1980
District II
811 South First, Artesia, NM 88210
District III
1000 Rio Brazos Rd., Aztec, NM 87410
District IV
2040 South Pacheco, Santa Fe, NM 87505

State of New Mexico Energy, Minerals & Natural Resources Department

OIL CONSERVATION DIVISION 2040 South Pacheco Santa Fe, NM 87505 Form C-10 Revised October 18, 199 Instructions on bac Submit to Appropriate District Offic State Lease - 4 Copie Fee Lease - 3 Copie

☑ AMENDED REPOR

WELL LOCATION AND ACREAGE DEDICATION PLAT

	API Numbe			² Pool Cod	e		Pool S	iame		
	30-015-28720			15474		Sout	h Dagger Draw Uj	oper Penn Associate	ed	
Property		T	l		5 Property	Name		⁶ Well Number		
17954					Comanche F	Comanche Federal "3"				
OGRID 01402	No.		<u></u>		⁸ Operato Marathon Oi		⁹ Elevation 3773			
		l			10 Surface	Location				-
UL or lot no.	Section	Township	Range	Lot Idn	Feet from the	North/South line	Feet from the	East/West line	County	
G	3	21 S	23 E		1650	NORTH	1850	EAST		Eddy
		, <u></u>	11 Bo	ottom Ho	le Location	If Different Fr	om Surface			
UL or lot no.	Section	Township	Range	Lot Idn	Feet from the	North/South line	Feet from the	East/West line	County	
12 Dedicated Acr	es ¹³ Joint	or Infill	Consolidatio	n Code 15 C	Order No.		1			
320										

NO ALLOWABLE WILL BE ASSIGNED TO THIS COMPLETION UNTIL ALL INTERESTS HAVE BEEN CONSOLIDATED OR A NON-STANDARD UNIT HAS BEEN APPROVED BY THE DIVISION

		17 OPERATOR CERTIFICATION
	1	I hereby certify that the information contained hereun is
		true and complete to the best of my knowledge and
1650'		Ginny Larke
		Signature (/
•	1850'	Printed Name GINNY LARKE
1		Title Engineer Technician
"3" LEASE		Date 1/5/98
		¹⁸ SURVEYOR CERTIFICATION
		I hereby certify that the well location shown on this plat
		was plotted from field notes of actual surveys made by
		Date of Survey
		Signature and Seal of Professional Surveyer:
		Code Market
BASIN UNIT GAS	OM LEASE	Certificate Number
	1 "3" LEASE	1 1850'

District I PO Box 1980, Hobbs, NM 88241-1980 District II

811 South First, Artesia, NM 88210 District III

1000 Rio Brazos Rd., Aztec, NM 87410

District IV

2040 South Pacheco, Santa Fe, NM 87505

State of New Mexico Energy, Minerals & Natural Resources Department

OIL CONSERVATION DIVISION 2040 South Pacheco Santa Fe, NM 87505 Form C-10 Revised October 18, 199 Instructions on bac Submit to Appropriate District Offic State Lease - 4 Copie Fee Lease - 3 Copie

WELL LOCATION AND ACREAGE DEDICATION PLAT

7	API Numb	er		Name							
	30-015-1055	7		79050		INDI	AN BASIN UPPE	R PENN GAS POO	DL		
Property	Code				⁵ Propert	y Name			⁶ Well Number		
				NORT	H INDIAN BAS	IN UNIT GAS COM	1		3		
OGRIE	No.				⁸ Operato	r Name			Elevation		
14021					Marathon Oi	thon Oil Company					
		.			10 Surface	Location					
LTL or lot no.	Section	Township	Range	Lot Idn	Feet from the	North/South line	Feet from the	East/West line	County		
K	3	21 S	23 E		1650	SOUTH	2310	WEST	Eddy		
			11 Bo	ottom Ho	le Location	If Different Fr	om Surface	<u> </u>	— J		
UL or lot no.	Section	Township	Range	Lot Idn	Feet from the	North/South line	Feet from the	East/West line	County		
² Dedicated Acr	es ¹³ Joint	or Infill	Consolidation	Code 15 O	rder No.		•	t			
320											

NO ALLOWABLE WILL BE ASSIGNED TO THIS COMPLETION UNTIL ALL INTERESTS HAVE BEEN CONSOLIDATED OR A NON-STANDARD UNIT HAS BEEN APPROVED BY THE DIVISION

	1:011 917111		ENTHTROVED BY TH	THE BITTISION
				¹⁷ OPERATOR CERTIFICATION
				I hereby certify that the information contained herein is
				true and complete to the best of my knowledge and
				Linny Larke
				Signature
				Printed Name GINNY LARKE
				Title Engineer Technician
СОМ	ANCHE FEDERAL	"3" LEASE		Date 1/5/98
				¹⁸ SURVEYOR CERTIFICATION I hereby certify that the well location shown on this plat was plotted from field notes of actual surveys made by
2,310'	3			
				Date of Survey
				Signature and Seal of Professional Surveyer:
	1,650'			
	NORTH INDIAN	BASIN GAS COM.	FASE	Certificate Number
i i	1101(111111101/114	EDITORIA ONO COM.	PL: 10L	

District J 1625 N. French Dr., Hobbs, NM 88240 Phone: (575) 393-6161 Fax: (575) 393-0720 District III 811 S. First St., Artesia, NM 88240 Phone: (575) 748-1283 Fax: (575) 748-9720 District III Phone: (505) 334-6178 Fax: (505) 334-6170 District IV 1220 S. St. Francis Dr., Santa Fe, NM 87505 Phone: (505) 476-3460 Fax: (505) 476-3462

State of New Mexico Energy, Minerals & Natural Resources Department OIL CONSERVATION DIVISION 1220 South St. Francis Dr. Santa Fe, NM 87505

Form C-102 Revised August 1, 2011 Submit one copy to appropriate District Office

MAMENDED REPORT

WELL LOCATION AND ACREAGE DEDICATION PLAT API Number 30-015-28621 15475 Dagger Draw; Upr. Penn, South ⁵ Property Name Well Number Property Code North Indian Basin Unit 21 OGRID No. Operator Name Elevation 16696 OXY USA INC 3747' GL


¹⁰ Surface Location North/South line Township Lot Idn Feet from the UL or lat no. Section Range Feet from the East/West line County NORTH u 23E EDDY WEST **21S**

"Bottom Hole Location If Different From Surface

UL or lot no. | Section Township | Range | Lot Idn | Feet from the | North/South line | Feet from the | East/West line | County

12 Dedicated Acres | 13 Joint or Infill | 14 Consolidation Code | 15 Order No.

No allowable will be assigned to this completion until all interests have been consolidated or a non-standard unit has been approved by the division.



State of New Mexico

Energy, Minerals and Natural Resources Department.

Form C-102 Revised February 10, 1994 Submit to Appropriate District Office

State Lease - 4 Copies Fee Lease - 3 Copies

DISTRICT II P.O. Drawer DD, Artesia, NW 65211-0719

P.O. Box 1960, Hobbs, NM 65241-1960

DISTRICT I

DISTRICT III

1000 Rio Brazos Rd., Aztec, NM 87410

DISTRICT IV P.O. BOX 2086, SANTA FE, N.M. 87504-2088

OIL CONSERVATION DIVISION

P.O. Box 2088

Santa Fe, New Mexico 87504-2088

☐ AMENDED REPORT

WELL LOCATION AND ACREAGE DEDICATION PLAT

API Number	Pool Code 15475	Pool Name SOUTH DAGGER DRAW (U. PENN ASSOC)
Property Code 6411		rty Name Well Number AN BASIN UNIT 24
OGRID No. 014021	•	tor Name Blevation OIL COMPANY 3735

Surface Location

1	UL or lot No.	Section	Township	Range	Lot Idn	Feet from the	North/South line	Feet from the	East/West line	County
	D	11	21 S	23 E		122	NORTH	310	WEST	EDDY

Bottom Hole Location If Different From Surface

UL or lot No.	Section	Township	Range	Lot Idn	Feet from the	North/South line	Feet from the	East/West line	County
D	11	21 S	23 E		917	NORTH	827 [:]	WEST	EDDY
Dedicated Acre 320 W/2	s Joint o	r Infill Co	nsolidation	Code Or	der No.	·	·. ·		

NO ALLOWABLE WILL BE ASSIGNED TO THIS COMPLETION UNTIL ALL INTERESTS HAVE BEEN CONSOLIDATED OR A NON-STANDARD UNIT HAS BEEN APPROVED BY THE DIVISION

310. 95 SHT		OPERATOR CERTIFICATION
	3735.7' 3730.5'	I hereby certify the the information contained herein is true and complete to the best of my knowledge and belief.
внг о	3737.2' — 3731.3'	
	DETAIL	W. Decean To ZOPA
		D. P. NORDT Printed Name
		DRILLING SUPERINTENDENT THE
		1/22/96 Date
\		- SURVEYOR CERTIFICATION
		I hereby certify that the well location shown on this plat was plotted from field notes of
	1	actual surveys made by me or under my supervisors and that the same is true and correct to the best of my bolish.
		JANUARY 16, 1996
		Date Surveyed SJA Signature & Seal of the
		Professional surveyor
		Constal Eusen 1-18-96
		Q.O. NUM. 96-13 €0042 Certificate No. JOHN W. WEST 576
	1,,,,,	RONALD 32 FOSON 3239 COSY FOSON 12641

DISTRICT I P.O. Box 1980, Hobbs, NM 88241-1980

DISTRICT III

State of New Mexico

Energy, Minerals and Natural Resources Departme.

Form C-102 Revised February 10, 1994 Submit to Appropriate District Office State Lease - 4 Copies

East/West line

County

Feet from the

DISTRICT II P.O. Drawer DD. Artosia, NM 88211-0719

OIL CONSERVATION DIVISION P.O. Box 2088

DISTRICT IV P.O. BOX 2066, SANTA FE, N.M. 87504-2088

1000 Rio Brazos Rd., Aztec, NM 87410

Santa Fe, New Mexico 87504-2088

☐ AMENDED REPORT

Fee Lease - 3 Copies

WELL LOCATION AND ACREAGE DEDICATION PLAT

			" DEL EC	CATION	AND ACKER	GE DEDICALI	ON PLAI		
30-01	Number	1059		Pool Code 3960	, dans	INDIAN BASIN & MORROW			
NORTH INDIAN BASIN UNIT							Well Number 30		
OGRID N	· · · · · · · · · · · · · · · · · · ·		· <u> </u>	MARA	Operator Nam ATHON OIL C	Elevation 374.			
					Surface Loc	ation			
UL or lot No.	Section 1 ()	Township 21 S	Range 23 E	Lot Idn	Feet from the	North/South line NORTH	Feet from the	East/West line EAST	County
			Bottom	Hole Loc	cation If Diffe	erent From Sur	face	. 	1
UL or lot No.	Section	Township	Range	Lot Idn	Feet from the	North/South line	Feet from the	East/West line	County

Joint or Infill Consolidation Code Order No.

Dedicated Acres 640

NO ALLOWABLE WILL BE ASSIGNED TO THIS COMPLETION UNTIL ALL INTERESTS HAVE BEEN CONSOLIDATED OR A NON-STANDARD UNIT HAS BEEN APPROVED BY THE DIVISION

		3749.2' 3742.8' O 3745.1' 3745.8' DETAIL	SEE DETAIL	OPERATOR CERTIFICATION I hereby certify the the informatio contained herein is true and complete to the best of my knowledge and belief. Walter Assure For
			STATE PLANE COORD. NAD 27 NME ZONE N=545175.66 E=422916.18	Signature D.P. NOROT Printed Name DKILLING SUPT. Title C/13-96 Date
\				SURVEYOR CERTIFICATION I hereby certify that the well location show on this plat was plotted from field notes actual surveys made by me or under a supervison, and that the same is true a correct to the best of my belief.
		-		Date Surveyed DM Signature to Shar at The Protestation Surveyor
sed to Imaging: 11/	1/2022 2 20 50 PM			Constitute No. JOHN WEST 671

Distric I PO Box 1980, Hobbs, NM 88241-1980

District II 811 S. 1st Street, Artesia, NM 88210-2834 District III

State of New Mexico y, Minerals & Natural Resources Department

OIL CONSERVATION DIVISION P.O. Box 2088

Form C-104 Revised February 10, 1994 Instructions on back Submit to Appropriate District Office 5 Copies

000 Rio Brazos Rd. Fistrict IV	., Aztec, N	M 87410		Santa I	Fe, NI	M 87504	-2088		1	7 AME	NDED REPORT	
O Box 2088, Santa			TEOD 4		DIE	4 NTD 4 1	TEXT OF THE	A TYON MO		_		
<u>I</u>					BLE	AND A	UTHORIZA	A HON TO	2 OGRID		<u>'</u>	
Marathon O	il Cor		erator name a	na Adaress						014021		
P.O. Box 5		npany								eason for Filing Code		
Midland, T									Ne	New Well		
	PI Numbe					5 Pool Na					Pool Code	
	15/290 erty Code		-	In		Basin/ 8 Property N	Upper Penr	1			79040 ell Number	
•	5411			No		Indian Basin Unit					30	
		e Locatio	n									
UL or lot no.	Section	Township	Range	Lot. Idn	Feet	from the	North/South Line Feet from the		_	East/West line County		
A	10	215	23E							ast	Eddy	
UL or lot no.	Section	Township	_	Lot. Idn	Feet	from the	North/South Li	ne Feet from t	he East	West line	County	
		•									,	
12 Lse Code	13 Produ	cing Method C		Connection Da	ite 15	C-129 Per	mit Number	¹⁶ C-129 Effe	ective Date	17 C-	129 Expiration Date	
F Oil and	d Cos '	Pump		0/25/96							TIA	
III. Oil and	u Gas	19 T 1	ansporter Nan	ne	T	20 POD	21 O/0	G 3	POD ULS			
OGRID			and Address		_	0 = 10				scription	2 2005	
734		oco 2 North,	West Av	/e		2813	/ 🞖 -/ Oi	CTB 39	, Sec 1 7, PLC	., 1218 12 4	s, R23E	
		velland,				. 3 4						
014035		rathon (L	2817	180 Gas	s UL "0"	, Sec 2	?, T-21	I-S, R-23-E	
		Box 132 tesia, N		-1324								
·								ECE	IVE	iU;		
								ωn.	<u> </u>	, U (=)		
									NOV - 1	1996		
								C 15			20.4	
IV. Produc	ced Wa	ater					and the second s		. GO I	₩. D	<u>₩.</u>	
23 POD 28/2/		i	" 500 0	т 21 С			TR Location and	Description	içili Edi	2 g	1-3-90-2	
V. Well C			, sec 2	. T-21-S), K-	Z3E					map	
²⁵ Spud D	ate		Ready Date			²⁷ TD		²⁸ PBTD		²⁹ Perforations		
8/23/	/96 ole Sie		10/21/9	6 ng & Tubing Si	i7e	9502	32 Depth Se	8955		76 33 Sacks C	50-7766	
	18"			13 3/8"			25.5			Redi		
	1/4"			9 5/8"			1200'			400		
	3/4"			7"			9500'		,	1525		
	5/ 4						3000			1020		
VI. Well T	est Da	ta										
34 Date New	Oil	35 Gas Deliv	vегу Date	³⁶ Test D	Date	37	Test Length	38 Tbg. P	ressure	39	Csg. Pressure	
10/26/9		10/26	5/96	10/31 42 Wate			24 Hr	Pu 44 AC	imp	45	500 Test Method	
_	e	38		116			4520	AC	r		_	
Open 46 I hereby certif		rules of the Oi	l Conservation	Division have	been			CONSERVA	TION DIV	JISION	Pump	
complied with and that the information given above is true and complete to the best of my knowledge and relief.						Approved	L					
Signature: homas much					ce		ORIG	MAL SIGN Ket II sua			UM	
Printed name: Tom Price						Title:		ADD 1 1 G G C		-		
Title: Adv. Eng. Tech.						Approval	Date:	NOV 6	: 1996		•	
Date: 10/31			Phone: 9:	15/682/10	626	MA 2 1230						
47 If this is a ch	_	perator fill in t				revious oper	ator					
	D-	revious Operat	or Signature	******		Pric	nted Name		т	it!e	Date	
	r	· • • • • • • • • • • • • • • • • • • •	o. orgnatute			1111	1.41110				Date	

DISTRICT I 6625 N. French Dr., Hobbs, NM 88240 DISTRICT II 1301 W. Grand Avenue, Artesia, NM 88210

State of New Mexico Energy, Minerals and Natural Resources Department Form C-102 Revised October 12, 2005

Submit to Appropriate District Office

State Lease - 4 Copies Fee Lease - 3 Copies

DISTRICT III 1000 Rio Brazos Rd., Aztec, NM 87410

DISTRICT IV 1220 S. St. Francis Dr., Santa Fe, NM 87505

320


OIL CONSERVATION DIVISION
1220 South St. Francis Dr.
Santa Fe, New Mexico 87505

☐ AMENDED REPORT

WELL LOCATION AND ACREAGE DEDICATION PLAT

API	Number			Pool Code				Pool Name		
			~~~~	9656	I	NDIAN BASIN	EAST-MORROW	_ [م	51	
Property	Code				Property	Name		<del></del>	Well Number	
		1		ENCO	RE "12"	NDIAN COM			1	
ogrid n	0.				Operator	Name		-	Eleva	
189951				DRE OPER	OPERATING, L.P. 3799'					
					Surface I	ocation				
UL or lot No.	Section	Township	Range	Lot Idn	Feet from th	e North/South	line   Feet from t	he	East/West line	County
Н	12	21 S	23 E		1650	NORTH	1 990		EAST	EDDY
			Bottom	Hole Loc	eation If D	fferent From	Surface			
UL or lot No.	Section	Township	Range	Lot Idn	Feet from th	e North/South	line   Feet from ti	he	East/West line	County
Dedicated Acres	Joint o	or Infill Co	nsolidation	Code Ord	der No.		· · · · · · · · · · · · · · · · · · ·			·

NO ALLOWABLE WILL BE ASSIGNED TO THIS COMPLETION UNTIL ALL INTERESTS HAVE BEEN CONSOLIDATED OR A NON-STANDARD UNIT HAS BEEN APPROVED BY THE DIVISION



Form 3160-5 (August 1999)

1. Type of Well

3a. Address

2. Name of Operator OXY USA Inc.

Oil Well X Gas Well

#### **UNITED STATES** DEPARTMENT OF THE INTERIOR **BUREAU OF LA**

SUBMIT IN TRIPLICATE -

P.O. Box 50250, Midland, TX 79710-0250

4. Location of Well (Footage, Sec., T., R., M., or Survey Description)

1650 FNL 990 FEL SENE(H) Sec 12 T21S R23E

JUL 17 2009

FORM APPROVED

10. Field and Pool, or Exploratory Area

A I LA

Indian Basin Morrow

11. County or Parish, State

OME	S NO.	1004	-01.	33
Expires:	Nove	mber	30,	20

BUREAU OF LAND MANAGEMENT SUNDRY NOTICES AND REPORTS ON WELLS	Expires: November 30, 2000  5 Lease Serial No.  NM81677
Do not use this form for proposals to drill or to re-enter ar abandoned well. Use Form 3160-3 (APD) for such proposa	)
JBMIT IN TRIPLICATE - Other instructions on reverse s	7. If Unit or CA/Agreement, Name and/or No
as Well Other	8. Well Name and No. Encore 12 Indian #1
	16696 9. API Well No.
3b Phone No.	include area code) 30-015-35632

			[Eddy	NM
12. CHECK APPROPRIATE	BOX(ES) TO INDIC	ATE NATURE OF N	IOTICE, REPORT, OR OT	HER DATA
TYPE OF SUBMISSION		TYP	E OF ACTION	
Notice of Intent	Acidize	Deepen	Production (Start/Resume)	Water Shut-Off
X Subsequent Report	Alter Casing  Casing Repair	Fracture Treat  New Construction	Reclamation Recomplete	Well Integrity  Other Set Prod
Final Abandonment Notice	Change Plans Convert to Injection	Plug and Abandon Plug Back	Temporarily Abandon Water Disposal	Csq.Cmt & Complete

432-685-5717

Describe Proposed or Completed Operation (clearly state all pertinent details, including estimated starting date of any proposed work and approximate duration thereof. If the proposal is to deepen directionally or recomplete horizontally, give subsurface locations and measured and true vertical depths of all pertinent markers and zones. Attach the Bond under which the work will be performed or provide the Bond No. on file with BLM/BIA. Required subsequent reports shall be filed within 30 days following completion of the involved operations. If the operation results in a multiple completion or recompletion in a new interval, a Form 3160-4 shall be filed once testing has been completed. Final Abandonment Notices shall be filed only after all requirements, including reclamation, have been completed, and the operator has determined that the final cities ready for final inspection. determined that the final site is ready for final inspection.)

This well was originally drilled and completed by Encore Operating LP (189951). A sundry notice reporting the setting and cementing of the 5-1/2" production casing was never reported or filed. Please see below for the required information.

9/6/07 - Drill 8-3/4" production hole to TD @ 9837' 10/6/07. RIH w/ 5-1/2" 20# L80 production casing and set @ 9835' w/ DVT @ 7928'. M&P a total of 2860sx cmt, circ cmt to surface, Release Rig 10/10/07.

3/5/08 - RUPU, RIH & tag cmt @ 7904', drill out to 9741'. Perf 6 SPF @ @ 9574-9580' (Total 37 holes). break down w/ 7% KCl water, swab for no oil or gas. EIR & squeeze perfs 9574-9580' w/ 75sx Cl H cmt. Perf 6 SPF @ 9500-9512' (Total 73holes), breakdown perfs w/ 10bbl 7% KCl water @ 3700#, well started flowing. Flow test well from 3/19-3/26/08. RIH w/ 2-3/8" tbg and set pkr @ 9447', RDPU 3/27/08.

14 I hereby certify th Name (Printed/Ty) David S		Title	Sr. Regulato	ACC	EPTED	FOR REC	CORD
Ver	· Comment	Date	6/23/05				
	THIS SPACE FOR FED	ERAL OR S	TATE OFFICE US	E	JUL	1 0 2009	
Approved by	2.4 % A.5 (7)	Title			Ma Dat	2/m2_	
certify that the applica	al, if any, are attached. Approval of this notice does not we ant holds legal or equitable title to those rights in the subje- ne applicant to conduct operations thereon.	arrant or Officect lease	ee	BU	REAU OF LAI CARLSBAD	ND MANAGEM FIELD OFFICE	IEN <b>T</b>
certify that the applica	al, if any, are attached. Approval of this notice does not wa ant holds legal or equitable title to those rights in the subje	arrant or Officect lease	ce	BU	REAU OF LAN CARLSBAD	ND MANAGEM FIELD OFFICE	IENT

Title 18 U.S.C. Section 1001, and Title 43 U.S.C. Section 1212, makes it a crime for any person knowingly and willfully to make to any department or agency of the United Relestates any false fictitious or frequente en representations as to any matter within its jurisdiction.

#### DEPARTMENT OF THE INTERIOR BUREAU OF LAND MANAGEMENT CASE RECORDATION (MASS) Serial Register Page

Run Date/Time: 12/17/2018 16:36 PM (MASS) Serial Register Page Page 1 Of 2

01 02-25-1920;041STAT0437;30USC181

Case Type 318310: O&G COMMUNITZATION AGRMT

Commodity 410: NATURAL GAS Case Disposition: AUTHORIZED

Serial Number Total Acres:

320.000

Serial Number: NMNM-- 121117

NMNM 121117

 Name & Address
 Int Rel
 % Interest

 BLM CARLSBAD FO
 620 E GREENE ST
 CARLSBAD
 NM
 88220
 OFFICE OF RECORD
 0.000000000

 ENCORE OPERATING LP
 777 MAIN ST #1400
 FORT WORTH
 TX
 76102
 OPERATOR
 100.000000000

Serial Number: NMNM-- 121117

 Mer Twp Rng
 Sec SType
 Nr
 Suff Subdivision
 District/ Field Office
 County
 Mgmt Agency

 23
 0210S 0230E
 012
 ALIQ
 E2;
 CARLSBAD FIELD OFFICE
 EDDY
 BUREAU OF LAND MGMT

Relinquished/Withdrawn Lands Serial Number: NMNM-- 121117

Serial Number: NMNM-- 121117

Act Date	Act Co	ode Action Txt	Action Remarks	Pending Off	
03/20/2008	654	AGRMT PRODUCING	1-ENCORE 12 FEDERAL		
04/01/2008	387	CASE ESTABLISHED			
04/01/2008	501	REFERENCE NUMBER	CA NM-121117		
04/01/2008	516	FORMATION	STRAWN;CISCO;CANYON		
04/01/2008	516	FORMATION	ATOKA;MORROW		
04/01/2008	526	ACRES-FED INT 100%	320.00;100.00%		
04/01/2008	868	EFFECTIVE DATE			
01/09/2009	334	AGRMT APPROVED			

Line Number	Rema	ark Text						Serial Number:	NMNM	121117
0002	/A/R	ECAPITU	JLATION	EFFECTIVE	4/7/2008					
0003	TR#	LEASE	SERIAL	NO AC	COMMITTED	%	INTEREST			
0004	1	NMNM	05608	1:	20.00		37.5000			
0005	2	NMNM	81677	4	40.00		12.5000			
0006	3	NMNM	05551	10	60.00		50.0000			

NO WARRANTY IS MADE BY BLM FOR USE OF THE DATA FOR PURPOSES NOT INTENDED BY BLM

# DEPARTMENT OF THE INTERIOR BUREAU OF LAND MANAGEMENT CASE RECORDATION (MASS) Serial Register Page

Run Date/Time: 12/17/2018 16:36 PM (MASS) Serial Register Page Page 2 Of 2

NO WARRANTY IS MADE BY BLM FOR USE OF THE DATA FOR PURPOSES NOT INTENDED BY BLM

District I 1625 N. French Dr., Hobbs, NM 88240 District II 1301 W. Grand Avenue, Artesia, NM 88210 District III 1000 Rio Brazos Rd., Aztec, NM 87410

State of New Mexico Energy, Minerals & Natural Resources

Form C-102 Revised June 10, 2003

OIL CONSERVATION DIVISION 1220 South St. Francis Dr.

Submit to Appropriate District Office State Lease - 4 Copies Fee Lease - 3 Copies

District IV				3	anta re, inivi	8/303			
1220 S. St. Franci	is Dr., Santa	Fe, NM 875	05					L AI	MENDED REPORT
		WE	LL LOCA	ATION A	ND ACREA	GE DEDICA	ATION PLA	Γ	
	¹ API Numb	er		² Pool Code			³ Pool Na	me	
30	-015-285	83	İ	078960			Indian Basi	n Morrow	
⁴ Property				⁵ Property Na	me			⁶ Well Number	
0064	111			N	orth Indian B	asin Unit			22
⁷ OGRII					8 Operator Na				⁹ Elevation
1402	21		Marathon Oil Company GL 3767'						GL 3767'
	•			1	⁰ Surface Loca	tion			
UL or lot no.	Section	Township	Range	Lot. Idn	Feet from the	North/South line	Feet from the	East/West line	County
M	11	218	23E	* * * ₁	760	South	990	West	Eddy
	-		¹¹ Bot	tom Hole I	ocation If Diff	erent From Su	ŗface		
UL or lot no.	Section	Township	Range	Lot. Idn	Feet from the	North/South line	Feet from the	East/West line	e County
N	11	215	23E		725	South	1424	West	Eddy
¹² Dedicated Acr	es ¹³ Joi	nt or Infill	14 Consolidation	n Code 15 Or	rder No.				
640		Y			···		·		

NO ALLOWABLE WILL BE ASSIGNED TO THIS COMPLETION UNTIL ALL INTERESTS HAVE BEEN CONSOLIDATED OR A NON-STANDARD UNIT HAS BEEN APPROVED BY THE DIVISION ¹⁷OPERATOR CERTIFICATION I hereby certify that the information contained herein is true and complete to the best of my knowledge and RECEIVED Charles E. Kendrix Printed Name Engineering Technician cekendrix@marathonoil.com Title and E-mail Address 1815 07/08/2005 18SURVEYOR CERTIFICATION I hereby certify that the well location shown on this plat was plotted from field notes of actual surveys made by me or under my supervision, and that the same is true and correct to the best of my belief. Date of Survey Signature and Seal of Professional Surveyer: #22 Certificate Number

From: Musallam, Sandra C
To: McClure, Dean, EMNRD

**Subject:** [EXTERNAL] RE: surface commingling applications to be withdrawn

**Date:** Tuesday, November 1, 2022 1:49:59 PM

**Attachments:** <u>image003.png</u>

CAUTION: This email originated outside of our organization. Exercise caution prior to clicking on links or opening attachments.

Hello Dean,

Yes, please cancel the following OLM permits for individual batteries at Indian Basin. Thank you!

BATTERY	OIL/GAS 🔻	ACTION ID 🔻
NIBU BATTERY COMMINGLE & OLM - associated with Indian Basin Gas Commingle	GAS	120964
MOC OLM - associated with Indian Basin Gas Commingle	GAS	120667
WINSTON #5 OLM - associated with Indian Basin Gas Commingle	GAS	135403
Martha Creek BATTERY OLM - associated with Indian Basin Gas Commingle	GAS	120465
Indain Basin CTB OLM - associated with Indian Basin Gas Commingle	GAS	120459
Indian Basin 32 State 132 Facility OLM - associated with Indian Basin Gas Commingle	GAS	120458
INDIAN HILLS STATE COMBATTERY OLM - associated with Indian Basin Gas Commingle	GAS	120456
215 FACILITY OLM -associated with Indian Basin Gas Commingle	GAS	135394
INDIAN HILLS UNIT 120 FACILITY OLM - associated with Indian Basin Gas Commingle	GAS	120457

Sandra Musallam Regulatory Engineer 713-366-5106 (office) 713-504-8577 (cell)

From: McClure, Dean, EMNRD < Dean. McClure@emnrd.nm.gov>

Sent: Tuesday, November 1, 2022 2:41 PM

**To:** Musallam, Sandra C <Sandra_Musallam@oxy.com>

**Subject:** [EXTERNAL] surface commingling applications to be withdrawn

# WARNING - This message is from an EXTERNAL SENDER - be CAUTIOUS, particularly with links and attachments.

Sandra,

It seems as there were several surface commingling applications which Oxy may wish to withdraw related to the Indian Basin area.

Do you happen to have those action IDs and wish to formally withdraw them?

Dean McClure
Petroleum Engineer, Oil Conservation Division
New Mexico Energy, Minerals and Natural Resources Department
(505) 469-8211

District I
1625 N. French Dr., Hobbs, NM 88240
Phone: (575) 393-6161 Fax: (575) 393-0720 District II

811 S. First St., Artesia, NM 88210 Phone:(575) 748-1283 Fax:(575) 748-9720

District III 1000 Rio Brazos Rd., Aztec, NM 87410 Phone:(505) 334-6178 Fax:(505) 334-6170

1220 S. St Francis Dr., Santa Fe, NM 87505 Phone:(505) 476-3470 Fax:(505) 476-3462

**State of New Mexico Energy, Minerals and Natural Resources Oil Conservation Division** 1220 S. St Francis Dr. **Santa Fe, NM 87505** 

COMMENTS

Action 155358

#### **COMMENTS**

Operator:	OGRID:
OXY USA WTP LIMITED PARTNERSHIP	192463
P.O. Box 4294	Action Number:
Houston, TX 772104294	155358
	Action Type:
	[IM-SD] Admin Order Support Doc (ENG) (IM-AAO)

#### COMMENTS

Cre	eated By	Comment	Comment Date
d	mcclure	Rejected under Action ID: 120964	11/1/2022

District I
1625 N. French Dr., Hobbs, NM 88240
Phone: (575) 393-6161 Fax: (575) 393-0720

District II 811 S. First St., Artesia, NM 88210 Phone:(575) 748-1283 Fax:(575) 748-9720

District III 1000 Rio Brazos Rd., Aztec, NM 87410 Phone:(505) 334-6178 Fax:(505) 334-6170

1220 S. St Francis Dr., Santa Fe, NM 87505 Phone:(505) 476-3470 Fax:(505) 476-3462

**State of New Mexico Energy, Minerals and Natural Resources Oil Conservation Division** 1220 S. St Francis Dr. **Santa Fe, NM 87505** 

CONDITIONS

Action 155358

#### **CONDITIONS**

Operator:	OGRID:
OXY USA WTP LIMITED PARTNERSHIP	192463
P.O. Box 4294	Action Number:
Houston, TX 772104294	155358
	Action Type:
	[IM-SD] Admin Order Support Doc (ENG) (IM-AAO)

#### CONDITIONS

Created By	Condition	Condition Date
dmcclure	None	11/1/2022