District IV

87505

District I
1625 N. French Drive, Hobbs, NM 88240
District II
811 S. First St., Artesia, NM 88210
District III
1000 Rio Brazos Road, Aztec, NM 87410

1220 S. St Francis Dr, Santa Fe, NM

State of New Mexico Energy, Minerals and Natural Resources Department Form C-107-B Revised August 1, 2011

OIL CONSERVATION DIVISION

1220 S. St Francis Drive Santa Fe, New Mexico 87505 Submit the original application to the Santa Fe office with one copy to the appropriate District Office.

APPLICATION FOR SURFACE COMMINGLING (DIVERSE OWNERSHIP)								
OPERATOR NAME:	Franklin	Mountain Energy, LL	C	•	-			
OPERATOR ADDRESS:	44 Cool	Street, Suite 1000, Der	iver, CO 80206					
APPLICATION TYPE:								
☐ Pool Commingling ☐ Lease C	Commingli	ng ■Pool and Lease Co	mmingling	Storage and Measur	ement (Only if not Surface	e Commingled)		
LEASE TYPE:								
Is this an Amendment to exist Have the Bureau of Land Mar ⊠Yes □No						ingling		
(A) POOL COMMINGLING Please attach sheets with the following information								
		Gravities / BTU of	Calculated Gravities /		Calculated Value of			
(1) Pool Names and Codes		Non-Commingled Production	BTU of Commingled Production		Commingled Production	Volumes		
[97088] WC-025 G-08 S2535340	O; BONE	43.2° / 1347	43.2° / 1234		\$50/bbl oil	330 BOPD		
SPRING [98228] WC-025 G-09 S2535361). I IDD	BTU/CF 43.2° / 1347	BTU/CF 43.2° / 1234		\$1.00/MCF \$50/bbl oil	400 MCFD 330 BOPD		
WOLFCAMP), 01 K	BTU/CF	BTU/CF		\$1.00/MCF	400 MCFD		
[97779] WC-025 G05 S253523H	[;	43.2° / 1347	43.2° / 1234		\$50/bbl oil	330 BOPD		
DELAWARE		BTU/CF 43.2° / 1347	BTU/CF 43.2° / 1234		\$1.00/MCF \$50/bbl oil	400 MCFD 330 BOPD		
WILDCAT UPPER BONE SPRI	NG	BTU/CF	BTU/CF		\$1.00/MCF	400 MCFD		
(3) Has all interest owners beer (4) Measurement type: ⊠M (5) Will commingling decrease	etering	Other (Specify)		Yes □No. we why commingli	ng should be approved			
			SE COMMINGLINGS with the following in					
(1) Pool Name and Code.								
(2) Is all production from same								
(3) Has all interest owners been (4) Measurement type:		of the projection of the conjugate of th	bosed commingling?	⊠Yes □N	0			
(4) Weastrement type.	iering _	J Other (Speerry)						
			LEASE COMMING ts with the following in					
(1) Complete Sections A and E								
	(1	,	ORAGE and MEAS					
(1) T 11 1 C			ets with the following i	nformation				
(1) Is all production from same(2) Include proof of notice to a		11 7 — —	0					
(2) Instant preserve include to the								
	(E) A		ORMATION (for all as with the following in		pes)			
(1) A schematic diagram of fac	ility, inclu			-770-2				
(2) A plat with lease boundarie	-		ions. Include lease number	rs if Federal or Sta	ate lands are involved.			
(3) Lease Names, Lease and W	_	·						
I hereby certify that the information	nhovo is	true and complete to the 1	aget of my knowledge and 1	aliaf				
SIGNATURE: Jacket Vertex		TIT	LE: <u>Director Ops Plannin</u>		DATE: <u>6/27/</u>	2022		
TYPE OR PRINT NAME Racha		<u></u>			HONE NO.: 303-570-	4057		
E-MAIL ADDRESS: <u>roverbey</u>	vtmellc.co	<u>om</u>						



June 27, 2022

New Mexico Oil Conservation Division 1220 South St. Francis Drive Santa Fe, NM 87505

Re: C-107B Application for Surface Commingling (diverse ownership) for Franklin Mountain Energy, LLC

To Whom It May Concern:

Franklin Mountain Energy, LLC, OGRID No. 373910, requests to amend Order No. PLC-775 to commingle future oil and gas production from additional wells. Production would come from multiple Federal leases and zones (pool numbers wildcat, 97779, 97088 and 98228). All wells will go through individual three-phase separators and each stream (oil, gas, water) will be measured as it exits the three-phase separator. Oil will be measured at the three-phase separator with a Coriolis meter, Gas will be measured with an orifice meter, and water will be measured with a mag meter.

Commingling will happen after the three-phase separator. The gas will flow into a common line after the three-phase separator, flow is directed through an additional two-phase separator to remove any excess liquids before gas is sent into a 3rd party gas gathering system. The oil will be commingled after the three-phase separator into a common line, where it then flows into oil tanks before it is pumped into a 3rd party crude gathering system. The water will be commingled after the three-phase separator into a common line, where it then flows into a gun barrel before it is pumped into a 3rd party water gathering system. Oil and gas sales will be allocated against sales meter volumes. All meters will be calibrated according to manufacturer's recommendations.

Operator wishes to be able to add infill wells producing from the approved leases and pools to the commingling project via sundry without further notice to the interest owners.

Sincerely.

Rachael Overbey

Director Operations Planning and Regulatory

roverbey@fmellc.com Main: 720-414-7868 Mobile: 303-570-4057



Paul Foster West Pad

- Judge Baylor Fed Com 601H
- Judge Baylor Fed Com 701H



Paul Foster Mid Pad

- Bus Driver Fed Com 602H
- Bus Driver Fed Com 702H
- Kaston Fed Com 603H
- Kaston Fed Com 703H



Paul Foster East Pad

- LHS Wildcat Fed Com 604H
- LHS Wildcat Fed Com 705H



PFMH Pad #1

- PF Fed Com 101H
- PF Fed Com 102H
- PF Fed Com 501H
- PF Fed Com 502H
- PF Fed Com 801H - PF Fed Com 802H
- PF Fed Com 803H

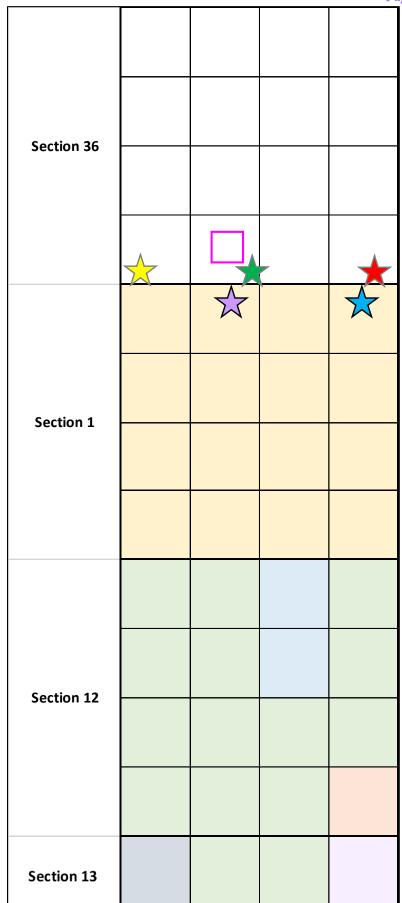


PFMH Pad #2

- PF Fed Com 103H
- PF Fed Com 104H
- PF Fed Com 503H
- PF Fed Com 504H
- PF Fed Com 804H
- PF Fed Com 805H
- PF Fed Com 806H



Sec 36	NMSLO
Sec 1	NM-117126
Sec 12 & 13	NM-12280
Sec 12	NM-119761
Sec 12	NM-130330

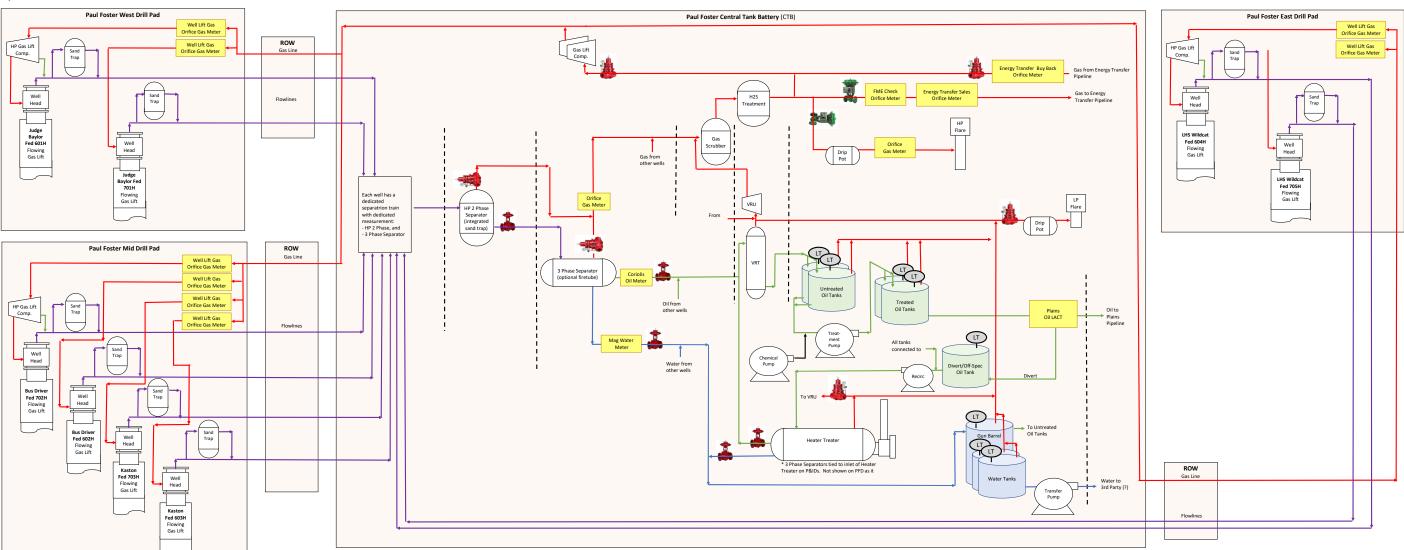


Well Names	Formation	Unit Description	Unit Acres	NMOCD Pooling Order
PF Fed Com 101H	Delaware	W/2 W/2 Sec 1 & 12 T26S R35E	320	Pending
PF Fed Com 102H	Delaware	E/2 W/2 Sec 1, 12 & NENW Sec 13 T26S R35E	360	Pending
PF Fed Com 501H	Bone Spring	W/2 W/2 Sec 1 & 12 T26S R35E	320	R-21513
PF Fed Com 502H	Bone Spring	E/2 W/2 Sec 1, 12 & NENW Sec 13 T26S R35E	360	R-21511
PF Fed Com 801H	Wolfcamp	W/2 W/2 Sec 1 & 12 T26S R35E	320	R-21514
PF Fed Com 802H	Wolfcamp	E/2 W/2, W/2 E/2 Sec 1, 12 & NENW, NWNE Sec 13 T26S R35E	720	R-21505
PF Fed Com 803H	Wolfcamp	E/2 W/2, W/2 E/2 Sec 1, 12 & NENW, NWNE Sec 13 T26S R35E	720	R-21505
PF Fed Com 103H	Delaware	W/2 E/2 Sec 1, 12 & NWNE Sec 13 T26S R35E	360	Pending
PF Fed Com 104H	Wildcat	E/2 E/2 Sec 1 & 12 T26S R35E	320	Pending
PF Fed Com 503H	Bone Spring	W/2 E/2 Sec 1, 12 & NWNE Sec 13 T26S R35E	360	R-21498
PF Fed Com 504H	Bone Spring	E/2 E/2 Sec 1 & 12 T26S R35E	320	R-21496
PF Fed Com 804H	Wolfcamp	E/2 W/2, W/2 E/2 Sec 1, 12 & NENW, NWNE Sec 13 T26S R35E	720	R-21505
PF Fed Com 805H	Wolfcamp	E/2 E/2 Sec 1 & 12 T26S R35E	320	R-21497
PF Fed Com 806H	Wolfcamp	E/2 E/2 Sec 1 & 12 T26S R35E	320	R-21497

Received by OCD: 7/8/2022 2:25:26 PM

Paul Foster CTB

May 2021



Owner Name	Interest Type	Address	Notes	Certified Mail Tracking No.	Date Mail
New Mexico State Land Office	SURFACE	310 Old Santa Fe Trail, P.O. Box 1148, Santa Fe, NM 87504-1148		7020 0090 0000 3264 3868	7/6/2022
COG Operating, LLC	WI	600 W. Illnois Ave, Midland, TX 79701		7020 0090 0000 3264 3875	7/6/2022
COG Production, LLC	WI	600 W. Illnois Ave, Midland, TX 79701		7020 0090 0000 3264 3882	7/6/2022
Marathon Oil Permian, LLC	WI	990 Town and Country Blvd, Houston, TX 77024		7020 0090 0000 3264 3899	7/6/2022
Chevron USA, Inc.	WI/ORRI	6301 Deaubille Blvd., Midland, TX 79706	Attn: Land Department, Delaware Basin	7020 0090 0000 3264 3905	7/6/2022
Jnited States of America, BLM	RI	301 Dinosaur Trail, Santa Fe, NM 87508	, ,	7020 0090 0000 3264 3912	7/6/2022
Devon Energy Production Company, LP	ORRI	333 West Sheridan Ave., Oklahoma City, OK 73102		7020 0090 0000 3264 3929	7/6/2022
Green Ribbon, Inc.	ORRI	828 East Edgehill Rd., Salt Lake City, UT 84103		7020 0090 0000 3264 3936	7/6/2022
Bernard A. Winer and Grace S. Winer, Trustees of	ORRI	4758 SW Eddy St., Seattle, WA 98136-1361		7020 0090 0000 3264 3943	7/6/2022
Grimes 710, LLC	ORRI	P.O. Box 2006, Midland, TX 79702		7020 0090 0000 3264 3950	7/6/2022
acy Dinsmoor Roop 1999 Revocable Management	ORRI	3109 C.R. 264, Breckenridge, TX 76424		7020 0090 0000 3264 3967	7/6/2022
Oris Earline Freeman	ORRI	505 Apple Tree Court, Saginaw, TX 76179-6300		7020 0090 0000 3264 3974	7/6/2022
oung Minerals Company	ORRI	750 W. Fifth St., Fort Worth, TX 76102		7020 0090 0000 3264 3981	7/6/2022
Mongoose Minerals, LLC	ORRI	600 W. Illnois Ave, Midland, TX 79701	Attn: OBO Land	7020 0090 0000 3264 3998	7/6/2022
Malaga Royalty, LLC	ORRI	P.O. Box 2064, Midland, TX 79702		7020 0090 0000 3264 4001	7/6/2022
Malaga EF7, LLC	ORRI	P.O. Box 2064, Midland, TX 79702		7020 0090 0000 3264 4018	7/6/2022
Crown Oil Partners, LP	ORRI	P.O. Box 50820, Midland, TX 79710		7020 0090 0000 3264 4025	7/6/2022
Post Oak Crown IV-B, LLC	ORRI	34 S. Wynden Drive, Houston, TX 77056		7020 0090 0000 3264 4032	7/6/2022
Post Oak IV, LLC	ORRI	34 S. Wynden Drive, Houston, TX 77056		7020 0090 0000 3264 4049	7/6/2022
Collins & Jones Investments, LLC	ORRI	508 W. Wall Street, Suite 1200, Midland, TX 79701		7020 0090 0000 3264 4056	7/6/2022
Mavros Minerals, LLC	ORRI	P.O. Box 50820, Midland, Texas 79710		7020 0090 0000 3264 4063	7/6/2022
MC Energy, LLC	ORRI	550 W Texas Ave., Ste 945, Midland, TX 79701		7020 0090 0000 3264 4070	7/6/2022
Gerard G. Vavrek	ORRI	1521 2nd Ave. #1604, Seattle, WA 98101		7020 0090 0000 3264 4087	7/6/2022
Jesse A. Faught, Jr.	ORRI	4307 Crestgate Ave., Midland, TX 79707		7020 0090 0000 3264 4094	7/6/2022
H. Jason Wacker	ORRI	5601 Hillcrest, Midland, TX 79707		7020 0090 0000 3264 4100	7/6/2022
Dak Valley Mineral and Land, LP	ORRI	4000 N. Big Spring, Suite 310, Midland, TX 79705		7020 0090 0000 3264 4117	7/6/2022
David W. Cromwell	ORRI	2008 Country Club Dr., Midland, TX 79701		7020 0090 0000 3264 4124	7/6/2022
Caleb Smith	ORRI	P.O. Box 50820, Midland, TX 79710		7020 0090 0000 3264 4131	7/6/2022
Mike Moylett	ORRI	P.O. Box 50820, Midland, TX 79710		7020 0090 0000 3264 4872	7/6/2022
Deane Durham	ORRI	P.O. Box 50820, Midland, TX 79710		7020 0090 0000 3264 4865	7/6/2022
Eleanor Jeane Hopper	ORRI	3102 Sentinel Dr., Midland, TX 79701		7020 0090 0000 3264 4858	7/6/2022

Affidavit of Publication

STATE OF NEW MEXICO COUNTY OF LEA

I, Daniel Russell, Publisher of the Hobbs News-Sun, a newspaper published at Hobbs, New Mexico, solemnly swear that the clipping attached hereto was published in the regular and entire issue of said newspaper, and not a supplement thereof for a period of 1 issue(s).

> Beginning with the issue dated June 30, 2022 and ending with the issue dated June 30, 2022.

Publisher

Sworn and subscribed to before me this 30th day of June 2022.

Business Manager

My commission expires January 29, 2023

(Seal)

GUSSIE BLACK Notary Public - State of New Mexico Commission # 1087526 My Comm. Expires Jan 29, 2023

This newspaper is duly qualified to publish legal notices or advertisements within the meaning of Section 3, Chapter 167, Laws of 1937 and payment of fees for said

LEGAL NOTICE June 30, 2022

Application of Franklin Mountain Energy, LLC for approval of surface commingling, Lea County New Mexico. Notice to all affected parties, as we as the heirs and devisees of: New Mexico State Land Office, COG Operating, LLC. United States of America (BLM), Chevron USA, Inc., Devon Energy Production Company, LP, Green Ribbon, Inc. Bernard A. Winer and Grace S. Winer, Trustees of the Bernard and Grace Winer Living Trust, Grimer 710, LLC, Eleanor Jeane Hopper, Lacy Dinsmoo Roop 1999 Revocable Management Trust, Dorit Earline Freeman, Young Minerals Company, COC Production, LLC, Malaga Royalty, LLC, Malaga EF7 LLC, Crown Oil Partners, LP, Post Oak Crown IV-E LLC, Post Oak IV, LLC, Collins & Jones Investments, LLC, Mongoose Minerals, LLC, Mavroy Jesse A. Faught, Jr., H. Jason Wacker, Oak Valler mineral and Land, LP, David W. Cromwell, Kalel Smith, Mike Moylett, Deane Durham of Franklis Mountain Energy, LLC's application for surface commingling. Franklin Mountain Energy, LLC, 4. Cook Street, Suite 1000, Denver, Colorado, 80206 has filed an application with the New Mexico Oconservation Division seeking administrative approval to surface lease commingle production according to the provisions of NMAC 19.15.12.10. (from the PF Fed Com 101H, PF Fed Com 102H, PI Fed Com 103H wells, all located in the [97779] DOGIE DRAW; DELAWARE pool, with PF Fed Con 104H located in the WILDCAT; UPPER BONI SPRING pool, with the Fed Con 801H, PF Fed Com 804H, PF Fed Com 804H, PF Fed Com 805H, PF Fed Con 805H, publication. Any interested party with questions o comments may contact Rachael Overbey, 720-414 7868, roverbey@fmellc.com.

67116598

00268394

JESSICA GREY FRANKLIN MOUNTAIN ENERGY 44 COOK STREET, SUITE 1000 DENVER, CO 80206

District I 1625 N. French Dr., Hobbs, NM 88240 Phone: (575) 393-6161 Fax: (575) 393-0720 District II 811 S. First St., Artesia, NM 88210 Phone: (575) 748-1283 Fax: (575) 748-9720

District III 1000 Rio Brazos Road, Aztec, NM 87410 Phone: (505) 334-6178 Fax: (505) 334-6170

<u>District IV</u> 1220 S. St. Francis Dr., Santa Fe, NM 87505 Phone: (505) 476-3460 Fax: (505) 476-3462

State of New Mexico Energy, Minerals & Natural Resources Department OIL CONSERVATION DIVISION 1220 South St. Francis Dr. Santa Fe, NM 87505

Form C-102 Revised August 1, 2011 Submit one copy to appropriate District Office

☐ AMENDED REPORT

WELL LOCATION AND ACREAGE DEDICATION PLAT


¹ API Number		² Pool Code					
		97779	ARE				
4 Property Code		5 Property Name					
		PF FED COM					
7 OGRID No.		9 Elevation					
373910		FRANKLIN MO	3051.5'				

10 Surface Location

UL or lot no. D	Section 1	Township 26S	Range 35E	Lot Idn	Feet from the 650	North/South line NORTH	Feet from the 1268	East/West line WEST	County LEA
			11	Bottom H	ole Location I	f Different From	Surface		•
UL or lot no.	Section	Township	Range	Lot Idn	Feet from the	North/South line	Feet from the	East/West line	County
M	12	26S	35E		150	SOUTH	900	WEST	LEA

268 35E 150 12 Dedicated Acres 13 Joint or Infill 15 Order No. 320

No allowable will be assigned to this completion until all interests have been consolidated or a non-standard unit has been approved by the division.



District I 1625 N. French Dr., Hobbs, NM 88240 Phone: (575) 393-6161 Fax: (575) 393-0720 District II 811 S. First St., Artesia, NM 88210

Phone: (575) 748-1283 Fax: (575) 748-9720 District III 1000 Rio Brazos Road, Aztec, NM 87410 Phone: (505) 334-6178 Fax: (505) 334-6170

District IV 1220 S. St. Francis Dr., Santa Fe, NM 87505 Phone: (505) 476-3460 Fax: (505) 476-3462

State of New Mexico Energy, Minerals & Natural Resources Department OIL CONSERVATION DIVISION 1220 South St. Francis Dr. Santa Fe, NM 87505

Form C-102 Revised August 1, 2011 Submit one copy to appropriate District Office

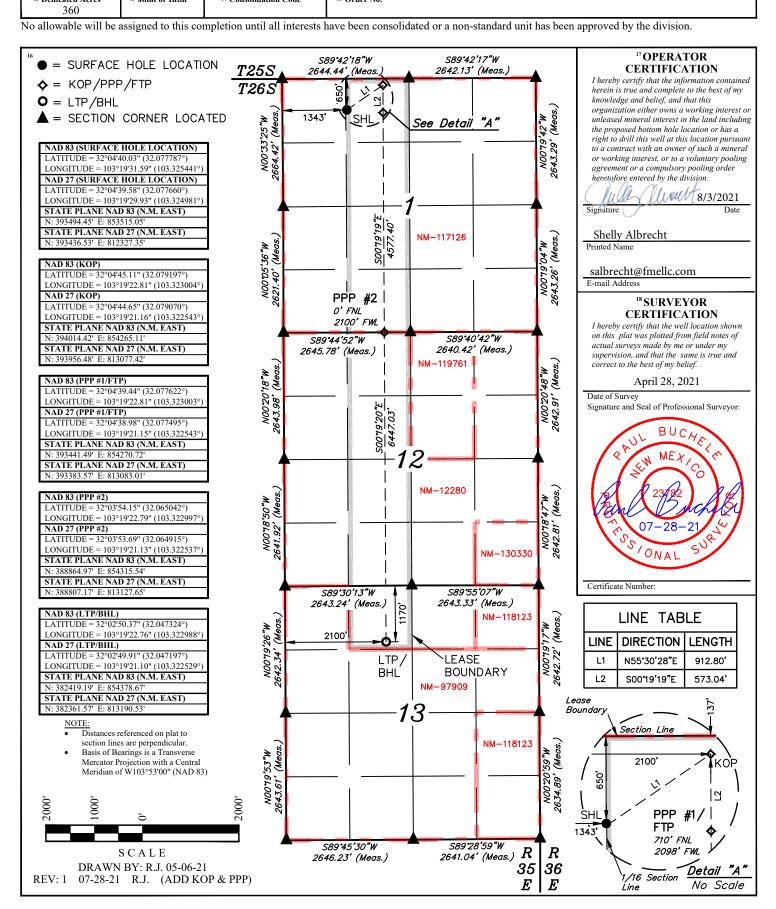
AMENDED REPORT

WELL LOCATION AND ACREAGE DEDICATION PLAT

¹ API Number	¹ API Number		³ Pool Name				
		97779	VARE				
4 Property Code		5 Property Name					
		PF :	102H				
7 OGRID No.		8 Op	9 Elevation				
373910		3052.9'					
	·						

10 Surface Location

С	26S	Range 35E	Lot Idn	Feet from the 650	North/South line NORTH	Feet from the 1343	East/West line WEST	County LEA
		11	Bottom H	ole Location I	f Different From	Surface		
UL or lot no. Section Township Range Lot Idn Feet from the North/South line Feet from the East/West line County C 13 26S 35E 1170 NORTH 2100 WEST LEA								



<u>District I</u> 1625 N. French Dr., Hobbs, NM 88240 Phone: (575) 393-6161 Fax: (575) 393-0720 District II 811 S. First St., Artesia, NM 88210

Phone: (575) 748-1283 Fax: (575) 748-9720 District III 1000 Rio Brazos Road, Aztec, NM 87410 Phone: (505) 334-6178 Fax: (505) 334-6170

District IV 1220 S. St. Francis Dr., Santa Fe, NM 87505

Phone: (505) 476-3460 Fax: (505) 476-3462

State of New Mexico Energy, Minerals & Natural Resources Department OIL CONSERVATION DIVISION 1220 South St. Francis Dr. Santa Fe, NM 87505

Form C-102 Revised August 1, 2011 Submit one copy to appropriate District Office


■ AMENDED REPORT

WELL LOCATION AND ACREAGE DEDICATION PLAT

¹ API Number	¹ API Number		³ Pool Name	
		97779	WARE	
4 Property Code		5 Pr	operty Name	6 Well Number
			103H	
⁷ OGRID No.		8 OJ	perator Name	9 Elevation
373910		FRANKLIN MO	3031.3'	

¹⁰ Surface Location

	UL or lot no. A	Section 1	Township 26S	Range 35E	Lot Idn	Feet from the 285	North/South line NORTH	Feet from the 1125	East/West line EAST	County LEA
				11	Bottom H	ole Location I	f Different From	Surface		
Г	UL or lot no.	Section	Township	Range	Lot Idn	Feet from the	North/South line	Feet from the	East/West line	County
	В	13	26S	35E		1170	NORTH	1880	EAST	LEA



<u>District I</u> 1625 N. French Dr., Hobbs, NM 88240 Phone: (575) 393-6161 Fax: (575) 393-0720

Phone: (575) 552 <u>District II</u> 811 S. First St., Artesia, NM 88210 Phone: (575) 748-1283 Fax: (575) 748-9720 District III 1000 Rio Brazos Road, Aztec, NM 87410 Phone: (505) 334-6178 Fax: (505) 334-6170

District IV 1220 S. St. Francis Dr., Santa Fe, NM 87505 Phone: (505) 476-3460 Fax: (505) 476-3462

320

State of New Mexico Energy, Minerals & Natural Resources Department OIL CONSERVATION DIVISION 1220 South St. Francis Dr. Santa Fe, NM 87505

Form C-102 Revised August 1, 2011 Submit one copy to appropriate District Office

☐ AMENDED REPORT

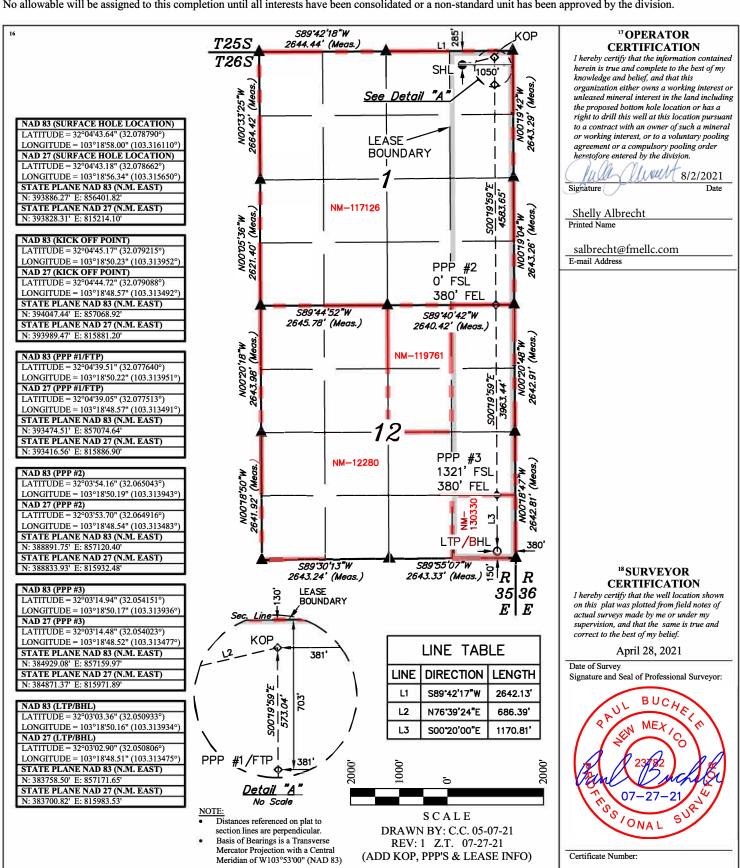
WELL LOCATION AND ACREAGE DEDICATION PLAT

1 API Number	r	² Pool Code	³ Pool Name				
		WILDCAT	LDCAT WILDCAT UPPER BONE SPRING				
4 Property Code	,,,	⁵ Property Name					
		PF	104H				
7 OGRID No.		8 Operator Name					
373910		3030.1'					
180		·	·	·			

Surface Location

UL or lot no.	Section 1	Township 26S	Range 35E	Lot Idn	Feet from the 285	North/South line NORTH	Feet from the 1050	East/West line EAST	County LEA
·			11	Bottom H	ole Location I	f Different From	Surface		
UL or lot no.	UL or lot no. Section Township Range Lot Idn Feet from the North/South line Feet from the East/West line County P 12 26S 35E 150 SOUTH 380 EAST LEA								

No allowable will be assigned to this completion until all interests have been consolidated or a non-standard unit has been approved by the division.



<u>District I</u>
1625 N. French Dr., Hobbs, NM 88240
Phone: (575) 393-6161 Fax: (575) 393-0720
<u>District II</u>
811 S. First St., Artesia, NM 88210

Phone: (575) 748-1283 Fax: (575) 748-9720 <u>District III</u> 1000 Rio Brazos Road, Aztec, NM 87410 Phone: (505) 334-6178 Fax: (505) 334-6170

<u>District IV</u> 1220 S. St. Francis Dr., Santa Fe, NM 87505 Phone: (505) 476-3460 Fax: (505) 476-3462

320

State of New Mexico
Energy, Minerals & Natural Resources Department
OIL CONSERVATION DIVISION
1220 South St. Francis Dr.
Santa Fe, NM 87505

Form C-102 Revised August 1, 2011 Submit one copy to appropriate District Office

☐ AMENDED REPORT

IFA

WELL LOCATION AND ACREAGE DEDICATION PLAT

¹ API Number		² Pool Code		
		98185	LWR BONE SPRING	
4 Property Code		5 Pr	6 Well Number	
			PF FED COM	501H
7 OGRID No.		8 OI	perator Name	⁹ Elevation
373910 FRANKLIN M			OUNTAIN ENERGY LLC	3053.8'

¹⁰ Surface Location

North/South line

NORTH

Feet from the

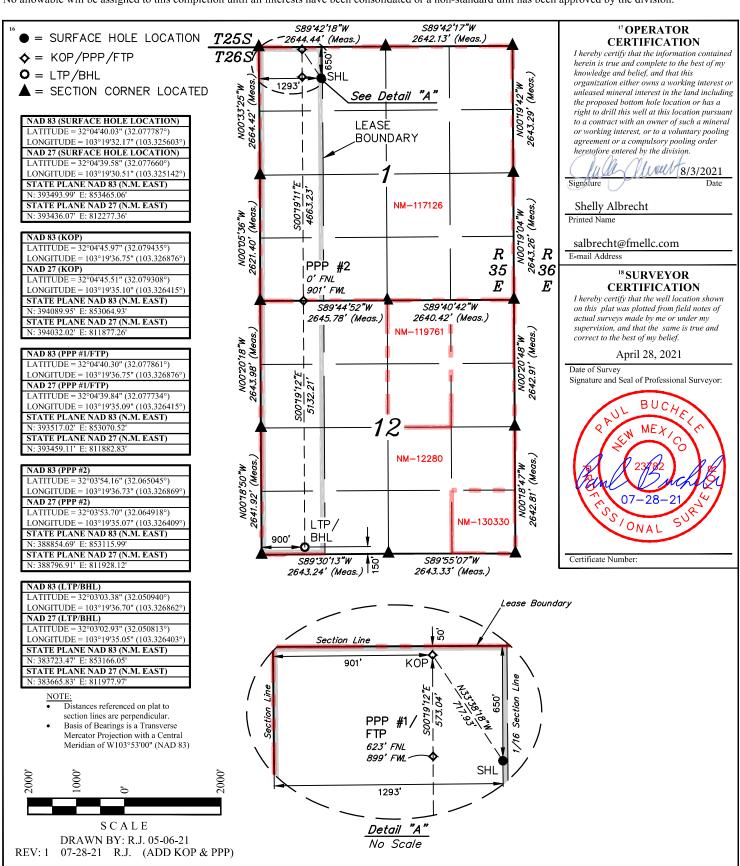
East/West line

WEST

	_	_									
-					11	Bottom H	ole Location I	f Different From	Surface		
	UL or lot no. M	Secti 12	, I	Township 26S	Range 35E	Lot Idn	Feet from the 150	North/South line SOUTH	Feet from the 900	East/West line WEST	County LEA
	12 Dedicated Acre	es	13 Jo	oint or Infill	14 Conso	olidation Code	15 Order No.				·

No allowable will be assigned to this completion until all interests have been consolidated or a non-standard unit has been approved by the division.

Feet from the



District I 1625 N. French Dr., Hobbs, NM 88240 Phone: (575) 393-6161 Fax: (575) 393-0720 District II 811 S. First St., Artesia, NM 88210

Phone: (575) 748-1283 Fax: (575) 748-9720 District III 1000 Rio Brazos Road, Aztec, NM 87410 Phone: (505) 334-6178 Fax: (505) 334-6170

District IV 1220 S. St. Francis Dr., Santa Fe, NM 87505 Phone: (505) 476-3460 Fax: (505) 476-3462

State of New Mexico Energy, Minerals & Natural Resources Department OIL CONSERVATION DIVISION 1220 South St. Francis Dr. Santa Fe, NM 87505

Form C-102 Revised August 1, 2011 Submit one copy to appropriate District Office

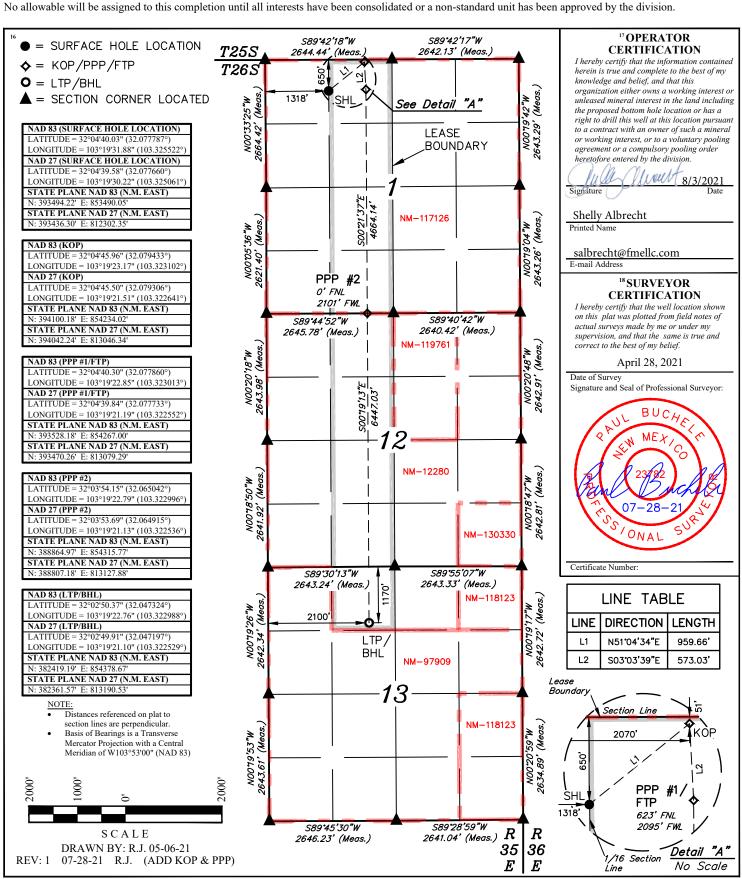
AMENDED REPORT

WELL LOCATION AND ACREAGE DEDICATION PLAT

¹ API Number	•	² Pool Code				
		98185	BONE SPRING			
4 Property Code		5 Pr	6 Well Number			
		PF	PF FED COM			
7 OGRID No.		8 OI	perator Name	9 Elevation		
373910		FRANKLIN MO	UNTAIN ENERGY LLC	3053.6'		

10 Surface Location

UL or lot no. D	Section 1	Township 26S	Range 35E	Lot Idn	Feet from the 650	North/South line NORTH	Feet from the 1318	East/West line WEST	County LEA
			11	Bottom H	ole Location I	f Different From	Surface		
UL or lot no.	Section	Township	Range	Lot Idn	Feet from the	North/South line	Feet from the	East/West line	County
C	13	26S	35E		1170	NORTH	2100	WEST	LEA
12 Dedicated Acre	es 1	³ Joint or Infill	14 Conso	lidation Code	15 Order No.				



<u>District I</u> 1625 N. French Dr., Hobbs, NM 88240 Phone: (575) 393-6161 Fax: (575) 393-0720 District II 811 S. First St., Artesia, NM 88210

Phone: (575) 748-1283 Fax: (575) 748-9720 1000 Rio Brazos Road, Aztec, NM 87410 Phone: (505) 334-6178 Fax: (505) 334-6170

District IV 1220 S. St. Francis Dr., Santa Fe, NM 87505 Phone: (505) 476-3460 Fax: (505) 476-3462

Townsh 26S

UL or lot no.

State of New Mexico Energy, Minerals & Natural Resources Department OIL CONSERVATION DIVISION 1220 South St. Francis Dr. Santa Fe, NM 87505

Form C-102 Revised August 1, 2011 Submit one copy to appropriate District Office

☐ AMENDED REPORT

East/West line EAST

WELL LOCATION AND ACREAGE DEDICATION PLAT

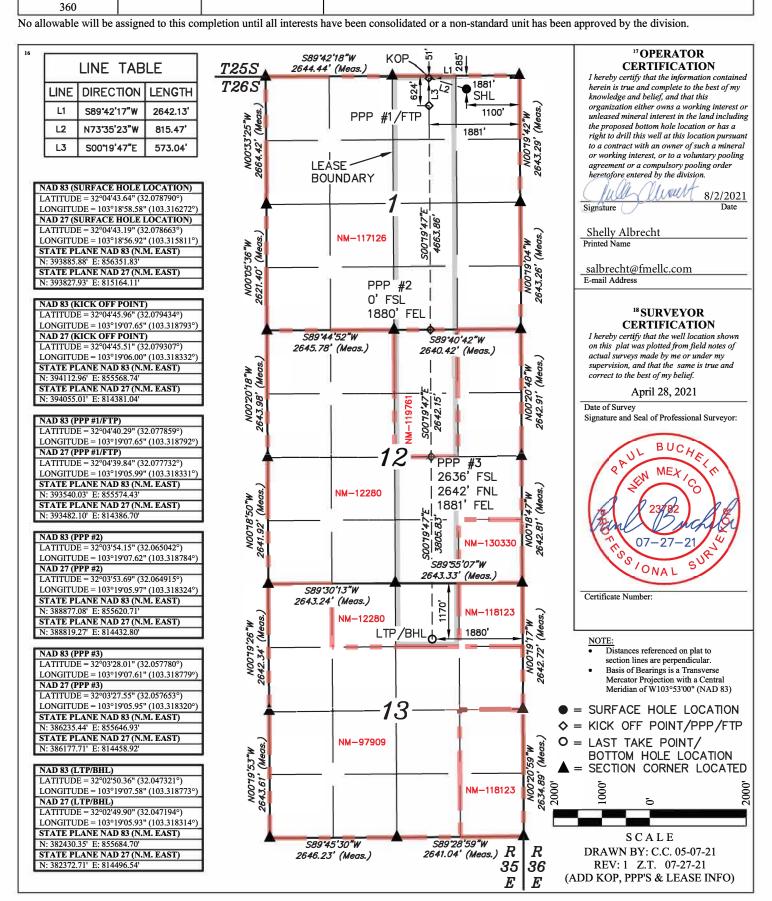
¹ API Number	•	² Pool Code	³ Pool Name	
		98185	R BONE SPRING	
4 Property Code		5 P	6 Well Number	
		PF	503H	
7 OGRID No.		8 OI	perator Name	9 Elevation
373910		FRANKLIN MO	UNTAIN ENERGY LLC	3031.1'
				-

¹⁰ Surface Location Feet from the 285

Lot Idn

				11	Bottom H	ole Location	If Different From	Surface		
UL or lot no. B	Sect 13	3	Township 26S	Range 35E	Lot Idn	Feet from the 1170	North/South line NORTH	Feet from the 1880	East/West line EAST	County LEA
12 Dedicated Acre	es	13 J	oint or Infill	14 Conso	olidation Code	15 Order No.		~	97	*/

NORTH



<u>District I</u> 1625 N. French Dr., Hobbs, NM 88240 Phone: (575) 393-6161 Fax: (575) 393-0720

Phone: (373, 372)

District II

811 S. First St., Artesia, NM 88210

Phone: (575) 748-1283 Fax: (575) 748-9720 District III 1000 Rio Brazos Road, Aztec, NM 87410 Phone: (505) 334-6178 Fax: (505) 334-6170

District IV 1220 S. St. Francis Dr., Santa Fe, NM 87505 Phone: (505) 476-3460 Fax: (505) 476-3462

State of New Mexico Energy, Minerals & Natural Resources Department OIL CONSERVATION DIVISION 1220 South St. Francis Dr. Santa Fe, NM 87505

Form C-102 Revised August 1, 2011 Submit one copy to appropriate District Office

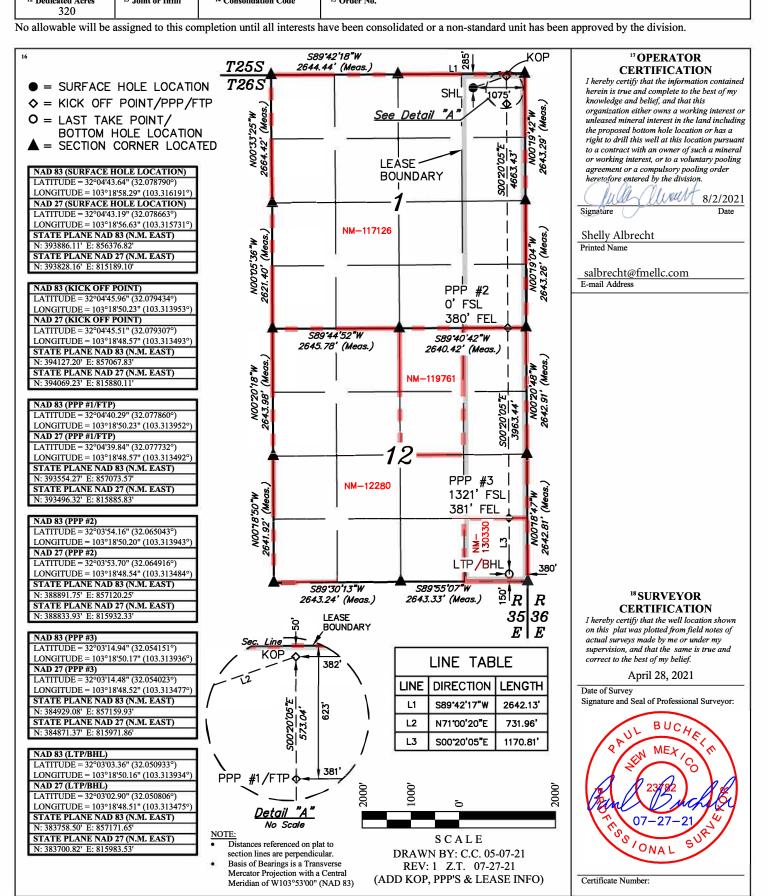
☐ AMENDED REPORT

WELL LOCATION AND ACREAGE DEDICATION PLAT

¹ API Number		² Pool Code		
		98185	2B;LWR BONE SPRING	
4 Property Code	(1)	5 P	roperty Name	6 Well Number
		PF	FED COM	504H
7 OGRID No.		8 Op	perator Name	⁹ Elevation
373910		FRANKLIN MO	OUNTAIN ENERGY LLC	3030.4'

Surface Location eet from the 285

-0.2										
	UL or lot no. A	Section 1	Township 26S	Range 35E	Lot Idn	Feet from the 285	North/South line NORTH	Feet from the 1075	East/West line EAST	County LEA
10	"Bottom Hole Location If Different From Surface									
	UL or lot no. P	Section 12	Township 26S	Range 35E	Lot Idn	Feet from the 150	North/South line SOUTH	Feet from the 380	East/West line EAST	County LEA
- 1	12 Dodinated Apr	oc 13 L	int on Intill	14 Cong	lidation Code	15 Ondon No				



<u>District I</u> 1625 N. French Dr., Hobbs, NM 88240 Phone: (575) 393-6161 Fax: (575) 393-0720 <u>District II</u> 811 S. First St., Artesia, NM 88210

Phone: (575) 748-1283 Fax: (575) 748-9720

District III 1000 Rio Brazos Road, Aztec, NM 87410 Phone: (505) 334-6178 Fax: (505) 334-6170 District IV 1220 S. St. Francis Dr., Santa Fe, NM 87505

Phone: (505) 476-3460 Fax: (505) 476-3462

State of New Mexico Energy, Minerals & Natural Resources Department **OIL CONSERVATION DIVISION** 1220 South St. Francis Dr. Santa Fe, NM 87505

Form C-102 Revised August 1, 2011 Submit one copy to appropriate District Office

☐ AMENDED REPORT

WELL LOCATION AND ACREAGE DEDICATION PLAT

¹ API Number	² Pool Code		
	98288	WC-025 G-09 S2535	336D; UPR WOLFCAMP
4 Property Code	5 P	6 Well Number	
	PF	FED COM	801H
7 OGRID No.	8 OI	perator Name	⁹ Elevation
373910	FRANKLIN MO	UNTAIN ENERGY LLC	3053.3'

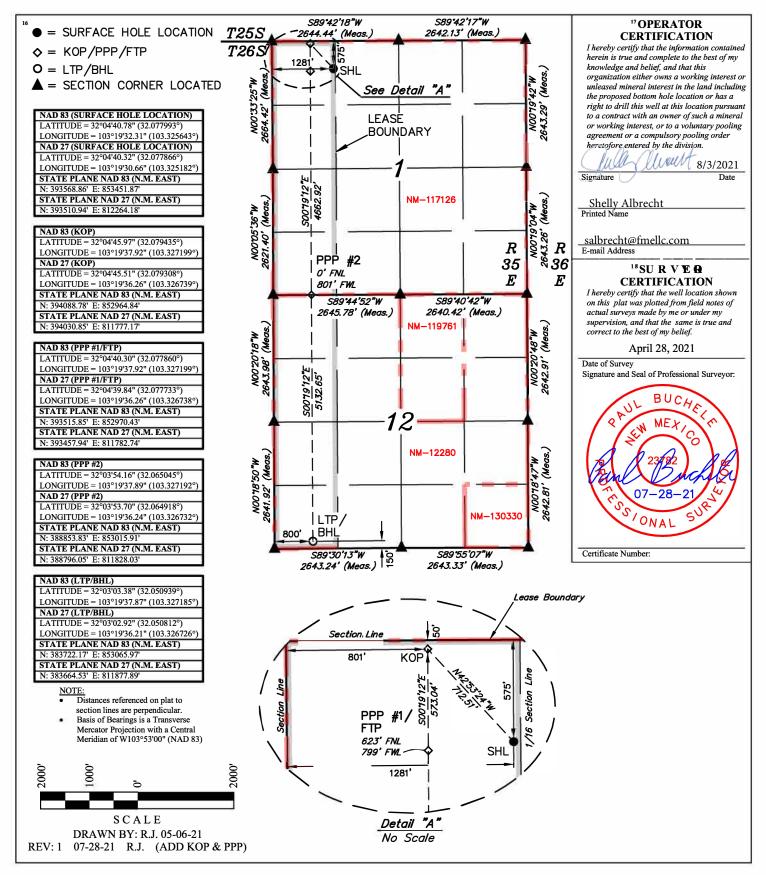
¹⁰ Surface Location

,	D D	1	26S	35E	Lot Idn	575	NORTH	1281	WEST	LEA
					D 11		0D:00 . D	a a		

¹¹ Bottom Hole Location If Different From Surface

UL or lot no. M	Sect 12	, I	Township 26S	Range 35E	Lot Idn	Feet from the 150	North/South line SOUTH	Feet from the 800	East/West line WEST	County LEA
12 Dedicated Acre 320	es	13 Jo	oint or Infill	14 Conso	lidation Code	15 Order No.	7.			

No allowable will be assigned to this completion until all interests have been consolidated or a non-standard unit has been approved by the division.



District I 1625 N. French Dr., Hobbs, NM 88240 Phone: (575) 393-6161 Fax: (575) 393-0720 District II 811 S. First St., Artesia, NM 88210

Phone: (575) 748-1283 Fax: (575) 748-9720 <u>District III</u> 1000 Rio Brazos Road, Aztec, NM 87410 Phone: (505) 334-6178 Fax: (505) 334-6170

District IV 1220 S. St. Francis Dr., Santa Fe, NM 87505 Phone: (505) 476-3460 Fax: (505) 476-3462 State of New Mexico
Energy, Minerals & Natural Resources Department
OIL CONSERVATION DIVISION
1220 South St. Francis Dr.
Santa Fe, NM 87505

Form C-102 Revised August 1, 2011 Submit one copy to appropriate District Office

■ AMENDED REPORT

County LEA

WELL LOCATION AND ACREAGE DEDICATION PLAT

¹ API Number	•	² Pool Code 98288	D; UPR WOLFCAMP		
⁴ Property Code			operty Name FED COM		⁶ Well Number 802H
⁷ OGRID No. 373910			perator Name PUNTAIN ENERGY LLC		⁹ Elevation 3053.4'

¹⁰ Surface Location

North/South line

NORTH

Feet from the

1306

East/West line

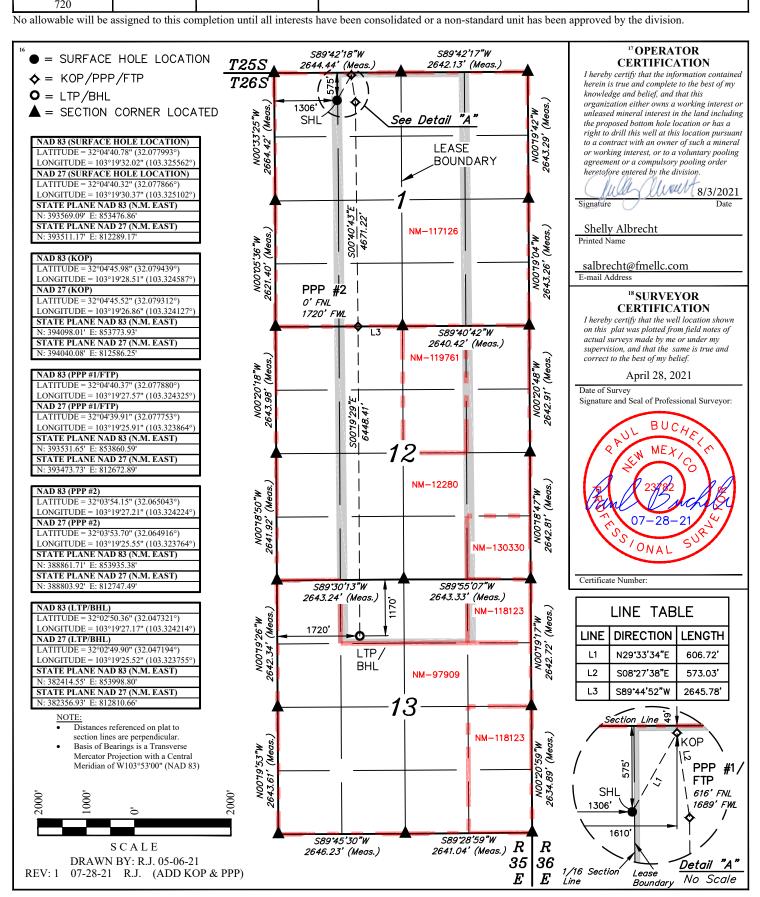
WEST

Feet from the

Lot Idn

Township 26S

	_	_								
•	"Bottom Hole Location If Different From Surface									
	UL or lot no. C	Section 13	Township 26S	Range 35E	Lot Idn	Feet from the 1170	North/South line NORTH	Feet from the 1720	East/West line WEST	County LEA
	12 Dedicated Acre	es 1	³ Joint or Infill	14 Conse	olidation Code	15 Order No.	•		•	<u> </u>



<u>District I</u> 1625 N. French Dr., Hobbs, NM 88240 Phone: (575) 393-6161 Fax: (575) 393-0720 <u>District II</u> 811 S. First St., Artesia, NM 88210 Phone: (575) 748-1283 Fax: (575) 748-9720

District III
1000 Rio Brazos Road, Aztec, NM 87410
Phone: (505) 334-6178 Fax: (505) 334-6170

District IV 1220 S. St. Francis Dr., Santa Fe, NM 87505 Phone: (505) 476-3460 Fax: (505) 476-3462

State of New Mexico Energy, Minerals & Natural Resources Department **OIL CONSERVATION DIVISION** 1220 South St. Francis Dr. Santa Fe, NM 87505

Form C-102 Revised August 1, 2011 Submit one copy to appropriate District Office

☐ AMENDED REPORT

WELL LOCATION AND ACREAGE DEDICATION PLAT

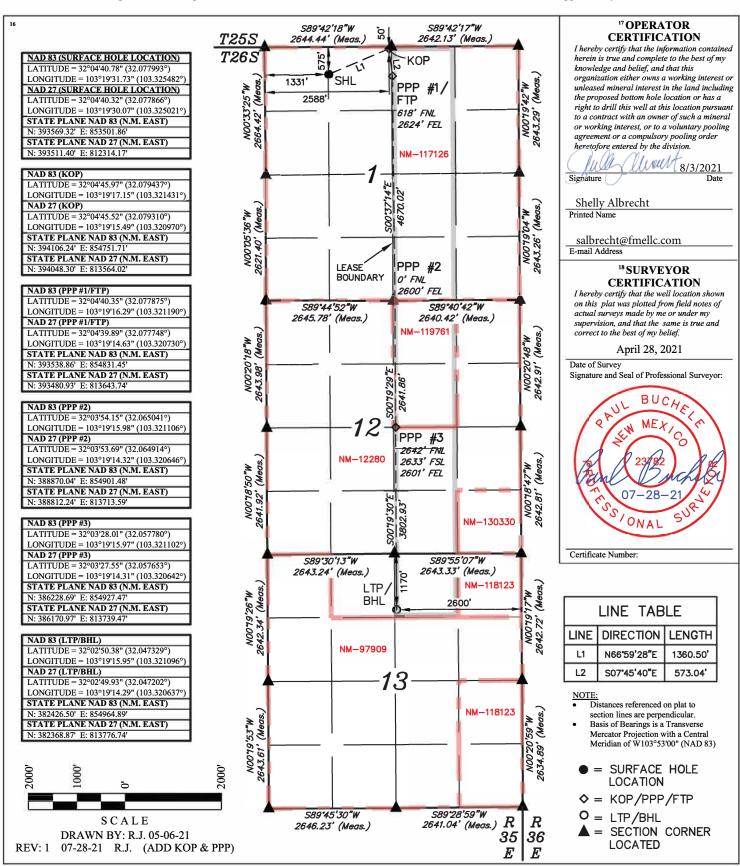
¹ API Number		² Pool Code	³ Pool Name	::	
J.,		98288	WC-025 G-09 S253536D; UPR WOLFCAMP		
4 Property Code		5 P	6 Well Number		
		PF	803H		
7 OGRID No.		8 OI	⁹ Elevation		
373910		FRANKLIN MO	UNTAIN ENERGY LLC	3052.7'	

¹⁰ Surface Location

UL or lot no. C	Section 1	Township 26S	Range 35E	Lot Idn	Feet from the 575	North/South line NORTH	Feet from the 1331	East/West line WEST	County LEA
"Bottom Hole Location If Different From Surface									

UL or lot no. B	Sect 1.	3	Township 26S	Range 35E	Lot Idn	Feet from the 1170	North/South line NORTH	Feet from the 2600	East/West line EAST	County LEA
12 Dedicated Acre 720	es	13 Jo	oint or Infill	14 Conso	lidation Code	15 Order No.				,

No allowable will be assigned to this completion until all interests have been consolidated or a non-standard unit has been approved by the division.



<u>District I</u> 1625 N. French Dr., Hobbs, NM 88240 Phone: (575) 393-6161 Fax: (575) 393-0720 District II 811 S. First St., Artesia, NM 88210

Phone: (575) 748-1283 Fax: (575) 748-9720

1000 Rio Brazos Road, Aztec, NM 87410 Phone: (505) 334-6178 Fax: (505) 334-6170 District IV 1220 S. St. Francis Dr., Santa Fe, NM 87505 Phone: (505) 476-3460 Fax: (505) 476-3462

ownsh 26S

UL or lot no.

Α

State of New Mexico Energy, Minerals & Natural Resources Department OIL CONSERVATION DIVISION 1220 South St. Francis Dr. Santa Fe, NM 87505

Form C-102 Revised August 1, 2011 Submit one copy to appropriate District Office

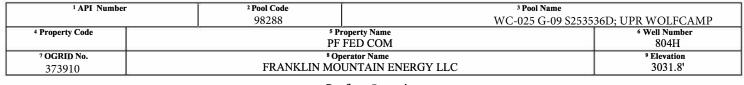
East/West line EAST

Feet from the 1112

☐ AMENDED REPORT

County LEA

WELL LOCATION AND ACREAGE DEDICATION PLAT



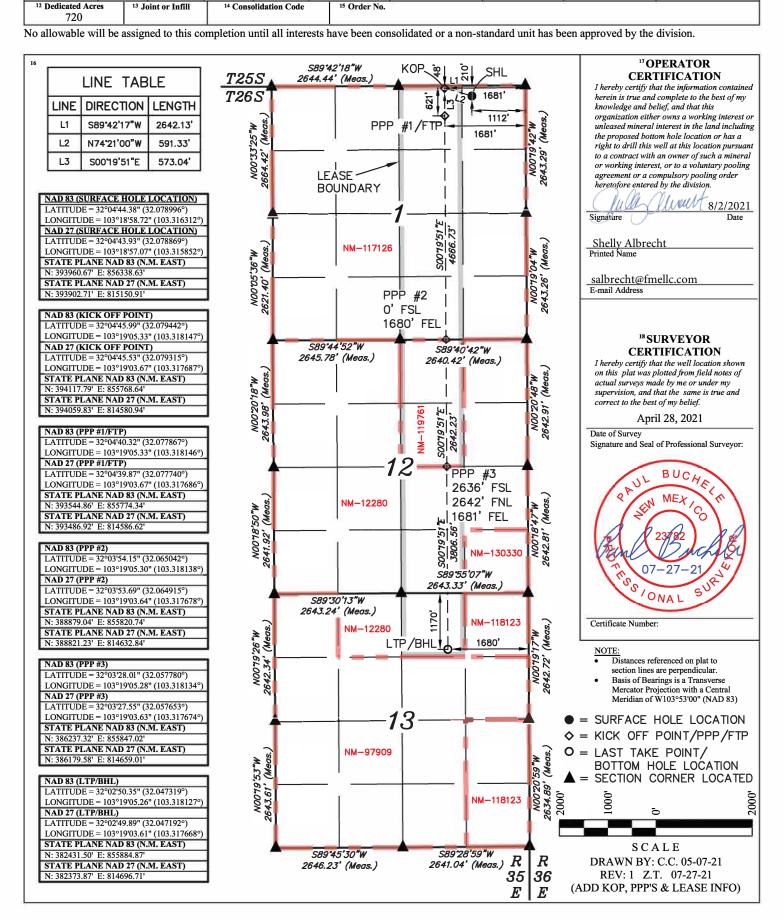
¹⁰ Surface Location

210

Lot Idn

"Bottom Hole Location If Different From Surface									
UL or lot no.	Section	Township	Range	Lot Idn	Feet from the	North/South line	Feet from the	East/West line	County
B	13	26S	35E		1170	NORTH	1680	EAST	LEA

NORTH



<u>District I</u> 1625 N. French Dr., Hobbs, NM 88240 Phone: (575) 393-6161 Fax: (575) 393-0720 District II

District IV 1220 S. St. Francis Dr., Santa Fe, NM 87505 Phone: (505) 476-3460 Fax: (505) 476-3462 State of New Mexico
Energy, Minerals & Natural Resources Department
OIL CONSERVATION DIVISION
1220 South St. Francis Dr.
Santa Fe, NM 87505

Form C-102 Revised August 1, 2011 Submit one copy to appropriate District Office


X AMENDED REPORT

WELL LOCATION AND ACREAGE DEDICATION PLAT

¹ API Number	r	² Pool Code	³ Pool Name	
30-025-4986	50	98288	WC-025 G-09 S253536I	O; UPR WOLFCAMP
4 Property Code		5 Pr	6 Well Number	
332687		PAUL FO	805H	
7 OGRID No.		8 OJ	perator Name	9 Elevation
373910		FRANKLIN MC	OUNTAIN ENERGY LLC	3031.8'

¹⁰ Surface Location

	7.1		200	221		210	HORITI	1007	LI ISI	EER
-	"Bottom Hole Location If Different From Surface									
	UL or lot no. Section Township Range Lot Idn Feet from the North/South line Feet from the P 12 26S 35E 150 SOUTH 960 EAST LEA									1



<u>District I</u> 1625 N. French Dr., Hobbs, NM 88240 Phone: (575) 393-6161 Fax: (575) 393-0720

District II

Strict II

Phone: (575) 748-1283 Fax: (575) 748-9720 District III 1000 Rio Brazos Road, Aztec, NM 87410 Phone: (505) 334-6178 Fax: (505) 334-6170

District IV 1220 S. St. Francis Dr., Santa Fe, NM 87505 Phone: (505) 476-3460 Fax: (505) 476-3462

State of New Mexico Energy, Minerals & Natural Resources Department OIL CONSERVATION DIVISION 1220 South St. Francis Dr. Santa Fe, NM 87505

Form C-102 Revised August 1, 2011 Submit one copy to appropriate District Office

☐ AMENDED REPORT

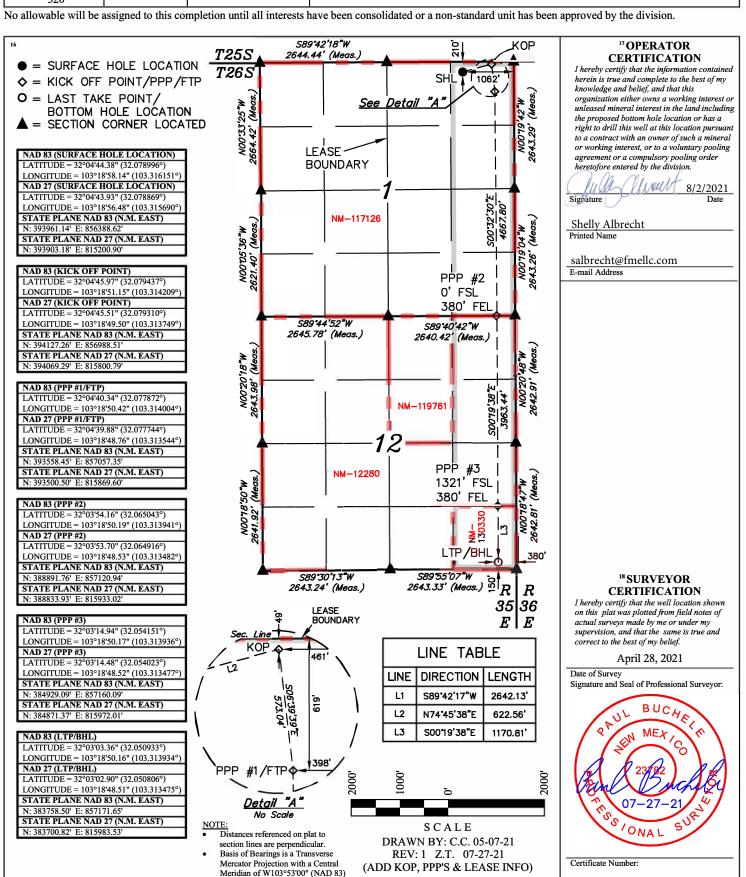
WELL LOCATION AND ACREAGE DEDICATION PLAT

¹ API Number	•	² Pool Code	³ Pool Name		
		98288	WC-025 G-09 S253536D; UPR WOLFCA		
4 Property Code		5 P	6 Well Number		
	2:	PF	806Н		
7 OGRID No.		8 OI	perator Name	⁹ Elevation	
373910		FRANKLIN MO	3031.4'		

¹⁰ Surface Location

UL or lot no. A	Section 1	Township 26S	Range 35E	Lot Idn	Feet from the 210	North/South line NORTH	Feet from the 1062	East/West line EAST	County LEA
"Bottom Hole Location If Different From Surface									

UL or lot no. P	Sect 1	ion 2	Township 26S	Range 35E	Lot Idn	Feet from the 150	North/South line SOUTH	Feet from the 380	East/West line EAST	County LEA
12 Dedicated Acre 320	es	¹³ Jo	oint or Infill	14 Conso	olidation Code	¹⁵ Order No.		_		



DATE IN SUSPENSE ENGINEER LOGGED IN TYPE APP NO.

ABOVE THIS LINE FOR DIVISION USE ONLY

NEW MEXICO OIL CONSERVATION DIVISION

- Engineering Bureau -1220 South St. Francis Drive, Santa Fe, NM 87505



1220 South Sti Francis Brive, Sunta Fe, 1411 07303

ADMINISTRATIVE APPLICATION CHECKLIST

THIS CHECKLIST IS MANDATORY FOR ALL ADMINISTRATIVE APPLICATIONS FOR EXCEPTIONS TO DIVISION RULES AND REGULATIONS WHICH REQUIRE PROCESSING AT THE DIVISION LEVEL IN SANTA FE **Application Acronyms:** [NSL-Non-Standard Location] [NSP-Non-Standard Proration Unit] [SD-Simultaneous Dedication] [DHC-Downhole Commingling] [CTB-Lease Commingling] [PLC-Pool/Lease Commingling] [PC-Pool Commingling] [OLS - Off-Lease Storage] [OLM-Off-Lease Measurement] [WFX-Waterflood Expansion] [PMX-Pressure Maintenance Expansion] [SWD-Salt Water Disposal] [IPI-Injection Pressure Increase] [EOR-Qualified Enhanced Oil Recovery Certification] [PPR-Positive Production Response] [1] **TYPE OF APPLICATION** - Check Those Which Apply for [A] [A]Location - Spacing Unit - Simultaneous Dedication ☐ NSL ☐ NSP ☐ SD Check One Only for [B] or [C] [B]Commingling - Storage - Measurement \square DHC \boxtimes CTB \square PLC \square PC \square OLS \square OLM Injection - Disposal - Pressure Increase - Enhanced Oil Recovery [C] □ WFX □ PMX □ SWD □ IPI □ EOR □ PPR [D] Other: Specify [2] **NOTIFICATION REQUIRED TO:** - Check Those Which Apply, or \square Does Not Apply Working, Royalty or Overriding Royalty Interest Owners [A][B]Offset Operators, Leaseholders or Surface Owner Application is One Which Requires Published Legal Notice [C]

[3] SUBMIT ACCURATE AND COMPLETE INFORMATION REQUIRED TO PROCESS THE TYPE OF APPLICATION INDICATED ABOVE.

Waivers are Attached

Notification and/or Concurrent Approval by BLM or SLO U.S. Bureau of Land Management - Commissioner of Public Lands, State Land Office

For all of the above, Proof of Notification or Publication is Attached, and/or,

[4] **CERTIFICATION:** I hereby certify that the information submitted with this application for administrative approval is **accurate** and **complete** to the best of my knowledge. I also understand that **no action** will be taken on this application until the required information and notifications are submitted to the Division.

Note: Statement must be completed by an individual with managerial and/or supervisory capacity.

Rachael Overbey	nochael verbe	Director Ops Planning and Regulatory 6/27/2	022
Print or Type Name	Signature	Title roverbey@fmellc.com	Date
		e-mail Address	

[D]

[E]

[F]

From: McClure, Dean, EMNRD on behalf of Engineer, OCD, EMNRD

To: Rachael Overbey

Cc: McClure, Dean, EMNRD; Kautz, Paul, EMNRD; Wrinkle, Justin, EMNRD; Powell, Brandon, EMNRD; lisa@rwbyram.com; Paradis,

Kyle O; Walls, Christopher

Subject:Approved Administrative Order PLC-775-ADate:Wednesday, November 23, 2022 2:23:41 PM

Attachments: PLC775A Order.pdf

NMOCD has issued Administrative Order PLC-775-A which authorizes Franklin Mountain Energy, LLC (373910) to surface commingle or off-lease measure, as applicable, the following wells:

Well API	Well Name	UL or Q/Q	S-T-R	Pool Code
30-025-48102	Judge Baylor Federal Com	W/2 W/2	1-26S-35E	97088
30-023-40102	#601H	W/2 W/2	12-26S-35E	97000
30-025-49852	PF Federal Com #501H	W/2 W/2	1-26S-35E	97088
30-023-49032	FF Federal Colli #301H	W/2 W/2	12-26S-35E	97000
20.025.49102	Judge Baylor Federal Com	W/2 W/2	1-26S-35E	00220
30-025-48103	# 701H	W/2 W/2	12-26S-35E	98228
30-025-49856	PF Federal Com #801H	W/2 W/2	1-26S-35E	98228
30-023-49030	rr rederal Colli #801H	W/2 W/2	12-26S-35E	90220
		E/2 W/2	1-26S-35E	
30-025-48100	Bus Driver Federal Com #602H	E/2 W/2	12-26S-35E	97088
		NE/4 NW/4	13-26S-35E	
		E/2 W/2	1-26S-35E	
30-025-49853	PF Federal Com #502H	E/2 W/2	12-26S-35E	97088
		NE/4 NW/4	13-26S-35E	
		E/2 W/2, W/2 E/2	1-26S-35E	
30-025-48101	Bus Driver Federal Com #702H	E/2 W/2, W/2 E/2	12-26S-35E	98228
		ВС	13-26S-35E	
		E/2 W/2, W/2 E/2	1-26S-35E	
30-025-48105	Kaston Federal Com #703H	E/2 W/2, W/2 E/2	12-26S-35E	98228
		ВС	13-26S-35E	
		E/2 W/2, W/2 E/2	1-26S-35E	
30-025-49858	PF Federal Com #803H	E/2 W/2, W/2 E/2	12-26S-35E	98228
		ВС	13-26S-35E	
		E/2 W/2	1-26S-35E	
30-025-49857	PF Federal Com #802H	E/2 W/2	12-26S-35E	98228
		NE/4 NW/4	13-26S-35E	
		W/2 E/2	1-26S-35E	
30-025-49859	PF Federal Com #804H	W/2 E/2	12-26S-35E	98228
		NW/4 NE/4	13-26S-35E	
		W/2 E/2	1-26S-35E	
30-025-48104	Kaston Federal Com #603H	W/2 E/2	12-26S-35E	97088
		NW/4 NE/4	13-26S-35E	
		W/2 E/2	1-26S-35E	
30-025-49854	PF Federal Com #503H	W/2 E/2	12-26S-35E	97088
		NW/4 NE/4	13-26S-35E	
	LHS Wildcat Federal Com	E/2 E/2	1-26S-35E	
30-025-48106	#604H	E/2 E/2	12-26S-35E	97088
		E/2 E/2	1-26S-35E	0=000
30-025-49855	PF Federal Com #504H	E/2 E/2	12-26S-35E	97088
		E/2 E/2	1-26S-35E	
30-025-49975	PF Federal Com #104H	E/2 E/2	12-26S-35E	97088
	LHS Wildcat Federal Com	E/2 E/2	1-26S-35E	
30-025-48107	#705H	E/2 E/2	12-26S-35E	98228
		1	12 200 0011	

30-025-49861 PF Federal Com #806H	E/2 E/2	1-26S-35E	98228	
	11 Teucrai Com #00011	E/2 E/2	12-26S-35E	70220
30-025-49860	Paul Foster Federal Com #805H	E/2 E/2	1-26S-35E	98228
30-025-49800	raul Foster Federal Colli #805ff	E/2 E/2	12-26S-35E	90220

The administrative order is attached to this email and can also be found online at OCD Imaging.

Please review the content of the order to ensure you are familiar with the authorities granted and any conditions of approval. If you have any questions regarding this matter, please contact me.

Dean McClure
Petroleum Engineer, Oil Conservation Division
New Mexico Energy, Minerals and Natural Resources Department
(505) 469-8211

From: Rachael Overbey
To: McClure, Dean, EMNRD

Subject: [EXTERNAL] Franklin Mountain Energy, LLC: U1QD4-220708-C-107B

Date: Wednesday, November 23, 2022 1:00:27 PM

Attachments: <u>image001.png</u>

CAUTION: This email originated outside of our organization. Exercise caution prior to clicking on links or opening attachments.

Mr. McClure,

Thank you for your time on the phone this afternoon. Per our chat, please drop these 3 wells from the above captioned C-107B application:

Well_Name	Pad_Name	API_10_Digit
PF Fed Com 101H	PFMH #1	3002549849
PF Fed Com 102H	PFMH #1	3002549850
PF Fed Com 103H	PFMH #2	3002549851

Thank you for your guidance as we work through this process, appreciated!

Rachael Overbey

Director - Operations Planning & Regulatory **Franklin Mountain Energy LLC** 44 Cook Street, Suite 1000 Denver, CO 80206

Main: 720.414.7868 Mobile: 303.570.4057 roverbev@fmellc.com

FRANKLIN MOUNTAIN ENERGY

Well_Name	Pad_Name	API_10_Digit
LHS Wildcat Fed Com 604H	PF East	3002548106
LHS Wildcat Fed Com 705H	PF East	3002548107
Bus Driver Fed Com 602H	PF Mid	3002548100
Bus Driver Fed Com 702H	PF Mid	3002548101
Kaston Fed Com 603H	PF Mid	3002548104
Kaston Fed Com 703H	PF Mid	3002548105
Judge Baylor Fed Com 601H	PF West	3002548102
Judge Baylor Fed Com 701H	PF West	3002548103
PF Fed Com 101H	PFMH #1	3002549849
PF Fed Com 102H	PFMH #1	3002549850
PF Fed Com 501H	PFMH #1	3002549852
PF Fed Com 502H	PFMH #1	3002549852
PF Fed Com 801H	PFMH #1	3002549856
PF Fed Com 802H	PFMH #1	3002549857
PF Fed Com 803H	PFMH #1	3002549858
PF Fed Com 103H	PFMH #2	3002549851
PF Fed Com 104H	PFMH #2	3002549975
PF Fed Com 503H	PFMH #2	3002549854
PF Fed Com 504H	PFMH #2	3002549855
PF Fed Com 804H	PFMH #2	3002549859
PF Fed Com 805H	PFMH #2	3002549860
PF Fed Com 806H	PFMH #2	3002549861

STATE OF NEW MEXICO ENERGY, MINERALS AND NATURAL RESOURCES DEPARTMENT OIL CONSERVATION DIVISION

APPLICATION FOR SURFACE COMMINGLING SUBMITTED BY FRANKLIN MOUNTAIN ENERGY, LLC ORDER NO. PLC-775-A

ORDER

The Director of the New Mexico Oil Conservation Division ("OCD"), having considered the application and the recommendation of the OCD Engineering Bureau, issues the following Order.

FINDINGS OF FACT

- 1. Franklin Mountain Energy, LLC ("Applicant") submitted a complete application to surface commingle the oil and gas production from the pools, leases, and wells identified in Exhibit A ("Application").
- 2. Applicant proposed a method to allocate the oil and gas production to the pools, leases, and wells to be commingled.
- 3. To the extent that ownership is identical, Applicant submitted a certification by a licensed attorney or qualified petroleum landman that the ownership in the pools, leases, and wells to be commingled is identical as defined in 19.15.12.7.B. NMAC.
- 4. To the extent that ownership is diverse, Applicant provided notice of the Application to all persons owning an interest in the oil and gas production to be commingled, including the owners of royalty and overriding royalty interests, regardless of whether they have a right or option to take their interests in kind, and those persons either submitted a written waiver or did not file an objection to the Application.
- 5. Applicant provided notice of the Application to the Bureau of Land Management ("BLM") or New Mexico State Land Office ("NMSLO"), as applicable.
- 6. Applicant certified the commingling of oil and gas production from the pools, leases, and wells will not in reasonable probability reduce the value of the oil and gas production to less than if it had remained segregated.
- 7. Applicant in the notice for the Application stated that it sought authorization to prospectively include additional pools, leases, and wells in accordance with 19.15.12.10.C.(4)(g) NMAC.
- 8. Applicant stated that it sought authorization to surface commingle and off-lease measure, as applicable, oil and gas production from wells which have not yet been approved to be drilled, but will produce from a pool and lease identified in Exhibit A.
- 9. Applicant submitted or intends to submit one or more proposed communitization agreement(s) ("Proposed Agreement(s)") to the BLM or NMSLO, as applicable, identifying

Order No. PLC-775-A Page 1 of 4

the acreage of each lease to be consolidated into a single pooled area ("Pooled Area"), as described in Exhibit B.

CONCLUSIONS OF LAW

- 10. OCD has jurisdiction to issue this Order pursuant to the Oil and Gas Act, NMSA 1978, §§ 70-2-6, 70-2-11, 70-2-12, 70-2-16, and 70-2-17, 19.15.12. NMAC, and 19.15.23. NMAC.
- 11. Applicant satisfied the notice requirements for the Application in accordance with 19.15.12.10.A.(2) NMAC, 19.15.12.10.C.(4)(c) NMAC, and 19.15.12.10.C.(4)(e) NMAC, as applicable.
- 12. Applicant satisfied the notice requirements for the Application in accordance with 19.15.23.9.A.(5) NMAC and 19.15.23.9.A.(6) NMAC, as applicable.
- 13. Applicant's proposed method of allocation, as modified herein, complies with 19.15.12.10.B.(1) NMAC or 19.15.12.10.C.(1) NMAC, as applicable.
- 14. Commingling of oil and gas production from state, federal, or tribal leases shall not commence until approved by the BLM or NMSLO, as applicable, in accordance with 19.15.12.10.B.(3) NMAC and 19.15.12.10.C.(4)(h) NMAC.
- 15. Applicant satisfied the notice requirements for the subsequent addition of pools, leases, and wells in the notice for the Application, in accordance with 19.15.12.10.C.(4)(g) NMAC. Subsequent additions of pools, leases, and wells within Applicant's defined parameters, as modified herein, will not, in reasonable probability, reduce the commingled production's value or otherwise adversely affect the interest owners in the production to be added.
- 16. By granting the Application with the conditions specified below, this Order prevents waste and protects correlative rights, public health, and the environment.

ORDER

1. Applicant is authorized to surface commingle oil and gas production from the pools, leases, and wells identified in Exhibit A.

Applicant is authorized to store and measure oil and gas production off-lease from the pools, leases, and wells identified in Exhibit A at a central tank battery or gas title transfer meter described in Exhibit A.

Applicant is authorized to surface commingle oil and gas production from wells not included in Exhibit A but that produce from a pool and lease identified in Exhibit A.

Applicant is authorized to store and measure oil and gas production off-lease from wells not included in Exhibit A but that produce from a pool and lease identified in Exhibit A at a central tank battery or gas title transfer meter described in Exhibit A.

2. This Order supersedes Order PLC-775.

Order No. PLC-775-A Page 2 of 4

3. For each Pooled Area described in Exhibit B, Applicant shall submit a Proposed Agreement to the BLM or NMSLO, as applicable, prior to commencing oil and gas production. If Applicant fails to submit the Proposed Agreement, this Order shall terminate on the following day.

No later than sixty (60) days after the BLM or NMSLO approves or denies a Proposed Agreement, Applicant shall submit a Form C-103 to OCD with a copy of the decision and a description of the approved lands, as applicable. If Applicant withdraws or the BLM or NMSLO denies a Proposed Agreement, this Order shall terminate on the date of such action, and Applicant shall cease commingling the production from the Pooled Area. If the BLM or NMSLO approves but modifies the Proposed Agreement(s), Applicant shall comply with the approved Agreement(s), and no later than sixty (60) days after such decision, Applicant shall submit a new surface commingling application to OCD to conform this Order with the approved Agreement(s). If Applicant fails to submit the new surface commingling application or OCD denies the new surface commingling application, this Order shall terminate on the date of such action.

Applicant shall allocate the oil and gas production to each lease within a Pooled Area in proportion to the acreage that each lease bears to the entire acreage of the Pooled Area described in Exhibit B until the Proposed Agreement which includes the Pooled Area is approved. After the Proposed Agreement is approved, the oil and gas production from the Pooled Area shall be allocated as required by the BLM's or NMSLO's, as applicable, approval of the Agreement, including any production that had been allocated previously in accordance with this Order.

- 4. The allocation of oil and gas production to wells not included in Exhibit A but that produce from a pool and lease identified in Exhibit A shall be determined in the same manner as to wells identified in Exhibit A that produce from that pool and lease, provided that if more than one allocation method is being used or if there are no wells identified in Exhibit A that produce from the pool and lease, then allocation of oil and gas production to each well not included in Exhibit A shall be determined by OCD prior to commingling production from it with the production from another well.
- 5. The oil and gas production for each well identified in Exhibit A shall be separated and metered prior to commingling it with production from another well.
- 6. Applicant shall measure and market the commingled oil at a central tank battery described in Exhibit A in accordance with this Order and 19.15.18.15. NMAC or 19.15.23.8. NMAC.
- 7. Applicant shall measure and market the commingled gas at a well pad, central delivery point, central tank battery, or gas title transfer meter described in Exhibit A in accordance with this Order and 19.15.19.9. NMAC, provided however that if the gas is vented or flared, and regardless of the reason or authorization pursuant to 19.15.28.8.B. NMAC for such venting or flaring, Applicant shall measure or estimate the gas in accordance with 19.15.28.8.E. NMAC.

Order No. PLC-775-A

- 8. Applicant shall calibrate the meters used to measure or allocate oil and gas production in accordance with 19.15.12.10.C.(2) NMAC.
- 9. If the commingling of oil and gas production from any pool, lease, or well reduces the value of the commingled oil and gas production to less than if it had remained segregated, no later than sixty (60) days after the decrease in value has occurred Applicant shall submit a new surface commingling application to OCD to amend this Order to remove the pool, lease, or well whose oil and gas production caused the decrease in value. If Applicant fails to submit a new application, this Order shall terminate on the following day, and if OCD denies the application, this Order shall terminate on the date of such action.
- 10. Applicant may submit an application to amend this Order to add pools, leases, and subsequently drilled wells with spacing units adjacent to or within the tracts commingled by this Order by submitting a Form C-107-B in accordance with 19.15.12.10.C.(4)(g) NMAC, provided the pools, leases, and subsequently drilled wells are within the identified parameters included in the Application.
- 11. If a well is not included in Exhibit A but produces from a pool and lease identified in Exhibit A, then Applicant shall submit Forms C-102 and C-103 to the OCD Engineering Bureau after the well has been approved to be drilled and prior to off-lease measuring or commingling oil or gas production from it with the production from another well. The Form C-103 shall reference this Order and identify the well, proposed method to determine the allocation of oil and gas production to it, and the location(s) that commingling of its production will occur.
- 12. Applicant shall not commence commingling oil or gas production from state, federal, or tribal leases until approved by the BLM or NMSLO, as applicable.
- 13. If OCD determines that Applicant has failed to comply with any provision of this Order, OCD may take any action authorized by the Oil and Gas Act or the New Mexico Administrative Code (NMAC).
- 14. OCD retains jurisdiction of this matter and reserves the right to modify or revoke this Order as it deems necessary.

STATE OF NEW MEXICO OIL CONSERVATION DIVISION

DATE: 11/23/2022

ADRIENNE E. SANDOVAL

DIRECTOR

Order No. PLC-775-A Page 4 of 4

State of New Mexico Energy, Minerals and Natural Resources Department

Exhibit A

Order: PLC-775-A

Operator: Franklin Mountain Energy, LLC (373910)

Central Tank Battery: Paul Foster Central Tank Battery

Central Tank Battery Location: Unit N, Section 36, Township 25 South, Range 35 East Gas Title Transfer Meter Location: Unit N, Section 36, Township 25 South, Range 35 East

Pools

Pool Name	Pool Code
WC-025 G-08 S253534O; BONE SPRING	97088
WC-025 G-09 S253536D; UPR WOLFCAMP	98228

Leases as defined in 19.15.12.7(C) NMAC

Leases as defined in 19.15 Lease	UL or Q/Q	S-T-R
NMNM 117126	All	1-26S-35E
	ACDEFHIJ	12-26S-35E
NMNM 012280	KLMNO	12-20S-35E
	ВС	13-26S-35E
NMNM 119764	W/2 NE/4	12-26S-35E
NMNM 130330	SE/4 SE/4	12-26S-35E
CA Wolfcamp NMNM 105738334	E/2 E/2	1-26S-35E
CA Wollcamp NiviNivi 105/56554	E/2 E/2	12-26S-35E
CA Bone Spring NMNM 105738336	E/2 E/2	1-26S-35E
CA Bone Spring Invitation 103/36330	E/2 E/2	12-26S-35E
CA Wolfcamp NMNM 105738335	W/2 W/2	1-26S-35E
CA woncamp Nivinivi 103/36333	W/2 W/2	12-26S-35E
CA Bone Spring NMNM 105738337	W/2 W/2	1-26S-35E
CA done spring invitate 105/3055/	W/2 W/2	12-26S-35E

Wells

Well API	Well Name	UL or Q/Q	S-T-R	Pool
30-025-48102	Judge Baylor Federal Com #601H	W/2 W/2	1-26S-35E	97088
30-023-46102	Judge Daylor Federal Colli #00111	W/2 W/2	12-26S-35E	97000
30-025-49852	PF Federal Com #501H	W/2 W/2	1-26S-35E	97088
30-023-47032	11 regeral Com #30111	W/2 W/2	12-26S-35E	9/088
30-025-48103	Judge Baylor Federal Com #701H	W/2 W/2	1-26S-35E	98228
30-023-46103	Judge Daylor Federal Colli #701H	W/2 W/2	12-26S-35E	70220
30-025-49856	PF Federal Com #801H	W/2 W/2	1-26S-35E	98228
30-023-47030	FF Federal Colli #801H	W/2 W/2	12-26S-35E	70220
		E/2 W/2	1-26S-35E	
30-025-48100	Bus Driver Federal Com #602H	E/2 W/2	12-26S-35E	97088
		NE/4 NW/4	13-26S-35E	

		E/2 W/2	1-26S-35E	
30-025-49853	PF Federal Com #502H	E/2 W/2	12-26S-35E	97088
		NE/4 NW/4	13-26S-35E	
		E/2 W/2, W/2 E/2	1-26S-35E	
30-025-48101	Bus Driver Federal Com #702H	E/2 W/2, W/2 E/2	12-26S-35E	98228
		ВС	13-26S-35E	
		E/2 W/2, W/2 E/2	1-26S-35E	
30-025-48105	Kaston Federal Com #703H	E/2 W/2, W/2 E/2	12-26S-35E	98228
		ВС	13-26S-35E	
		E/2 W/2, W/2 E/2	1-26S-35E	
30-025-49858	PF Federal Com #803H	E/2 W/2, W/2 E/2	12-26S-35E	98228
		ВС	13-26S-35E	
		E/2 W/2	1-26S-35E	
30-025-49857	PF Federal Com #802H	E/2 W/2	12-26S-35E	98228
		NE/4 NW/4	13-26S-35E	
		W/2 E/2	1-26S-35E	
30-025-49859	PF Federal Com #804H	W/2 E/2	12-26S-35E	98228
		NW/4 NE/4	13-26S-35E	
		W/2 E/2	1-26S-35E	
30-025-48104	Kaston Federal Com #603H	W/2 E/2	12-26S-35E	97088
		NW/4 NE/4	13-26S-35E	
		W/2 E/2	1-26S-35E	
30-025-49854	PF Federal Com #503H	W/2 E/2	12-26S-35E	97088
		NW/4 NE/4	13-26S-35E	
30-025-48106	LHS Wildcat Federal Com #604H	E/2 E/2	1-26S-35E	97088
30-023-46100	LIIS Whiteat Federal Com #00411	E/2 E/2	12-26S-35E	7/000
30-025-49855	PF Federal Com #504H	E/2 E/2	1-26S-35E	97088
30-023-47033	1 F Federal Colli #30411	E/2 E/2	12-26S-35E	7/000
30-025-49975	PF Federal Com #104H	E/2 E/2	1-26S-35E	97088
30-043-43373	PF Federal Com #104H	E/2 E/2	12-26S-35E	77000
30-025-48107	LHS Wildcat Federal Com #705H	E/2 E/2	1-26S-35E	98228
30-025-4810/	LIIS WHICAL PEUCLAL COIII #/05H	E/2 E/2	12-26S-35E	70440
30-025-49861	PF Federal Com #806H	E/2 E/2	1-26S-35E	98228
50-025-47001	11 Tuciai Cuii #00011	E/2 E/2	12-26S-35E	70220
30_025_40860	Paul Foster Federal Com #805H	E/2 E/2	1-26S-35E	98228
30-025-49860		E/2 E/2	12-26S-35E	70440

State of New Mexico Energy, Minerals and Natural Resources Department

Exhibit B

Order: PLC-775-A

Operator: Franklin Mountain Energy, LLC (373910)

	Pooled Areas			
Pooled Area	UL or Q/Q	S-T-R	Acres	Pooled Area ID
	E/2 W/2	1-26S-35E		
CA Bone Spring NMNM 143227	E/2 W/2	12-26S-35E	360	\mathbf{A}
	NE/4 NW/4	13-26S-35E		
	E/2 W/2, W/2 E/2	1-26S-35E		
CA Wolfcamp NMNM 143228	E/2 W/2, W/2 E/2	12-26S-35E	720	В
•	ВС	13-26S-35E		
	W/2 E/2	1-26S-35E		
CA Bone Spring NMNM 105770727	W/2 E/2	12-26S-35E	360	\mathbf{C}
	NW/4 NE/4	13-26S-35E		

Leases Comprising Pooled Areas

Lease	UL or Q/Q	S-T-R	Acres	Pooled Area ID
NMNM 117126	E/2 W/2	1-26S-35E	160	A
NMNM 012280	E/2 W/2	12-26S-35E	200	A
INIVIINIVI U1228U	NE/4 NW/4	13-26S-35E	200	A
NMNM 117126	E/2 W/2, W/2 E/2	1-26S-35E	320	В
NMNM 012280	CFJKNO	12-26S-35E	320	В
NWINWI 012280	ВС	13-26S-35E	320	ь
NMNM 119761	W/2 NE/4	12-26S-35E	80	В
NMNM 117126	W/2 E/2	1-26S-35E	160	C
NMNM 012280	W/2 SE/4	12-26S-35E	120	C
INIVIINIVI U1228U	NW/4 NE/4	13-26S-35E	120	
NMNM 119761	W/2 NE/4	12-26S-35E	80	C

District I
1625 N. French Dr., Hobbs, NM 88240
Phone: (575) 393-6161 Fax: (575) 393-0720

District II 811 S. First St., Artesia, NM 88210 Phone:(575) 748-1283 Fax:(575) 748-9720

District III 1000 Rio Brazos Rd., Aztec, NM 87410 Phone:(505) 334-6178 Fax:(505) 334-6170

1220 S. St Francis Dr., Santa Fe, NM 87505 Phone:(505) 476-3470 Fax:(505) 476-3462

State of New Mexico Energy, Minerals and Natural Resources Oil Conservation Division 1220 S. St Francis Dr. **Santa Fe, NM 87505**

CONDITIONS

Action 123813

CONDITIONS

Operator:	OGRID:
Franklin Mountain Energy LLC	373910
44 Cook Street	Action Number:
Denver, CO 80206	123813
	Action Type:
	[C-107] Surface Commingle or Off-Lease (C-107B)

CONDITIONS

Cre	ated By	Condition	Condition Date
dr	ncclure	Please review the content of the order to ensure you are familiar with the authorities granted and any conditions of approval. If you have any questions regarding this matter, please contact me.	11/23/2022