eiv ld by O.CD: 5832/2	022 5:08:49 PM	NSL - 8464		Pag Revised March 23, 2017
RECEIVED:	REVIEWER:	TYPE:		L2230738572
	- Geolog	CO OIL CONSERVATION ical & Engineering Bure rancis Drive, Santa Fe,	N DIVISION eau –	STOP NEW MEETS
	CHECKLIST IS MANDATORY FOR A REGULATIONS WHICH F WELL NAME (RATIVE APPLICATION C ALL ADMINISTRATIVE APPLICATIONS I REQUIRE PROCESSING AT THE DIVISION CHANGE IN PROGRESS AT TI	FOR EXCEPTIONS TO D ON LEVEL IN SANTA FE ME OF APPLICATA	ION SUBMITTAL
Applicant: <u>^{EOG Re}</u> Vell Name: ^{Stark :}			API: 30-01	Number: 7377 5-48307
Pool: Purple Sage; Wol				ode: 98220
A. Location B. Check of [1] Com [II] Inje	one only for [1] or [11] nmingling – Storage – N DHC CTB I	Itaneous Dedication PROJECT AREA) NSP(PROR. Measurement PLC PC OLS sure Increase - Enhance	□olm	FOR OCD ONLY
A. Offse B. Roya C. Appli D. Notifi E. Notifi F. Surfa G. For a	cation requires publish cation and/or concur cation and/or concur ce owner	olders owners, revenue owners ned notice rent approval by SLO	tion is attache	Notice Complete Application Content Complete
administrative understand the	e approval is accurate	the information submitter and complete to the beaken on this application ivision.	est of my know	ledge. I also
N	ote: Statement must be comp	leted by an individual with mana	gerial and/or superv	isory capacity.
		1.	1/2/2022	
Jordan Kessler			ate	
Print or Type Name				

432 488 6108 Phone Number

e-mail Address

jordan_kessler@eogresources.com

Jordan Kessler

Signature

Digitally signed by Jordan Kessler Date: 2022.11.02 16:48:20 -06'00'



Jordan Lee Kessler Phone: (432) 488-6108 Email: jordan kessler@eogresources.com

November 3, 2022

VIA ONLINE FILING

Adrienne Sandoval, Director Oil Conservation Division New Mexico Department of Energy, Minerals, and Natural Resources 1220 South St. Francis Drive Santa Fe, New Mexico 87505

Re: Application of EOG Resources, Inc. for administrative approval of an unorthodox well location for its Stark 5 Fed Com No. 701H well dedicated to the E/2 of Sections 5 and 8 and W/2 of Sections 4 and 9, Township 26 South, Range 30 East, NMPM, Eddy County, New Mexico.

Dear Director Sandoval,

EOG Resources, Inc. (OGRID No. 7377) seeks administrative approval of an unorthodox well location for its Stark 5 Fed Com No. 701H well (API No. 30-015-48307; sundry approval pending). The spacing unit dedicated to the well is comprised of the E/2 of Sections 5 and 8, and the W/2 of Sections 4 and 9, Township 26 South, Range 30 East, Eddy County, New Mexico and is within the Purple Sage; Wolfcamp pool (98220). The horizontal spacing unit for the well is approximately 1280 acres, which includes proximity tracts. The defining well for the spacing unit is the Stark 33 Fed Com No. 721H well (API No. 30-015-48598; sundry approval pending).

This well has not yet been drilled. It is proposed to be drilled as follows:

- The <u>surface location</u> is located 481 feet from the North line, 627 feet from the East line (Unit A) of Section 5,
- The <u>bottom hole location</u> is located 100 feet from the South line, 310 feet from the East line (Unit P) of Section 8,
- The <u>first take point</u> is located 330 feet from the North line, 310 feet from the East line (Unit A) of Section 5,
- The <u>last take point</u> is located 100 feet from the South line, 310 feet from the East line (Unit P) of Section 8.

The acreage is governed by the Purple Sage; Wolfcamp pool rules set forth in Division Order No. R-14262, which provides for 320-acre spacing units and 330-foot setbacks. Accordingly, the

proposed completed interval is unorthodox because it will be closer than 330 feet to the southern boundary of the spacing unit. It encroaches on the spacing unit in the E/2 of Section 17 and the acreage including the N/2 of Section 16. Approval of the unorthodox location will allow EOG to use its preferred last take points for horizontal wells in this area, which will maximize recovery and prevent waste. The first take point will remain at an orthodox location for ownership reasons to the north.

Exhibit A is the C-102 sundry pending approval with the BLM. This plat shows the location of the proposed well, including the proposed unorthodox completed interval. The proposed completed interval encroaches on the spacing unit/tracts to the south. The second page of Exhibit A is the approved APD showing the designated pool and API number.

Exhibit B is a plat that shows the Stark 5 Fed Com No. 701H well in relation to the adjoining spacing units/tracts to the south. WPX Energy Permian, LLC is the operator of the spacing unit comprised of the E/2 of Section 17. EOG is the sole working interest owner in the N/2 of Section 16. Accordingly, the parties entitled to notice are the operator of the spacing unit covering the E/2 of Section 17, the BLM, and the State Land Office.

Exhibit C is a certification from the landman indicating that she has reviewed the tracts affected by this request. Exhibit C includes a list of the affected parties and proof that a copy of this application, including exhibits, was mailed to each affected party. This notice advises affected parties that any objection must be filed in writing with the Division within 20 days from the date the Division receives the application.

 $\pmb{Exhibit}$ \pmb{D} is a statement from a petroleum engineer providing justification for the requested non-standard location.

Exhibit E is the C-102 for the defining well for the spacing unit, which is the Stark 33 Fed Com No. 721H well (API No. 30-015-48598; sundry approval pending).

Thank you for your attention to this matter.

Very truly yours,

Jordan Kessler

Senior Regulatory Advisor

DISTRICT I
1625 N. French Dr., Hobbs, NM 88240
Phone: (575) 399-6161 Fex: (575) 399-0720
DISTRICT II
811 S. Firm St., Artesia, NM 88210
Phone: (575) 748-1231 Fex: (575) 748-9720
DISTRICT III
1000 Rio Brazos Rd., Aziec, NM 87410
Phone: (505) 343-6178 Fex: (505) 334-6170
DISTRICT IV
1220 S. St. Francis Dr., Sants Fe, NM 87505
Phone: (505) 746-3406 Fex: (505) 476-346

State of New Mexico Energy, Minerals & Natural Resources Department OIL CONSERVATION DIVISION 1220 South St. Francis Dr. Santa Fe, New Mexico 87505

Form C-102 Revised August 1, 2011 Submit one copy to appropriate District Office

☐ AMENDED REPORT

WELL LOCATION AND ACREAGE DEDICATION PLAT

30-015-	PI Number		•	Pool Code			Pool Name		
Property C	ode				Property Name STARK 5 FED	COM		7011	
OGRID N 7377				EO	Operator Name G RESOURCE	S, INC.		Elevat 316	
					Surface Locat	ion			
UL or lot no.	Section	Township	Range	Lot Idn	Feet from the	North/South line	Feet from the	East/West line	County
Α	5	26 S	30 E		481	NORTH	627	EAST	EDDY
			Bott	om Hole I	ocation If Diff	erent From Surfac	е		
UL or lot no.	Section	Township	Range	Lot Idn	Feet from the	North/South line	Feet from the	East/West line	County
Р	8	26 S	30 E		100	SOUTH	310	EAST	EDDY
Dedicated Acres	Joint or	Infili	Consolidated Co.	de Order	No.				

No allowable will be assigned to this completion until all interests have been consolidated or a non-standard unit has been approved by the division.

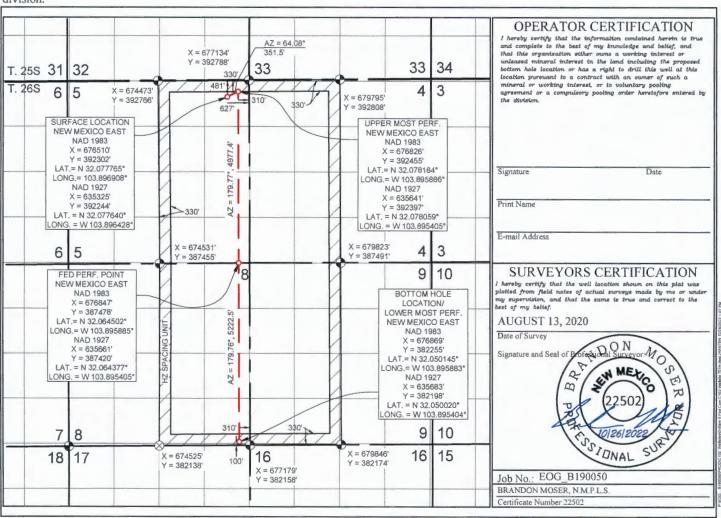


Exhibit A (1)

DISTRICT I
1625 N. French Dr., Hobba, NM 88240
Phone: (575) 393-6161 Fax: (575) 393-0720
DISTRICT II
811 S. First St., Artenia, NM 88210
Phone: (575) 748-1283 Fax: (575) 748-9720
DISTRICT III
1000 Rio Braxos Rd., Aziec, NM 87410
Phone: (505) 346-178 Fax: (505) 334-6170
DISTRICT IV
1220 S. S. Francis Dr., Sants Fe, NM 87505
Phone: (505) 476-3466 Fax: (505) 476-3462

State of New Mexico Energy, Minerals & Natural Resources Department OIL CONSERVATION DIVISION 1220 South St. Francis Dr. Santa Fe, New Mexico 87505


Form C-102 Revised August 1, 2011 Submit one copy to appropriate District Office

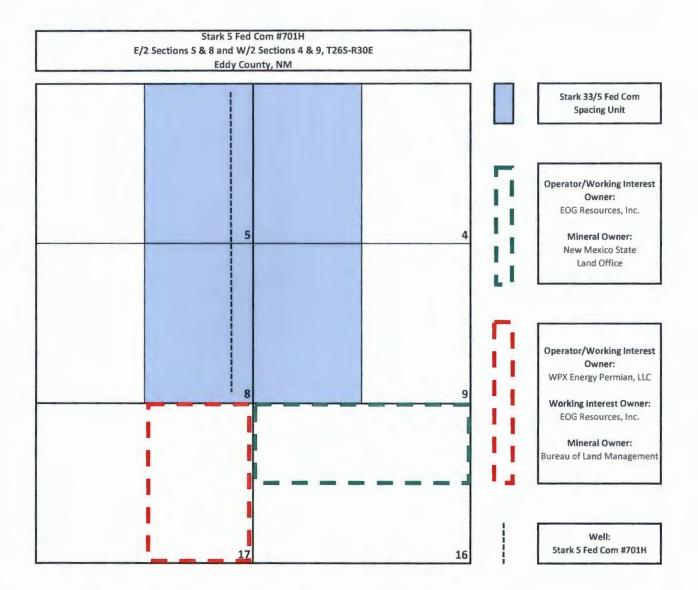
☐ AMENDED REPORT

WELL LOCATION AND ACREAGE DEDICATION PLAT

30-015- 4	PI Number 8307			Pool Code 98220		Purp	Pool Name ole Sage; Wol	fcamp	
Property C					721				
OGRID N 7377				EO	Operator Name	S, INC.		Eleval	
		•			Surface Locat	ion			
UL or lot no.	Section	Township	Range	Lot Idn	Feet from the	North/South line	Feet from the	East/West line	County
Α	5	26 S	30 E		481	NORTH	627	EAST	EDDY
			Bott	om Hole I	Location If Diffe	erent From Surfac	ee		
UL or lot no.	Section	Township	Range	Lot Idn	Feet from the	North/South line	Feet from the	East/West line	County
Р	8	26 S	30 E		230	SOUTH	330	EAST	EDDY
Dedicated Acres	Joint or	Infill	Consolidated Co	de Orde	r No.				
UL or lot no.	Section 8	Township 26 S	Bott Range 30 E	Lot Idn	Location If Difference Feet from the 230	erent From Surfac	Feet from the	East/V	West line

No allowable will be assigned to this completion until all interests have been consolidated or a non-standard unit has been approved by the division.





ExhibitB



Certification of Ownership

I have reviewed the ownership of the minerals and the oil and gas leasehold in the N/2 of Section 16 and the E/2 of Section 17, T26S-R30E, Eddy County, New Mexico, for purposes of an unorthodox location for EOG Resources, Inc.'s Stark 5 Fed Com #701H well. The affected parties are:

WPX Energy Permian, LLC

333 West Sheridan Ave.

Oklahoma City, Oklahoma 73102

Bureau of Land Management

301 Dinosaur Trail

Santa Fe, New Mexico 87508

New Mexico State Land Office

P. O. Box 1148

Santa Fe, New Mexico 87504

EOG Resources, Inc.

Chloe Sawtelle

Sr. Landman 10/28/22

Exhibit C



Jordan Lee Kessler Phone: (432) 488-6108 Email: jordan kessler@eogresources.com

November 3, 2022

VIA CERTIFIED MAIL

TO: AFFECTED PARTIES

Re: Application of EOG Resources, Inc. for administrative approval of an unorthodox well location for its Stark 5 Fed Com No. 701H well dedicated to the E/2 of Sections 5 and 8 and W/2 of Sections 4 and 9, Township 26 South, Range 30 East, NMPM, Eddy County, New Mexico.

Ladies and Gentlemen:

Enclosed is a copy of the above-referenced application which was filed with the New Mexico Oil Conservation Division on this date. Any objection to this application must be filed in writing within twenty days from this date with the applicant and the New Mexico Oil Conservation Division, 1220 South St. Francis Drive, Santa Fe, New Mexico, 87505. If no objection is received within this twenty-day period, this application may be approved administratively by the Division.

If you have any questions about this application, please contact the following:

Chloe Sawtelle
EOG Resources, Inc.
(432) 686-3660
Chloe Sawtelle@eogresources.com

Very truly yours,

Senior Regulatory Advisor

Date NSL Sent	Affected Parties	NSL Well Name	FedEx Tracking No.
11/3/2022	WPX Permian, LLC	Stark 5 Fed Com #703H	3901 5483 0953
		Stark 5 Fed Com #722H	
		Stark 5 Fed Com #701H	
		Stark 33 Fed Com #721H	
11/3/2022	Bureau of Land Management	Stark 5 Fed Com #703H	3901 5481 5092
		Stark 5 Fed Com #722H	
		Stark 5 Fed Com #701H	
		Stark 33 Fed Com #721H	
11/3/2022	New Mexico State Land Office	Stark 5 Fed Com #701H	3901 5479 9508
		Stark 33 Fed Com #721H	
		Stark 33 Fed Com #702H	
		Stark 33 Fed Com #723H	
		Stark 33 Fed Com #704H	
		Stark 33 Fed Com #725H	
		Stark 33 Fed Com #706H	



Application for Nonstandard Location
Engineering Statement
EOG Resources
Stark 33 Fed Com #701H, #702H, #703H, #704H, #706H, #721H, #722H, #723H, #725H (the "Stark" Wells)
W/2 of Section 4 and 9, and E/2 of Section 5 and 8 – 26S-30E
Eddy County, New Mexico

To whom in may concern:

EOG Resources respectfully requests administrative approval of a nonstandard location for each of the Stark wells referenced above. The Stark wells are in the Purple Sage Wolfcamp Gas Pool (Pool Code 98220). As a prudent operator, EOG request that a non-standard location by granted for these wells. By decreasing the last take point from 330' to 100' the effective lateral length of the wells will be increased by 230' for each well, thereby increasing the ultimate recovery from the acreage and reducing resource wastage.

Sincerely,

EOG Resources

Laura Wellman, PE

Reservoir Engineer

Exhibit D

energy opportunity growth

DISTRICT I

1625 N. Frunds Dr., Hobba, NM 88240

Phone: (375) 393-6161 Fax: (375) 393-0720

DISTRICT II

811 S. First St., Artesia, NM 88210

Phone: (375) 744-1235 Fax: (375) 748-9720

DISTRICT III

1000 Rio Berzon Rd., Arises, NM 87410

Phone: (305) 343-6178 Fax: (505) 334-6170

DISTRICT IV

1220 S. St. Francis Dr., Santa Fe, NM 87505

Phone: (305) 747-3466 Fax: (305) 476-3462

State of New Mexico Energy, Minerals & Natural Resources Department OIL CONSERVATION DIVISION 1220 South St. Francis Dr. Santa Fe, New Mexico 87505

Form C-102 Revised August 1, 2011 Submit one copy to appropriate District Office

☐ AMENDED REPORT

WELL LOCATION AND ACREAGE DEDICATION PLAT

30-015-	PI Number			Pool Code			Pool Name		
Property C	ode			S	Property Name TARK 33 FED	COM		Well Nu 7211	
OGRID N 7377				EO	Operator Name G RESOURCE	S, INC.		Elevat 317	
					Surface Locat	ion			
UL or lot no.	Section	Township	Range	Lot Idn	Feet from the	North/South line	Feet from the	East/West line	County
M	33	25 S	30 E		400	SOUTH	644	WEST	EDDY
			Bott	om Hole I	ocation If Diff	erent From Surfac	e		
UL or lot no.	Section	Township	Range	Lot Idn	Feet from the	North/South line	Feet from the	East/West line	County
M	9	26 S	30 E		100	SOUTH	110	WEST	EDDY
Dedicated Acres	Joint or	Infill	Consolidated Co	de Order	No.				

No allowable will be assigned to this completion until all interests have been consolidated or a non-standard unit has been approved by the division.

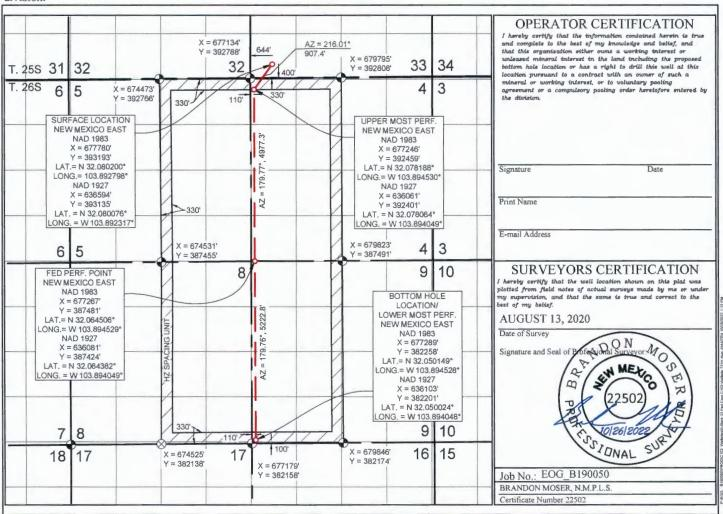


Exhibit E

District I
1625 N. French Dr., Hobbs, NM 88240
Phone: (575) 393-6161 Fax: (575) 393-0720

District II 811 S. First St., Artesia, NM 88210 Phone:(575) 748-1283 Fax:(575) 748-9720 District III

1000 Rio Brazos Rd., Aztec, NM 87410 Phone:(505) 334-6178 Fax:(505) 334-6170

1220 S. St Francis Dr., Santa Fe, NM 87505 Phone:(505) 476-3470 Fax:(505) 476-3462

State of New Mexico Energy, Minerals and Natural Resources Oil Conservation Division 1220 S. St Francis Dr. **Santa Fe, NM 87505**

COMMENTS

Action 155831

COMMENTS

Operator:	OGRID:
EOG RESOURCES INC	7377
P.O. Box 2267	Action Number:
Midland, TX 79702	155831
	Action Type:
	[UF-NSL] Non-Standard Location (NSL)

COMMENTS

Crea By	Comment Comment	Comment Date
llo	e WELL NAME CHANGE IN PROGRESS AT TIME OF APPLICATION SUBMITTAL	12/5/2022

District I
1625 N. French Dr., Hobbs, NM 88240
Phone: (575) 393-6161 Fax: (575) 393-0720

District II 811 S. First St., Artesia, NM 88210 Phone:(575) 748-1283 Fax:(575) 748-9720

District III 1000 Rio Brazos Rd., Aztec, NM 87410 Phone:(505) 334-6178 Fax:(505) 334-6170

1220 S. St Francis Dr., Santa Fe, NM 87505 Phone:(505) 476-3470 Fax:(505) 476-3462

State of New Mexico Energy, Minerals and Natural Resources Oil Conservation Division 1220 S. St Francis Dr. **Santa Fe, NM 87505**

CONDITIONS

Action 155831

CONDITIONS

Operator:	OGRID:
EOG RESOURCES INC	7377
P.O. Box 2267	Action Number:
Midland, TX 79702	155831
	Action Type:
	[UF-NSL] Non-Standard Location (NSL)

CONDITIONS

Cr By			Condition Date
II	owe	NSL - 8464 is approved. The approved Order can be retrieved at the following OCD website link. https://ocdimage.emnrd.nm.gov/imaging/AEOrderCriteria.aspx	11/3/2022