# MEWBOURNE OIL COMPANY 4801 Business Park Blvd Hobbs, NM 88240 575-393-5905 October 28, 2021

Engineering Bureau New Mexico Oil Conservation Division 1220 S. St. Francis Drive Santa Fe, NM 87505

Bureau of Land Management 620 E. Greene Street Carlsbad, NM 88220-6292

Commissioner of Public Lands Attn: Commingling Manager PO Box 1148 Santa Fe, NM 87504-1148

RE: Application for State Lease Commingle

To: Whom It May Concern

Mewbourne Oil Company ("Mewbourne") is requesting permission to surface commingle production from two wells (Bourbon Red 11/12 B3LI State Com 1H & Bourbon Red 11/12 B3MP State Com 1H) located on State leases X006480156; E010510008; OG0270004; E043970008; E043970007; OG07840001 which comprise portions of section 11 & 12, T19S, R28E, Eddy County, New Mexico. All oil and gas production from both wells is to be stored in a central tank battery and common gas meter located in the SWSW of said section 11, T19S, R28E. Information detailing each well is attached.

Please find the following enclosed:

Cover Letter Commingle Summary Page Form C102 of wells & battery Detailed Maps: lease boundaries & facility locations Application Checklist Form C-107B Copy of letter sent certified to all involved parties List of all involved parties

Signed: Thut Lole

Printed Name: Chad Cole Title: Regulatory Specialist Date: 10/28/2021

# APPLICATION FOR LEASE COMMINGLING, CENTRAL TANK BATTERY (CTB)

### Commingling procedure for Bourbon Red leases:

Mewbourne Oil Company is requesting approval for lease commingling production from 2 wells located on State leases below in a Central Tank Battery "CTB":

Well Name	Location	API #	Pool #	MCFPD	Dry BTU @ 14.73 PSI
Bourbon Red 11/12 B3LI State Com 1H	1350' FSL & 206' FWL, Sec 11, T19S, R28E	30-015-48072	[96413] Palmillo; Bone Spring, Southwest	~3000	~1250
Bourbon Red 11/12 B3MP State Com 1H	1300' FSL & 206' FWL, Sec 11, T19S, R28E	30-015-48070	[96413] Palmillo; Bone Spring, Southwest	~3000	~1250

# Oil, Water, & Gas metering

The central tank battery in the SWSW of Section 11, T19S, R28E, Eddy County, New Mexico. The production for both wells will come to its own separator. From the separator production will be allocated as follows:

# **Oil Metering:**

Oil volumes from each well producing to the battery will be determined by using an allocation meter at the facility for each well. Oil from each separator will be metered and then sent to a heater treater (HT). Oil from the HT will then flow to a vapor recovery tower (VRT) and then to the 750 BBL oil tanks (OT). Oil production will be allocated on a daily basis based from the oil allocation meter downstream of the separator. This meter will be proven based on API, NMOCD and BLM specifications by tank testing. This process is performed by isolating a well to specific oil tanks and calibrating the meter based on the production numbers. The oil production from these wells listed above will be measured, commingled and then sold via truck haul or LACT.

# Water Metering:

Water volumes from each well producing to the battery will be determined by using an allocation meter at the facility for each well. Water from each separator will be metered and sent to the 1000 BBL gun barrel (GB). From the GB the water will be sent to the 750 BBL water tanks (WT). Water production will be allocated on a daily basis based from the water allocation meter downstream of the separator. The water production from these wells listed above will be measured, commingled and disposed of via truck haul or pipelined to disposal.

# Gas Metering:

Gas volumes from each well producing to these batteries will be determined by using an allocation gas meter after the separator at the facility for each well. The gas production from both wells listed above will be measured, commingled, and then sold on lease using the 24 hr. well test method. A Durango common gas sales meter #631250 will be located on edge of the battery pad. This meter is calibrated on a regular basis per API, NMOCD and BLM specifications.

Signed: Lhu Lafe

Printed Name: Chad Cole Title: Regulatory Specialist Date: 10/28/2021

Well Name	BOPD EST	Oil Gravity @ 60°	Value/bbl	MCFPD	Dry BTU @ 14.73 PSI	Value/MCF
Bourbon Red 11/12 B3LI State Com 1H	1500	48	\$82	~3000	~1250	\$2.50
Bourbon Red 11/12 B3MP State Com 1H	1500	48	\$82	~3000	~1250	\$2.50
CTB Combined	3000	48	\$82	~6000	1250	\$2.50

# **Economic Justification**

#### **Process and Flow Descriptions:**

The flow of production is shown in detail on the enclosed facility diagram and map which shows lease boundaries, wells, battery, & MM location. The commingling of production is in the interest of conservation and waste and will result in the most effective economic means of producing the reserves in place from the affected wells and will not result in reduced royalty or improper measurement of production.

Working, royalty, & overriding interest owners have been notified of the proposal via certified mail (see attached).


Signed: That Colo

Printed Name: Chad Cole Title: Regulatory Specialist Date: 10/28/2021 District I 1628 N. French Dr., Hobbs, NM 88240 Phone: (575) 393-6161 Fax: (575) 393-0720 District II 811 S. First St., Artesia, NM 88210 Phone: (575) 748-1283 Fax: (575) 748-9720 District III 1000 Rin Brazos Road, Aztee, NM 87410 Phone: (505) 334-6178 Fax: (505) 334-6170 District IV 220 S. St. Francis Dr., Santa Fe, NM 87505 Phone: (505) 476-3460 Fax: (505) 476-3462 State of New Mexico Energy, Minerals & Natural Resources Department OIL CONSERVATION DIVISION 1220 South St. Francis Dr. Santa Fe, NM 87505 Form C-102 Revised August 1, 2011 Submit one copy to appropriate District Office

AMENDED REPORT

	API Number	ar 2 Pool Code 3 Pool Name							
	,,,,,,,,,,,,,,,,,,,,,,,,,,,,,,,,,,,,,,,		_						
<sup>4</sup> Property Co	de		BOURBON RED 11/12 B3LI STATE COM 1H						
7 OGRID 1	NO.			MEWE	* Operator N BOURNE OI	L COMPANY			<sup>9</sup> Elevation <b>3473'</b>
					<sup>10</sup> Surface	Location			
UL or lot no.	Section	Township	Range	Lot Idn	Feet from the	North/South line	Feet From the	East/Wes	t line County
I	11	195	28E		1350	SOUTH	205	WES	T EDDY
			ЦП	<b>Bottom</b> H	ole Location	If Different Fre	om Surface		
UL or lot no.	Section	Township	Range	Lot Idn	Feet from the	North/South line	Feet from the	East/Wost	t line County
L	12	19S	28E		1900	SOUTH	100	EAS	T EDDY
Dedicated Acres	a 13 Joint	or Infill 14 (	Consolidation	Code 15 C	Order No.				

No allowable will be assigned to this completion until all interest have been consolidated or a non-standard unit has been approved by the division.

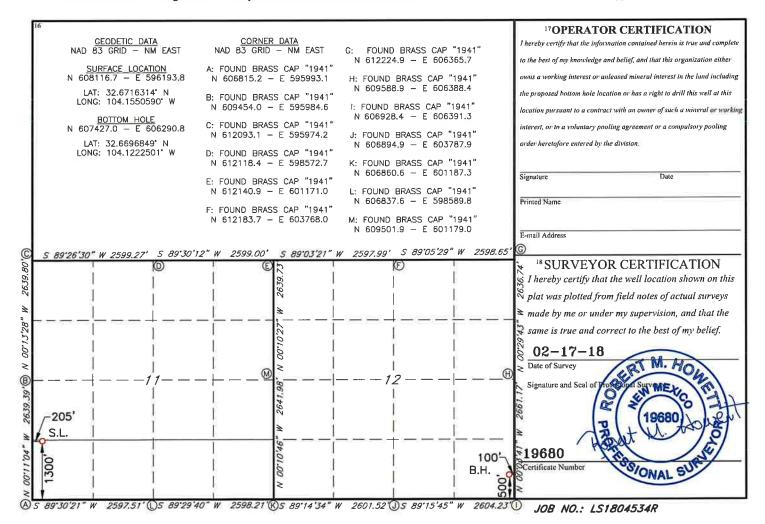


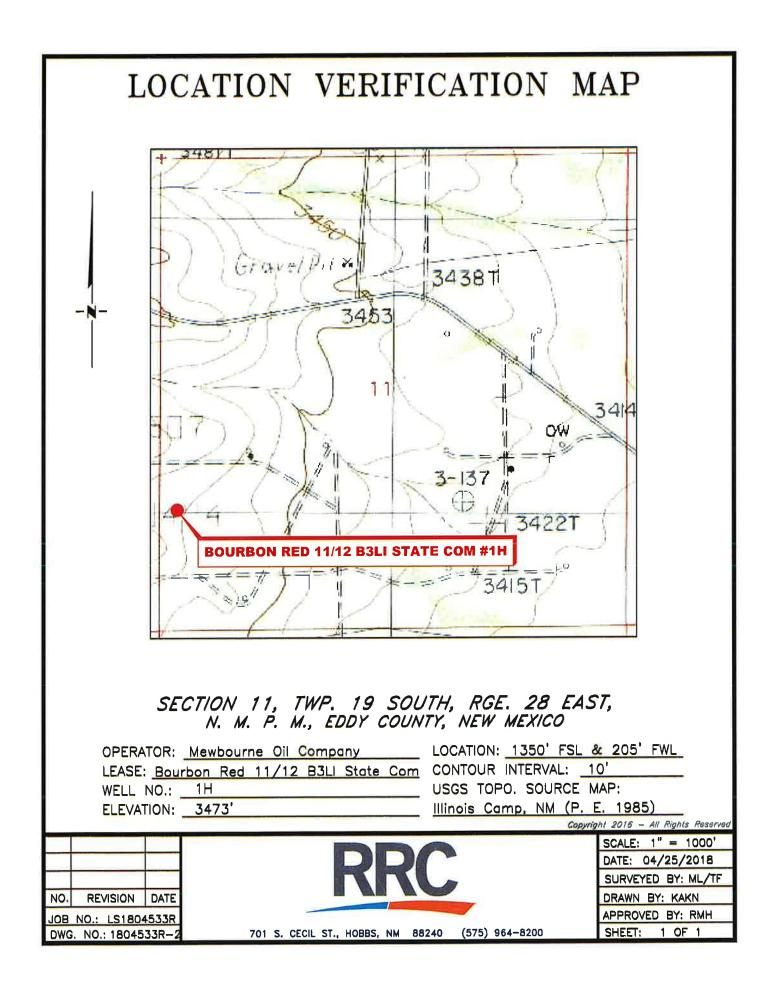
District I 1625 N. French Dr., Hobbs, NM 88240 Phone: (575) 393-6161 Fax: (575) 393-0720 District II 811 S. First SL., Artesia, NM 88210 Phone: (575) 748-1283 Fax: (575) 748-9720 District III 1000 Rio Brazos Road, Aztec, NM 87410 Phone: (505) 334-6178 Fax: (505) 334-6170 District IV 1220 S. St. Francis Dr., Santa Fe, NM 87505 Phone: (505) 476-3460 Fax: (505) 476-3462 State of New Mexico Energy, Minerals & Natural Resources Department OIL CONSERVATION DIVISION 1220 South St. Francis Dr. Santa Fe, NM 87505 Form C-102 Revised August 1, 2011 Submit one copy to appropriate District Office

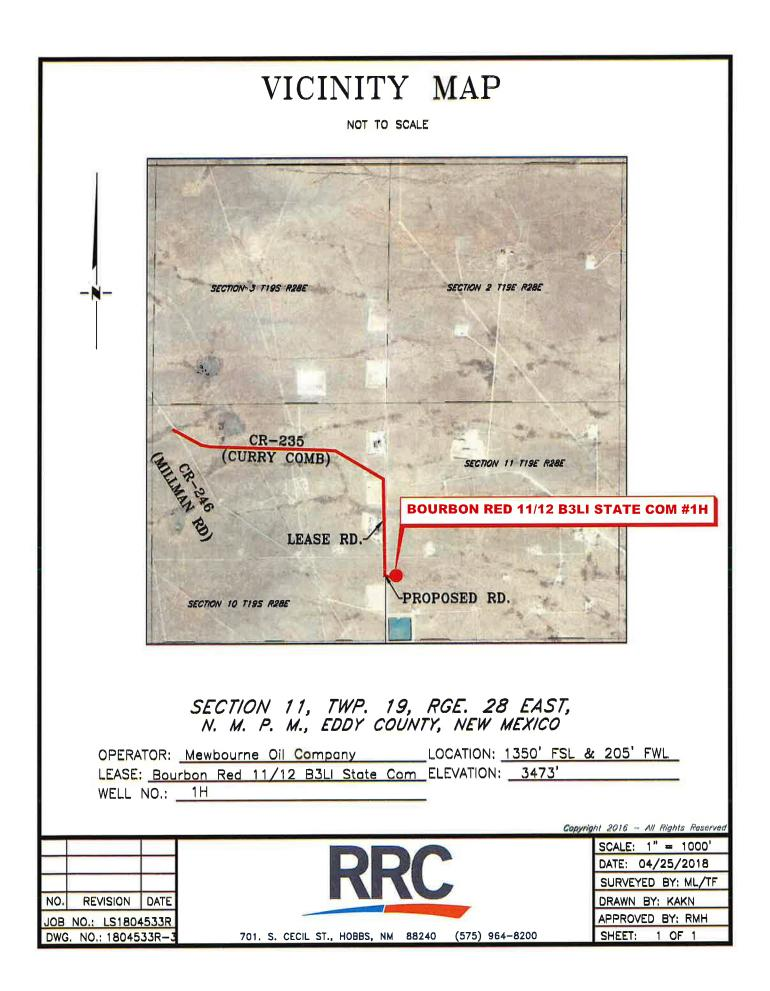
AMENDED REPORT

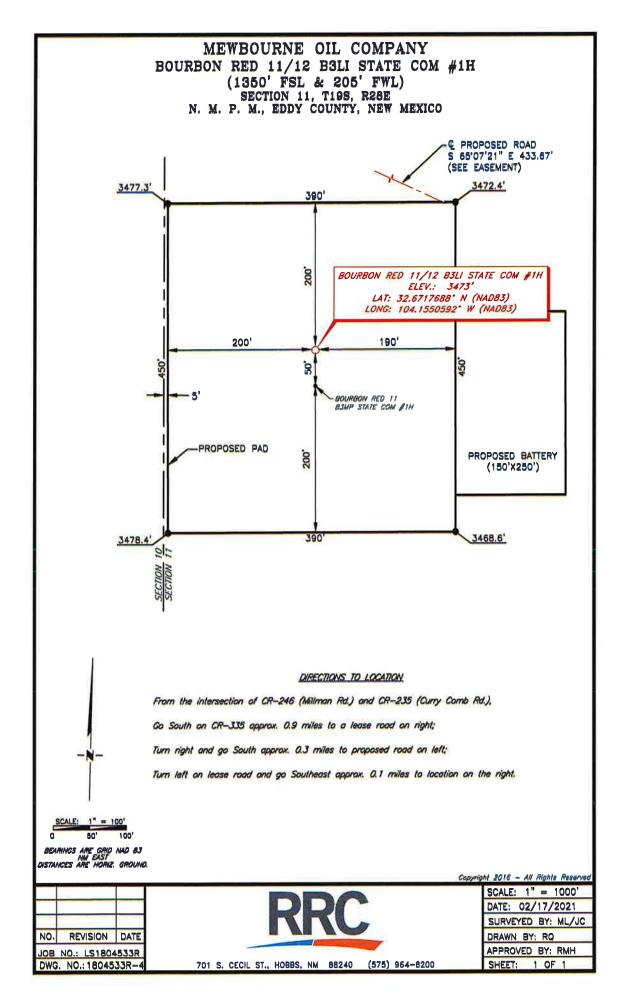
	WELL LOCATION AND ACREAGE DEDICATION PLAT									
I	API Number	r	2Pool Code <sup>3</sup> Pool Name							
<sup>4</sup> Property Co	de		<sup>5</sup> Property Name BOURBON RED 11/12 B3MP STATE COM 1H							
7 OGRID	NO.		<sup>8</sup> Operator Name <sup>9</sup> Elevation <b>MEWBOURNE OIL COMPANY 3474</b>							
					<sup>10</sup> Surface	Location				
UL or lot no.	Section	Township	Range	Lot Idn	Feet from the	North/South line	Feet From the	East/W	est line	County
M	11	19S	28E		1300	SOUTH	205	WE	ST	EDDY
			" 1	Bottom H	lole Location	n If Different Fr	om Surface			
UL or lot no.	Section	Township	Range	Lot Idn	Feet from the	North/South line	Feet from the	East/W	est line	County
Р	12	19S	28E	BE 500 SOUTH 100 EAST				ST	EDDY	
12 Dedicated Acres	s 13 Joint	or Infill 14 (	Consolidation	Code 15 C	Order No.					

No allowable will be assigned to this completion until all interest have been consolidated or a non-standard unit has been approved by the division.

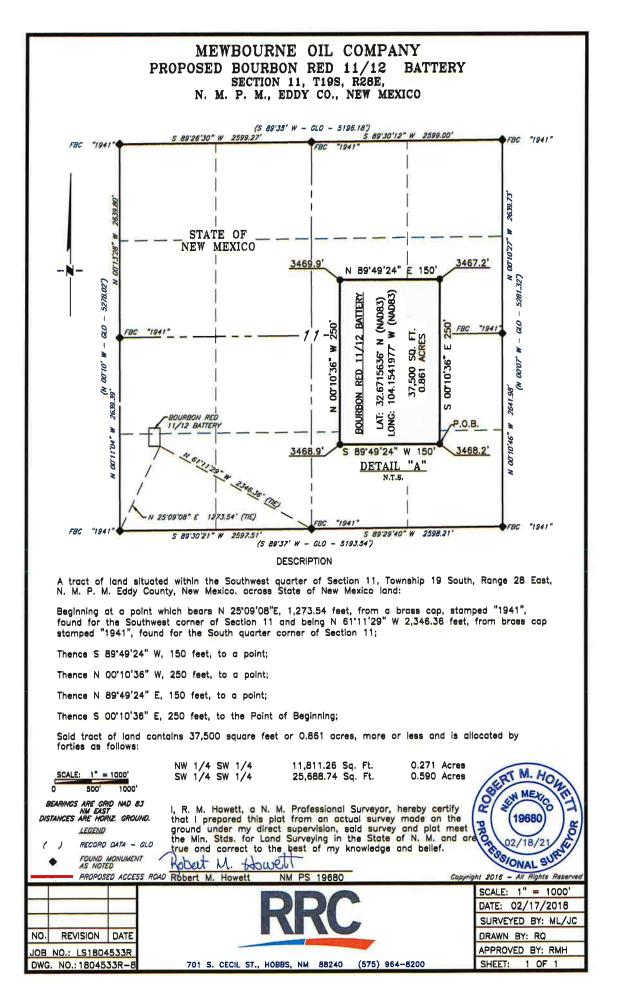








Released to Imaging: 1/20/2023 4:04:21 PM



	AMANA (D)	NEWW (CY	HAME (B)	NEWÉ VAV	E0439 101/	170007/ NENM/ IC1/	IMME (B)	Nene (A)
	X0064	180156						
	ISMANN LEV	SENW (F)	SWALE (G)	sene (H)	swwy VEV	SEIMI LEV	SWAVE (G)	SENE (H)
	ww.sw WV	19528E NESW (K)	AWVSE (A)	WESE WY	, www.sw (V-Y	NESW IKY	E043975008	MESE
015-48072			E010	10008////		20004////		
015-48070		SESW WV	SWSE (0)	SESE (P)	swsw (M/	sesw (N)	SWSE (0) OG078	400015ESE



Receiv	ed by OCD: 12/6/	2021 10:21:29 A	M				Page 12 of 10
	DATE IN	SUSPENSE	ENGINEER	LOGGED IN	TYPE	APP NO.	
		(f)		*/			

ABOVE THIS LINE FOR DIVISION USE ONLY

#### **NEW MEXICO OIL CONSERVATION DIVISION**

- Engineering Bureau -1220 South St. Francis Drive, Santa Fe, NM 87505



# ADMINISTRATIVE APPLICATION CHECKLIST

THIS CHECKLIST IS MANDATORY FOR ALL ADMINISTRATIVE APPLICATIONS FOR EXCEPTIONS TO DIVISION RULES AND REGULATIONS WHICH REQUIRE PROCESSING AT THE DIVISION LEVEL IN SANTA FE

#### Application Acronyms:

[NSL-Non-Standard Location] [NSP-Non-Standard Proration Unit] [SD-Simultaneous Dedication] [DHC-Downhole Commingling] [CTB-Lease Commingling] [PLC-Pool/Lease Commingling] [PC-Pool Commingling] [OLS - Off-Lease Storage] [OLM-Off-Lease Measurement] [WFX-Waterflood Expansion] [PMX-Pressure Maintenance Expansion] [SWD-Salt Water Disposal] [IPI-Injection Pressure Increase] [EOR-Qualified Enhanced Oil Recovery Certification] [PPR-Positive Production Response]

[1] **TYPE OF APPLICATION** - Check Those Which Apply for [A]

- [A] Location Spacing Unit Simultaneous Dedication
  - 🗌 NSL 🗍 NSP 🗍 SD

Check	One Only for [B] or [C]	
[[]]]	Commingsting Changes	Magazza

- [B]
   Commingling Storage Measurement

   DHC
   CTB
   PLC
   PC
   OLS
   OLM
- [C]
   Injection Disposal Pressure Increase Enhanced Oil Recovery

   WFX
   PMX
   SWD
   IPI
   EOR
   PPR
- [D] Other: Specify \_\_\_\_\_

[2] **NOTIFICATION REQUIRED TO:** - Check Those Which Apply, or □ Does Not Apply [A] ⊠ Working, Royalty or Overriding Royalty Interest Owners

- [B] Offset Operators, Leaseholders or Surface Owner
- [C] Application is One Which Requires Published Legal Notice
- [D] Notification and/or Concurrent Approval by BLM or SLO U.S. Bureau of Land Management - Commissioner of Public Lands, State Land Office
- [E] For all of the above, Proof of Notification or Publication is Attached, and/or,
- [F] Waivers are Attached

# [3] SUBMIT ACCURATE AND COMPLETE INFORMATION REQUIRED TO PROCESS THE TYPE OF APPLICATION INDICATED ABOVE.

[4] **CERTIFICATION:** I hereby certify that the information submitted with this application for administrative approval is **accurate** and **complete** to the best of my knowledge. I also understand that **no action** will be taken on this application until the required information and notifications are submitted to the Division.

Note: Statement must be completed by an individual with managerial and/or supervisory capacity.

Col	Regulatory Specialist	10/28/2021
	Title	Date

Print or Type Name

Chad Cole

Signature

ccole@mewbourne.com e-mail Address

<u>District I</u> 1625 N. French Drive, Hobbs, NM 8824 <u>District II</u>	10	State of New Mexico Energy, Minerals and Natural Resources Department					
811 S. First St., Artesia, NM 88210 <u>District III</u> 1000 Rio Brazos Road, Aztec, NM 8743 <u>District IV</u> 1220 S. St Francis Dr, Santa Fe, NM 87505	<sup>10</sup> 1220 S	OIL CONSERVATION DIVISION 1220 S. St Francis Drive Santa Fe, New Mexico 87505					
APPLICA	TION FOR SURFACE	COMMINGLING	G (DIVERSE	OWNERSHIP)			
OPERATOR NAME: N	1ewbourne Oil Company						
OPERATOR ADDRESS: 4	801 Business Park BLVD PO	Box 5270 Hobbs NM	88240				
APPLICATION TYPE:							
□ Pool Commingling □ Lease Co	mmingling Pool and Lease Co	mmingling Off-Lease	Storage and Measur	ement (Only if not Surfac	e Commingled)		
LEASE TYPE: 🗌 Fee	🛛 State 🗌 Fede	ral					
Is this an Amendment to existin Have the Bureau of Land Mana ⊠Yes □No					ingling		
		<b>DL COMMINGLIN</b> s with the following in					
(1) Pool Names and Codes	Gravities / BTU of Non-Commingled Production	Calculated Gravities / BTU of Commingled Production		Calculated Value of Commingled Production	Volumes		
		-					
		1					
<ul> <li>(2) Are any wells producing at top allowables? Yes No</li> <li>(3) Has all interest owners been notified by certified mail of the proposed commingling? Yes No.</li> <li>(4) Measurement type: Metering Other (Specify)</li> <li>(5) Will commingling decrease the value of production? Yes No If "yes", describe why commingling should be approved</li> </ul>							
		SE COMMINGLIN s with the following in					
Please attach sheets with the following information         (1)       Pool Name and Code.         (2)       Is all production from same source of supply?         (3)       Has all interest owners been notified by certified mail of the proposed commingling?         (4)       Measurement type:    (3) Other (Specify)							

#### (C) POOL and LEASE COMMINGLING Please attach sheets with the following information

(1) Complete Sections A and E.

#### (D) OFF-LEASE STORAGE and MEASUREMENT Please attached sheets with the following information

(1) Is all production from same source of supply? □Yes □No (2)

Include proof of notice to all interest owners.

#### (E) ADDITIONAL INFORMATION (for all application types) Please attach sheets with the following information

(1) A schematic diagram of facility, including legal location.

(2) A plat with lease boundaries showing all well and facility locations. Include lease numbers if Federal or State lands are involved.

Lease Names, Lease and Well Numbers, and API Numbers. (3)

I hereby certify that the information above is true and con	mplete to the best of my knowledge and belief.	
SIGNATURE: The Colo	TITLE: Regulatory Specialist DATE: 10/28/2021	
TYPE OR PRINT NAME Chad Cole	TELEPHONE NO.: 575-393-5905	
E-MAIL ADDRESS:ccole@mewbourne.com		

# **Central Tank Battery**

Well Name	Location	API #	Pool #	MCFPD	Dry BTU @ 14.73 PSI
Bourbon Red 11/12 B3LI State Com 1H	1350' FSL & 206' FWL, Sec 11, T19S, R28E	30-015-48072	[96413] Palmillo; Bone Spring, Southwest	~3000	~1250
Bourbon Red 11/12 B3MP State Com 1H	1300' FSL & 206' FWL, Sec 11, T19S, R28E	30-015-48070	[96413] Palmillo; Bone Spring, Southwest	~3000	~1250

# MEWBOURNE OIL COMPANY

4801 Business Park Blvd Hobbs, NM 88240 575-393-5905

November 17, 2021

<u>Via Certified Mail</u> See Attached Address List

Ladies and Gentlemen:

Mewbourne Oil Company ("Mewbourne") has filed an application with the New Mexico Oil Conservation Division ("Division") seeking authorization to surface commingle production from the Palmillo; Bone Spring, Southwest pool originating from the Bourbon Red 11/12 B3LI State Com #1H and the Bourbon Red 11/12 B3MP State Com #1H, which comprise portions of Sections 11 & 12, T19S, R28E, Eddy County, New Mexico. All oil production from these wells is to be stored in a Central Tank Battery, located in the SWSW of said Section 11. Also, Mewbourne has filed to surface commingle gas production from these wells. The gas production from these wells will flow to an on lease common Durango Meter #631250 located on edge of the battery pad. Mewbourne will meter all production at the facility using meters calibrated off the well test method. Information detailing each well is attached.

If you object to the either application, you must notify the Division in writing no later than 20 days from the date of this letter (the Division's address is 1220 South St. Francis Drive, Santa Fe, New Mexico 87505). Failure to object will preclude you from contesting this matter later.

Should you have any questions regarding the above, please email Chad Cole at <u>ccole@mewbourne.com</u> or call him at (575) 393-5905.

Sincerely,

202 R

Mitch Robb Landman

Owner	Certified Tracking Number
Devon Energy Production Company, L.P. 333 West Sheridan Avenue Oklahoma City, OK 73102	9414836897846592157631
EOG Resources, Inc. 5509 Champions Drive Midland, TX 79706	9414836997846592167548
Premier Oil & Gas, Inc. 901 Waterfall Way, Suite 201 Richardson, Tx 75080	9414836897846592176366
RSC Resources, LP PO Box 8329 Horseshoe Bay, TX 78657	9414836897846592182565
XTO Delaware Basin, LLC and XTO Permian, LLC 810 Houston Street Fort Worth, TX 76102	9414836897846592192939
OXY Y-1 Company & Kerr-McGee Oil & Gas Onshore LP 5 Greenway Plaza, Suite 110 Houston, TX 77046	9414836897846592200917
CL&F Operating, LLC 16945 Northchase Drive, Suite 1500 Houston, TX 77060	9414836897846592211210
LRF Jr., LLC PO Box 11327 Midland, TX 79702	9414836897846592220366
COG Operating LLC 600 W. Illinois Avenue Midland, TX 79701	9414836897846592230488
Chi Energy, Inc. P.O. Box 1799 Midland, Texas 79702	9414836897846592246014
Yates Brothers, a partnership PO Box 1394 Artesia, NM 88211-1394	9414836897846592255207

## Notice List - Bourbon Red11/12 B3MP & B3LI

.

Owner	Certified Tracking Number
Successors and assigns of John Thoma PO Box 17656 Golden, CO 80402	9414836897846592262304
Jastrow Family Oil & Gas, LLC 6300 Bee Cave Road, Building 1, 6 <sup>th</sup> Floor Austin, TX 78746	9414836897846592273614
ARB-SRP PC I BPEOR NM, L.L.C. ARB-SRP PC II BPEOR NM, L.L.C. ARB-RMB PC BPEOR NM, L.L.C. ARB-LMB PC I BPEOR NM, L.L.C. ARB-LMB PC II BPEOR NM, L.L.C. EPB-PC I BPEOR NM, L.L.C. 201 Main Street, Suite 3000 Fort Worth, TX 76102	9414836897846592283507

# Notice List - Bourbon Red11/12 B3MP & B3LI

District IV 1220 S. St Francis Dr, Santa Fe, NM 87505 APPLICA	<sup>410</sup> 1220 S.	. St Francis Drive	ION	Submit application to t	the original		
	District IIIOIL CONSERVATION DIVISION1000 Rio Brazos Road, Aztec, NM 874101220 S. St Francis DriveDistrict IV1220 S. St Francis Dr, Santa Fe, NM1220 S. St Francis Dr, Santa Fe, NMSanta Fe, New Mexico 87505						
OPERATOR NAME:	TION FOR SURFACE	COMMINGLING	(DIVERSE	OWNERSHIP)			
	Mewbourne Oil Company	D 5050 H 11 NB 6	2240				
OPERATOR ADDRESS:	4801 Business Park BLVD PO	Box 5270 Hobbs NM 8	38240				
APPLICATION TYPE:					a		
	Commingling Pool and Lease Con		Storage and Measur	ement (Only if not Surface	e Commingled)		
LEASE TYPE: Fee							
	ing Order? □Yes ⊠No If nagement (BLM) and State Land				ingling		
		DL COMMINGLIN ts with the following in					
(1) Pool Names and Codes	Gravities / BTU of Non-Commingled Production	Calculated Gravities / BTU of Commingled Production		Calculated Value of Commingled Production	Volumes		
(4) Measurement type: $\square M$	top allowables? Yes No notified by certified mail of the pro- etering Other (Specify) the value of production? Yes		Yes □No. be why commingli	ng should be approved			

(2) Is all production from same source of supply?  $\square$  Yes  $\square$  No

(3) Has all interest owners been notified by certified mail of the proposed commingling?

(4) Measurement type: Metering Other (Specify)

#### (C) POOL and LEASE COMMINGLING Please attach sheets with the following information

⊠Yes □No

(1) Complete Sections A and E.

#### (D) OFF-LEASE STORAGE and MEASUREMENT Please attached sheets with the following information

(1) Is all production from same source of supply?  $\Box$  Yes  $\Box$  No

(2) Include proof of notice to all interest owners.

#### (E) ADDITIONAL INFORMATION (for all application types) Please attach sheets with the following information

(1) A schematic diagram of facility, including legal location.

(2) A plat with lease boundaries showing all well and facility locations. Include lease numbers if Federal or State lands are involved.

(3) Lease Names, Lease and Well Numbers, and API Numbers.

•

I hereby certify that the information above is true and complete to the best of my knowledge and belief.										
SIGNATURE:	TITLE:	Regulatory Specialist	DATE: <u>10/28/2021</u>							
TYPE OR PRINT NAME Chad Cole		TELEPHONE NO.:575-39	93-5905							
E-MAIL ADDRESS: ccole@mewbourne.com										

# **Central Tank Battery**

Well Name	Location	API #	Pool #	MCFPD	Dry BTU @ 14.73 PSI
Bourbon Red         1350' FSL &           11/12 B3LI         206' FWL, Sec           State Com 1H         11, T19S, R28E		30-015-48072	[96413] Palmillo; Bone Spring, Southwest	~3000	~1250
Bourbon Red 11/12 B3MP State Com 1H	1300' FSL & 206' FWL, Sec 11, T19S, R28E	30-015-48070	[96413] Palmillo; Bone Spring, Southwest	~3000	~1250

# APPLICATION FOR LEASE COMMINGLING, CENTRAL TANK BATTERY (CTB)

#### **Commingling procedure for Bourbon Red leases:**

Mewbourne Oil Company is requesting approval for lease commingling production from 2 wells located on State leases below in a Central Tank Battery "CTB":

Well Name	Location	API #	Pool #	MCFPD	Dry BTU @ 14.73 PSI	
Bourbon Red         1350' FSL &           11/12 B3LI         206' FWL, Sec           State Com 1H         11, T19S, R28E		30-015-48072	[96413] Palmillo; Bone Spring, Southwest	~3000	~1250	
Bourbon Red 11/12 B3MP State Com 1H	1300' FSL & 206' FWL, Sec 11, T19S, R28E	30-015-48070	[96413] Palmillo; Bone Spring, Southwest	~3000	~1250	

### Oil, Water, & Gas metering

The central tank battery in the SWSW of Section 11, T19S, R28E, Eddy County, New Mexico. The production for both wells will come to its own separator. From the separator production will be allocated as follows:

#### **Oil Metering:**

Oil volumes from each well producing to the battery will be determined by using an allocation meter at the facility for each well. Oil from each separator will be metered and then sent to a heater treater (HT). Oil from the HT will then flow to a vapor recovery tower (VRT) and then to the 750 BBL oil tanks (OT). Oil production will be allocated on a daily basis based from the oil allocation meter downstream of the separator. This meter will be proven based on API, NMOCD and BLM specifications by tank testing. This process is performed by isolating a well to specific oil tanks and calibrating the meter based on the production numbers. The oil production from these wells listed above will be measured, commingled and then sold via truck haul or LACT.

#### Water Metering:

Water volumes from each well producing to the battery will be determined by using an allocation meter at the facility for each well. Water from each separator will be metered and sent to the 1000 BBL gun barrel (GB). From the GB the water will be sent to the 750 BBL water tanks (WT). Water production will be allocated on a daily basis based from the water allocation meter downstream of the separator. The water production from these wells listed above will be measured, commingled and disposed of via truck haul or pipelined to disposal.

#### **Gas Metering:**

Gas volumes from each well producing to these batteries will be determined by using an allocation gas meter after the separator at the facility for each well. The gas production from both wells listed above will be measured, commingled, and then sold on lease using the 24 hr. well test method. A Durango common gas sales meter **#631250** will be located on edge of the battery pad. This meter is calibrated on a regular basis per API, NMOCD and BLM specifications.

Signed:

Printed Name: Chad Cole Title: Regulatory Specialist Date: 10/28/2021

Well Name	BOPD EST	Oil Gravity @ 60°	Value/bbl	MCFPD	Dry BTU @ 14.73 PSI	Value/MCF
Bourbon Red 11/12 B3LI State Com 1H	1500	48	\$82	~3000	~1250	\$2.50
Bourbon Red 11/12 B3MP State Com 1H	1500	48	\$82	~3000	~1250	\$2.50
CTB Combined	3000	48	\$82	~6000	1250	\$2.50

# **Economic Justification**

#### **Process and Flow Descriptions:**

The flow of production is shown in detail on the enclosed facility diagram and map which shows lease boundaries, wells, battery, & MM location. The commingling of production is in the interest of conservation and waste and will result in the most effective economic means of producing the reserves in place from the affected wells and will not result in reduced royalty or improper measurement of production.

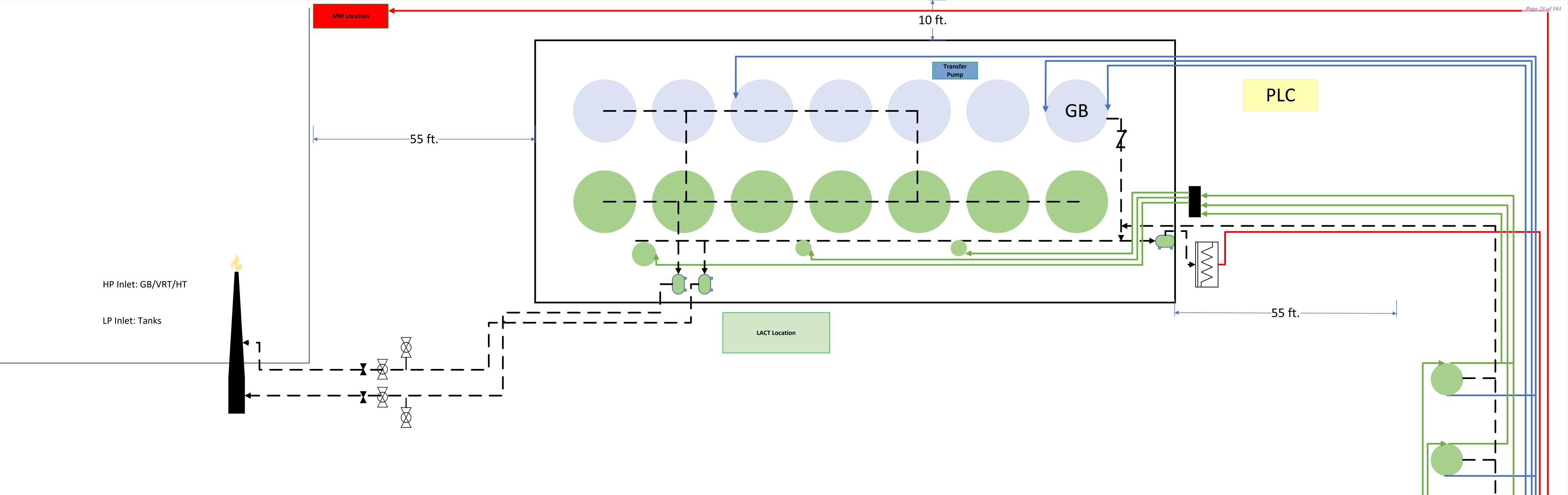
Working, royalty, & overriding interest owners have been notified of the proposal via certified mail (see attached).

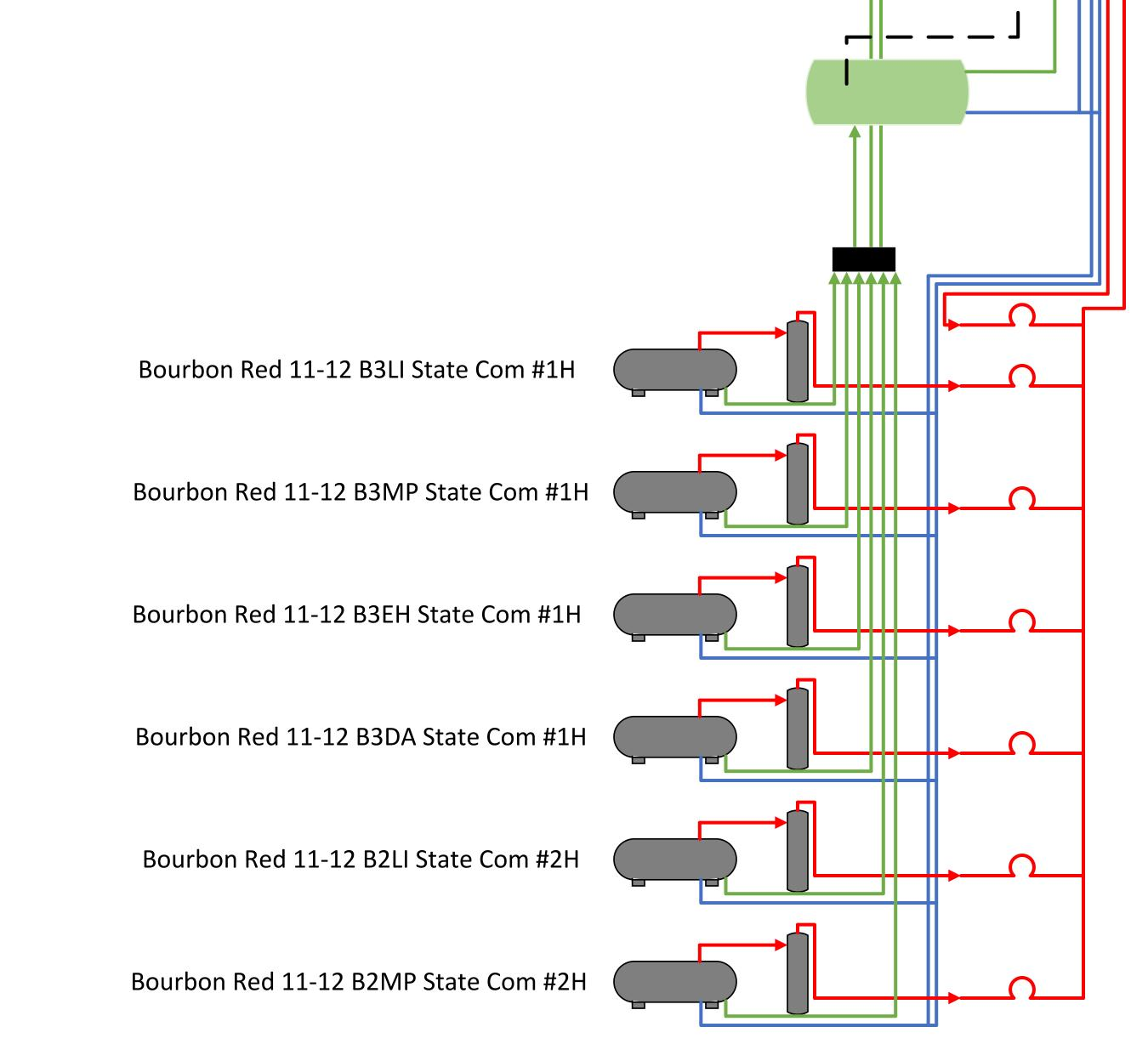
Signed:

Printed Name: Chad Cole Title: Regulatory Specialist Date: 10/28/2021

	XWONW (D)	NEWW (CY	KWINE KBY	NEWE VAN	/E0439 NWWW/ /0/	170007/ NENW	NMME (B)	NENE (A)
	X0064	80156						
No.	I.E.I	SENW (FX	SVINE	SENE	SWWV VEV	SENW (¢	SNAVE.	SENE
	WWSW W	19528E NĚSM (K)	AWVSE (SX)	NESE 6	, www.sw XX	MESNV	E043,970008	MESE
5-48072			E010	510008	0602	20004////		
07	116111	SESN	SWSE 197	SESE (P)	SWISW (M/	SESW	SWSE LOY	1000 SESE







Fac	ility Diagram
Operator	Mewbourne Oil Company
Facility Name	Bourbon Red 11/12 B3LI State Com #1H Battery
Facility Location	SWSW S11, T19S, R28E, Eddy Co. NM
Lease Number	(80 ACRES X006480156)/(80 ACRES E010510008)/(80 ACRES OG02720004)/(40 ACRES E043970008)/(40
Comm Agreement	ACRES E043970007): (100% STATE)
Field	[96413] PALMILLO, BONE SPRING, SOUTHWEST
Wells In Facility	API#
Bourbon Red 11/12 B3LI State Com #1H	30-015-48072

Bourbon Red 11/12 B3MP State Com #1H	30-015-48070
Bourbon Red 11/12 B2LI State Com #2H	30-015-48900
Bourbon Red 11/12 B2MP State Com #2H	30-015-48897
Bourbon Red 11/12 B3DA State Com #1H	30-015-48071
Bourbon Red 11/12 B3EH State Com #1H	30-015-48073



# Meter Breakdown:

360 ft.

Seps:

6 - 2" Vortex Meters (Oil)

2 - 3" Mag Meters (Water)

4 - 2" Mag Meters (Water)
1 - 3" w/TF (Gas Sales)
5 - 3" w/XMV (Gas Sales)
1 - 2" w/XMV (VRU Gas)
6 - 1000 PSI PT

# Heaters: 3 - 2" Vortex Meters (Oil)

3 - 3" Mag Meters (Water)

Tanks: 2 – 300 psi PTs

# Equipment List:

Transfer Pump: 3" x 1.5" x 13" (9.125 trim) w/ 100 HP Motor Charge Pump: 6" x 4" x10H" (9.6 trim) w/ 30 HP Motor VRU: 150 HP screw f/ Salado Draw 9 W0CN Flare: Dual Pressure 7.5 HP Blower

 Meter Tube

 Inline Enardos

 Scrubber Pot

 Tank Relief Valve

 Back Pressure Valve

 Screw VRU

 Screw VRU

 HT Booster

 Header

Ν

7 - OT Probes

3 – WT Probes

Tuning Forks: 3

Flare Line from tanks: 1 – 24 oz PT Check Valve

# **Carlsbad Current Argus.**

#### Holland & Hart LLP

DEC 08 2022

## Affidavit of Publication Ad # 0005500930 This is not an invoice

#### HOLLAND AND HART POBOX 2208

#### SANTA FE, NM 87504

I, a legal clerk of the **Carlsbad Current Argus**, a newspaper published daily at the City of Carlsbad, in said county of Eddy, state of New Mexico and of general paid circulation in said county; that the same is a duly qualified newspaper under the laws of the State wherein legal notices and advertisements may be published; that the printed notice attached hereto was published in the regular and entire edition of said newspaper and not in supplement thereof in editions dated as follows:

11/29/2022

Legal Clerk

Subscribed and sworn before me this November 29,

2022

State of W. County of Brown NOTARY PUBLIC

-7585

My commission expires

#### Legal Notice (Publication)

To: All affected parties, including: Devon Energy Production Company, L.P.; EOG Resources, Inc.; Premier Oil & Gas, Inc.; RSC Resources, LP; XTO Delaware Basin, LLC; XTO Permian, LLC; OXY Y-1 Company; Kerr-McGee Oil & Gas Onshore LP; CL&F Operating, LLC; LRF Jr., LLC; COG Operating LLC; Chi Energy, Inc.; Yates Brothers, a partnership; Successors and assigns of John Thoma; Jastrow Family Oil & Gas, LLC; ARB-SRP PC I BPEOR NM, L.L.C.; ARB-SRP PC II BPEOR NM, L.L.C.; ARB-RMB PC BPEOR NM, L.L.C.; ARB-LMB PC I BPEOR NM, L.L.C.; ARB-LMB PC II BPEOR NM, L.L.C.; and EPB-PC I BPEOR NM, L.L.C.

Application of Mewbourne Oil Company for administrative approval to surface commingle (lease) oil and gas production from spacing units comprised of the S/2 of Sections 11 and 12, Township 19 South, Range 28 East, NMPM, Eddy County, New Mexico (the "Lands"). Mewbourne Oil Company (OGRID No. 14744), pursuant to 19.15.12.10 NMAC, seeks administrative approval to surface commingle (lease) diversely owned oil and gas production at the Bourbon Red 11/12 Tank Battery insofar as all existing and future infill wells drilled in the following spacing units:


(a) The 320-acre spacing unit comprised of the N/2 S/2 of Sections 11 and 12, Township 19 South, Range 28 East, in the Palmillo; Bone Spring, Southwest [96413] – currently dedicated to the **Bourbon Red 11/12 B3LI State Com #1H** (API No. 30-15-48072);

(b) The 320-acre spacing unit comprised of the S/2 S/2 of Sections 11 and 12, Township 19 South, Range 28 East, in the Palmillo; Bone Spring, Southwest [96413] – currently dedicated to the Bourbon Red 11/12 B3MP State Com #1H (API No, 30-15-48070); and

(c) Pursuant to 19.15.12.10.C(4)(g), future Palmillo; Bone Spring, Southwest [96413] spacing units connected to the Bourbon Red 11/12 Tank Battery with notice provided only to the owners of interests to be added.

Any objection to this application must be filed in writing within twenty days from date of publication with the New Mexico Oil Conservation Division, 1220 South St. Francis Drive, Santa Fe, New Mexico, 87505. If no objection is received within this twenty-day period, this application may be approved administratively by the Division: If you have any questions about this application, please contact Chad Cole, Mewbourne Oil Company, (575) 393-5905 or ccole@mewbourne.com.

#5500930, Current Argus, Nov. 29, 2022



Ad # 0005500930 PO #: Application of Mewbourne Oil Company # of Affidavits1

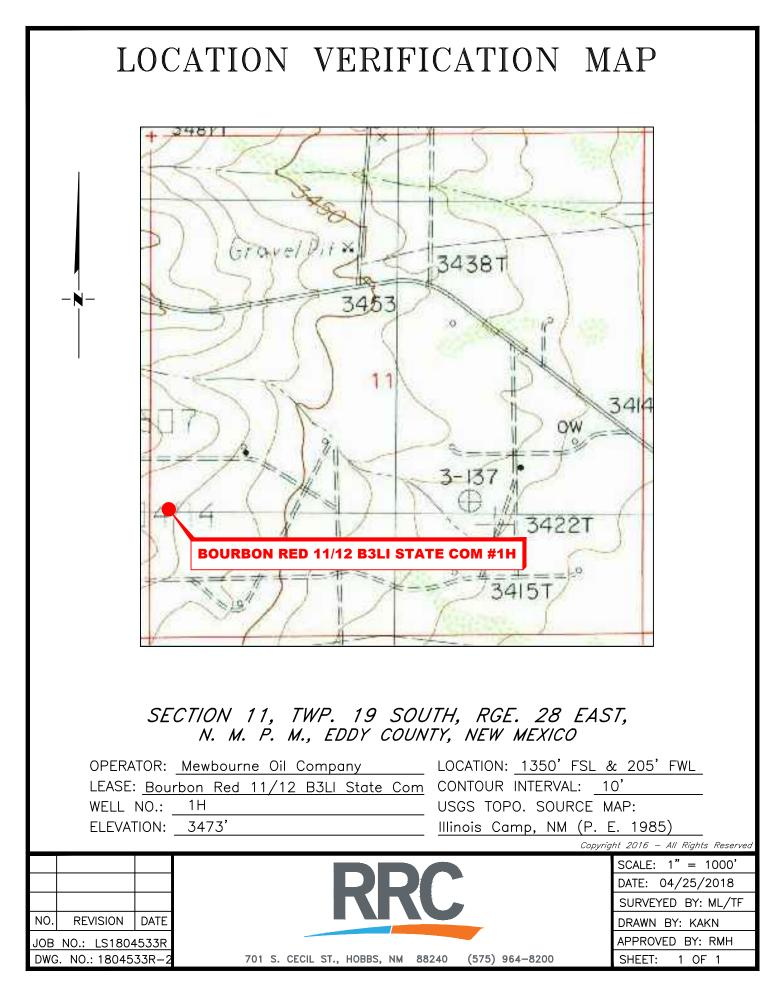
This is not an invoice

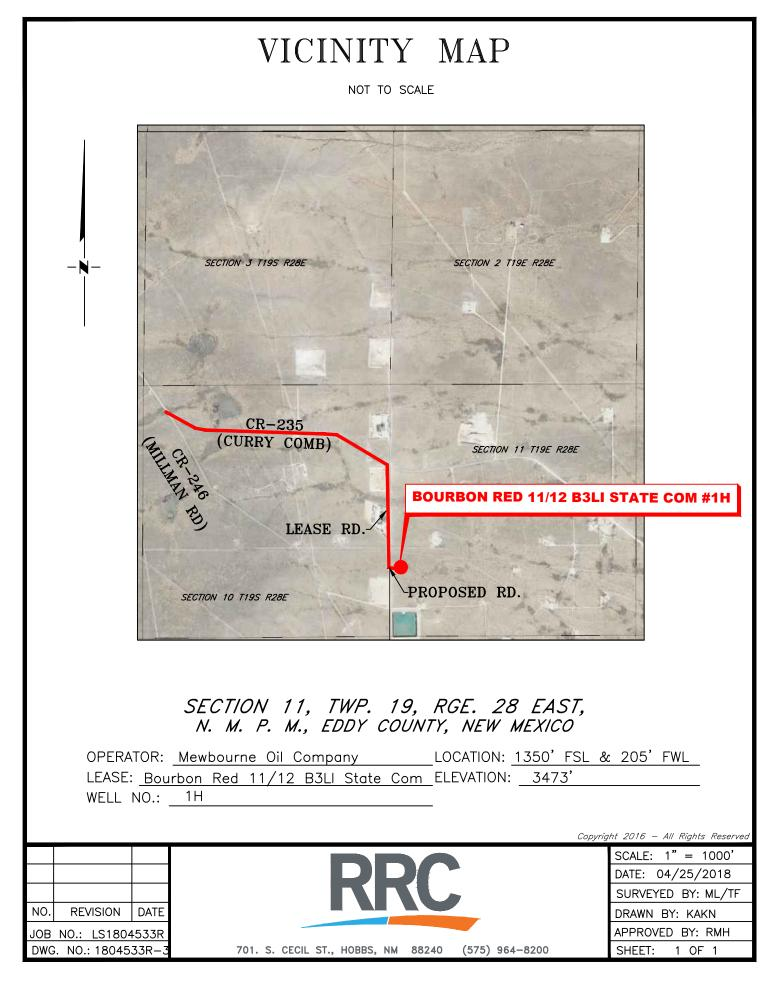
Phone: (575) <u>District II</u> 811 S. First S Phone: (575) <u>District III</u> 1000 Rio Bra Phone: (505) <u>District IV</u> 1220 S. St. Fr	ch Dr., Hobbs, 393-6161 Fa St., Artesia, NN 748-1283 Fax 1208 Road, Azt 334-6178 Fax rancis Dr., San 476-3460 Fax	x: (575) 393-( 4 88210 : (575) 748-9 ec, NM 8741 : (505) 334-6 ta Fe, NM 87	720 0 170 7505	Energ		conservation rals & Natura CONSERVA 1220 South	ew Mexico al Resources De ATION DIVISIO St. Francis Dr. NM 87505	1	Su	bmit one	Form C-102 vised August 1, 2011 e copy to appropriate District Office MENDED REPORT
				WELL L	OCATIO	ON AND AC	REAGE DEDIC	CATION PLA	Т		
	1	API Numbe	r		<sup>2</sup> Pool Cod	le		<sup>3</sup> Pool Na	me		
4	Property Cod	e		DOI	BOURBON RED 11/12 B3LI STATE COM					<sup>6</sup> Well Number <b>1 H</b>	
	TO CDID N	10		BUU							
	7 OGRID N	Ю.			<sup>8 Operator Name</sup> MEWBOURNE OIL COMPANY					9	Elevation 3473'
					10115 0						0410
						<sup>10</sup> Surface					
UL o	or lot no.	Section	Township	Range	Lot Idn	Feet from the	North/South line	Feet From the	East/We	est line	County
	I	11	19S	28E		1350	SOUTH	205	WE	ST	EDDY
				11 ]	Bottom 1	Hole Location	n If Different Fr	om Surface			
UL o	UL or lot no. Section Township			Range	Lot Idn	Feet from the	North/South line	Feet from the	East/We	est line	County
1	L	12	19S	28E		1900	SOUTH	100	EAS	ST	EDDY
12 Ded	dicated Acres	13 Joint	or Infill 1	4 Consolidation	Code 15	Order No.	•				

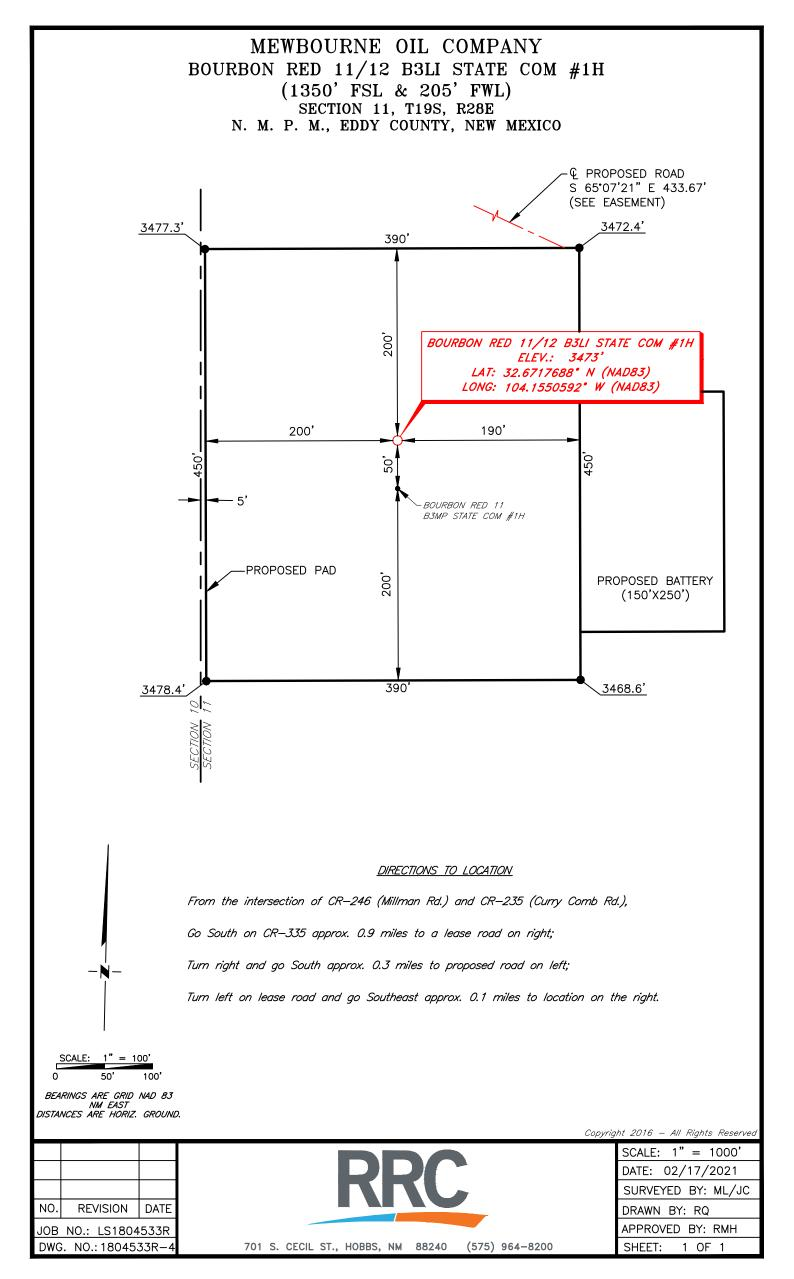
No allowable will be assigned to this completion until all interest have been consolidated or a non-standard unit has been approved by the division.

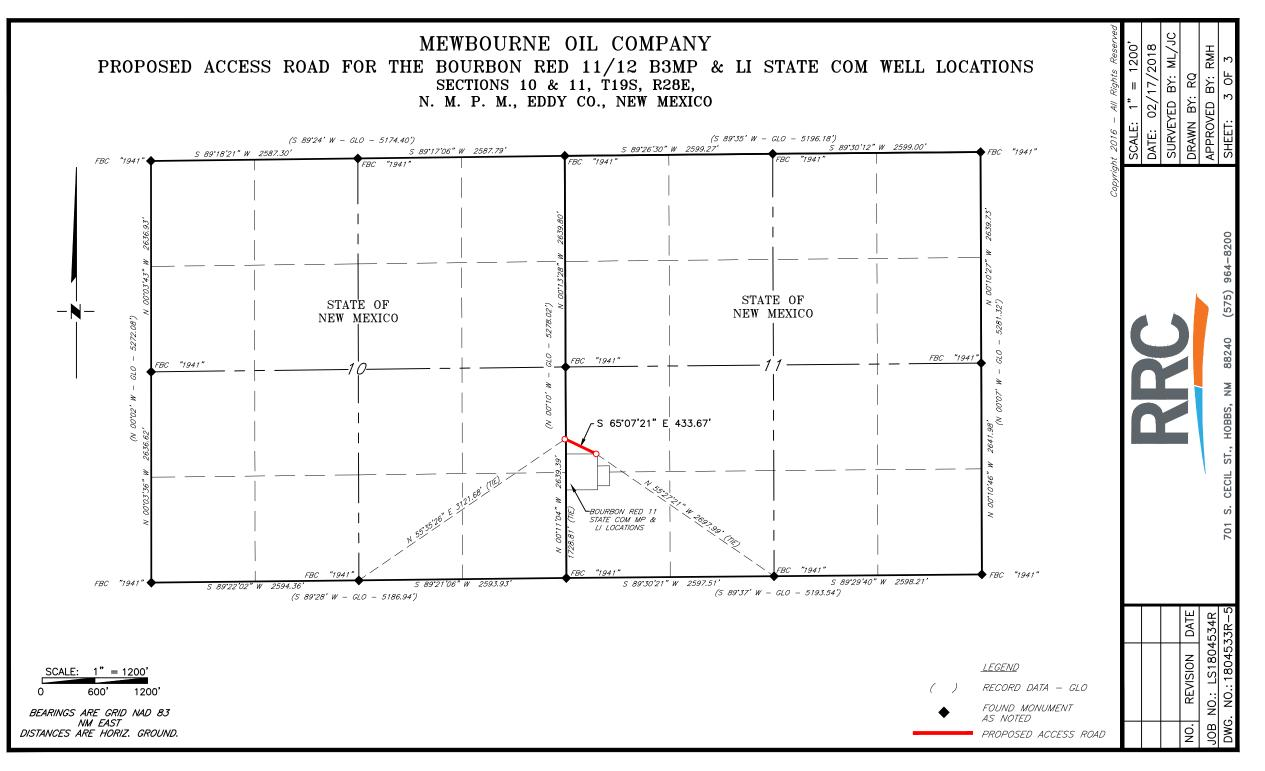
	16 <u>GEODETIC DATA</u> NAD 83 GRID - NM EAST <u>SURFACE LOCATION</u> N 608166.6 - E 596193.7 LAT: 32.6717688' N LONG: 104.1550592' W <u>BOTTOM HOLE</u> N 608826.7 - E 606289.3 LAT: 32.6735321' N LONG: 104.1222459' W	CORNER DATA NAD 83 GRID – NM EAST A: FOUND BRASS CAP "1941" N 606815.2 – E 595993.1 B: FOUND BRASS CAP "1941" N 609454.0 – E 595984.6 C: FOUND BRASS CAP "1941" N 612093.1 – E 595974.2 D: FOUND BRASS CAP "1941"	<ul> <li>G: FOUND BRASS CAP "1941" N 612224.9 – E 606365.7</li> <li>H: FOUND BRASS CAP "1941" N 609588.9 – E 606388.4</li> <li>I: FOUND BRASS CAP "1941" N 606928.4 – E 606391.3</li> <li>J: FOUND BRASS CAP "1941" N 606894.9 – E 603787.9</li> </ul>	<sup>17</sup> <b>OPERATOR CERTIFICATION</b> I hereby certify that the information contained herein is true and complete to the best of my knowledge and belief, and that this organization either owns a working interest or unleased mineral interest in the land including the proposed bottom hole location or has a right to drill this well at this location pursuant to a contract with an owner of such a mineral or working interest, or to a voluntary pooling agreement or a compulsory pooling order heretofore entered by the division.
0	5 89°26'30" W 2599.27' 5 89°30'	N 612118.4 – E 598572.7 E: FOUND BRASS CAP "1941" N 612140.9 – E 601171.0 F: FOUND BRASS CAP "1941" N 612183.7 – E 603768.0	<ul> <li>K: FOUND BRASS CAP "1941" N 606860.6 - E 601187.3</li> <li>L: FOUND BRASS CAP "1941" N 606837.6 - E 598589.8</li> <li>M: FOUND BRASS CAP "1941" N 609501.9 - E 601179.0</li> <li>W 2597.99' S 89'05'29" W 2598.65'</li> </ul>	Signature     Date       Printed Name
2639.39'@ N 00°13'28" W 2639.80'	 	12 W 2599.00 S 89 03 21	$ \begin{array}{c ccccccccccccccccccccccccccccccccccc$	<sup>18</sup> SURVEYOR CERTIFICATION I hereby certify that the well location shown on this plat was plotted from field notes of actual surveys made by me or under my supervision, and that the same is true and correct to the best of my belief. 02-17-21 Date of Survey Signature and Seal of Professional Surveys 19680
N 00.11'04" W	S.L.		W 2601.52'(1)5 89'15'45" W 2604.23'	JOB NO.: LS1804533R


Released to Imaging: 1/20/2023 4:04:21 PM

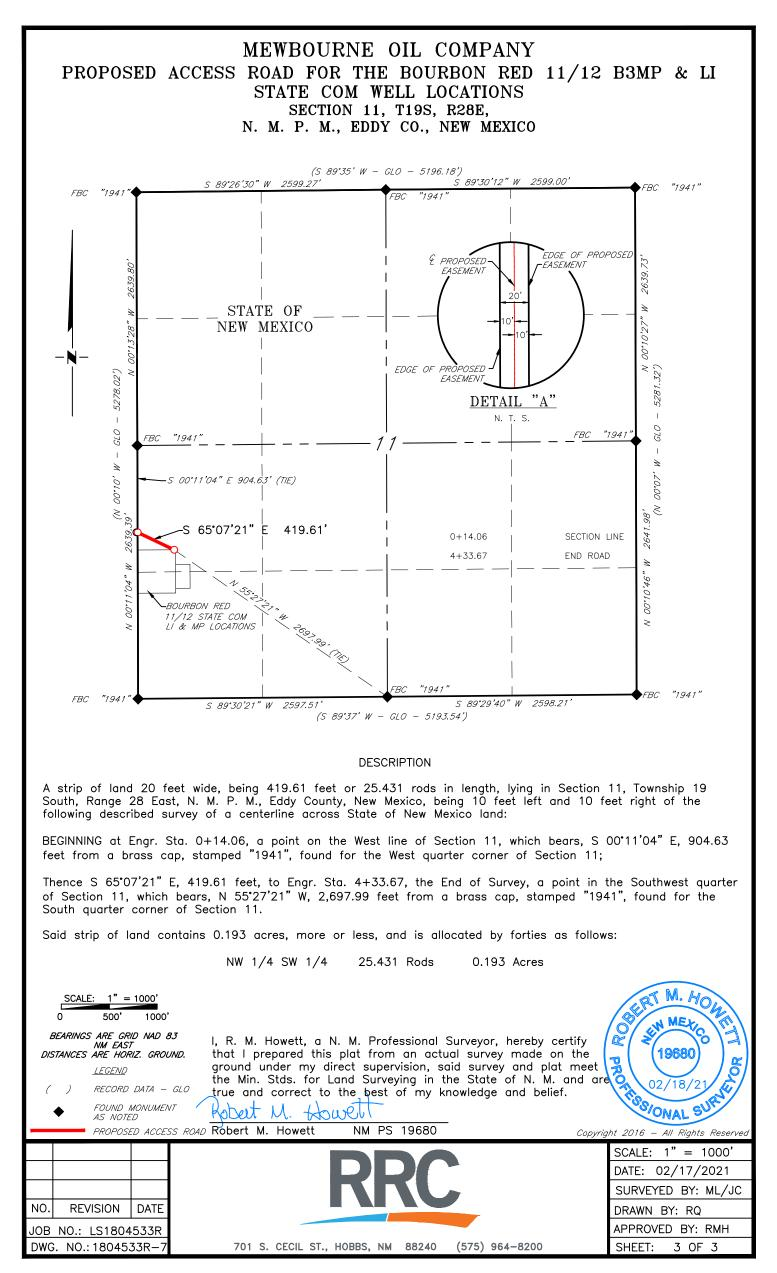


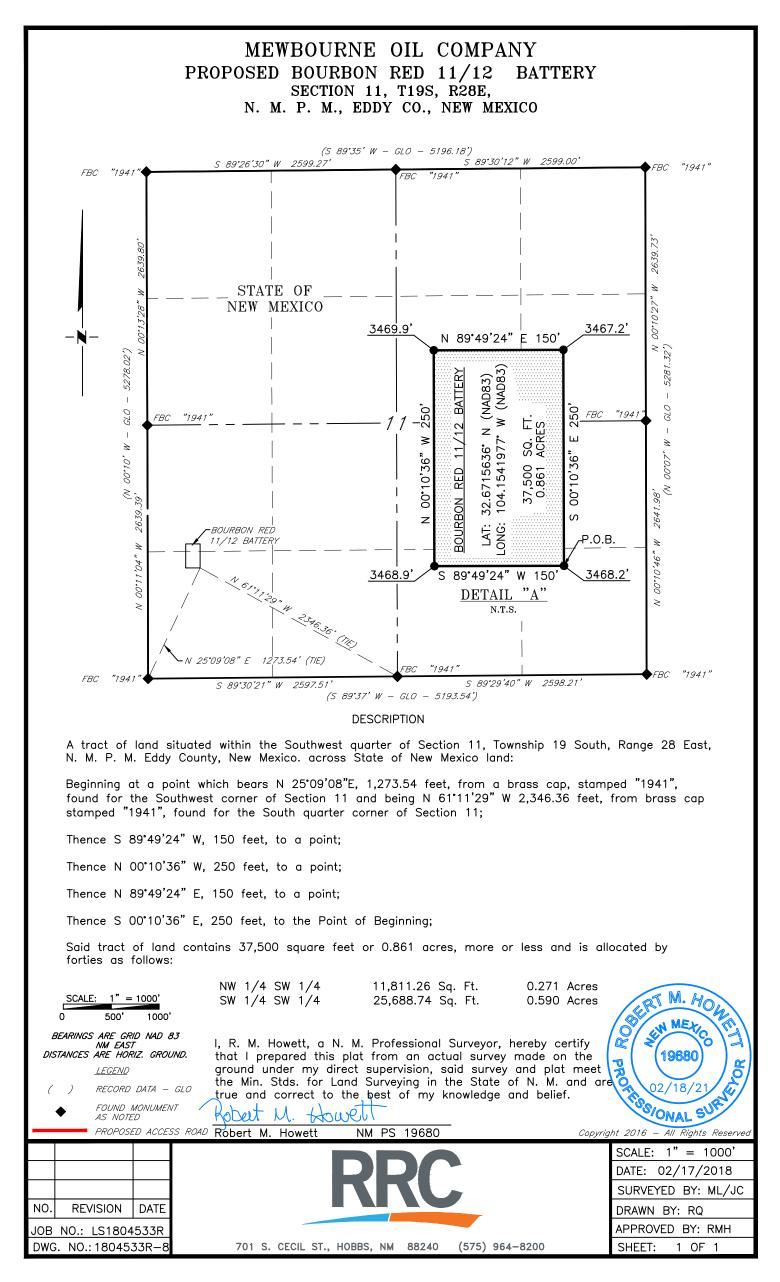












1625 Phor Dist 811 Phor Dist 1000 Phor Dist 1220	bistrict I 625 N. French Dr., Hobbs, NM 88240 hone: (575) 393-6161 Fax: (575) 393-0720 <u>istrict II</u> 11 S. First St., Artesia, NM 88210 hone: (575) 748-1283 Fax: (575) 748-9720 <u>istrict III</u> 000 Rio Brazos Road, Aztee, NM 87410 hone: (505) 334-6178 Fax: (505) 334-6170 <u>vistrict IV</u> 220 S. St. Francis Dr., Santa Fe, NM 87505 hone: (505) 476-3460 Fax: (505) 476-3462					inerals & N DIL CONSE 1220 S	atura RVA outh	ew Mexico Il Resources De ATION DIVISIO St. Francis Dr. NM 87505	-	Su	bmit one	Form C- vised August 1, 2 e copy to appropr District Of MENDED REPC	2011 riate fice
				WELL I	LOCA	TION AND	ACE	REAGE DEDIC	CATION PLA	Т			
	1	API Numbe	r		<sup>2</sup> Pool Code <sup>3</sup>				<sup>3</sup> Pool Na	me			1
						<sup>5</sup> Property Name							
	<sup>4</sup> Property Co	de		DO							<sup>6</sup> Well Number <b>1 H</b>		
				BO	URBU		N RED 11/12 B3MP STATE COM						4
	7 OGRID 1	NO.			м	1	<sup>8</sup> Operator Name CWBOURNE OIL COMPANY				<sup>9</sup> Elevation <b>3474</b>		
					191							5474	
						<sup>10</sup> Sur	face	Location					_
	UL or lot no.	Section	Townsh	ip Range	Lot	Idn Feet from	m the	North/South line	Feet From the	East/W	est line	County	
	М	11	19S	28E		130	0	SOUTH	205	WE	ST	EDDY	
			11	Botto	m Hole Loc	ation	If Different Fr	om Surface					
	UL or lot no.	Section	Townsh	ip Range	Lot	Idn Feet from	m the	North/South line	Feet from the	East/W	est line	County	1
	Р	12	19S	28E		50	)	SOUTH	100	EA	ST	EDDY	
	12 Dedicated Acres	s 13 Joint	or Infill	14 Consolidati	on Code	15 Order No.						*	1
						1							_

No allowable will be assigned to this completion until all interest have been consolidated or a non-standard unit has been approved by the division.

	16 <u>GEODETIC DATA</u> NAD 83 GRID - NM EAST <u>SURFACE LOCATION</u> N 608116.7 - E 596193.8 LAT: 32.6716314* N LONG: 104.1550590* W <u>BOTTOM HOLE</u> N 607427.0 - E 606290.8 LAT: 32.6696849* N LONG: 104.1222501* W	CORNER DATA NAD 83 GRID – NM EAST A: FOUND BRASS CAP "1941" N 606815.2 – E 595993.1 B: FOUND BRASS CAP "1941" N 609454.0 – E 595984.6 C: FOUND BRASS CAP "1941" N 612093.1 – E 595974.2 D: FOUND BRASS CAP "1941"	<ul> <li>G: FOUND BRASS CAP "1941" N 612224.9 - E 606365.7</li> <li>H: FOUND BRASS CAP "1941" N 609588.9 - E 606388.4</li> <li>I: FOUND BRASS CAP "1941" N 606928.4 - E 606391.3</li> <li>J: FOUND BRASS CAP "1941" N 606894.9 - E 603787.9</li> </ul>	<sup>17</sup> <b>OPERATOR CERTIFICATION</b> I hereby certify that the information contained herein is true and complete to the best of my knowledge and belief, and that this organization either owns a working interest or unleased mineral interest in the land including the proposed bottom hole location or has a right to drill this well at this location pursuant to a contract with an owner of such a mineral or working interest, or to a voluntary pooling agreement or a compulsory pooling order heretofore entered by the division.
<u>()</u>	S 89°26'30" W 2599.27' S 89'30	N 612118.4 – E 598572.7 E: FOUND BRASS CAP "1941" N 612140.9 – E 601171.0 F: FOUND BRASS CAP "1941" N 612183.7 – E 603768.0	<ul> <li>K: FOUND BRASS CAP "1941" N 606860.6 - E 601187.3</li> <li>L: FOUND BRASS CAP "1941" N 606837.6 - E 598589.8</li> <li>M: FOUND BRASS CAP "1941" N 609501.9 - E 601179.0</li> <li>W 2597.99' S 89'05'29" W 2598.65'</li> </ul>	Signature     Date       Printed Name
00°13'28" W 2639.80				<sup>18</sup> SURVEYOR CERTIFICATION <sup>6</sup> I hereby certify that the well location shown on this <sup>6</sup> plat was plotted from field notes of actual surveys <sup>8</sup> made by me or under my supervision, and that the <sup>6</sup> same is true and correct to the best of my belief.
00-11'04" W 2639.39'@ N 00"		00'10'46" W 2641.98' N 00'1		NO 02-17-18 Date of Survey Signature and Seal of Proceeding Survey 19680 Certificate Number
>	s 89°30'21" W 2597.51' ()s 89°29	<pre> 2598.21'€S 89*14'34"   </pre>	W 2601.52" US 89°15'45" W 2604.23"	2

Released to Imaging: 1/20/2023 4:04:21 PM

## NEW MEXICO STATE LAND OFFICE

CERTIFICATE OF APPROVAL

#### COMMISSIONER OF PUBLIC LANDS, STATE OF NEW MEXICO

Mewbourne Oil Co Bourbon Red 11 12 B3LI State Com #001H Bone Spring <u>Township: 19 South, Range: 28 East, NMPM</u> Section 11: N2S2 Section 12: N2S2

Eddy County, New Mexico

There having been presented to the undersigned Commissioner of Public Lands of the State on New Mexico for examination, a Communitization Agreement for the development and operation of acreage which is described within the referenced Agreement dated **April 01, 2021**, which has been executed, or is to be executed by parties owning and holding oil and gas leases and royalty interests in and under the property described, and upon examination of said Agreement, the Commissioner finds:

(a) That such agreement will tend to promote the conservation of oil and gas and the better utilization of reservoir energy in sald area.

- (b) That under the proposed agreement, the State of New Mexico will receive its fair share of the recoverable oil or gas in place under its lands in the area.
- (c) That each beneficiary Institution of the State of New Mexico will receive its fair and equitable share of the recoverable oil and gas under its lands within the area.
- (d) That such agreement is in other respects for the best interests of the State, with respect to state lands.

NOW, THEREFORE, by virtue of the authority conferred upon me under Sections 19-10-45, 19-10-46, 19-10-47, New Mexico Statutes Annotated, 1978 Compilation, I, the undersigned Commissioner of Public Lands of the State of New Mexico, for the purpose of more properly conserving the oil and gas resources of the State, do hereby consent to and approve the said Agreement, and any leases embracing lands of the State of New Mexico within the area shall be and the same are hereby amended to conform with the terms thereof, and shall remain in full force and effect according to the terms and conditions of said Agreement. This approval is subject to all of the provisions of the aforesaid statutes.

IN WITNESS WHEREOF, this Certificate of Approval is executed, with seal affixed, this 13th day of October, 2022.

male

of the State of New Mexico

# NM State Land Office Oil, Gas, & Minerals Division

STATE/STATE OR
STATE/FEE
Revised December 2021

### COMMUNITIZATION AGREEMENT

ONLINE Version

KNOW ALL PERSONS BY THESE PRESENTS:

)

API #: 30-0 15 \_ 48072

STATE OF NEW MEXICO )

Well Name: Bourbon Red 11/12 B3LI State Com #1H

COUNTY OF Eddy

THAT THIS AGREEMENT [which is NOT to be used for carbon dioxide or helium] is entered into as of (date before 1<sup>st</sup> production) April 1 \_\_\_\_\_\_, 2021, by and between the parties subscribing, ratifying or consenting hereto, such parties hereinafter being referred to as "Parties hereto";

WHEREAS, the Commissioner of Public Lands of the State of New Mexico is authorized by the Legislature, as set forth in Sec. 19-10-53, New Mexico Statutes, Annotated, 1978, in the interest of conservation of oil & gas and the prevention of waste to consent to and approve the development or operation of State Trust Lands under agreements made by lessees of oil & gas leases thereon, jointly or severally with other oil & gas lessees of State Trust Lands, or oil and gas lessees or mineral owners of privately owned or fee lands, for the purpose of pooling or communitizing such lands to form a proration unit or portion thereof, or well-spacing unit, pursuant to any order, rule or regulation of the New Mexico Oil Conservation Division of the New Mexico Energy, Minerals and Natural Resources Department where such agreement provides for the allocation of the production of oil or gas from such pools or communitized areas on an acreage or other basis found by the Commissioner of Public Lands to be fair and equitable.

WHEREAS, the parties hereto, own working, royalty, or other leasehold interests or operating rights under the oil and gas leases and lands subject to this agreement, and all such State leases are required to remain in good standing and compliant with State laws, rules & regulations, which leases are more particularly described in the schedule attached hereto, marked Exhibit "A" and made a part hereof, for all purposes; and

WHEREAS, said leases, insofar as they cover the Bone Spring

formation or pool as defined by the NMOCD, as further described on Exhibit "A" (hereinafter referred to as "said formation") in and under the land hereinafter described cannot be independently developed and operated in conformity with the well spacing program established for such formation in and under said lands; and

WHEREAS, the parties hereto desire to communitize and pool their respective interests in said leases subject to this agreement for the purpose of developing, operating and producing hydrocarbons in the said formation in and under the land hereinafter described subject to the terms hereof.

ONLINE version December 9, 2021 State/State

1

NOW THEREFORE, in consideration of the premises and the mutual advantages to the parties hereto, it is mutually covenanted and agreed by and between the undersigned as follows:

1. The lands covered by this agreement (hereinafter referred to as the "communitized area") are described as follows:

Subdivisions: N/2S/2

0f Sect(s): 11 & 12	_Twp: <u>19S</u> Rng: <u>28E</u> NMPM	Eddy	 County, NM

Containing <u>320</u> acres, more or less. It is the judgment of the parties hereto that the communitization, pooling and consolidation of the aforesaid land into a single unit for the development and production of hydrocarbons from the said formation in and under said land is necessary and advisable in order to properly develop and produce the hydrocarbons in the said formation beneath the said land in accordance with the well spacing rules of the Oil Conservation Division of the New Mexico Energy, Minerals and Natural Resources Department, and in order to promote the conservation of the hydrocarbons in and that may be produced from said formation in and under said lands, and would be in the public interest;

AND, for the purposes aforesaid, the parties hereto do hereby communitize for proration or spacing purposes only the leases and depths described in Exhibit "A" hereto insofar as they cover hydrocarbons within and that may be produced from the said formation (hereinafter referred to as "communitized substances") beneath the above-described land, into a single communitization, for the development, production, operation and conservation of the hydrocarbons in said formation beneath said lands.

Attached hereto and made a part of this agreement for all purposes, is Exhibit A showing the acreage, depths communitized and ownership (Lessees of Record) of all leases within the communitized area.

2. The communitized area shall be developed and operated as an entirety with the understanding and agreement between the parties hereto that all communitized substances produced therefrom shall be allocated among the leases described in Exhibit "A" hereto in the proportion that the number of surface acres covered by each of such leases and included within the communitized area bears to the total number of acres contained in the communitized area.

3. Subject to Paragraph 5, the royalties payable on communitized substances allocated to the individual leases and the rentals provided for in said leases shall be determined and paid in the manner and on the basis prescribed in each of said leases. Except as provided for under the terms and provisions of the leases described in Exhibit "A" hereto or as herein provided to the contrary, the payment of rentals under the terms of said leases shall not be affected by this agreement; and except as herein modified and changed or heretofore amended, the oil and gas leases subject to this agreement shall remain in full force and effect as originally issued and amended.

ONLINE version December 9, 2021 State/State

4. <u>Mewbourne Oil Company</u> shall be the Operator of the said communitized area and all matters of operation shall be determined and performed by <u>Mewbourne Oil Company</u>.

5. The State of New Mexico hereafter is entitled to the right to take in kind its share for the communitized substances allocated to such tract, and Operator shall make deliveries of such royalty share taken in kind in conformity with applicable contracts, laws, and regulations.

6. There shall be no obligation upon the parties hereto to offset any well or wells situated on the tracts of land comprising the communitized area, nor shall the Operator be required to measure separately the communitized substances by reason of the diverse ownership of the separate tracts of land comprising the said communitized area; provided, however, that the parties hereto shall not be released from their obligation to protect the communitized area from drainage of communitized substances by wells which may be drilled within offset distance (as that term is defined) of the communitized area.

7. The commencement, completion, and continued operation or production of a well or wells of communitized substances on the communitized area shall be considered as the commencement, completion, continued operation or production as to each of the leases described in Exhibit "A" hereto.

8. The production of communitized substances and disposal thereof shall be in conformity with the allocations, allotments, and quotas made or fixed by any duly authorized person or regulatory body under applicable Federal or State laws. This agreement shall be subject to all applicable Federal and State laws, executive orders, rules and regulations affecting the performance of the provisions hereof, and no party hereto shall suffer a forfeiture or be liable in damages for failure to comply with any of the provisions of this agreement if compliance is prevented by or if such failure results from compliance with any such laws, orders, rules and regulations.

9. This agreement shall be effective as of the date hereinabove written upon execution by the necessary parties, notwithstanding the date of execution, and upon approval by the Commissioner of Public Lands, shall remain in full force and effect for a period of one year from the date hereof and as long thereafter as communitized substances are produced from the communitized area in paying quantities, and so long as all State leases remain in good standing with all State laws, rules, and regulations; provided, that this agreement shall not expire if there is a well capable of producing gas in paying quantities located upon some part of the communitized area, if such a well is shut-in due to the inability of the Operator to obtain a pipeline connection or to market the gas therefrom, and if either: (a) a shut-in royalty has been timely and properly paid pursuant to the provisions of one of the State of New Mexico oil and gas leases covering lands subject to this agreement is in its primary term (if a five-year lease), or in its primary or secondary term (if a ten-year lease), or is held by production from another well. Provided further, however, that prior to production in paying quantities from the communitized is from the communitized form another well.

ONLINE version December 9, 2021 State/State

area, and upon fulfillment of all requirements of the Commissioner of Public Lands with respect to any dry hole or abandoned well drilled upon the communitized area, this agreement may be terminated at any time by mutual agreement of the parties hereto. This agreement shall not terminate upon cessation of production of communitized substances if, within sixty (60) days thereafter, reworking or drilling operations on the communitized area are commenced and are thereafter conducted with reasonable diligence. As to State Trust Lands, written notice of intention to commence such operations shall be filed with the Commissioner of Public Lands within thirty (30) days after the cessation of such production, and a report of the status of such operations shall be made by the Operator to the Commissioner every thirty (30) days, and the cessation of such operations for more than twenty (20) consecutive days shall be considered as an abandonment of such operations as to any lease from the State of New Mexico included in this agreement.

Operator will furnish the Oil Conservation Division of the New Mexico Energy, Minerals 10. and Natural Resources Department, and the Commissioner of Public Lands of the State of New Mexico, with any and all reports, statements, notices and well logs and records which may be required under the laws and regulations of the State of New Mexico.

It is agreed between the parties hereto that the Commissioner of Public Lands, or his duly 11. authorized representatives, shall have the right of supervision over all operations under the communitized area to the same extent and degree as provided in the oil and gas leases described in Exhibit "A" hereto and in the applicable oil and gas regulations of the State of New Mexico.

If any order of the Oil Conservation Division of the New Mexico Energy Minerals and 12. Natural Resources Department, upon which this agreement is predicated or based is in anyway changed or modified, then in such event said agreement is likewise modified to conform thereto.

This agreement may be executed in any number of counterparts, no one of which needs to 13. be executed by all parties, or may be ratified or consented to by separate instruments, in writing, specifically referring hereto, and shall be binding upon all parties who have executed such a counterpart, ratification or consent hereto with the same force and effect as if all parties had signed the same document.

This agreement shall be binding upon the parties hereto and shall extend to and be binding 14. upon their respective heirs, executors, administrators, successors and assigns.

IN WITNESS WHEREOF, the parties hereto have executed this agreement as of the day and year OPERATOR: \_\_\_\_\_ first above written.

ONLINE version December 9, 2021 State/State

IN WITNESS WHEREOF, the parties hereto have executed this agreement as of the day and year first above written.

MEWBOURNE OIL COMPANY (Operator and Working Interest Owner)

By: Cmy mite

Corey Mitchell, Attorney-in-Fact

**XTO DELAWARE BASIN, LLC** (Record Title & Working Interest Owner)

By:

Angie Repka - Land Manager-Permian-Delaware Basin, Attorney-in-Fact

XTO ENERGY INC, on behalf of **XTO PERMIAN, LLC** (Working Interest Owner)

By:

Angie Repka, Land Manager-Permian-Delaware Basin, Attorney-in-Fact

DEVON EXPLORATION AND PRODUCTION COMPANY, L.P. (Working Interest Owner)

By:

Catherine Lebsack, Vice President

EOG RESOURCES, INC.

(Record Title & Working Interest Owner)

By:

Name:

Title:

5055 2Eb - 3 WH 3: 32

IN WITNESS WHEREOF, the parties hereto have executed this agreement as of the day and year first above written.

# MEWBOURNE OIL COMPANY

(Operator and Working Interest Owner)

By:\_\_\_\_\_ Corey Mitchell, Attorney-in-Fact

**XTO DELAWARE BASIN, LLC** (Record Title & Working Interest Owner)

By:

Angie Repka - Land Manager-Permian-Delaware Basin, Attorney-in-Fact

**XTO ENERGY INC, on behalf of XTO PERMIAN, LLC** (Working Interest Owner)

By:

Angie Repka, Lund Manager-Permian-Delaware Basin New Mexico, Attorney-in-Fact

# DEVON ENERGY PRODUCTION COMPANY, L.P.

(Working Interest Owner)

By:\_\_\_\_\_ Catherine Lebsack, Vice President

**EOG RESOURCES, INC.** (Record Title & Working Interest Owner)

By:\_\_\_\_\_

Name: \_\_\_\_\_\_

Title: \_\_\_\_\_

IN WITNESS WHEREOF, the parties hereto have executed this agreement as of the day and year first above written.

# MEWBOURNE OIL COMPANY

(Operator and Working Interest Owner)

By: \_\_\_\_\_ Corey Mitchell, Attorney-in-Fact

**XTO DELAWARE BASIN, LLC** (Record Title & Working Interest Owner)

By: \_\_\_\_\_\_\_ Angie Repka - Land Manager-Permian-Delaware Basin, Attorney-in-Fact

**XTO ENERGY INC, on behalf of XTO PERMIAN, LLC** (Working Interest Owner)

By:\_\_

Angie Repka, Land Manager-Permian-Delaware Basin, Attorney-in-Fact

DEVON ENERGY PRODUCTION COMPANY, L.P.

(Working Interest Owner)

eboack By: Cothesine (

Catherine Lebsack, Vice President

EOG RESOURCES, INC. (Record Title & Working Interest Owner)

By:	
Dy	

Name: \_\_\_\_\_

Title: \_\_\_\_\_

56:6 WW 6- d352202

IN WITNESS WHEREOF, the parties hereto have executed this agreement as of the day and year first above written.

### MEWBOURNE OIL COMPANY

(Operator and Working Interest Owner)

By:

Corey Mitchell, Attorney-in-Fact

#### **XTO DELAWARE BASIN, LLC**

(Record Title & Working Interest Owner)

By:

Angie Repka - Land Manager-Permian-Delaware Basin, Attorney-in-Fact

**XTO ENERGY INC, on behalf of XTO PERMIAN, LLC** (Working Interest Owner)

By:

Angie Repka, Land Manager-Permian-Delaware Basin, Attorney-in-Fact

**DEVON EXPLORATION AND PRODUCTION COMPANY, L.P.** (Working Interest Owner)

By: \_\_\_\_\_\_ Catherine Lebsack, Vice President

EOG RESOURCES, INC. (Record Title & Working Interest Owner) By: Name: Matthew W. Smith Title: Agent + Attorney-in-Fact CZ

5053 2Eb - 8 WH 8- 32

**PREMIER OIL & GAS, INC.** (Working Interest Owner)

By Kenneth C. Jones, President

RSC RESOURCES, LP By: Cogent Energy, Inc., its General Partner (Working Interest Owner)

By:\_\_\_\_\_ Randall S. Cate, President

**COG OPERATING LLC** (Record Title Owner)

By:\_\_\_\_\_ Mark A. Carter, Attorney-in-Fact

**STEVE SELL** (Record Title Owner)

By: Steve Sell

WPX ENERGY PERMIAN, LLC (Record Title Owner)

By:\_\_\_\_\_ Justin R. Hall, Attorney-in-Fact

5055 2Eb - 6 WH 8- 32

**PREMIER OIL & GAS, INC.** (Working Interest Owner)

By:\_\_\_\_\_ Kenneth C. Jones, President

RSC RESOURCES, LP By: Cogent Energy, Inc., its General Partner (Working Interest Owner)

Randall S. Kate, President

COG OPERATING LLC (Record Title Owner)

By:

By:

Mark A. Carter, Attorney-in-Fact

**STEVE SELL** (Record Title Owner)

By:\_\_

Steve Sell

WPX ENERGY PERMIAN, LLC

(Record Title Owner)

By:\_

Justin R. Hall, Attorney-in-Fact

**PREMIER OIL & GAS, INC.** (Working Interest Owner)

By:\_\_\_\_\_ Kenneth C. Jones, President

RSC RESOURCES, LP By: Cogent Energy, Inc., its General Partner (Working Interest Owner)

By: Randall S. Cate, President

**COG OPERATING LLC** (Record Title Owner)

pman By: Jut K. UL

Justin K. Williams, Attorney-in-Fact

STEVE SELL (Record Title Owner)

By:\_\_\_\_\_ Steve Sell

WPX ENERGY PERMIAN, LLC (Record Title Owner)

By:\_\_\_\_\_ Justin R. Hall, Attorney-in-Fact

5055 2Eb - 8 WH 8- 32

**PREMIER OIL & GAS, INC.** (Working Interest Owner)

By:\_\_\_\_\_ Kenneth C. Jones, President

RSC RESOURCES, LP By: Cogent Energy, Inc., its General Partner (Working Interest Owner)

By:\_\_\_\_\_ Randall S. Cate, President

COG OPERATING LLC (Record Title Owner)

By:

Mark A. Carter, Attorney-in-Fact

STEVE SELL

(Record Title Owner)

By: Steve St

WPX ENERGY PERMIAN, LLC (Record Title Owner)

By:

Justin R. Hall, Attorney-in-Fact

5055 2Eb - 6 WW 8: 32

**PREMIER OIL & GAS, INC.** (Working Interest Owner)

By:\_\_\_\_\_ Kenneth C. Jones, President

RSC RESOURCES, LP By: Cogent Energy, Inc., its General Partner (Working Interest Owner)

By:\_\_\_\_\_ Randall S. Cate, President

**COG OPERATING LLC** (Record Title Owner)

By:\_\_\_\_\_ Mark A. Carter, Attorney-in-Fact

STEVE SELL (Record Title Owner)

By:\_\_\_\_\_ Steve Sell

WPX ENERGY PERMIAN, LLC (Record Title Owner) By:\_\_\_\_\_\_ Lindsey Miles, Land Manager

56:6 WW 6- das 2202

MARATHON OIL PERMIAN LLC (Record Title Owner)

By:\_\_\_\_\_

Clayton Rule, Attorney-in-Fact

BP AMERICA PRODUCTION COMPANY (Record Title Owner)

By:\_\_\_\_\_

Name:

Title:


5055 2Eb - 6 WW 8: 32

Released to Imaging: 1/20/2023 4:04:21 PM

STATE OF TEXAS )

COUNTY OF MIDLAND

This instrument was acknowledged before me this 25<sup>th</sup> day of <u>March</u> 2021, by Drew Robison, Attorney-in-Fact of **Mewbourne Oil Company**, a Delaware corporation on behalf of said corporation.



)

Wilse Notary arup 11,000 My Commission expires

# STATE OF TEXAS

# COUNTY OF HARRIS

This instrument was acknowledged before me this \_\_\_\_\_ day of \_\_\_\_\_ 2021 by Angie Repka-Land Manager-Permian-Delaware Basin as Attorney-in-Fact of **XTO Delaware Basin**, LLC, a \_\_\_\_\_\_ limited liability company on behalf of said limited liability company.

Notary Public

My Commission expires

### STATE OF TEXAS

# COUNTY OF HARRIS

This instrument was acknowledged before me this \_\_\_\_\_ day of \_\_\_\_\_ 2021 by Angie Repka-Land Manager-Permian-Delaware Basin as Attorney-in-Fact of XTO Energy, Inc., on behalf of XTO Permian, LLC, a \_\_\_\_\_ limited liability company on behalf of said limited liability company.

Notary Public	5055 2Eb
My Commission expires	0.10

STATE OF TEXAS	)
	)ss
COUNTY OF MIDLAND	)

This instrument was acknowledged before me this \_\_\_\_\_ day of \_\_\_\_\_ 2021, by Drew Robison, Attorney-in-Fact of Mewbourne Oil Company, a Delaware corporation on behalf of said corporation.

Notary Public

My Commission expires

STATE OF TEXAS

COUNTY OF HARRIS

This instrument was acknowledged before me this 13th day of July 2021 by Angie Repka - Land Manager – Permian - Delaware Basin New Mexico as Attorney-in-Fact of **XTO Delaware Basin**, LLC, a Texas limited liability company on behalf of said limited liability company.

MARITZA WHITE Notary Public, State of Texas Comm. Expires 04-28-2024 Notary ID 582470-8

My Commission expires

### STATE OF TEXAS

## COUNTY OF HARRIS

This instrument was acknowledged before me this 13th day of July 2021 by Angie Repka - Land Manager – Permian - Delaware Basin as Attorney-in-Fact of XTO Energy, Inc., on behalf of **XTO Permian**, **LLC**, a Texas limited liability company on behalf of said limited liability company.



My Commission ex

### STATE OF OKLAHOMA

# COUNTY OF OKLAHOMA

This instrument was acknowledged before me this 14 day of 4761 2021 by Catherine Lebsack as Vice President of **Devon Energy** Production Company, L.P., an Oklahoma limited partnership on behalf of said limited partnership.



ommission expires

STATE OF \_\_\_\_\_

COUNTY OF \_\_\_\_\_

This instrument was acknowledged before me this _		day of	f			2021 by
as	of	EOG	Resources,	Inc.,	a	
corporation on behalf of said corporation.						

Notary Public

My Commission expires

#### STATE OF TEXAS

#### COUNTY OF DALLAS

This instrument was acknowledged before me this \_\_\_\_\_ day of \_\_\_\_\_ 2021 by Kenneth C. Jones as President of **Premier Oil & Gas, Inc.**, a New Mexico corporation on behalf of said corporation.

Notary Public

My Commission expires

5055 2Eb - 8 WW 8- 32

Received by OCD: 12/6/2021 10:21:29 AM	Page 52 of 10	03
Communitization Agreement Bourbon Red 11/12 B3LI State Com #1H		
STATE OF OKLAHOMA		
COUNTY OF		
This instrument was acknowledged before me this Catherine Lebsack as Vice President of <b>Devon Exploration</b> partnership on behalf of said limited partnership. STATE OF COUNTY OF This instrument was acknowledged before me this COUNTY OF	And Production, L.P., an Oktahoma minted     Notary Public   My Commission expires     day of	
	My Commission expires	
	175 ZZOZ	
	5055 2Eb - 3 VH 3: 36	

Communitization Agreement Bourbon Red 11/12 B3LI State Com #1H	
STATE OF OKLAHOMA	
COUNTY OF	
This instrument was acknowledged before me this Catherine Lebsack as Vice President of <b>Devon Explora</b> partnership on behalf of said limited partnership.	day of2021 by tion and Production, L.P., an Oklahoma limited
	Notary Public
	My Commission expires
STATE OF	
COUNTY OF	
This instrument was acknowledged before me this as corporation on behalf of said corporation.	day of 2021 by of <b>EOG Resources, Inc.,</b> a
	Notary Public
	My Commission expires

# STATE OF TEXAS

#### COUNTY OF DALLAS

This instrument was acknowledged before me this  $21^{+}$  day of  $1^{-}$  day of 2021 by Kenneth C. Jones as President of Premier Oil & Gas, Inc., a New Mexico corporation on behalf of said corporation.

A ANAY ALLA	ZEESHAN SIDDIQUI	3
8 A A SA	Notary Public	ł
8 GAN	STATE OF TEXAS	)
8 THE OF TET	My Comm. Exp. 11-14-23	j.
hanne	Notary ID # 13225352-2	į.
	~~~~~~~~~~~~~~~~~~~~~~~~~~~~~~~~~~~~~~~	

An w	i.
Chow	P
Notary, Public	/
11/14/2023	


My Commission expires

5055 2Eb - 6 WH 8: 30

#### STATE OF TEXAS

#### COUNTY OF LLANO

This instrument was acknowledged before me this 5 day of 2021 by Randall S. Cate as President of Cogent Energy, Inc., General Partner for RSC Resources, L.P., a Texas limited partnership on behalf of said limited partnership.



Notary Pu My Commission expires

## STATE OF TEXAS

### COUNTY OF MIDLAND

This instrument was acknowledged before me this \_\_\_\_\_\_ day of \_\_\_\_\_\_ 2021 by Mark A. Carter as Attorney-in-Fact of COG Operating LLC, a \_\_\_\_\_\_ limited liability company on behalf of said limited liability company.

Notary Public

My Commission expires

### STATE OF TEXAS

### COUNTY OF MIDLAND

This instrument was acknowledged before me this \_\_\_\_\_ day of \_\_\_\_\_ 2021 by Steve Sell.

Notary Public

9E : 6 HV 6- J3S 2202

#### STATE OF TEXAS

#### COUNTY OF LLANO

This instrument was acknowledged before me this \_\_\_\_\_ day of \_\_\_\_\_ 2021 by Randall S. Cate as President of Cogent Energy, Inc., General Partner for **RSC Resources**, **L.P.**, a Texas limited partnership on behalf of said limited partnership.

Notary Public

My Commission expires

STATE OF TEXAS

### COUNTY OF MIDLAND

This instrument was acknowledged before me this 211<sup>th</sup> day of May 2021 by Justin K. Williams as Attorney-in-Fact of COG Operating LLC, a Delaware limited liability company on behalf of said limited liability company.

	Liz Williams Notary Public, State of Texas Notary ID 12921793-4
OF TRUE	My Commission Exp. 11-29-2024

Willian	A
	5
Notary Public	)

My Commission expires

STATE OF TEXAS

#### COUNTY OF MIDLAND

This instrument was acknowledged before me this \_\_\_\_\_ day of \_\_\_\_\_ 2021 by Steve Sell.

Notary Public

9E:6 WV 6- d3S 2202 10

#### STATE OF TEXAS

### COUNTY OF LLANO

This instrument was acknowledged before me this \_\_\_\_\_ day of \_\_\_\_\_ 2021 by Randall S. Cate as President of Cogent Energy, Inc., General Partner for **RSC Resources**, **L.P.**, a Texas limited partnership on behalf of said limited partnership.

Notary Public

My Commission expires

### STATE OF TEXAS

### COUNTY OF MIDLAND

This instrument was acknowledged before me this \_\_\_\_\_\_ day of \_\_\_\_\_\_ 2021 by Mark A. Carter as Attorney-in-Fact of COG Operating LLC, a \_\_\_\_\_\_ limited liability company on behalf of said limited liability company.

Notary Public

My Commission expires

#### STATE OF TEXAS

#### COUNTY OF MIDLAND

This instrument was acknowledged before me this 4<sup>th</sup> day of 2021 by Steve Sell.

ANA J NATIVIDAD COMM. EXPIRES 4-08-2022 NOTARY ID 447483-9

Notary Public 04-08-2022

96:6 HV 6- JJS 2202

STATE OF OKLAHOMA

This instrument was acknowledged before me this <u>Builday</u> of <u>July</u>, 2021 by Lindsey Miles, Land Manager of **WPX Energy Permian LLC**, a Delaware limited liability company on behalf of said limited liability company.



Notary Public My Commission expires

STATE OF TEXAS

COUNTY OF HARRIS

This instrument was acknowledged before me this \_\_\_\_\_ day of \_\_\_\_\_ 2021 by Steve Virant as Attorney-in-Fact of **Marathon Oil Permian LLC**, a Delaware limited liability company on behalf of said limited liability company.

Notary Public

My Commission expires

STATE OF \_\_\_\_\_

COUNTY OF

This instrument was acknowledged before me this \_\_\_\_\_ day of \_\_\_\_\_ 2021 by \_\_\_\_\_ as \_\_\_\_\_ of **BP America Production** 

**Company,** a \_\_\_\_\_\_ corporation on behalf of said corporation.

Notary Public

5055 ZEB -3 WH 3:30

#### STATE OF OKLAHOMA

#### COUNTY OF TULSA

 This instrument was acknowledged before me this \_\_\_\_\_\_ day of \_\_\_\_\_\_
 2021 by

 Justin R. Hall as Attorney-in-Fact of WPX Energy Permian LLC, a \_\_\_\_\_\_
 limited liability

 company on behalf of said limited liability company.
 limited liability

Notary Public

My Commission expires

### STATE OF TEXAS

### COUNTY OF HARRIS

This instrument was acknowledged before me this 15 day of April 2021 by Clayton Rule as Attorney-in-Fact of Marathon Oil Permian LLC, a Delaware limited liability company on behalf of said limited liability company.



My Commission expires

STATE OF

COUNTY OF

This instrument was acknowledged before me this \_\_\_\_\_\_ day of \_\_\_\_\_\_ 2021 by \_\_\_\_\_\_ of BP America Production Company, a \_\_\_\_\_\_ corporation on behalf of said corporation.

Notary Public

3033 2Eb - 8 WH 8: 30

### EXHIBIT "A"

Attached to and made a part of that Communitization Agreement dated April 1, 2021 by and between Mewbourne Oil Company and XTO Delaware Basin, LLC, et al, covering the N/2S/2 of Section 11 and the N/2S/2 of Section 12, Township 19 South Range 28 East, Eddy County, New Mexico.

OPERATOR of Communitized Area: Mewbourne Oil Company

#### **DESCRIPTION OF LEASES COMMITTED:**

#### Tract No. 1

Lessor:

Lessee of Record: Serial No. of Lease: Date of Lease: Description of Lands Committed:

No. of Acres:

#### Tract No. 2

Lessor:

Lessee of Record: Serial No. of Lease: Date of Lease: Description of Lands Committed:

No. of Acres:

#### Tract No. 3

Lessor:

Lessee of Record: Serial No. of Lease: Date of Lease: Description of Lands Committed:

No. of Acres:

State of New Mexico acting by and through its Commissioner of Public Lands Mewbourne Oil Company XO-648 November 14, 1922 N/2SW/4 of Section 11, T19S, R28E, NMPM, Eddy County, New Mexico 80.00

State of New Mexico acting by and through its Commissioner of Public Lands COG Operating LLC OG-272 October 16, 1956 N/2SW/4 of Section 12, T19S, R28E, NMPM, Eddy County, New Mexico 80.00

State of New Mexico acting by and through its Commissioner of Public Lands Steve Sell EO-1051 October 10, 1946 N/2SE/4 of Section 11, T19S, R28E, NMPM, Eddy County, New Mexico 80.00

#### Tract No. 4

Lessor:

Lessee of Record: Serial No. of Lease: Date of Lease: Description of Lands Committed:

No. of Acres:

State of New Mexico acting by and through its Commissioner of Public Lands XTO Delaware Basin, LLC E-4397 October 10, 1950 N/2SE/4 of Section 12, T19S, R28E, NMPM, Eddy County, New Mexico 80.00

### **RECAPITULATION**

TRACT	Number of Acres Committed	Percentage of Interest in Communitized Area
No. 1	80.00	25.00%
No. 2	80.00	25.00%
No. 3	80.00	25.00%
No. 4	80.00	25.00%
TOTAL	320.00	100.00%

5053 2Eb - 6 WW 8- 32

### NEW MEXICO STATE LAND OFFICE

CERTIFICATE OF APPROVAL

#### COMMISSIONER OF PUBLIC LANDS, STATE OF NEW MEXICO

Mewbourne Oil Co Bourbon Red 11 12 B3MP State Com #001H Bone Spring <u>Township: 19 South, Range: 28 East, NMPM</u> Section 11: S2S2 Section 12: S2S2

Eddy County, New Mexico

There having been presented to the undersigned Commissioner of Public Lands of the State on New Mexico for examination, a Communitization Agreement for the development and operation of acreage which is described within the referenced Agreement dated **April 01, 2021**, which has been executed, or is to be executed by parties owning and holding oil and gas leases and royalty interests in and under the property described, and upon examination of said Agreement, the Commissioner finds:

(a) That such agreement will tend to promote the conservation of oil and gas and the better utilization of reservoir energy in said area.

(b) That under the proposed agreement, the State of New Mexico will receive its fair share of the recoverable oil or gas in place under its lands in the area.

(c) That each beneficiary Institution of the State of New Mexico will receive its fair and equitable share of the recoverable oil and gas under its lands within the area.

(d) That such agreement is in other respects for the best interests of the State, with respect to state lands.

NOW, THEREFORE, by virtue of the authority conferred upon me under Sections 19-10-45, 19-10-46, 19-10-47, New Mexico Statutes Annotated, 1978 Compilation, I, the undersigned Commissioner of Public Lands of the State of New Mexico, for the purpose of more properly conserving the oil and gas resources of the State, do hereby consent to and approve the said Agreement, and any leases embracing lands of the State of New Mexico within the area shall be and the same are hereby amended to conform with the terms thereof, and shall remain in full force and effect according to the terms and conditions of said Agreement. This approval is subject to all of the provisions of the aforesaid statutes.

IN WITNESS WHEREOF, this Certificate of Approval is executed, with seal affixed, this 13th day of October, 2022.

your Compat

COMMISSIONER OF PUBLIC LANDS of the State of New Mexico

### NEW MEXICO STATE LAND OFFICE

CERTIFICATE OF APPROVAL

#### COMMISSIONER OF PUBLIC LANDS, STATE OF NEW MEXICO

Mewbourne Oil Co Bourbon Red 11 12 B3MP State Com #001H Bone Spring <u>Township: 19 South, Range: 28 East, NMPM</u> Section 11: S2S2 Section 12: S2S2

Eddy County, New Mexico

There having been presented to the undersigned Commissioner of Public Lands of the State on New Mexico for examination, a Communitization Agreement for the development and operation of acreage which is described within the referenced Agreement dated **April 01, 2021**, which has been executed, or is to be executed by parties owning and holding oil and gas leases and royalty interests in and under the property described, and upon examination of said Agreement, the Commissioner finds:

- (a) That such agreement will tend to promote the conservation of oil and gas and the better utilization of reservoir energy in said area.
- (b) That under the proposed agreement, the State of New Mexico will receive its fair share of the recoverable oil or gas in place under its lands in the area.
- (c) That each beneficiary Institution of the State of New Mexico will receive its fair and equitable share of the recoverable oil and gas under its lands within the area.
- (d) That such agreement is in other respects for the best interests of the State, with respect to state lands.

NOW, THEREFORE, by virtue of the authority conferred upon me under Sections 19-10-45, 19-10-46, 19-10-47, New Mexico Statutes Annotated, 1978 Compilation, I, the undersigned Commissioner of Public Lands of the State of New Mexico, for the purpose of more properly conserving the oil and gas resources of the State, do hereby consent to and approve the said Agreement, and any leases embracing lands of the State of New Mexico within the area shall be and the same are hereby amended to conform with the terms thereof, and shall remain in full force and effect according to the terms and conditions of said Agreement. This approval is subject to all of the provisions of the aforesaid statutes.

IN WITNESS WHEREOF, this Certificate of Approval is executed, with seal affixed, this 13th day of October, 2022.

ypro: Con hall-

OMPHISSIONER OF PUBLIC LANDS of the State of New Mexico

### NEW MEXICO STATE LAND OFFICE

CERTIFICATE OF APPROVAL

#### COMMISSIONER OF PUBLIC LANDS, STATE OF NEW MEXICO

Mewbourne Oil Co Bourbon Red 11 12 B3MP State Com #001H Bone Spring <u>Township: 19 South, Range: 28 East, NMPM</u> Section 11: S2S2 Section 12: S2S2

Eddy County, New Mexico

There having been presented to the undersigned Commissioner of Public Lands of the State on New Mexico for examination, a Communitization Agreement for the development and operation of acreage which is described within the referenced Agreement dated **April 01, 2021**, which has been executed, or is to be executed by parties owning and holding oil and gas leases and royalty interests in and under the property described, and upon examination of said Agreement, the Commissioner finds:

- (a) That such agreement will tend to promote the conservation of oil and gas and the better utilization of reservoir energy in said area.
- (b) That under the proposed agreement, the State of New Mexico will receive its fair share of the recoverable oil or gas in place under its lands in the area.
- (c) That each beneficiary Institution of the State of New Mexico will receive its fair and equitable share of the recoverable oil and gas under its lands within the area.
- (d) That such agreement is in other respects for the best interests of the State, with respect to state lands.

NOW, THEREFORE, by virtue of the authority conferred upon me under Sections 19-10-45, 19-10-46, 19-10-47, New Mexico Statutes Annotated, 1978 Compilation, I, the undersigned Commissioner of Public Lands of the State of New Mexico, for the purpose of more properly conserving the oil and gas resources of the State, do hereby consent to and approve the said Agreement, and any leases embracing lands of the State of New Mexico within the area shall be and the same are hereby amended to conform with the terms thereof, and shall remain in full force and effect according to the terms and conditions of said Agreement. This approval is subject to all of the provisions of the aforesaid statutes.

IN WITNESS WHEREOF, this Certificate of Approval is executed, with seal affixed, this 13th day of October, 2022.

Typler la kr

COMMISSIONER OF PUBLIC LANDS of the State of New Mexico

# NM State Land Office Oil, Gas, & Minerals Division

STATE/STATE OR
STATE/FEE
Revised December 2021

# COMMUNITIZATION AGREEMENT

ONLINE Version KNOW ALL PERSONS BY THESE PRESENTS:

API #: 30-0 15 \_ 48070

STATE OF NEW MEXICO )

Well Name: Bourbon Red 11/12 B3MP State Com #1H

SS)

COUNTY OF Eddy

THAT THIS AGREEMENT [which is NOT to be used for carbon dioxide or helium] is entered into as of (date before 1<sup>st</sup> production) April 1, 2021, by and between the parties subscribing, ratifying or consenting hereto, such parties hereinafter being referred to as "Parties hereto";

WHEREAS, the Commissioner of Public Lands of the State of New Mexico is authorized by the Legislature, as set forth in Sec. 19-10-53, New Mexico Statutes, Annotated, 1978, in the interest of conservation of oil & gas and the prevention of waste to consent to and approve the development or operation of State Trust Lands under agreements made by lessees of oil & gas leases thereon, jointly or severally with other oil & gas lessees of State Trust Lands, or oil and gas lessees or mineral owners of privately owned or fee lands, for the purpose of pooling or communitizing such lands to form a proration unit or portion thereof, or well-spacing unit, pursuant to any order, rule or regulation of the New Mexico Oil Conservation Division of the New Mexico Energy, Minerals and Natural Resources Department where such agreement provides for the allocation of the production of oil or gas from such pools or communitized areas on an acreage or other basis found by the Commissioner of Public Lands to be fair and equitable.

WHEREAS, the parties hereto, own working, royalty, or other leasehold interests or operating rights under the oil and gas leases and lands subject to this agreement, and all such State leases are required to remain in good standing and compliant with State laws, rules & regulations, which leases are more particularly described in the schedule attached hereto, marked Exhibit "A" and made a part hereof, for all purposes; and

WHEREAS, said leases, insofar as they cover the Bone Spring

)

formation or pool as defined by the NMOCD, as further described on Exhibit "A" (hereinafter referred to as "said formation") in and under the land hereinafter described cannot be independently developed and operated in conformity with the well spacing program established for such formation in and under said lands; and

WHEREAS, the parties hereto desire to communitize and pool their respective interests in said leases subject to this agreement for the purpose of developing, operating and producing hydrocarbons in the said formation in and under the land hereinafter described subject to the terms hereof.

ONLINE version December 9, 2021 State/State

NOW THEREFORE, in consideration of the premises and the mutual advantages to the parties hereto, it is mutually covenanted and agreed by and between the undersigned as follows:

1. The lands covered by this agreement (hereinafter referred to as the "communitized area") are described as follows:

Subdivisions: S/2S/2

Of Sect(s): 11 & 12 Twp: 195 Rng: 28E NMPM	Eddy	County, NM
--------------------------------------------	------	------------

Containing <u>320</u> acres, more or less. It is the judgment of the parties hereto that the communitization, pooling and consolidation of the aforesaid land into a single unit for the development and production of hydrocarbons from the said formation in and under said land is necessary and advisable in order to properly develop and produce the hydrocarbons in the said formation beneath the said land in accordance with the well spacing rules of the Oil Conservation Division of the New Mexico Energy, Minerals and Natural Resources Department, and in order to promote the conservation of the hydrocarbons in and that may be produced from said formation in and under said lands, and would be in the public interest;

AND, for the purposes aforesaid, the parties hereto do hereby communitize for proration or spacing purposes only the leases and depths described in Exhibit "A" hereto insofar as they cover hydrocarbons within and that may be produced from the said formation (hereinafter referred to as "communitized substances") beneath the above-described land, into a single communitization, for the development, production, operation and conservation of the hydrocarbons in said formation beneath said lands.

Attached hereto and made a part of this agreement for all purposes, is Exhibit A showing the acreage, depths communitized and ownership (Lessees of Record) of all leases within the communitized area.

2. The communitized area shall be developed and operated as an entirety with the understanding and agreement between the parties hereto that all communitized substances produced therefrom shall be allocated among the leases described in Exhibit "A" hereto in the proportion that the number of surface acres covered by each of such leases and included within the communitized area bears to the total number of acres contained in the communitized area.

3. Subject to Paragraph 5, the royalties payable on communitized substances allocated to the individual leases and the rentals provided for in said leases shall be determined and paid in the manner and on the basis prescribed in each of said leases. Except as provided for under the terms and provisions of the leases described in Exhibit "A" hereto or as herein provided to the contrary, the payment of rentals under the terms of said leases shall not be affected by this agreement; and except as herein modified and changed or heretofore amended, the oil and gas leases subject to this agreement shall remain in full force and effect as originally issued and amended.

ONLINE version December 9, 2021 State/State

4. <u>Mewbourne Oil Company</u> shall be the Operator of the said communitized area and all matters of operation shall be determined and performed by <u>Mewbourne Oil Company</u>

5. The State of New Mexico hereafter is entitled to the right to take in kind its share for the communitized substances allocated to such tract, and Operator shall make deliveries of such royalty share taken in kind in conformity with applicable contracts, laws, and regulations.

6. There shall be no obligation upon the parties hereto to offset any well or wells situated on the tracts of land comprising the communitized area, nor shall the Operator be required to measure separately the communitized substances by reason of the diverse ownership of the separate tracts of land comprising the said communitized area; provided, however, that the parties hereto shall not be released from their obligation to protect the communitized area from drainage of communitized substances by wells which may be drilled within offset distance (as that term is defined) of the communitized area.

7. The commencement, completion, and continued operation or production of a well or wells of communitized substances on the communitized area shall be considered as the commencement, completion, continued operation or production as to each of the leases described in Exhibit "A" hereto.

8. The production of communitized substances and disposal thereof shall be in conformity with the allocations, allotments, and quotas made or fixed by any duly authorized person or regulatory body under applicable Federal or State laws. This agreement shall be subject to all applicable Federal and State laws, executive orders, rules and regulations affecting the performance of the provisions hereof, and no party hereto shall suffer a forfeiture or be liable in damages for failure to comply with any of the provisions of this agreement if compliance is prevented by or if such failure results from compliance with any such laws, orders, rules and regulations.

9. This agreement shall be effective as of the date hereinabove written upon execution by the necessary parties, notwithstanding the date of execution, and upon approval by the Commissioner of Public Lands, shall remain in full force and effect for a period of one year from the date hereof and as long thereafter as communitized substances are produced from the communitized area in paying quantities, and so long as all State leases remain in good standing with all State laws, rules, and regulations; provided, that this agreement shall not expire if there is a well capable of producing gas in paying quantities located upon some part of the communitized area, if such a well is shut-in due to the inability of the Operator to obtain a pipeline connection or to market the gas therefrom, and if either: (a) a shut-in royalty has been timely and properly paid pursuant to the provisions of one of the State of New Mexico oil and gas leases covering lands subject to this agreement is in its primary term (if a five-year lease), or is held by production from another well. Provided further, however, that prior to production in paying quantities from the communitized area is not such a state.

ONLINE version December 9, 2021 State/State

area, and upon fulfillment of all requirements of the Commissioner of Public Lands with respect to any dry hole or abandoned well drilled upon the communitized area, this agreement may be terminated at any time by mutual agreement of the parties hereto. This agreement shall not terminate upon cessation of production of communitized substances if, within sixty (60) days thereafter, reworking or drilling operations on the communitized area are commenced and are thereafter conducted with reasonable diligence. As to State Trust Lands, written notice of intention to commence such operations shall be filed with the Commissioner of Public Lands within thirty (30) days after the cessation of such production, and a report of the status of such operations shall be made by the Operator to the Commissioner every thirty (30) days, and the cessation of such operations for more than twenty (20) consecutive days shall be considered as an abandonment of such operations as to any lease from the State of New Mexico included in this agreement.

10. Operator will furnish the Oil Conservation Division of the New Mexico Energy, Minerals and Natural Resources Department, and the Commissioner of Public Lands of the State of New Mexico, with any and all reports, statements, notices and well logs and records which may be required under the laws and regulations of the State of New Mexico.

11. It is agreed between the parties hereto that the Commissioner of Public Lands, or his duly authorized representatives, shall have the right of supervision over all operations under the communitized area to the same extent and degree as provided in the oil and gas leases described in Exhibit "A" hereto and in the applicable oil and gas regulations of the State of New Mexico.

12. If any order of the Oil Conservation Division of the New Mexico Energy Minerals and Natural Resources Department, upon which this agreement is predicated or based is in anyway changed or modified, then in such event said agreement is likewise modified to conform thereto.

13. This agreement may be executed in any number of counterparts, no one of which needs to be executed by all parties, or may be ratified or consented to by separate instruments, in writing, specifically referring hereto, and shall be binding upon all parties who have executed such a counterpart, ratification or consent hereto with the same force and effect as if all parties had signed the same document.

14. This agreement shall be binding upon the parties hereto and shall extend to and be binding upon their respective heirs, executors, administrators, successors and assigns.

IN WITNESS WHEREOF, the parties hereto have executed this agreement as of the day and year first above written. Mewbourne Oil Company

OPERATOR: \_\_\_\_\_

ONLINE version December 9, 2021 State/State

IN WITNESS WHEREOF, the parties hereto have executed this agreement as of the day and year first above written.

**MEWBOURNE OIL COMPANY** 

(Operator and Working Interest Owner)

By:

Corey Mitchell, Attorney-in-Fact

**XTO DELAWARE BASIN, LLC** (Working Interest Owner)

By:

Angie Repka - Land Manager-Permian-Delaware Basin, Attorney-in-Fact

XTO ENERGY INC, on behalf of **XTO PERMIAN, LLC** (Working Interest Owner)

By:

Angie Repka, Land Manager-Permian-Delaware Basin, Attorney-in-Fact

DEVON EXPLORATION AND PRODUCTION COMPANY, L.P. (Working Interest Owner)

By: Catherine Lebsack, Vice President

EOG RESOURCES, INC. (Record Title & Working Interest Owner)

By:

Name:

Title:

1055 SEP -9 AM 9: 37

IN WITNESS WHEREOF, the parties hereto have executed this agreement as of the day and year first above written.

MEWBOURNE OIL COMPANY

(Operator and Working Interest Owner)

By:\_\_\_\_\_ Corey Mitchell, Attorney-in-Fact

**XTO DELAWARE BASIN, LLC** (Record Title & Working Interest Owner)

Bv:

Angie Repka (Land Manager-Permian-Delaware Basin, Attorney-in-Fact

**XTO ENERGY INC, on behalf of XTO PERMIAN, LLC** (Working Interest Owner)

By:

Angie Repka, Nand Manager-Permian-Delaware Basin New Mexico, Attorney-in-Fact

**DEVON ENERGY PRODUCTION COMPANY, L.P.** 

(Working Interest Owner)

By:\_\_\_\_\_ Catherine Lebsack, Vice President

**EOG RESOURCES, INC.** (Record Title & Working Interest Owner)

By:

Name: \_\_\_\_\_

Title:

LE: 6 WW 6- JJS 2202

IN WITNESS WHEREOF, the parties hereto have executed this agreement as of the day and year first above written.

# MEWBOURNE OIL COMPANY

(Operator and Working Interest Owner)

By: \_\_\_\_\_ Corey Mitchell, Attorney-in-Fact

**XTO DELAWARE BASIN, LLC** (Working Interest Owner)

By: \_\_\_\_\_\_ Angie Repka - Land Manager-Permian-Delaware Basin, Attorney-in-Fact

**XTO ENERGY INC, on behalf of XTO PERMIAN, LLC** (Working Interest Owner)

By:\_\_\_\_\_\_ Angie Repka, Land Manager-Permian-Delaware Basin, Attorney-in-Fact

**DEVON ENERGY PRODUCTION COMPANY, L.P.** (Working Interest Owner)

Bv:

Catherine Lebsack, Vice President

**EOG RESOURCES, INC.** (Record Title & Working Interest Owner)

By:	

Name: \_\_\_\_\_\_

Title: \_\_\_\_\_

16:2 MA 2- 9325505

IN WITNESS WHEREOF, the parties hereto have executed this agreement as of the day and year first above written.

#### MEWBOURNE OIL COMPANY

(Operator and Working Interest Owner)

By:

Corey Mitchell, Attorney-in-Fact

**XTO DELAWARE BASIN, LLC** (Working Interest Owner)

By:

Angie Repka - Land Manager-Permian-Delaware Basin, Attorney-in-Fact

**XTO ENERGY INC, on behalf of XTO PERMIAN, LLC** (Working Interest Owner)

By:

Angie Repka, Land Manager-Permian-Delaware Basin, Attorney-in-Fact

**DEVON EXPLORATION AND PRODUCTION COMPANY, L.P.** (Working Interest Owner)

By: Catherine Lebsack, Vice President

EOG RESOURCES, INC. (Record Title & Working Interest Owner)

By: Name: Motthew W. Smith CZ Homey-in-Fact Title: Haent

LE: 6 WY 6- 235 2202

**PREMIER OIL & GAS, INC.** (Working Interest Owner)

am By: Kenneth C. Jones, President

RSC RESOURCES, LP By: Cogent Energy, Inc., its General Partner (Working Interest Owner)

By:\_\_\_\_\_ Randall S. Cate, President

**COG OPERATING LLC** (Record Title Owner)

By:\_\_\_\_\_ Mark A. Carter, Attorney-in-Fact

**STEVE SELL** (Record Title Owner)

By:\_\_\_\_\_ Steve Sell

WPX ENERGY PERMIAN, LLC (Record Title Owner)

By: Justin R. Hall, Attorney-in-Fact

**PREMIER OIL & GAS, INC.** (Working Interest Owner)

By:

Kenneth C. Jones, President

RSC RESOURCES, LP By: Cogent Energy, Inc., its General Partner (Working Interest Owner)

By: Randall S. Cate, President

COG OPERATING LLC (Record Title Owner)

1

By:

Mark A. Carter, Attorney-in-Fact

STEVE SELL

(Record Title Owner)

By:\_\_\_\_\_\_Steve Sell

WPX ENERGY PERMIAN, LLC

(Record Title Owner)

By: Justin R. Hall, Attorney-in-Fact

LE:6 HY 6- 6352202

**PREMIER OIL & GAS, INC.** (Working Interest Owner)

By:\_\_\_\_\_ Kenneth C. Jones, President

RSC RESOURCES, LP By: Cogent Energy, Inc., its General Partner (Working Interest Owner)

By:\_\_\_\_\_ Randall S. Cate, President

**COG OPERATING LLC** (Record Title Owner)

AMAR By:

Justin K. Williams, Attorney-in-Fact

**STEVE SELL** (Record Title Owner)

By:\_\_\_\_\_ Steve Sell

WPX ENERGY PERMIAN, LLC (Record Title Owner)

By:\_\_\_\_\_ Justin R. Hall, Attorney-in-Fact

LE:6 44 6- d352202

**PREMIER OIL & GAS, INC.** (Working Interest Owner)

By:

Kenneth C. Jones, President

1.000

RSC RESOURCES, LP By: Cogent Energy, Inc., its General Partner (Working Interest Owner)

By:

Randall S. Cate, President

**COG OPERATING LLC** (Record Title Owner)

By:

Mark A. Carter, Attorney-in-Fact

STEVE SELL

(Record Title Owner)

By: Steve Sell

WPX ENERGY PERMIAN, LLC (Record Title Owner)

By:\_\_\_\_\_ Justin R. Hall, Attorney-in-Fact

6

**PREMIER OIL & GAS, INC.** (Working Interest Owner)

By:\_\_\_\_\_ Kenneth C. Jones, President

RSC RESOURCES, LP By: Cogent Energy, Inc., its General Partner (Working Interest Owner)

By:\_\_\_\_\_ Randall S. Cate, President

**COG OPERATING LLC** (Record Title Owner)

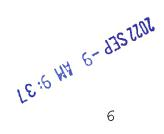
By:\_\_\_\_\_ Mark A. Carter, Attorney-in-Fact

**STEVE SELL** (Record Title Owner)

By: \_\_\_\_\_\_ Steve Sell

WPX ENERGY PERMIAN, LLC (Record Title Owner)

By: Lindsey Miles, Land Managor ×5



MARATHON OIL PERMIAN LLC (Record Title Owner)

C. Mal By:

Clayton Rule, Attorney-in-Fact

BP AMERICA PRODUCTION COMPANY (Record Title Owner)

By:\_\_\_\_\_

Name:

Title: \_\_\_\_\_

Page 77 of 103

LE:6 WV 6- 235 ZUR

.

# MARATHON OIL PERMIAN LLC

(Record Title Owner)

By:\_\_\_\_\_\_ Steve Virant, Attorney-in-Fact

**BP AMERICA PRODUCTION COMPANY** 

(Record Title Owner)

By:\_\_\_\_\_

Name: \_\_\_\_\_

Title: \_\_\_\_\_\_

# **KERR-MCGEE OIL & GAS ONSHORE LP**

(Record Title Owner)


hlen By: John V. Senneider, Attorney-in-Fact

7

# STATE OF TEXAS

COUNTY OF MIDLAND

This instrument was acknowledged before me this 25<sup>th</sup> day of 2021, by Drew Robison, Attorney-in-Fact of **Mewbourne Oil Company**, a Delaware corporation on behalf of said corporation.



)ss

)

<u>Ulpandra Kuksey</u> Notary Public <u>January 11, 2022</u> My Commission expires

#### STATE OF TEXAS

#### COUNTY OF HARRIS

This instrument was acknowledged before me this \_\_\_\_\_ day of \_\_\_\_\_ 2021 by Angie Repka-Land Manager-Permian-Delaware Basin as Attorney-in-Fact of **XTO Delaware Basin**, LLC, a \_\_\_\_\_ limited liability company on behalf of said limited liability company.

Notary Public

My Commission expires

#### STATE OF TEXAS

#### COUNTY OF HARRIS

This instrument was acknowledged before me this \_\_\_\_\_ day of \_\_\_\_\_ 2021 by Angie Repka-Land Manager-Permian-Delaware Basin as Attorney-in-Fact of XTO Energy, Inc., on behalf of **XTO Permian**, **LLC**, a \_\_\_\_\_\_ limited liability company on behalf of said limited liability company.

Notary Public	6- 6352202
My Commission expires	6-0
Lo	8

STATE OF TEXAS ) )ss COUNTY OF MIDLAND )

This instrument was acknowledged before me this \_\_\_\_\_ day of \_ 2021, by Drew Robison, Attorney-in-Fact of Mewbourne Oil Company, a Delaware corporation on behalf of said corporation.

Notary Public

My Commission expires

STATE OF TEXAS

COUNTY OF HARRIS

This instrument was acknowledged before me this 13th day of July 2021 by Angie Repka - Land Manager – Permian - Delaware Basin New Mexico as Attorney-in-Fact of XTO Delaware Basin, LLC, a Texas limited liability company on behalf of said limited liability company.



Mailan	Dit
Notary Public 4	-28-2024

My Commission expires

#### STATE OF TEXAS

#### COUNTY OF HARRIS

This instrument was acknowledged before me this 13th day of July 2021 by Angie Repka - Land Manager - Permian - Delaware Basin as Attorney-in-Fact of XTO Energy, Inc., on behalf of XTO Permian, LLC, a Texas limited liability company on behalf of said limited liability company.



16:6 WW 6- 835 2200

My Commission expires

#### STATE OF OKLAHOMA

#### COUNTY OF OKLAHOMA

This instrument was acknowledged before me this 4 day of 2021 by Catherine Lebsack as Vice President of **Devon Energy** Production Company, L.P., an Oklahoma limited partnership on behalf of said limited partnership.



**Commission** expires

STATE OF \_\_\_\_\_

COUNTY OF

This instrument was acknowledged before me this _		day of	F			2021 by
as	_ of	EOG	Resources,	Inc.,	a	
corporation on behalf of said corporation.						

Notary Public

My Commission expires

STATE OF TEXAS

COUNTY OF DALLAS

This instrument was acknowledged before me this \_\_\_\_\_ day of \_\_\_\_\_ 2021 by Kenneth C. Jones as President of **Premier Oil & Gas, Inc.**, a New Mexico corporation on behalf of said corporation.

Notary Public

My Commission expires

LE:6 HV 6- 635 ZUV

eceived by OCD: 12/6/2021 10:21:29 AM	Page 82 of 1
Communitization Agreement Bourbon Red 11/12 B3MP State Com #1H	
STATE OF OKLAHOMA	
COUNTY OF	* * * * * * * *
This instrument was acknowledged before me Catherine Lebsack as Vice President of <b>Devo</b> partnership on behalf of said limited partnersh	on Exploration and Production, L.P., an Oklahoma limited
· · · · · · · · · · · · · · · · · · ·	Notary Public
	My Commission expires
<b>_</b>	Contraction of the state of the
STATE OF 12Xas	
COUNTY OF Midland	
This instrument was acknowledged before me	the this day of May 2021 by
Matthew W Shith as acknowledged before me	-in-fact of EOG Resources, Inc., a Delaware
corporation on behalf of said corporation.	An N I
	7 Mary Jordan
TRACY JORDAN Notary Public, State of Texas	s Notary Public Juz 3
Comm. Expires 10-17-2023 Notary ID 132215654	My Commission expires
STATE OF TEXAS	
COUNTY OF DALLAS	
This instrument was acknowledged before me	
Kenneth C. Jones as President of <b>Premier Oil</b> corporation.	il & Gas, Inc., a New Mexico corporation on behalf of said
	Notary Public
	My Commission expires

9

#### STATE OF OKLAHOMA

#### COUNTY OF

This instrument was acknowledged before me this \_\_\_\_\_ day of \_\_\_\_\_ 2021 by Catherine Lebsack as Vice President of **Devon Exploration and Production**, L.P., an Oklahoma limited partnership on behalf of said limited partnership.

	Notary Public	
	My Commission expires	
STATE OF		
COUNTY OF		
This instrument was acknowledged before me thisas corporation on behalf of said corporation.	day of of EOG Resources, Inc., a	2021 by

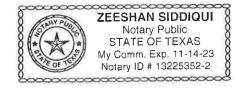
Notary Public

My Commission expires

#### STATE OF TEXAS

#### COUNTY OF DALLAS

This instrument was acknowledged before me this  $2l^{2}$  day of 3ulg 2021 by Kenneth C. Jones as President of Premier Oil & Gas, Inc., a New Mexico corporation on behalf of said corporation.



Notary Pub


My Commission expires

LE:6 W 6- 2352202

#### STATE OF TEXAS

#### COUNTY OF LLANO

This instrument was acknowledged before me this \_\_\_\_\_\_ day of \_\_\_\_\_\_\_ 2021 by Randall S. Cate as President of Cogent Energy, Inc., General Partner for RSC Resources, L.P., a Texas limited partnership on behalf of said limited partnership.



Notary Public My Commission expires

### STATE OF TEXAS

#### COUNTY OF MIDLAND

This instrument was acknowledged before me this \_\_\_\_\_ day of \_\_\_\_\_ 2021 by Mark A. Carter as Attorney-in-Fact of COG Operating LLC, a \_\_\_\_\_ limited liability company on behalf of said limited liability company.

Notary Public

My Commission expires

#### STATE OF TEXAS

#### COUNTY OF MIDLAND

This instrument was acknowledged before me this \_\_\_\_\_ day of \_\_\_\_\_ 2021 by Steve Sell.

Notary Public

My Commission expires

#### STATE OF TEXAS

#### COUNTY OF LLANO

This instrument was acknowledged before me this \_\_\_\_\_ day of \_\_\_\_\_ 2021 by Randall S. Cate as President of Cogent Energy, Inc., General Partner for **RSC Resources**, L.P., a Texas limited partnership on behalf of said limited partnership.

Notary Public

My Commission expires

STATE OF TEXAS

#### COUNTY OF MIDLAND

This instrument was acknowledged before me this 244 day of May 2021 by Justin K. Williams as Attorney-in-Fact of COG Operating LLC, a Delaware limited liability company on behalf of said limited liability company.



Notary Public

My Commission expires

STATE OF TEXAS

#### COUNTY OF MIDLAND

This instrument was acknowledged before me this \_\_\_\_\_ day of \_\_\_\_\_ 2021 by Steve Sell.

Notary Public

My Commission expires

16:6 W 6- 8352M

#### STATE OF TEXAS

#### COUNTY OF LLANO

This instrument was acknowledged before me this \_\_\_\_\_\_ day of \_\_\_\_\_\_ 2021 by Randall S. Cate as President of Cogent Energy, Inc., General Partner for **RSC Resources, L.P.**, a Texas limited partnership on behalf of said limited partnership.

Notary Public

My Commission expires

#### STATE OF TEXAS

#### COUNTY OF MIDLAND

This instrument was acknowledged before me this \_\_\_\_\_ day of \_\_\_\_\_ 2021 by Mark A. Carter as Attorney-in-Fact of COG Operating LLC, a \_\_\_\_\_ limited liability company on behalf of said limited liability company.

Notary Public

My Commission expires

#### STATE OF TEXAS

#### COUNTY OF MIDLAND

This instrument was acknowledged before me this  $4^{4}$  day of  $5^{2021}$  by Steve Sell.

ANA.J NATIVIDAD COMM. EXPIRES 4-08-2022 NOTARY ID 447483-9

lad Notary Public 04-08-2022

My Commission expires

5055 2Eb - 3 111 3: 38

STATE OF OKLAHOMA

COUNTY OF TULSA labore

This instrument was acknowledged before me this \_\_\_\_\_\_day of \_\_\_\_\_\_, 2021 by Lindsey Miles, Land Manager of WPX Energy Permian LLC, a Delaware limited liability company on behalf of said limited liability company.



Clint and	
Notary Public	
5/7/23	
My Commission expires	

STATE OF TEXAS

COUNTY OF HARRIS

This instrument was acknowledged before me this \_\_\_\_\_ day of \_\_\_\_\_ 2021 by Steve Virant as Attorney-in-Fact of **Marathon Oil Permian LLC**, a Delaware limited liability company on behalf of said limited liability company.

Notary Public

STATE OF

COUNTY OF \_\_\_\_\_

This instrument was acknowled	ged before me this	day of				2021 by
	as		of	BP	America	Production
C	a sum susting an habalf a	facid componet	inm			

Company, a \_\_\_\_\_\_ corporation on behalf of said corporation.

Notary Public

My Commission expires

My Commission expires

STATE OF TEXAS

#### COUNTY OF HARRIS

This instrument was acknowledged before me this \_\_\_\_\_ day of \_\_\_\_\_ 2021 by John V. Schneider as Attorney-in-Fact of Kerr-McGee Oil & Gas Onshore LP, a Delaware limited partnership on behalf of said limited partnership.

2022 SEP -9 AM 9: 38

Notary Public

My Commission expires

#### STATE OF OKLAHOMA

#### COUNTY OF TULSA

 This instrument was acknowledged before me this \_\_\_\_\_\_ day of \_\_\_\_\_\_
 2021 by

 Justin R. Hall as Attorney-in-Fact of WPX Energy Permian LLC, a \_\_\_\_\_\_
 limited liability

 company on behalf of said limited liability company.
 limited liability


Notary Public

My Commission expires

STATE OF TEXAS

COUNTY OF HARRIS

This instrument was acknowledged before me this  $\frac{6t}{100}$  day of  $\frac{1000}{1000}$  and  $\frac{1000}{10000}$  and  $\frac{1000}{1000}$  and  $\frac{1000}{1000}$ 



Notary Public

My Commission expires

STATE OF \_\_\_\_\_

COUNTY OF

This instrument was acknowledg	ged before me this	day of				2021 by
	as			BP	America	Production
Company, a	corporation on behalf	of said corporatio	m.			

Notary Public

My Commission expires

5055 2Eb - 8 WW 8- 338

Page 88 of 103

#### STATE OF OKLAHOMA

#### COUNTY OF TULSA

This instrument was acknowledged before me this \_\_\_\_\_ day of \_\_\_\_\_ 2021 by Justin R. Hall as Attorney-in-Fact of WPX Energy Permian LLC, a \_\_\_\_\_ limited liability company on behalf of said limited liability company.

Notary Public

#### STATE OF TEXAS

My Commission expires

COUNTY OF HARRIS

This instrument was acknowledged before me this \_\_\_\_\_ day of \_\_\_\_\_ 2021 by Steve Virant as Attorney-in-Fact of Marathon Oil Permian LLC, a Delaware limited liability company on behalf of said limited liability company.

Notary Public

My Commission expires

STATE OF \_\_\_\_\_

COUNTY OF \_\_\_\_\_

This instrument was	acknowledged before me this	s day of				2021 by
	as		of	BP	America	Production
Company, a	corporation on b	ehalf of said corporation	on.			

Notary Public

My Commission expires

<u>417123</u> My Commission expires

#### STATE OF TEXAS

#### COUNTY OF HARRIS

This instrument was acknowledged before me this $\textcircled{OH}$ day	of A	pril	2021 by
John V. Schneider as Attorney-in-Fact of Kerr-McGee Oil	& Gas	Onshore LP, a	Delaware limited
partnership on behalf of said limited partnership.	M	B.K	
President President President President President	Notar	v Public	



my commission expire

#### EXHIBIT "A"

Attached to and made a part of that Communitization Agreement dated April 1, 2021 by and between Mewbourne Oil Company and XTO Delaware Basin, et al, covering the S/2S/2 of Section 11 and the S/2S/2 of Section 12, Township 19 South Range 28 East, Eddy County, New Mexico.

OPERATOR of Communitized Area: Mewbourne Oil Company

#### **DESCRIPTION OF LEASES COMMITTED:**

#### Tract No. 1

Lessor:	State of New Mexico acting by and through its Commissioner of Public Lands
Lessee of Record:	Mewbourne Oil Company
Serial No. of Lease:	XO-648
Date of Lease:	November 14, 1922
Description of Lands Committed:	S/2SW/4 of Section 11, T19S, R28E, NMPM, Eddy County, New
<b>^</b>	Mexico
No. of Acres:	80.00

#### Tract No. 2

Lessor:

Lessee of Record:
Serial No. of Lease:
Date of Lease:
Description of Lands Committed:

State of New Mexico acting by and through its Commissioner of Public Lands COG Operating LLC OG-272 October 16, 1956 S/2SW/4 of Section 12, T19S, R28E, NMPM, Eddy County, New Mexico 80.00

No. of Acres:

#### Tract No. 3

Lessor:

Lessee of Record: Serial No. of Lease: Date of Lease: Description of Lands Committed:

No. of Acres:

State of New Mexico acting by and through its Commissioner of Public Lands Steve Sell EO-1051 October 10, 1946 S/2SE/4 of Section 11, T19S, R28E, NMPM, Eddy County, New Mexico 80.00

.

**Communitization Agreement** Bourbon Red 11/12 B3MP State Com #1H

#### Tract No. 4

Lessor:

State of New Mexico acting by and through its Commissioner of Public Lands Lessee of Record: Kerr-McGee Oil & Gas Onshore LP OG-784 Serial No. of Lease: April 16, 1957 Date of Lease: S/2SE/4 of Section 12, T19S, R28E, NMPM, Eddy County, New Description of Lands Committed: Mexico No. of Acres: 80.00

#### **RECAPITULATION**

TRACT	Number of Acres Committed	Percentage of Interest in Communitized Area
No. 1	80.00	25.00%
No. 2	80.00	25.00%
No. 3	80.00	25.00%
No. 4	80.00	25.00%
TOTAL	320.00	100.00%

DATE IN	N SUSP	ENSE	ENGINEER	LOGGED IN	TYPE	APP NO.	
			AI	BOVE THIS LINE FOR DIVISION USE	ONLY		
			- Engine	CONSERVATION eering Bureau - s Drive, Santa Fe, N			
		ADMI	NISTRATIV	/E APPLICA	TION CHEC	CKLIST	
THIS	S CHECKLIST IS M			ATIVE APPLICATIONS F			REGULATIONS
рпса	[DHC-Down [PC-Po	ndard Lo nhole Co ol Comm [WFX-Wa [SW]	mmingling] [C1 ingling] [OLS - iterflood Expansi /D-Salt Water Dis	n-Standard Prorati FB-Lease Comming Off-Lease Storage on] [PMX-Pressu posal] [IPI-Inject rery Certification]	ling] [PLC-Poo ] [OLM-Off-Lea ire Maintenance ion Pressure Incl	l/Lease Comming Ise Measurement] Expansion] rease]	ling]
1]	TYPE OF AI	PPLICA	<b>FION</b> - Check Th	ose Which Apply fo	or [A]		
-	[A]	Locatio		- Simultaneous Dec			
	Check [B]	Comm	ly for [B] or [C] ingling - Storage - HC ⊠ CTB	- Measurement	C 🗌 OLS 🗌	OLM	
	[C]			essure Increase - En	hanced Oil Recov	/ery ] PPR	
	[D]	Other:	Specify				
2]	NOTIFICAT [A]		-	Check Those Which or Overriding Royal	<b>* * *</b>	** *	
	[B]	Of Of	ffset Operators, Le	easeholders or Surfa	ace Owner		
	[=]		pplication is One	Which Requires Pu	blished Legal Not	ice	
	[2]		ppileution is one	Which Requires I a			
			otification and/or	Concurrent Approv	al by BLM or SL Lands, State Land Office	0	
	[C]		otification and/or	Concurrent Approv	al by BLM or SL	О	

# [3] SUBMIT ACCURATE AND COMPLETE INFORMATION REQUIRED TO PROCESS THE TYPE OF APPLICATION INDICATED ABOVE.

[4] **CERTIFICATION:** I hereby certify that the information submitted with this application for administrative approval is **accurate** and **complete** to the best of my knowledge. I also understand that **no action** will be taken on this application until the required information and notifications are submitted to the Division.

Note: Statement must be completed by an individual with managerial and/or supervisory capacity.

Chad Cole		Regulatory Specialist	10/28/2021
Print or Type Name	Signature	Title	Date
		ccole@mewbourne.com e-mail Address	

From:	McClure, Dean, EMNRD on behalf of Engineer, OCD, EMNRD
То:	Chad Cole
Cc:	McClure, Dean, EMNRD; Wrinkle, Justin, EMNRD; Powell, Brandon, EMNRD; lisa@rwbyram.com; Dawson, Scott
Subject:	Approved Administrative Order CTB-1066
Date:	Friday, January 20, 2023 3:35:27 PM
Attachments:	CTB1066 Order.pdf

NMOCD has issued Administrative Order CTB-1066 which authorizes Mewbourne Oil Company (14744) to surface commingle or off-lease measure, as applicable, the following wells:

Well API	Well Name	UL or Q/Q	S-T-R	Pool
30-015-48072	Bourbon Red 11 12 B3LI State	N/2 S/2	11-19S-28E	96413
	Com #1H	N/2 S/2	12-19S-28E	
30-015-48070	Bourbon Red 11 12 B3MP State	S/2 S/2	11-19S-28E	96413
	Com #1H	S/2 S/2	12-19S-28E	90413

The administrative order is attached to this email and can also be found online at OCD Imaging.

Please review the content of the order to ensure you are familiar with the authorities granted and any conditions of approval. If you have any questions regarding this matter, please contact me.

Dean McClure Petroleum Engineer, Oil Conservation Division New Mexico Energy, Minerals and Natural Resources Department (505) 469-8211

From:	Chad Cole		
To:	McClure, Dean, EMNRD		
Subject:	RE: [EXTERNAL] RE: [EXT] RE: surface commingling application CTB-1064		
Date:	Friday, November 18, 2022 2:16:48 PM		
Attachments:	image001.png		
	NMSLO Commingle App- Pale Rider 8-5 W0OB St Com 1H Battery.pdf		
	NMSLO Commingle App- Bourbon Red 11-12 B3LI 1H Battery.pdf		
	NMSLO Commingle App- Inland 26-23 B2OJ St Com 1H Battery.pdf		

Dean,

We actually sent out the commingle applications and checks to NMSLO this morning for the attached applications. Let me know if you need me to notify you when the mail is received.

Thanks

	U.S. Postal Service <sup>™</sup> CERTIFIED MAIL <sup>®</sup> REC Domestic Mail Only	CEIPT
	For delivery information, visit our website	e at <i>www.usps.com</i> ®.
L	Certified Mail Fee	USE
i	S     Extra Services & Fees (check box, add fee as appropriate)	11-18-2022
	Return Receipt (hardcopy)  Return Receipt (electronic)  Certified Mail Restricted Delivery	Postmark
C	Adult Signature Required  Adult Signature Restricted Delivery	Here
	Postage  \$ Total Postage and Fees	Commingling Apps
	Sent TO NMS10	
r	Street and Apt. No., or PO Box No. PO Box 11 48 City, State, ZIP+4®	
	Santa Fe NM 873	See Reverse for Instructions

From: McClure, Dean, EMNRD <Dean.McClure@emnrd.nm.gov>
Sent: Friday, November 18, 2022 2:11 PM
To: Chad Cole <ccole@mewbourne.com>
Subject: RE: [EXTERNAL] RE: [EXT] RE: surface commingling application CTB-1064

Chad,

With the submittal of the CA Packets via your other email; it appears that the only unaddressed question about this application is whether the NMSLO has been notified of it.

Dean McClure Petroleum Engineer, Oil Conservation Division New Mexico Energy, Minerals and Natural Resources Department (505) 469-8211

From: Chad Cole <<u>ccole@mewbourne.com</u>>
Sent: Monday, November 14, 2022 10:09 AM
To: McClure, Dean, EMNRD <<u>Dean.McClure@emnrd.nm.gov</u>>
Subject: [EXTERNAL] RE: [EXT] RE: surface commingling application CTB-1064

CAUTION: This email originated outside of our organization. Exercise caution prior to clicking on links or opening attachments.

We are in the process of addressing these issues. I will send you the missing information as soon as I receive them from our land department.

Thanks

From: McClure, Dean, EMNRD <<u>Dean.McClure@emnrd.nm.gov</u>>
Sent: Monday, November 14, 2022 8:45 AM
To: Chad Cole <<u>ccole@mewbourne.com</u>>
Subject: [EXT] RE: surface commingling application CTB-1064

Chad,

Please confirm by EOB if Mewbourne is in the process of addressing the topics raised in the email below.

Dean McClure Petroleum Engineer, Oil Conservation Division New Mexico Energy, Minerals and Natural Resources Department (505) 469-8211

From: McClure, Dean, EMNRD
Sent: Friday, October 28, 2022 2:46 PM
To: Chad Cole <<u>ccole@mewbourne.com</u>>
Subject: surface commingling application CTB-1064

Mr. Cole,

I am reviewing surface commingling application CTB-1064 which involves a commingling project that includes the Pale Rider Battery is operated by Mewbourne Oil Company (14744).

Please confirm that the NMSLO has been notified of this application.

I am not seeing the CAs for this project within the NMSLO system. Please provide the CA packets for the following tracts of land:

**CA Wolfcamp NMSLO** 

W/2 5-25S-28E

	<b>W</b> /2	8-25S-28E
CA Walfaamp NMSLO	<b>E/2</b>	5-25S-28E
CA Wolfcamp NMSLO	<b>E/2</b>	8-25S-28E

Please note that failure to take steps to address each of the topics addressed in this email within 10 business days of receipt of this email may result in the Division rejecting the application requiring the submittal of a new application by the applicant once the topics have been fully addressed.

Dean McClure Petroleum Engineer, Oil Conservation Division New Mexico Energy, Minerals and Natural Resources Department (505) 469-8211

# NEW MEXICO STATE LAND OFFICE Guidelines for Requesting Commingling Approval

- 1. A commingling agreement from the New Mexico State Land Office is not required if the commingling operation does not contain New Mexico State Trust acreage.
- 2. If State Trust acreage will be part of a proposed commingling operation:
  - a. Commingling of production of all wells from the same pool within a single lease, communitized area, or unit area is permitted without additional Land Commissioner approval.
  - b. Surface commingling (including off-lease storage) from more than one pool, and/or from more than one lease, communitized area, unit area, or a combination of leases/communitized areas/unit areas, requires additional Land Commissioner approval.
  - c. Downhole commingling of multiple producing pools in a single well bore requires Land Commissioner approval unless the pools or the area in which the well is located are listed as pre-approved in NMAC 19.15.12.11(E).

The attached application form describes the process for submitting a commingling application to the New Mexico State Land Office.

# **APPLICATION FOR**

NEW MEXICO STATE LAND OFFICE

# COMMINGLING AND OFF-LEASE STORAGE

# ON STATE TRUST LANDS



This application form is required for all commingling applications requiring approval by the Commissioner of Public Lands.

 Applicant:
 Mewbourne Oil Company/ Chad Cole

 Well Name:
 Bourbon Red 11/12 B3LI State Com 1H

Pool: [96413] Palmillo, Bone Spring; Southwest

OGRID #: <u>14744</u> API #: <u>30-015-48072</u>

OPERATOR NAME: Mewbourne Oil Company

OPERATOR ADDRESS: 4801 Business Park Blvd. PO Box 5270 Hobbs NM, 88240

## **APPLICATION REQUIREMENTS – SUBMIT:**

- 1. New Mexico Oil Conservation Division (NMOCD) application packet (or equivalent information if no application is required by NMOCD),
- 2. Commingling application fee of \$150.

CERTIFICATION: To the best of my knowledge,

- All business leases and rights-of-way necessary for conducting the proposed operation on State Trust lands have been applied for or obtained,
- The information submitted with this application is accurate and complete, and
- No loss will accrue to the state of New Mexico as a result of the proposed operation.

I also understand that **no action** will be taken on this application until the required information and fee are submitted to the State Land Office.

#### Note: Statement must be completed by an individual with managerial and/or supervisory capacity.

Chad Cole

Print or Type Name

had Cole

Signature

11/15/2022

Date

575-393-5905

Phone Number

ccole@mewbourne.com e-mail Address

**Submit application to:** Commissioner of Public Lands Attn: Commingling Manager PO Box 1148 Santa Fe, NM 87504-1148

Questions? Contact the Commingling Manager: 505.827.5791

Upon approval, the requesting organization will receive an acknowledgment letter from the Commissioner of Public Lands.

# STATE OF NEW MEXICO ENERGY, MINERALS AND NATURAL RESOURCES DEPARTMENT OIL CONSERVATION DIVISION

# APPLICATION FOR SURFACE COMMINGLINGSUBMITTED BY MEWBOURNE OIL COMPANYORDER NO. CTB-1066

## <u>ORDER</u>

The Director of the New Mexico Oil Conservation Division ("OCD"), having considered the application and the recommendation of the OCD Engineering Bureau, issues the following Order.

# FINDINGS OF FACT

- 1. Mewbourne Oil Company ("Applicant") submitted a complete application to surface commingle the oil and gas production from the pools, leases, and wells identified in Exhibit A ("Application").
- 2. Applicant proposed a method to allocate the oil and gas production to the pools, leases, and wells to be commingled.
- 3. To the extent that ownership is identical, Applicant submitted a certification by a licensed attorney or qualified petroleum landman that the ownership in the pools, leases, and wells to be commingled is identical as defined in 19.15.12.7.B. NMAC.
- 4. To the extent that ownership is diverse, Applicant provided notice of the Application to all persons owning an interest in the oil and gas production to be commingled, including the owners of royalty and overriding royalty interests, regardless of whether they have a right or option to take their interests in kind, and those persons either submitted a written waiver or did not file an objection to the Application.
- 5. Applicant provided notice of the Application to the Bureau of Land Management ("BLM") or New Mexico State Land Office ("NMSLO"), as applicable.

#### **CONCLUSIONS OF LAW**

- 6. OCD has jurisdiction to issue this Order pursuant to the Oil and Gas Act, NMSA 1978, §§ 70-2-6, 70-2-11, 70-2-12, 70-2-16, and 70-2-17, 19.15.12. NMAC, and 19.15.23. NMAC.
- 7. Applicant satisfied the notice requirements for the Application in accordance with 19.15.12.10.A.(2) NMAC, 19.15.12.10.C.(4)(c) NMAC, and 19.15.12.10.C.(4)(e) NMAC, as applicable.
- 8. Applicant satisfied the notice requirements for the Application in accordance with 19.15.23.9.A.(5) NMAC and 19.15.23.9.A.(6) NMAC, as applicable.
- 9. Applicant's proposed method of allocation, as modified herein, complies with 19.15.12.10.B.(1) NMAC or 19.15.12.10.C.(1) NMAC, as applicable.

Order No. CTB-1066

- 10. Commingling of oil and gas production from state, federal, or tribal leases shall not commence until approved by the BLM or NMSLO, as applicable, in accordance with 19.15.12.10.B.(3) NMAC and 19.15.12.10.C.(4)(h) NMAC.
- 11. By granting the Application with the conditions specified below, this Order prevents waste and protects correlative rights, public health, and the environment.

# <u>ORDER</u>

1. Applicant is authorized to surface commingle oil and gas production from the pools, leases, and wells identified in Exhibit A.

Applicant is authorized to store and measure oil and gas production off-lease from the pools, leases, and wells identified in Exhibit A at a central tank battery or gas title transfer meter described in Exhibit A.

- 2. The oil and gas production for each well identified in Exhibit A shall be separated and metered prior to commingling it with production from another well.
- 3. Applicant shall measure and market the commingled oil at a central tank battery described in Exhibit A in accordance with this Order and 19.15.18.15. NMAC or 19.15.23.8. NMAC.
- 4. Applicant shall measure and market the commingled gas at a well pad, central delivery point, central tank battery, or gas title transfer meter described in Exhibit A in accordance with this Order and 19.15.19.9. NMAC, provided however that if the gas is vented or flared, and regardless of the reason or authorization pursuant to 19.15.28.8.B. NMAC for such venting or flaring, Applicant shall measure or estimate the gas in accordance with 19.15.28.8.E. NMAC.
- 5. Applicant shall calibrate the meters used to measure or allocate oil and gas production in accordance with 19.15.12.10.C.(2) NMAC.
- 6. If the commingling of oil and gas production from any pool, lease, or well reduces the value of the commingled oil and gas production to less than if it had remained segregated, no later than sixty (60) days after the decrease in value has occurred Applicant shall submit a new surface commingling application to OCD to amend this Order to remove the pool, lease, or well whose oil and gas production caused the decrease in value. If Applicant fails to submit a new application, this Order shall terminate on the following day, and if OCD denies the application, this Order shall terminate on the date of such action.
- 7. Applicant shall not commence commingling oil or gas production from state, federal, or tribal leases until approved by the BLM or NMSLO, as applicable.
- 8. If OCD determines that Applicant has failed to comply with any provision of this Order, OCD may take any action authorized by the Oil and Gas Act or the New Mexico Administrative Code (NMAC).
- 9. OCD retains jurisdiction of this matter and reserves the right to modify or revoke this Order as it deems necessary.

Order No. CTB-1066

STATE OF NEW MEXICO OIL CONSERVATION DIVISION

DYLAN M. FUGE DIRECTOR (ACTING) DATE: 1/20/2023

.

State of New Mexico
Energy, Minerals and Natural Resources Department

# **Exhibit** A

# Order: CTB-1066 Operator: Mewbourne Oil Company (14744) Central Tank Battery: Bourbon Red 11 12 Battery Central Tank Battery Location: UL P, Section 11, Township 19 South, Range 28 East Gas Title Transfer Meter Location: UL P, Section 11, Township 19 South, Range 28 East

	Pools Poo PALMILLO; BONE SPRING, S	ol Name SOUTHWWEST	Pool Code 96413	
	Leases as defined in 19.15.1	<b>12.7(C) NMAC</b>		
	Lease	UL or Q/Q	S-T-R	
CA Bone Spring NMSLO PUN 1392913		N/2 S/2	11-19S-28E	
		N/2 S/2	12-19S-28E	
CA Bone Spring NMSLO PUN 1393237		S/2 S/2	11-19S-28E	
		S/2 S/2	12-19S-28E	
	Wells			
Well API	Well Name	UL or Q/Q	S-T-R	Pool
20 015 49072	Bourbon Red 11 12 B3LI State Com	N/2 S/2	11-19S-28E	0(412
30-015-48072	#1H	N/2 S/2	12-19S-28E	96413
20.015 40070	Bourbon Red 11 12 B3MP State Com	S/2 S/2	11-19S-28E	96413
30-015-48070	#1H	S/2 S/2	12-19S-28E	90413

District I 1625 N. French Dr., Hobbs, NM 88240 Phone: (575) 393-6161 Fax: (575) 393-0720 District II

811 S. First St., Artesia, NM 88210 Phone:(575) 748-1283 Fax:(575) 748-9720

District III

CONDITIONS

1000 Rio Brazos Rd., Aztec, NM 87410 Phone:(505) 334-6178 Fax:(505) 334-6170

District IV

1220 S. St Francis Dr., Santa Fe, NM 87505 Phone:(505) 476-3470 Fax:(505) 476-3462

# **State of New Mexico** Energy, Minerals and Natural Resources **Oil Conservation Division** 1220 S. St Francis Dr. Santa Fe, NM 87505

CONDITIONS

Operator:	OGRID:
MEWBOURNE OIL CO	14744
P.O. Box 5270	Action Number:
Hobbs, NM 88241	65065
	Action Type:
	[C-107] Surface Commingle or Off-Lease (C-107B)

#### Created By Condition Condition Date Please review the content of the order to ensure you are familiar with the authorities granted and any conditions of approval. If you have any questions 1/20/2023 dmcclure regarding this matter, please contact me.

Action 65065