5 Greenway Plaza, Suite 110, Houston, Texas 77046 P.O. Box 4294, Houston, Texas 77210-4294 Direct: 713.497.2055 Beth Schenkel@oxy.com

October 27, 2022

Re: Request for Pool and Lease Commingling and Off-lease Measurement and Sales for Gas Production at Facilities in Red Tank Area

- Taco Cat Battery PLC 790
- Avogato Battery PLC 596A
- Red Tank 27-28 OGS CTB pending approval

#### Dear Interest Owner:

This is to advise you that OXY USA INC is filing an application with the NMOCD to commingle gas production at the facilities listed above. Each facility has a sales-quality orifice meter (BLM gas FMP or equivalent meter) that continuously measures gas volume before it leaves the facility. Any commingling of wells upstream of these meters has been approved according to the Orders for each individual facility (listed above).

This commingle request includes the current and future wells in the leases and pools listed in the application. A copy of the application submitted to the Division is attached.

Any objections or requests for a hearing regarding this application must be submitted to the New Mexico Oil Conservation Division Santa Fe Office within 20 Days from the date of this letter. Pursuant to Statewide rule 19.15.12.10(C)(4)(g) OXY USA INC requests the option to include additional pools or leases within the defined parameters set forth in the Order for future additions.

For questions regarding this application, please contact Beth Schenkel at (713) 497-2055 or Beth\_Schenkel@oxy.com.

Respectfully,

OXY USA INC
Beth Schenkel

Regulatory Compliance Manager

aprilth Some

District I 1625 N. French Drive, Hobbs, NM 88240 District II 811 S. First St., Artesia, NM 88210

District III 1000 Rio Brazos Road, Aztec, NM 87410

1220 S. St Francis Dr, Santa Fe, NM 87505

District IV

## OIL CONSERVATION DIVISION

State of New Mexico

Energy, Minerals and Natural Resources Department

1220 S. St Francis Drive Santa Fe, New Mexico 87505

Form C-107-B Revised August 1, 2011

Submit the original application to the Santa Fe office with one copy to the appropriate District Office.

APPLICA	ATION FOR SURFACE	E COMMINGLING	G (DIVERSE	OWNERSHIP)	
OPERATOR NAME:	OR NAME: OXY USA INC.				
OPERATOR ADDRESS:	PO BOX 4294, HOUSTON, TX, 77210				
APPLICATION TYPE:	PPLICATION TYPE:				
☐ Pool Commingling ☐ Lease	Commingling Pool and Lease C	Commingling Off-Lease	Storage and Measu	rement (Only if not Surfac	e Commingled)
LEASE TYPE:					
	sting Order? Yes No				
Have the Bureau of Land Ma  ☐ Yes ☐ No	anagement (BLM) and State La	nd office (SLO) been no	tified in writing	of the proposed comm	ingling
		OOL COMMINGLIN eets with the following in			
(1) Pool Names and Codes	Gravities / BTU of Non-Commingled Production	Calculated Gravities / BTU of Commingled Production		Calculated Value of Commingled Production	Volumes
SEE ATTACHED					
				1	
(2) Are any wells producing a	at top allowables?   Yes   No	<u> </u>	ı	1	1
	en notified by certified mail of the		⊠Yes □No.		
(4) Measurement type: \( \sum \)	Metering	ELL TESTS PER APPROV	ED COMMINGLI	E ORDERS	
(5) Will commingling decreas	se the value of production?	es ⊠No If "yes", descr	the why commingl	ing should be approved	
		ASE COMMINGLIN			
(1) Pool Name and Code.	riease attach she	eets with the following in	шогшаноп		
` '	ne source of supply?	]No			
* * *	n notified by certified mail of the pr		□Yes □N	<b>1</b> o	
(4) Measurement type:					
(C) POOL and LEASE COMMINGLING					
		eets with the following in			
(1) Complete Sections A and	E.				
	, ,	STORAGE and MEA			
(1) In all mend-outlier for		neets with the following	information		
(1) Is all production from same source of supply? Yes No (2) Include proof of notice to all interest owners.					
(2) Include proof of notice to	an morest owners.				
	(E) ADDITIONAL INF			ypes)	
		ets with the following i	nformation		
	acility, including legal location.	adiana Taul 1 1 1	: :EE 1 1 2:	-4-14- ' 1 1	
* * *	ies showing all well and facility loc Well Numbers, and API Numbers.	ations. Include lease numb	ers it Federal or St	ate lands are involved.	
I hereby certify that the information	tion above is true and complete to t	he best of my knowledge ar	nd belief.		
	1- 0	TITLE:_REGULATORY N		DATE:10/	27/2022
TYPE OR PRINT NAME_BE	TH SCHENKEL	Т	ELEPHONE NO.:	713-497-2055	
E-MAIL ADDRESS:BETH	_SCHENKEL@OXY.COM				

_				
RECEIVED:	REVIEWER:	TYPE:	APP NO:	
		al & Engineering	<b>ATION DIVISION</b> g Bureau –	BU OF NEW ACTOR
	ADMINISTR	ATIVE APPLICATI	ON CHECKLIST	
THIS	CHECKLIST IS MANDATORY FOR AL		ATIONS FOR EXCEPTIONS TO E DIVISION LEVEL IN SANTA	
	REODE/MONS WHICH RE	SOIKE FROCESSINO / IT IT I	DIVISION LEVEL IN SANTA	
Applicant: OXY I				D Number: <u>16696</u>
	GATO 30_31 STATE COM #4H & N	MULTIPLE		0-025-45923 & MULTIPLE
Pool: RED TANK; BO	ONE SPRING, EAST & MULTIPLE		Pool (	Code: 51687 & MULTIPLE
	RATE AND COMPLETE INF	INDICATED BELO	WC	THE TYPE OF APPLICATION
	n – Spacing Unit – Simult			
		DJECT AREA)		SD
[1] Con [II] Inje [II] Inje  2) NOTIFICATIO  A. Offse  B. Royo  C. Appl  D. Notif  E. Notif  F. Surfo  G. For o  H. No n  3) CERTIFICATIO  administrativ  understand t	one only for [1] or [1] or mingling – Storage – Maningling – Storage – Maningling – Storage – Maningling – Storage – Maningling – Storage – Pressuration – Disposal – Pressuration – Pressuration of Lease hold alty, overriding royalty over ication requires published ication and/or concurred icatio	re Increase – Enhance Increase – Enhance Increase – Enhance Increase – Enhance Increase which apply ders where the information of put increase in the information suggested in the information of put increase in the information of t	anced Oil Recove COR PPR  V.  Vners  O LM  Ublication is attact bmitted with this of the best of my known	FOR OCD ONLY  Notice Complete  Application Content Complete  ned, and/or,  application for owledge. I also
ı	Note: Statement must be complet	ed by an individual with	n managerial and/or sup	ervisory capacity.
	•			
			10/27/2022	
BETH SCHENKEL			Date	
Print or Type Name	}		712 407 2055	
			713-497-2055 Phone Number	
G) 101.11<	$\cap$		11.5.1.6 11.6111.601	
Woulth V Sz	nl		BETH_SCHENKE	L@OXY.COM
Signature			e-mail Address	

# APPLICATION FOR POOL LEASE COMMINGLE & OFF-LEASE MEASUREMENT AND SALES Gas Production at Various Facilities in Red Tank Area

OXY USA INC requests approval for a pool lease commingle and off-lease measurement and sales for gas production for the facilities listed below. The gas sales meter is located at A-30-22S-33E.

Each facility has a sales-quality orifice meter (BLM gas FMP or equivalent meter) that continuously measures gas volume before it leaves the facility. Any commingling of wells upstream of these meters has been approved according to the Commingle Orders for each individual facility (listed below).

This commingle request also includes future wells within the same pools and leases/CAs of the wells listed below.

#### **FACILITES TO BE ADDED:**

# Red Tank 27-28 OGS (E 27 T22S R32E) Allocation by well test is pending approval

RED TANK 27-28 OGS	CTB PENDING
WELL	API
PAW SWAP 12_36 FED COM 11H	30-025-XXXXX
PAW SWAP 12_36 FED COM 21H	30-025-XXXXX

#### **EXISTING FACILITES:**

# Taco Cat Battery (E 27 T22S R32E) Allocation by well test is approved per Order PLC 790

TACO CAT BATTERY	PLC 790
WELL	API
TACO CAT 27 34 FEDERAL COM #011H	30-025-44933
TACO CAT 27 34 FEDERAL COM #021H	30-025-44934
TACO CAT 27 34 FEDERAL COM #031H	30-025-44935
TACO CAT 27 34 FEDERAL COM #024H	30-025-46949
TACO CAT 27 34 FEDERAL COM #025H	30-025-46934
TACO CAT 27 34 FEDERAL COM #026H	30-025-46935
TACO CAT 27 34 FEDERAL COM #032H	30-025-46925
TACO CAT 27 34 FEDERAL COM #034H	30-025-46936
TACO CAT 27 34 FEDERAL COM #033H	30-025-46926
TACO CAT 27 34 FEDERAL COM #035H	30-025-46937

# Avogato Battery (A 30 T22S R33E) Allocation by well test is approved per Order PLC 596D

AVOGATO BATTERY	PLC 596D
WELL	API
RED TANK 31 STATE 5H	30-025-41885
SENILE FELINES 18_7 STATE COM 21H	30-025-48745
SENILE FELINES 18_7 STATE COM 22H	30-025-48746
SENILE FELINES 18_7 STATE COM 24H	30-025-48748
SENILE FELINES 18_7 STATE COM 25H	30-025-48749
SENILE FELINES 18_7 STATE COM 26H	30-025-48750
SENILE FELINES 18_7 STATE COM 31H	30-025-48751
SENILE FELINES 18_7 STATE COM 311H	30-025-48756
SENILE FELINES 18_7 STATE COM 312H	30-025-48758
SENILE FELINES 18_7 STATE COM 34H	30-025-48754
SENILE FELINES 18_7 STATE COM 313H	30-025-48757
SENILE FELINES 18_7 STATE COM 35H	30-025-48755
SENILE FELINES 18_7 STATE COM 23H	30-025-48747
SENILE FELINES 18_7 STATE COM 32H	30-025-48752
RED TANK 30-31 STATE COM 14H	30-025-44193
RED TANK 30-31 STATE COM 24Y	30-025-44161
RED TANK 30-31 STATE COM 34H	30-025-44063
AVOGATO 30 31 STATE COM 4H	30-025-45923
AVOGATO 30 31 STATE COM 14H	30-025-45959
AVOGATO 30 31 STATE COM 24H	30-025-45960
AVOGATO 30 31 STATE COM 25H	30-025-45961
AVOGATO 30 31 STATE COM 34H	30-025-45930
AVOGATO 30 31 STATE COM 74H	30-025-45964
AVOGATO 30 31 STATE COM 35H	30-025-45931
AVOGATO 30 31 STATE COM 11H	30-025-45956
AVOGATO 30 31 STATE COM 12H	30-025-45957
AVOGATO 30 31 STATE COM 13H	30-025-45958
AVOGATO 30 31 STATE COM 21H	30-025-45924
AVOGATO 30 31 STATE COM 22H	30-025-45925
AVOGATO 30 31 STATE COM 23H	30-025-45926
AVOGATO 30 31 STATE COM 31H	30-025-45929
AVOGATO 30 31 STATE COM 33H	30-025-45928
AVOGATO 30 31 STATE COM 32H	30-025-45927

#### **Additional Application Components:**

A map detailing the lease boundary and facility locations is attached.

The gas meters will be calibrated on a regular basis per API, NMOCD and BLM specifications.

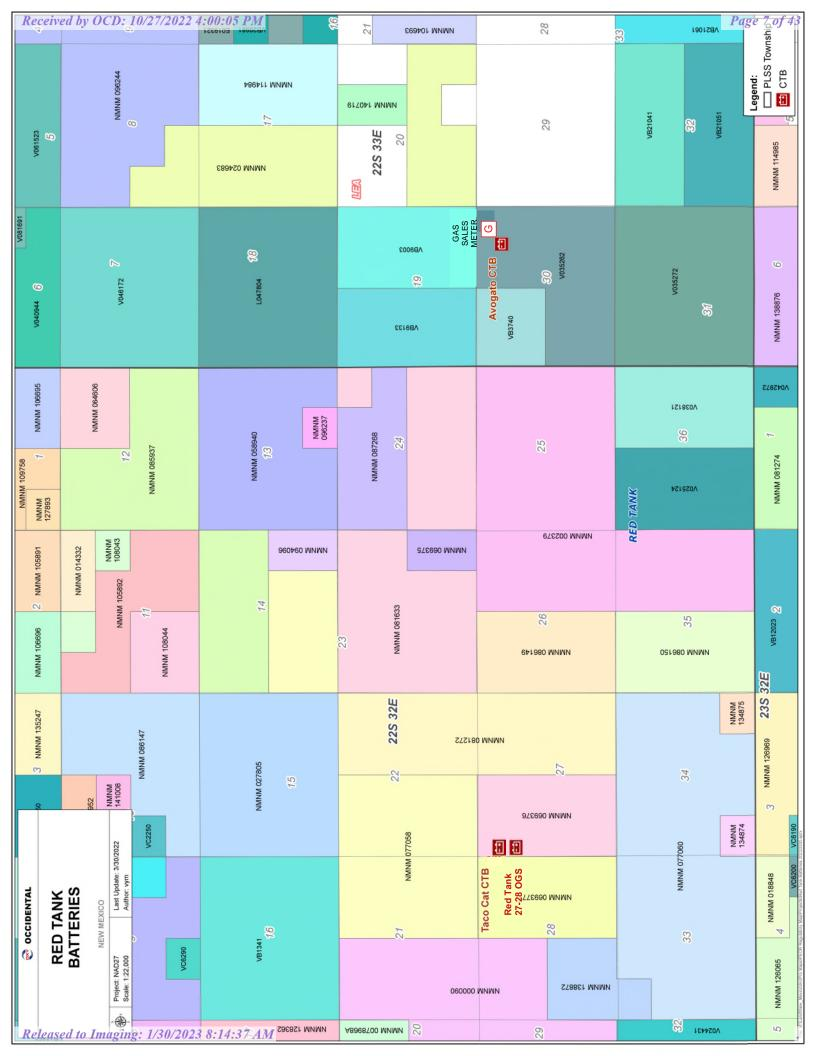
Pursuant to Statewide rule 19.15.12.10(C)(4)(g) OXY USA INC requests the option to include additional pools or leases within the defined parameters set forth in the Order for future additions.

Requirements of Orders R-22101 and R-22102 will be met.

Commingling will not reduce the individual wells' production value or otherwise adversely affect the interest owners. It is the most effective means of producing the reserves.

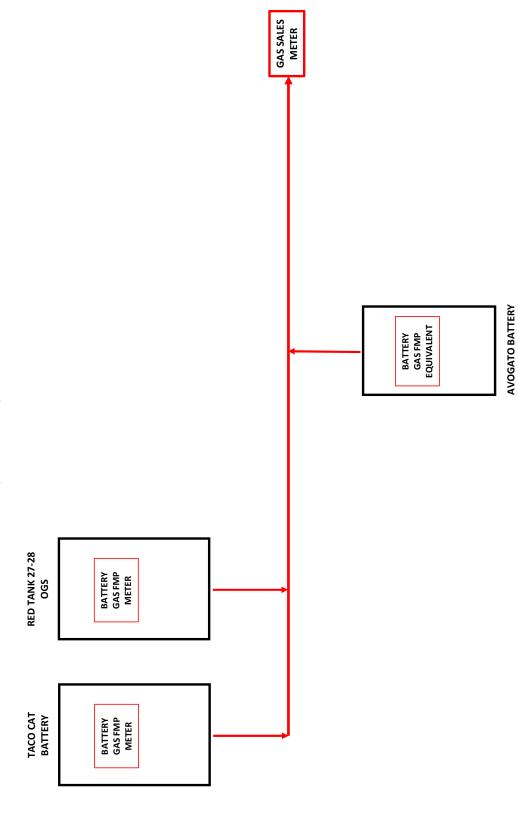
The surface commingle application will be submitted separately for approval per NMOCD, SLO and BLM regulations.

OXY USA INC understands the requested approval will not constitute the granting of any right-of-way or construction rights not granted by the lease instrument.



Received by OCD: 10/27/2022 4:00:05 PM

# GAS COMMINGLE FOR TACO CAT/AVOGATO BATTERIES FACILITY DIAGRAM



#### **RED TANK AREA FACILITIES**

BATTERY	DRY BTU
TACO CAT BATTERY	1283
AVOGATO BATTERY	1225
RED TANK 27-28 OGS	1280

From: McClure, Dean, EMNRD on behalf of Engineer, OCD, EMNRD

To: Schenkel, Beth V; Musallam, Sandra C

McClure, Dean, EMNRD; Kautz, Paul, EMNRD; Wrinkle, Justin, EMNRD; Powell, Brandon, EMNRD; lisa@rwbyram.com; Paradis, Kyle O; Walls, Christopher; Dawson, Scott Cc:

Subject: Approved Administrative Order PLC-835-A Date: Monday, January 30, 2023 7:51:33 AM

Attachments: PLC835A Order.pdf

NMOCD has issued Administrative Order PLC-835-A which authorizes Oxy USA, Inc. (16696) to surface commingle or off-lease measure, as applicable, the following wells:

Well API	Well Name	UL or Q/Q	S-T-R	Pool
30-025-44933	Taco Cat 27 34 Federal Com #11H	All	27-22S-32E	51683
30-023-44733	Taco Cat 27 34 Federal Com #1111	All	34-22S-32E	31003
30-025-44934	Taco Cat 27 34 Federal Com #21H	All	27-22S-32E	51683
30-023-44934	Taco Cat 27 54 Federal Com #2111	All	34-22S-32E	31003
30-025-46949	Taco Cat 27 34 Federal Com #24H	All	27-22S-32E	51683
30-023-40949	Taco Cat 27 34 Federal Com #2411	All	34-22S-32E	31003
30-025-46934	Taco Cat 27 34 Federal Com #25H	All	27-22S-32E	51693
30-023-40934	Taco Cat 27 54 Federal Com #2511	All	34-22S-32E	51683
30-025-46935	Taco Cat 27 34 Federal Com #26H	All	27-22S-32E	51683
30-025-40935	1 aco Cat 27 54 Federal Colli #20H	All	34-22S-32E	51005
20.025.46025	T C-427 24 E-1 C #22H	All	27-22S-32E	£1.02
30-025-46925	Taco Cat 27 34 Federal Com #32H	All	34-22S-32E	51683
20.025.46026	E C (25.24 E ) 1.C (2.41)	All	27-22S-32E	F1 (02
30-025-46936	Taco Cat 27 34 Federal Com #34H	All	34-22S-32E	51683
20.005.44025	E C	All	27-22S-32E	00006
30-025-44935	Taco Cat 27 34 Federal Com #31H	All	34-22S-32E	98286
		All	27-22S-32E	
30-025-46926	Taco Cat 27 34 Federal Com #33H	All	34-22S-32E	98286
		All	27-22S-32E	
30-025-46937	Taco Cat 27 34 Federal Com #35H	All	34-22S-32E	98286
		W/2	30-22S-33E	
30-025-45927	Avogato 30 31 State Com #32H	W/2	31-22S-33E	51687
_		W/2	30-22S-33E	
30-025-45956	Avogato 30 31 State Com #11H	W/2	31-22S-33E	51687
		W/2	30-22S-33E	
30-025-45957	Avogato 30 31 State Com #12H	W/2	31-22S-33E	51687
		W/2	30-22S-33E	
30-025-45958	Avogato 30 31 State Com #13H	W/2	31-22S-33E	51687
		E/2	30-22S-33E	
30-025-45959	Avogato 30 31 State Com #14H	E/2	31-22S-33E	51687
		W/2	30-22S-33E	
30-025-45924	Avogato 30 31 State Com #21H	W/2	31-22S-33E	51687
		W/2	30-22S-33E	
30-025-45925	Avogato 30 31 State Com #22H	W/2	31-22S-33E	51687
		W/2	30-22S-33E	
30-025-45926	Avogato 30 31 State Com #23H		31-22S-33E	51687
		W/2 E/2	31-22S-33E 30-22S-33E	
30-025-45960	Avogato 30 31 State Com #24H			51687
	Trogues et et state com "#Til	E/2	31-22S-33E	
30-025-45961 Avogato 30 31 State Com #25H	E/2	30-22S-33E	51687	
	E/2	31-22S-33E		
		<b>W</b> /2	30-22S-33E	

30-025-45929	Avogato 30 31 State Com #31H	W/2	31-22S-33E	51687
30-025-45928	Avogato 30 31 State Com #33H	W/2 W/2	30-22S-33E 31-22S-33E	51687
30-025-45930	Avogato 30 31 State Com #34H	E/2 E/2	30-22S-33E 31-22S-33E	51687
30-025-45923	Avogato 30 31 State Com #4H	E/2 E/2	30-22S-33E 31-22S-33E	51687
30-025-45964	Avogato 30 31 State Com #74H	E/2 E/2	30-22S-33E 31-22S-33E	51687
30-025-45931	Avogato 30 31 State Com #35H	E/2 E/2	30-22S-33E 31-22S-33E	98177
30-025-44193	Red Tank 30 31 State Com #14H	E/2 E/2 E/2 E/2	30-22S-33E 31-22S-33E	51687
30-025-44161	Red Tank 30 31 State Com #24Y	E/2 E/2 E/2 E/2	30-22S-33E 31-22S-33E	51687
30-025-44063	Red Tank 30 31 State Com #34H	E/2 E/2 E/2 E/2	30-22S-33E 31-22S-33E	51687
30-025-48745	Senile Felines 18 7 State Com #21H	W/2 W/2	7-22S-33E 18-22S-33E	51687
30-025-48746	Senile Felines 18 7 State Com #22H	W/2 W/2	7-22S-33E 18-22S-33E	51687
30-025-48747	Senile Felines 18 7 State Com #23H	W/2 W/2	7-22S-33E 18-22S-33E	51687
30-025-48756	Senile Felines 18 7 State Com #311H	W/2 W/2	7-22S-33E 18-22S-33E	98177
30-025-48751	Senile Felines 18 7 State Com #31H	W/2 W/2	7-22S-33E 18-22S-33E	98177
30-025-48752	Senile Felines 18 7 State Com #32H	W/2 W/2	7-22S-33E 18-22S-33E	98177
30-025-48748	Senile Felines 18 7 State Com #24H	BCFGJKNO BCFGJKNO	7-22S-33E 18-22S-33E	51687
30-025-48758	Senile Felines 18 7 State Com #312H	BCFGJKNO BCFGJKNO	7-22S-33E 18-22S-33E	98177
30-025-48749	Senile Felines 18 7 State Com #25H	E/2 E/2	7-22S-33E 18-22S-33E	51687
30-025-48750	Senile Felines 18 7 State Com #26H	E/2 E/2	7-22S-33E 18-22S-33E	51687
30-025-48754	Senile Felines 18 7 State Com #34H	E/2 E/2	7-22S-33E 18-22S-33E	98177
30-025-48755	Senile Felines 18 7 State Com #35H	E/2 E/2	7-22S-33E 18-22S-33E	98177
30-025-48757	Senile Felines 18 7 State Com #313H	E/2 E/2	7-22S-33E 18-22S-33E	98177
30-025-50766	Paw Swap 12 36 Federal Com #21H	W/2 W/2 W/2 W/2 W/2 W/2	36-21S-32E 1-22S-32E 12-22S-32E	51683
30-025-50765	Paw Swap 12 36 Federal Com #11H	W/2 W/2 W/2 W/2 W/2 W/2	36-21S-32E 1-22S-32E 12-22S-32E	51683

The administrative order is attached to this email and can also be found online at OCD Imaging.

Please review the content of the order to ensure you are familiar with the authorities granted and any conditions of approval. If you have any questions regarding this matter, please contact me.

Dean McClure
Petroleum Engineer, Oil Conservation Division
New Mexico Energy, Minerals and Natural Resources Department
(505) 469-8211

From: Musallam, Sandra C

McClure, Dean, EMNRD; Schenkel, Beth V To: Subject:

[EXTERNAL] RE: RE: RE: surface commingling application PLC-835-A Monday, January 23, 2023 4:06:28 PM

Attachments:

CAUTION: This email originated outside of our organization. Exercise caution prior to clicking on links or opening attachments.

Thank you, Dean! That process works well.

Sandra Musallam Regulatory Engineer 713-366-5106 (office) 713-504-8577 (cell)

From: McClure, Dean, EMNRD < Dean. McClure@emnrd.nm.gov>

Sent: Monday, January 23, 2023 4:23 PM

To: Musallam, Sandra C <Sandra\_Musallam@oxy.com>; Schenkel, Beth V <Beth\_Schenkel@oxy.com>

Subject: RE: [EXTERNAL] RE: RE: RE: surface commingling application PLC-835-A

#### WARNING - This message is from an EXTERNAL SENDER - be CAUTIOUS, particularly with links and attachments.

Hello Sandra,

I wouldn't consider it ideal, but as an one off; perhaps the following would assist Oxy while meeting the Division's requirements:

- Leave Red Tank 31 #5H within PLC-767-C.
- Grant pre-approval to add the Red Tank 31 #5H to the commingling project currently authorized in PLC-835 via sundry, soon to be PLC-835-A.
  - Red Tank 31 #5H would not actually be authorized to be commingled within the project under PLC-835 until the sundry was submitted.
- Once Red Tank 31 #5H is added to the project under PLC-835, it will be removed from PLC-767-C.
  - I'll have to toss around the exact mechanism for this on my side, but off the cuff perhaps the easiest way would be to require Oxy to request the removal of Red Tank 31 #5H from PLC-767-C within the same sundry as requesting it be added to PLC-835-A.

Dean McClure

Petroleum Engineer, Oil Conservation Division

New Mexico Energy, Minerals and Natural Resources Department

(505) 469-8211

From: Musallam, Sandra C < Sandra Musallam@oxy.com>

Sent: Monday, January 23, 2023 2:40 PM

To: McClure, Dean, EMNRD < Dean.McClure@emnrd.nm.gov >; Schenkel, Beth V < Beth\_Schenkel@oxy.com >

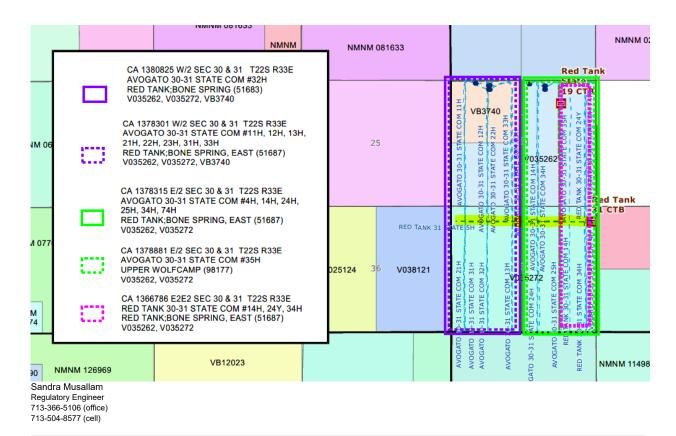
Subject: [EXTERNAL] RE: RE: RE: surface commingling application PLC-835-A

CAUTION: This email originated outside of our organization. Exercise caution prior to clicking on links or opening attachments.

Red Tank 31 State 5H gas is currently commingled per Order PLC 767C. Since this is a unique situation, OXY would appreciate the option to move Red Tank 31 State 5H via sundry to PLC-835 in the future.

Red Tank 31 5H horizontal path is shown below; it produces from the Red Tank; Bone Spring, East (51687) pool. The well's spacing unit is entirely contained in CAs (in same pool) that are on the currently approved Order, so all owners in Red Tank 31 5H (only 3 owners, two of which are OXY and SLO) are also owners in the included Avogato wells. When Red Tank 31 5H gas was added to both orders per PLC 596D (write up with paragraph in yellow attached) in 06/2022, owners did not protest. PLC 596D has been superseded by PLC 835. Due to the following reasons, OXY respectfully requests to add Red Tank 31 5H by sundry to PLC-835 in the

- · very low likelihood that re-adding this well to the commingle permit in the future will result in a protest
- an additional surface commingle submittal to re-add this well's gas production will increase OXY's already full 2023/1Q 2024 planned surface commingle requests from the aggressive new drill schedule
- Red Tank 31 5H is expected to be moved fully to Avogato battery in 4Q 2023 or 1Q 2024



From: McClure, Dean, EMNRD < Dean.McClure@emnrd.nm.gov>

Sent: Friday, January 20, 2023 5:38 PM

To: Schenkel, Beth V < <a href="mailto:Beth\_Schenkel@oxy.com">Beth\_Schenkel@oxy.com</a>>; Musallam, Sandra C < <a href="mailto:Sandra\_Musallam@oxy.com">Sandra\_Musallam@oxy.com</a>>

Subject: RE: [EXTERNAL] RE: RE: surface commingling application PLC-835-A

#### WARNING - This message is from an EXTERNAL SENDER - be CAUTIOUS, particularly with links and attachments.

I think in only temporary and very limited circumstances the Division has purposely allowed overlap in the past but in general any component of a well's production can only be part of a single commingling approval at a time. We can touch base next week to see what Oxy's plan is. The only method I can think of would be to install a mechanism within the orders to allow the well to be moved from one to the other via a sundry. There would need to be a good reason to consider such a path though.

Dean McClure

Petroleum Engineer, Oil Conservation Division

New Mexico Energy, Minerals and Natural Resources Department

(505) 469-8211

From: Schenkel, Beth V < Beth\_Schenkel@oxy.com>

Sent: Friday, January 20, 2023 3:54 PM

To: McClure, Dean, EMNRD < Dean.McClure@emnrd.nm.gov >; Musallam, Sandra C < Sandra Musallam@oxy.com >

Subject: [EXTERNAL] RE: RE: surface commingling application PLC-835-A

CAUTION: This email originated outside of our organization. Exercise caution prior to clicking on links or opening attachments.

Thanks for clarifying, Dean. I understand the question now.

So currently, Red Tank 31 State 5H gas flows to the system detailed in PLC-767, but there are future plans to reroute this gas to Avogato, which would put the gas into the PLC-835 system. And that's why we included it for approval. We'd like to keep the well approved on both gas commingle permits so that we have flexibility to move the well in the future.

Thanks,

Beth Schenkel | Manager | Regulatory Compliance

O: 713.497.2055 | C: 713.557.4141

From: McClure, Dean, EMNRD < Dean.McClure@emnrd.nm.gov>

**Sent:** Friday, January 20, 2023 3:24 PM

To: Schenkel, Beth V < <a href="mailto:Beth-V">Beth\_Schenkel@oxy.com</a>>; Musallam, Sandra C <<a href="mailto:Sandra\_Musallam@oxy.com">Sandra\_Musallam@oxy.com</a>>

Subject: RE: [EXTERNAL] RE: surface commingling application PLC-835-A

#### WARNING - This message is from an EXTERNAL SENDER - be CAUTIOUS, particularly with links and attachments.

Hello Beth,

Correct, it is within this application. However, it is also approved under PLC-767. Based upon the below response and its presence within the application, my speculation is that it is Oxy's intent to remove it from PLC-767 and commingle it under PLC-835-A, but I am hoping for confirmation before doing that.

Dean McClure

Petroleum Engineer, Oil Conservation Division

New Mexico Energy, Minerals and Natural Resources Department

(505) 469-8211

From: Schenkel, Beth V < <a href="mailto:Beth\_Schenkel@oxy.com">Beth\_Schenkel@oxy.com</a>>

Sent: Friday, January 20, 2023 1:57 PM

To: McClure, Dean, EMNRD < Dean. McClure@emnrd.nm.gov>; Musallam, Sandra C < Sandra\_Musallam@oxy.com>

Subject: [EXTERNAL] RE: surface commingling application PLC-835-A

CAUTION: This email originated outside of our organization. Exercise caution prior to clicking on links or opening attachments.

Hi Dean,

Thanks for reaching out. I believe I included that well on both the application and well list. On the writeup, it is listed under the Avogato Battery, and on the Excel list, it is in Row 14. Please keep Red Tank 31 State #5H included in the commingle order. If you need any additional information, please let me know.

I hope you have a great weekend!

Thanks,

Beth Schenkel | Manager | Regulatory Compliance

O: 713.497.2055 | C: 713.557.4141

From: McClure, Dean, EMNRD < Dean.McClure@emnrd.nm.gov>

Sent: Friday, January 20, 2023 2:30 PM

To: Schenkel, Beth V < <a href="mailto:Beth\_Schenkel@oxy.com">Beth\_Schenkel@oxy.com</a>>; Musallam, Sandra C < <a href="mailto:Sandra\_Musallam@oxy.com">Sandra\_Musallam@oxy.com</a>>

 $\textbf{Subject:} \ [\texttt{EXTERNAL}] \ surface \ comming ling \ application \ PLC-835-A$ 

#### WARNING - This message is from an EXTERNAL SENDER - be CAUTIOUS, particularly with links and attachments.

Ms. Schenkel,

I am reviewing surface commingling application PLC-835-A which involves a commingling project that includes the Taco Cat Battery and is operated by Oxy USA, Inc. (16696).

Please confirm whether the following well is intended to be removed from the commingling project approved under Order PLC-767:

30-025-41885 Red Tank 31 State #5H N/2 N/2 31-22S-33E 51687

Please note that failure to take steps to address each of the topics addressed in this email within 10 business days of receipt of this email may result in the Division rejecting the application requiring the submittal of a new application by the applicant once the topics have been fully addressed.

Dean McClure

Petroleum Engineer, Oil Conservation Division New Mexico Energy, Minerals and Natural Resources Department

(505) 469-8211

# **Affidavit of Publication**

STATE OF NEW MEXICO COUNTY OF LEA

I, Daniel Russell, Publisher of the Hobbs News-Sun, a newspaper published at Hobbs, New Mexico, solemnly swear that the clipping attached hereto was published in the regular and entire issue of said newspaper, and not a supplement thereof for a period of 1 issue(s).

> Beginning with the issue dated October 23, 2022 and ending with the issue dated October 23, 2022.

Publisher

Sworn and subscribed to before me this 23rd day of October 2022.

**Business Manager** 

My commission expires January 29, 2023

(Seal)

GUSSIE BLACK Notary Public - State of New Mexico Commission # 1087526 My Comm. Expires Jan 29, 2023

This newspaper is duly qualified to publish legal notices or advertisements within the meaning of Section 3, Chapter 167, Laws of 1937 and payment of fees for said

LEGAL NOTICE October 23, 2022

Notice of Application for Surface Commingling

OXY USA INC located at 5 Greenway Plaza, Suite 110 Houston TX 77046 is applying to the NMOCD for a surface commingle permit at Red Tank 27-28 OGS. The Red Tank 27-28 OGS is located in Lea County, Section 27, T22S R32E. Wells going to the aforementioned facility are located in Sections 1, 12, and 13 of T22S R32E and Section 36 of T21S R32E. Production is from the Red Tank; Bone Spring pool.

Pursuant to Statewide Rule 19.15.12.10, interested parties must file objections or requests for hearing in writing with the division's Santa Fe office within 20 days after publication, or the NMOCD may approve the application.

For questions pertaining to the application, please contact Beth Schenkel at (713) 497-2055.

67111848

00272305

TALENT ACQUISITION
OCCIDENTAL PERMIAN
5 GREENWAY PLAZA, STE 110
HOUSTON, TX 77046

## **Affidavit of Publication**

STATE OF NEW MEXICO COUNTY OF LEA

I, Daniel Russell, Publisher of the Hobbs News-Sun, a newspaper published at Hobbs, New Mexico, solemnly swear that the clipping attached hereto was published in the regular and entire issue of said newspaper, and not a supplement thereof for a period of 1 issue(s).

> Beginning with the issue dated October 23, 2022 and ending with the issue dated October 23, 2022.

Publisher

Sworn and subscribed to before me this 23rd day of October 2022.

Business Manager

My commission expires January 29, 2023

(Seal)

GUSSIE BLACK Notary Public - State of New Mexico Commission # 1087526 My Comm. Expires Jan 29, 2023

This newspaper is duly qualified to publish legal notices or advertisements within the meaning of Section 3, Chapter 167, Laws of 1937 and payment of fees for said

LEGAL

LEGAL

LEGAL NOTICE October 23, 2022

Notice of Application for Surface Commingling

OXY USA INC located at 5 Greenway Plaza, Suite 110 Houston TX 77046 is applying to the NMOCD to amend surface commingle permit PLC 835 for gas production at facilities in the Red Tank area. The facilities are located in Lea County, Section 30 T22S R33E and Section 27 T22S R32E. Wells going to the aforementioned facilities are located in Lea County, Sections 7, 18, 30 and 31 T22S R33E, Section 36 T21S R 32E, and Sections 1, 12, 13, 27, and 34 T22S R32E. Production is from the Red Tank; Bone Spring, East, WC-025 G-09 S223332A; Upper Wolfcamp, Red Tank; Bone Spring, and WC-025 G-08 S223227D; Wolfcamp pools.

Pursuant to Statewide Rule 19.15.12.10, interested parties must file objections or requests for hearing in writing with the division's Santa Fe office within 20 days after publication, or the NMOCD may approve the application.

For questions pertaining to the application, please contact Beth Schenkel at (713) 497-2055.

67111848

00272306

TALENT ACQUISITION OCCIDENTAL PERMIAN 5 GREENWAY PLAZA, STE 110 HOUSTON, TX 77046 <u>District I</u> 1625 N. French Drive, Hobbs, NM 88240 <u>District II</u> 811 S. First St., Artesia, NM 88210

811 S. First St., Artesia, NM 88210 <u>District III</u> 1000 Rio Brazos Road, Aztec, NM 87410 <u>District IV</u> 1220 S. St Francis Dr, Santa Fe, NM 87505 State of New Mexico
Energy, Minerals and Natural Resources Department

Form C-107-B Revised August 1, 2011

#### OIL CONSERVATION DIVISION

1220 S. St Francis Drive Santa Fe, New Mexico 87505 Submit the original application to the Santa Fe office with one copy to the appropriate District Office.

APPLICA	ATION FOR SURFAC	CE COMMINGLING	G (DIVERSE	OWNERSHIP)	
OPERATOR NAME:	· · · · · · · · · · · · · · · · · · ·				
OPERATOR ADDRESS:	PO BOX 4294, HOUSTON	I, TX, 77210			
APPLICATION TYPE:					
☐ Pool Commingling ☐ Lease	Commingling Pool and Leas	e Commingling Off-Lease	e Storage and Measu	rement (Only if not Surfac	e Commingled)
LEASE TYPE:	ee 🛛 State 🖾 I	Federal			
	sting Order? XYes No		the appropriate (	Order NoPLC 835	
Have the Bureau of Land Ma	anagement (BLM) and State 1				ingling
⊠Yes □No					
		POOL COMMINGLING theets with the following it			
	Gravities / BTU o	f Calculated Gravities /		Calculated Value of	
(1) Pool Names and Codes	Non-Commingled			Commingled	Volumes
	Production	Production		Production	
SEE ATTACHED					
				1	
				1	
(2) Are any wells producing a	at top allowables? Yes \(\sigma\)	No	L	ı	1
	en notified by certified mail of th	e proposed commingling?	⊠Yes □No.		
(4) Measurement type: \( \sum \)	Metering	VELL TESTS PER APPROV	ED COMMINGLI	E ORDERS	
(5) Will commingling decrease	se the value of production?	Yes ⊠No If "yes", desci	ribe why comming	ling should be approved	
	(R) I.	EASE COMMINGLI	NG		
		heets with the following i			
(1) Pool Name and Code.					
(2) Is all production from sam	ne source of supply?	□No			
(3) Has all interest owners been notified by certified mail of the proposed commingling?					
(4) Measurement type:					
	(C) DOOL	and I EASE COMMIN	ICI INC		
		and LEASE COMMIN  heets with the following i			
(1) Complete Sections A and		neets with the following i	mormation		
(1) Complete Sections A and	<u></u>				
	(D) OFF-LEASE	STORAGE and MEA	SUREMENT		
		sheets with the following			
(1) Is all production from same source of supply? Yes No					
(2) Include proof of notice to all interest owners.					
h					
	(E) ADDITIONAL IN			ypes)	
		heets with the following i	information		
	acility, including legal location.				
(2) A plat with lease boundaries showing all well and facility locations. Include lease numbers if Federal or State lands are involved.					
(3) Lease Names, Lease and Well Numbers, and API Numbers.					
I hereby certify that the informa	tion above is true and complete to	o the best of my knowledge a	nd belief.		
	_				
SIGNATURE: Walk 5 DATE: 10/27/2022 DATE: 10/27/2022					
TYPE OR PRINT NAME BE	TH SCHENKEL	п	TELEPHONE NO	:713-497-2055	
			,		
F-MAII ADDRESS: BETH	SCHENKEL (a)(1)XV (1(1)M				

eived by OCD: 10/27/2	2022 4:00:05 PM			Page 1 Revised March 23, 2017
RECEIVED:	REVIEWER:	TYPE:	APP NO:	
	- Geologia 1220 South St. Fr	ABOVE THIS TABLE FOR OCC DIVISION USES OF COMMERCE AND ABOVE THIS TABLE FOR OCCUPING ABOVE THE ABOVE THIS TABLE FOR OCCUPING ABOVE THE ABOVE THIS TABLE FOR OCCUPING ABOVE THE A	on DIVISION reau – e, NM 87505	OF NEW MARKET OF
THIS	CHECKLIST IS MANDATORY FOR AL		S FOR EXCEPTIONS TO DIV	ision rules and
Applicant: OXY U				lumber: <u>16696</u>
	ATO 30_31 STATE COM #4H &			-45923 & MULTIPLE
POOI: KED TANK, BUI	NE SPRING, EAST & MULTIPLE		Pool Cod	<b>1e:</b> 51687 & MULTIPLE
SUBMIT ACCUR	ATE AND COMPLETE INI	ORMATION REQUIRED INDICATED BELOW	TO PROCESS THE	TYPE OF APPLICATION
A. Location  B. Check of [1] Com  [1] Inject  2) NOTIFICATION  A. Offset  B. Royal  C. Applie	CATION: Check those  - Spacing Unit - Simult  NSL NSP(PR  ne only for [1] or [1]  mingling - Storage - M  DHC CTB P  ction - Disposal - Pressu  WFX PMX SV  I REQUIRED TO: Check operators or lease hol ty, overriding royalty or cation requires published cation and/or concurre	easurement LC PC OLS  OJECT AREA) EOR  HOSP (PRO  DIFFERENCE OF THE PRO  THOSE WHICH APPLY.  THOSE WHICH APPLY.  THOSE WHICH APPLY.  THOSE WHICH OWNERS  WHERS, revenue OWNERS  THOSE OWNERS  THOSE WHICH APPLY.	□OLM ed Oil Recovery □PPR	FOR OCD ONLY  Notice Complete Application Content
E. ■ Notifia F. □ Surfaa G.■ For al	cation and/or concurrence owner of the above, proof optice required	ent approval by BLM	_ ation is attached	Complete , and/or,
administrative understand th	N: I hereby certify that a approval is accurate a at no action will be talue submitted to the Div	and <b>complete</b> to the become on this application	est of my knowle	edge. I also
N	ote: Statement must be comple	ted by an individual with man	agerial and/or supervise	ory capacity.
			10/27/2022	
BETH SCHENKEL		_	Date	
Print or Type Name			712 407 2055	

Phone Number

e-mail Address

BETH\_SCHENKEL@OXY.COM

Signature

# APPLICATION FOR POOL LEASE COMMINGLE & OFF-LEASE MEASUREMENT AND SALES Gas Production at Various Facilities in Red Tank Area

OXY USA INC requests approval for a pool lease commingle and off-lease measurement and sales for gas production for the facilities listed below. The gas sales meter is located at A-30-22S-33E.

Each facility has a sales-quality orifice meter (BLM gas FMP or equivalent meter) that continuously measures gas volume before it leaves the facility. Any commingling of wells upstream of these meters has been approved according to the Commingle Orders for each individual facility (listed below).

This commingle request also includes future wells within the same pools and leases/CAs of the wells listed below.

#### **FACILITES TO BE ADDED:**

# Red Tank 27-28 OGS (E 27 T22S R32E) Allocation by well test is pending approval

RED TANK 27-28 OGS	CTB PENDING
WELL	API
PAW SWAP 12_36 FED COM 11H	30-025-XXXXX
PAW SWAP 12_36 FED COM 21H	30-025-XXXXX

#### **EXISTING FACILITES:**

# Taco Cat Battery (E 27 T22S R32E) Allocation by well test is approved per Order PLC 790

TACO CAT BATTERY	PLC 790
WELL	API
TACO CAT 27 34 FEDERAL COM #011H	30-025-44933
TACO CAT 27 34 FEDERAL COM #021H	30-025-44934
TACO CAT 27 34 FEDERAL COM #031H	30-025-44935
TACO CAT 27 34 FEDERAL COM #024H	30-025-46949
TACO CAT 27 34 FEDERAL COM #025H	30-025-46934
TACO CAT 27 34 FEDERAL COM #026H	30-025-46935
TACO CAT 27 34 FEDERAL COM #032H	30-025-46925
TACO CAT 27 34 FEDERAL COM #034H	30-025-46936
TACO CAT 27 34 FEDERAL COM #033H	30-025-46926
TACO CAT 27 34 FEDERAL COM #035H	30-025-46937

# Avogato Battery (A 30 T22S R33E) Allocation by well test is approved per Order PLC 596D

AVOGATO BATTERY	PLC 596D
WELL	API
RED TANK 31 STATE 5H	30-025-41885
SENILE FELINES 18_7 STATE COM 21H	30-025-48745
SENILE FELINES 18_7 STATE COM 22H	30-025-48746
SENILE FELINES 18_7 STATE COM 24H	30-025-48748
SENILE FELINES 18_7 STATE COM 25H	30-025-48749
SENILE FELINES 18_7 STATE COM 26H	30-025-48750
SENILE FELINES 18_7 STATE COM 31H	30-025-48751
SENILE FELINES 18_7 STATE COM 311H	30-025-48756
SENILE FELINES 18_7 STATE COM 312H	30-025-48758
SENILE FELINES 18_7 STATE COM 34H	30-025-48754
SENILE FELINES 18_7 STATE COM 313H	30-025-48757
SENILE FELINES 18_7 STATE COM 35H	30-025-48755
SENILE FELINES 18_7 STATE COM 23H	30-025-48747
SENILE FELINES 18_7 STATE COM 32H	30-025-48752
RED TANK 30-31 STATE COM 14H	30-025-44193
RED TANK 30-31 STATE COM 24Y	30-025-44161
RED TANK 30-31 STATE COM 34H	30-025-44063
AVOGATO 30 31 STATE COM 4H	30-025-45923
AVOGATO 30 31 STATE COM 14H	30-025-45959
AVOGATO 30 31 STATE COM 24H	30-025-45960
AVOGATO 30 31 STATE COM 25H	30-025-45961
AVOGATO 30 31 STATE COM 34H	30-025-45930
AVOGATO 30 31 STATE COM 74H	30-025-45964
AVOGATO 30 31 STATE COM 35H	30-025-45931
AVOGATO 30 31 STATE COM 11H	30-025-45956
AVOGATO 30 31 STATE COM 12H	30-025-45957
AVOGATO 30 31 STATE COM 13H	30-025-45958
AVOGATO 30 31 STATE COM 21H	30-025-45924
AVOGATO 30 31 STATE COM 22H	30-025-45925
AVOGATO 30 31 STATE COM 23H	30-025-45926
AVOGATO 30 31 STATE COM 31H	30-025-45929
AVOGATO 30 31 STATE COM 33H	30-025-45928
AVOGATO 30 31 STATE COM 32H	30-025-45927

#### **Additional Application Components:**

A map detailing the lease boundary and facility locations is attached.

The gas meters will be calibrated on a regular basis per API, NMOCD and BLM specifications.

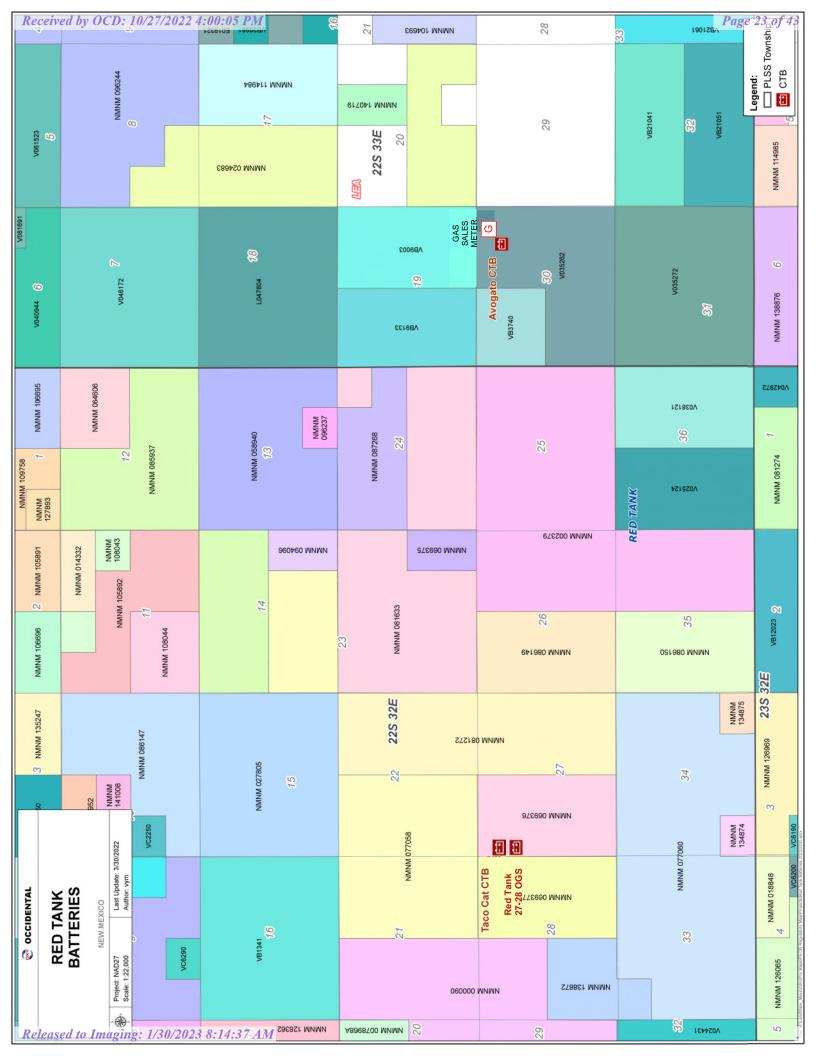
Pursuant to Statewide rule 19.15.12.10(C)(4)(g) OXY USA INC requests the option to include additional pools or leases within the defined parameters set forth in the Order for future additions.

Requirements of Orders R-22101 and R-22102 will be met.

Commingling will not reduce the individual wells' production value or otherwise adversely affect the interest owners. It is the most effective means of producing the reserves.

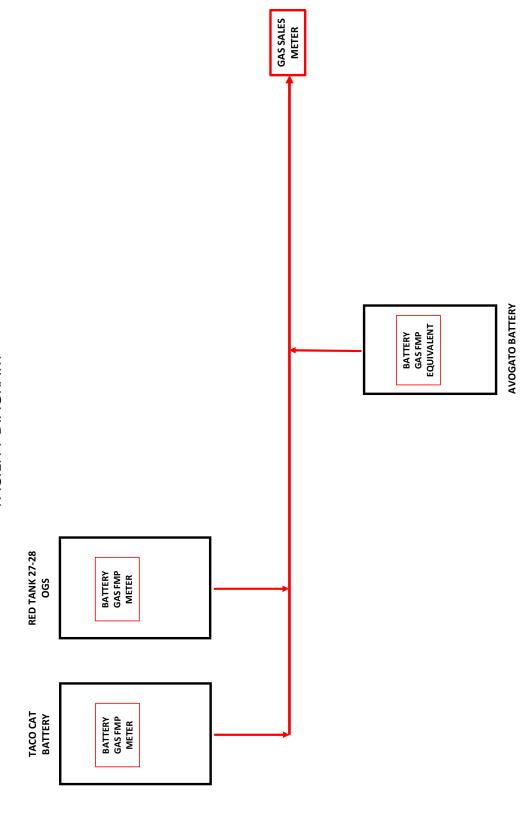
The surface commingle application will be submitted separately for approval per NMOCD, SLO and BLM regulations.

OXY USA INC understands the requested approval will not constitute the granting of any right-of-way or construction rights not granted by the lease instrument.



Received by OCD: 10/27/2022 4:00:05 PM

# GAS COMMINGLE FOR TACO CAT/AVOGATO BATTERIES FACILITY DIAGRAM



#### **RED TANK AREA FACILITIES**

BATTERY	DRY BTU
TACO CAT BATTERY	1283
AVOGATO BATTERY	1225
RED TANK 27-28 OGS	1280

5 Greenway Plaza, Suite 110, Houston, Texas 77046 P.O. Box 4294, Houston, Texas 77210-4294 Direct: 713.497.2055 Beth Schenkel@oxy.com

October 27, 2022

Re: Request for Pool and Lease Commingling and Off-lease Measurement and Sales for Gas Production at Facilities in Red Tank Area

- Taco Cat Battery PLC 790
- Avogato Battery PLC 596A
- Red Tank 27-28 OGS CTB pending approval

#### Dear Interest Owner:

This is to advise you that OXY USA INC is filing an application with the NMOCD to commingle gas production at the facilities listed above. Each facility has a sales-quality orifice meter (BLM gas FMP or equivalent meter) that continuously measures gas volume before it leaves the facility. Any commingling of wells upstream of these meters has been approved according to the Orders for each individual facility (listed above).

This commingle request includes the current and future wells in the leases and pools listed in the application. A copy of the application submitted to the Division is attached.

Any objections or requests for a hearing regarding this application must be submitted to the New Mexico Oil Conservation Division Santa Fe Office within 20 Days from the date of this letter. Pursuant to Statewide rule 19.15.12.10(C)(4)(g) OXY USA INC requests the option to include additional pools or leases within the defined parameters set forth in the Order for future additions.

For questions regarding this application, please contact Beth Schenkel at (713) 497-2055 or Beth\_Schenkel@oxy.com.

Respectfully,

OXY USA INC
Beth Schenkel

Regulatory Compliance Manager

aprilth Some

222
7
/27
10
Ž
٥
Ę
Σ

Name Atlas OBO Energy LP 2019 PERMIAN BASIN JV ACCELERATE RESOURCES OPERATING LLC	Company Name	Address	ij	State	ZID	Tracking Number
Atlas OBO Energy LP 2019 PERMIAN BASIN JV ACCELERATE RESOURCES OPERATING LLC			City	1		II dehing itaning.
2019 PERMIAN BASIN JV ACCELERATE RESOURCES OPERATING LLC		1900 St James Place STE 800	Houston	ĭ	77056	9414811898765810350172
ACCELERATE RESOURCES OPERATING LLC		P O BOX 10	FOLSOM	ΓA	70437	_9414811898765810350318
		7950 LEGACY DRIVE SUITE 500	PLANO	Χ̈́	75024	9414811898765810350356
BRIGHAM MINERALS		5914 W COURTYARD DRIVE STE 200	AUSTIN	ΤX	78730	9414811898765810350363
CAL MON OIL COMPANY		200 N LORAINE ST STE 1404	MIDLAND	ΤX	79701	9414811898765810350325
CAMPECHE PETRO LP		500 COMMERCE ST STE 600	FORT WORTH	X	76102	_9414811898765810350301
CANYON PROPERTIES LLC		1500 BROADWAY STE 1212	LUBBOCK	ΤX	79401	9414811898765810350349
CARDINAL PLASTICS INC		PO BOX 935	ODESSA	ΤX	79760	_9414811898765810350387
CASE ENERGY PARTNERS LLC		PO BOX 600111	DALLAS	ΤX	75360	_9414811898765810350332
CEP MINERALS - TEXAS LLC		PO BOX 601053	DALLAS	X	75360	_9414811898765810350370
<b>COLLINS &amp; JONES INVESTMENTS LLC</b>		3824 CEDAR SPRINGS RD NO 414	DALLAS	ΤX	75219	_9414811898765810350059
CONRAD E COFFIELD		500 RODEO ROAD NO 202	SANTA FE	ΣN	87505	_9414811898765810350066
CONRAD E COFFIELD ESTATE		3508 FAR WEST BLVD STE 170	AUSTIN	XT	78731	_9414811898765810350028
CROWN OIL PARTNERS LP		PO BOX 50820	MIDLAND	XT	79710	_9414811898765810350004
DAVENPORT CONGER PROPERTIES LP		PO BOX 3511	MIDLAND	XT	79702	_9414811898765810350097
DAVID CROMWELL		2008 COUNTRY CLUB DR	MIDLAND	X	79701	9414811898765810350042
DEANE DURHAM		PO BOX 50820	MIDLAND	XT	79710	_9414811898765810350080
ELIZABETH EATON DOYLE		18 MOCCASIN TRAIL	SANDIA PARK	NΝ	87047	_9414811898765810350035
GERARD G VAVREK		1521 2ND AVE NO 1604	SEATTLE	WA	98101	_9414811898765810350073
GOOD NEWS MINERALS LLC		PO BOX 50820	MIDLAND	XT	79710	_9414811898765810350417
H JASON WACKER		5601 HILLCREST	MIDLAND	XT	79707	9414811898765810350455
J M WELBORN TRUST		1401 AVENUE Q	LUBBOCK	¥	79401	9414811898765810350462
JAMES ADELSON & FAMILY 2015 TRUSTS		15 EAST 5TH STREET SUITE 3300	TULSA	OK	74103	_9414811898765810350400
JESSE A FAUGHT JR		PO BOX 52603	MIDLAND	X	79710	_9414811898765810350448
JUDITH K MARTIN		25 LAKES DRIVE	MIDLAND	ΤX	79705	9414811898765810350431
KALEB SMITH		2501 LUBBOCK AVE	FORT WORTH	ΤX	76109	_9414811898765810350516
KASTMAN OIL COMPANY		P O BOX 5930	LUBBOCK	ΤX	79408	9414811898765810350561
LMC ENERGY		262 CARROLL STREET	FORT WORTH	¥	76107	9414811898765810350509
MAVROS MINERALS II LLC		PO BOX 50820	MIDLAND	X	79710	_9414811898765810350592
MICHAEL MOYLETT		2506 TERRACE AVE	MIDLAND	¥	79705	9414811898765810350547
MINERALS MANAGEMENT SERVICE		620 E GREENE STREET	CARLSBAD	Σ	88220	9414811898765810350585
OAK VALLEY MINERAL & LAND LP		P O BOX 50820	MIDLAND	X	79710	9414811898765810350530
PADON ENERGY LLC		P O BOX 824670	DALLAS	¥	75382	9414811898765810350578
PATRICK K MONAGHAN TRUST		2610 W SUNNYSIDE AVE	CHICAGO	-	60625	_9414811898765810358215
POST OAK CROWN IV LLC		34 S WNDEN STE 300	HOUSTON	ΤX	77056	_9414811898765810358253
POST OAK CROWN IV-B LLC		34 WYNDEN STE 300	HOUSTON	X	77056	_9414811898765810358222
RC JOHNSON JR LTD		1401 AVENUE Q	LUBBOCK	XT	79401	_9414811898765810358208
ROBERT M DAVENPORT JR		104 S PECOS	MIDLAND	XT	79701	_9414811898765810358291
SDS PROPERTIES INC		P O BOX 246	ROSWELL	ΣN	88202	- 11
SILVERSTONE RESOURCES INC		106 ROW THREE	LAFAYETTE	Υ	70508	- 11
SOLAR FLARE INVESTMENTS LLC		1801 RED BUD LN STE B248	ROUND ROCK	X	78664	_9414811898765810358819

STATE OF NEW MEXICO		P O BOX 1148	SANTA FE	ΣZ	87504	_9414811898765810358857
STATES ROYALTY LIMITED PARTNERSHIP		P O BOX 911	BRECKENRIDGE	X	76424	_9414811898765810358864
TOCOR INVESTMENTS INC		P O BOX 293	MIDLAND	X	79702	_9414811898765810358826
TUMBLER ENERGY PARTNERS LLC		3811 TURTLE CREEK BLVD SUITE 1100	DALLAS	X	75219	_9414811898765810358802
TUMBLER OPERATING PARTNERS LLC		3811 TURTLE CREEK BLVD SUITE 1100	DALLAS	X	75219	_9414811898765810358895
WADE PETROLEUM CORPORATION		9 BROKEN ARROW PL	SANDIA PARK	ΝN	87047	_9414811898765810358840
WPX ENERGY		333 WEST SHERIDAN AVE	OKLAHOMA CITY	OK	73102	_9414811898765810358888
WPX ENERGY PERMIAN LLC		333 WEST SHERIDAN AVE	OKLAHOMA CITY	OK	73102	73102 _9414811898765810358833
WROXTON RESOURCES LLC		PO BOX 471241	FORT WORTH	X	76147	76147 _9414811898765810358871
XTO HOLDINGS LLC		PO BOX 840780	DALLAS	XX	75284	75284 _9414811898765810358710
ZUNIS ENERGY		15 EAST 5TH STREET SUITE 3300	TULSA	OK	74103	74103 _9414811898765810358765
COG OPERATING LLC	ATTN REGULATORY DEPT	600 W ILLINOIS AVE	MIDLAND	XX	79701	79701 _9414811898765810358727
CONCHO OIL & GAS LLC	ATTN REGULATORY DEPT	600 W ILLINOIS AVE	MIDLAND	XX	79701	79701 _9414811898765810358703
STRATEGIC ENERGY INCOME FUND IV LP		1521 NORTH COOPER ST, STE 400	ARLINGTON	XT	76011	76011 _9414811898765810358796
THE ALLAR COMPANY		PO BOX 1567	GRAHAM	XT	76450	76450 _9414811898765810358741
HIGHLAND TEXAS ENERGY CO		11886 GREENVILLE AVE., STE 106D	DALLAS	XT	75243	75243 _9414811898765810358789
CHEVRON MIDCONTINENT LP		1400 SMITH ST	HOUSTON	TX	77002	77002 _9414811898765810358734
AXIS ENERGY CORP		121 W 3RD STREET	ROSWELL	NΜ	88210	88210 _9414811898765810358918

### STATE OF NEW MEXICO ENERGY, MINERALS AND NATURAL RESOURCES DEPARTMENT OIL CONSERVATION DIVISION

# APPLICATION FOR SURFACE COMMINGLING SUBMITTED BY OXY USA, INC.

ORDER NO. PLC-835-A

#### **ORDER**

The Director of the New Mexico Oil Conservation Division ("OCD"), having considered the application and the recommendation of the OCD Engineering Bureau, issues the following Order.

#### **FINDINGS OF FACT**

- 1. Oxy USA, Inc. ("Applicant") submitted a complete application to surface commingle the gas production from the pools, leases, and wells identified in Exhibit A ("Application").
- 2. Applicant proposed a method to allocate the gas production to the pools, leases, and wells to be commingled.
- 3. Applicant stated that it intends to keep the gas production from one or more group(s) of wells identified in Exhibit D segregated from the gas production from all other wells prior to measuring that production with an allocation meter.
- 4. To the extent that ownership is identical, Applicant submitted a certification by a licensed attorney or qualified petroleum landman that the ownership in the pools, leases, and wells to be commingled is identical as defined in 19.15.12.7.B. NMAC.
- 5. To the extent that ownership is diverse, Applicant provided notice of the Application to all persons owning an interest in the gas production to be commingled, including the owners of royalty and overriding royalty interests, regardless of whether they have a right or option to take their interests in kind, and those persons either submitted a written waiver or did not file an objection to the Application.
- 6. Applicant provided notice of the Application to the Bureau of Land Management ("BLM") or New Mexico State Land Office ("NMSLO"), as applicable.
- 7. Applicant certified the commingling of gas production from the pools, leases, and wells will not in reasonable probability reduce the value of the gas production to less than if it had remained segregated.
- 8. Applicant in the notice for the Application stated that it sought authorization to prospectively include additional pools, leases, and wells in accordance with 19.15.12.10.C.(4)(g) NMAC.
- 9. Applicant stated that it sought authorization to surface commingle and off-lease measure, as applicable, gas production from wells which have not yet been approved to be drilled, but will produce from a pool and lease identified in Exhibit A.

Order No. PLC-835-A Page 1 of 6

- 10. Applicant stated that it sought authorization to surface commingle and off-lease measure, as applicable, gas production from the well(s) identified in Exhibit C which produce from pools and leases identified in Exhibit A but is currently authorized to be part of the commingling project authorized within Order PLC-767-C.
- 11. Applicant submitted or intends to submit one or more proposed communitization agreement(s) ("Proposed Agreement(s)") to the BLM or NMSLO, as applicable, identifying the acreage of each lease to be consolidated into a single pooled area ("Pooled Area"), as described in Exhibit B.

#### **CONCLUSIONS OF LAW**

- 12. OCD has jurisdiction to issue this Order pursuant to the Oil and Gas Act, NMSA 1978, §§ 70-2-6, 70-2-11, 70-2-12, 70-2-16, and 70-2-17, 19.15.12. NMAC, and 19.15.23. NMAC.
- 13. Applicant satisfied the notice requirements for the Application in accordance with 19.15.12.10.A.(2) NMAC, 19.15.12.10.C.(4)(c) NMAC, and 19.15.12.10.C.(4)(e) NMAC, as applicable.
- 14. Applicant satisfied the notice requirements for the Application in accordance with 19.15.23.9.A.(5) NMAC and 19.15.23.9.A.(6) NMAC, as applicable.
- 15. Applicant's proposed method of allocation, as modified herein, complies with 19.15.12.10.B.(1) NMAC or 19.15.12.10.C.(1) NMAC, as applicable.
- 16. Commingling of gas production from state, federal, or tribal leases shall not commence until approved by the BLM or NMSLO, as applicable, in accordance with 19.15.12.10.B.(3) NMAC and 19.15.12.10.C.(4)(h) NMAC.
- 17. Applicant satisfied the notice requirements for the subsequent addition of pools, leases, and wells in the notice for the Application, in accordance with 19.15.12.10.C.(4)(g) NMAC. Subsequent additions of pools, leases, and wells within Applicant's defined parameters, as modified herein, will not, in reasonable probability, reduce the commingled production's value or otherwise adversely affect the interest owners in the production to be added.
- 18. By granting the Application with the conditions specified below, this Order prevents waste and protects correlative rights, public health, and the environment.

#### **ORDER**

1. Applicant is authorized to surface commingle gas production from the pools, leases, and wells identified in Exhibit A.

Applicant is authorized to store and measure gas production off-lease from the pools, leases, and wells identified in Exhibit A at a central tank battery or gas title transfer meter described in Exhibit A.

Applicant is authorized to surface commingle gas production from wells not included in Exhibit A but that produce from a pool and lease identified in Exhibit A.

Order No. PLC-835-A Page 2 of 6

Applicant is authorized to store and measure gas production off-lease from wells not included in Exhibit A but that produce from a pool and lease identified in Exhibit A at a central tank battery or gas title transfer meter described in Exhibit A.

Applicant is authorized to surface commingle and off-lease measure, as applicable, gas production from the well(s) identified in Exhibit C that produce from a pool and lease identified in Exhibit A once the well(s) have been removed from the commingling project currently authorized within Order PLC-767-C.

- 2. This Order supersedes Order PLC-835.
- 3. For each Pooled Area described in Exhibit B, Applicant shall submit a Proposed Agreement to the BLM or NMSLO, as applicable, prior to commencing gas production. If Applicant fails to submit the Proposed Agreement, this Order shall terminate on the following day.

No later than sixty (60) days after the BLM or NMSLO approves or denies a Proposed Agreement, Applicant shall submit a Form C-103 to OCD with a copy of the decision and a description of the approved lands, as applicable. If Applicant withdraws or the BLM or NMSLO denies a Proposed Agreement, this Order shall terminate on the date of such action, and Applicant shall cease commingling the production from the Pooled Area. If the BLM or NMSLO approves but modifies the Proposed Agreement(s), Applicant shall comply with the approved Agreement(s), and no later than sixty (60) days after such decision, Applicant shall submit a new surface commingling application to OCD to conform this Order with the approved Agreement(s). If Applicant fails to submit the new surface commingling application or OCD denies the new surface commingling application, this Order shall terminate on the date of such action.

Applicant shall allocate the gas production to each lease within a Pooled Area in proportion to the acreage that each lease bears to the entire acreage of the Pooled Area described in Exhibit B until the Proposed Agreement which includes the Pooled Area is approved. After the Proposed Agreement is approved, the gas production from the Pooled Area shall be allocated as required by the BLM's or NMSLO's, as applicable, approval of the Agreement, including any production that had been allocated previously in accordance with this Order.

- 4. The allocation of gas production to wells not included in Exhibit A but that produce from a pool and lease identified in Exhibit A shall be determined in the same manner as to wells identified in Exhibit A that produce from that pool and lease, provided that if more than one allocation method is being used or if there are no wells identified in Exhibit A that produce from the pool and lease, then allocation of gas production to each well not included in Exhibit A shall be determined by OCD prior to commingling production from it with the production from another well.
- 5. The allocation of gas production to each group of wells identified in Exhibit D shall be determined by separating and metering the production from each group as described by Train in Exhibit D prior to commingling that production with production from any other well.

Order No. PLC-835-A Page 3 of 6

6. The allocation of gas production shall be based on the production life of each well as measured for three periods: (a) the initial production period shall be measured from the first production until the earlier of either the peak production rate or thirty (30) days after the first production; (b) the plateau period shall be measured from the end of the initial production period to the peak decline rate; and (c) the decline period shall be measured from the end of the plateau period until the well is plugged and abandoned.

During the initial production period, the gas production for each well identified in Exhibit A shall be allocated using a production curve calculated from a minimum of ten (10) well tests per month, except that any day in which a well test cannot achieve an accurate result due to a temporary change in gas production shall not be included in the computation of time determining the well test schedule. The production curve shall be calculated by interpolating daily production for each day using the known daily production obtained by well tests and shall use a method of interpolation that is at minimum as accurate as maintaining a constant rate of change for each day's production between the known daily production values.

During the plateau period, the gas production for each well identified in Exhibit A shall be allocated using a minimum of three (3) well tests per month.

During the decline period, the gas production for each well identified in Exhibit A shall be allocated as follows: (a) a minimum of three (3) well tests per month when the decline rate is greater than twenty-two percent (22%) per month; (b) a minimum of two (2) well tests per month when the decline rate is between twenty-two percent (22%) and ten percent (10%) per month; and (c) a minimum of one (1) well test per month when the decline rate is less than ten percent (10%) per month.

Upon OCD's request, Applicant shall submit a Form C-103 to the OCD Engineering Bureau that contains the decline rate curve and other relevant information demonstrating the production life of a well.

Applicant shall conduct a well test by separating and metering the gas production from that well for either (a) a minimum of twenty-four (24) consecutive hours; or (b) a combination of nonconsecutive periods that meet the following conditions: (i) each period shall be a minimum of six (6) hours; and (ii) the total duration of the nonconsecutive periods shall be a minimum of eighteen (18) hours.

The well test requirements of this Order shall be suspended for any well shut-in for a period that continues for more than fifteen (15) days until the well commences production.

7. Applicant shall measure and market the commingled gas at a well pad, central delivery point, central tank battery, or gas title transfer meter described in Exhibit A in accordance with this Order and 19.15.19.9. NMAC, provided however that if the gas is vented or flared, and regardless of the reason or authorization pursuant to 19.15.28.8.B. NMAC for such venting or flaring, Applicant shall measure or estimate the gas in accordance with 19.15.28.8.E. NMAC.

Order No. PLC-835-A Page 4 of 6

- 8. Applicant shall calibrate the meters used to measure or allocate gas production in accordance with 19.15.12.10.C.(2) NMAC.
- 9. If the commingling of gas production from any pool, lease, or well reduces the value of the commingled gas production to less than if it had remained segregated, no later than sixty (60) days after the decrease in value has occurred Applicant shall submit a new surface commingling application to OCD to amend this Order to remove the pool, lease, or well whose gas production caused the decrease in value. If Applicant fails to submit a new application, this Order shall terminate on the following day, and if OCD denies the application, this Order shall terminate on the date of such action.
- 10. Applicant may submit an application to amend this Order to add pools, leases, and subsequently drilled wells with spacing units adjacent to or within the tracts commingled by this Order by submitting a Form C-107-B in accordance with 19.15.12.10.C.(4)(g) NMAC, provided the pools, leases, and subsequently drilled wells are within the identified parameters included in the Application.
- 11. If a well is not included in Exhibit A but produces from a pool and lease identified in Exhibit A, then Applicant shall submit Forms C-102 and C-103 to the OCD Engineering Bureau after the well has been approved to be drilled and prior to off-lease measuring or commingling oil or gas production from it with the production from another well. The Form C-103 shall reference this Order and identify the well, proposed method to determine the allocation of gas production to it, and the location(s) that commingling of its production will occur.
- 12. For the well(s) included in Exhibit C that produce from a pool and lease identified in Exhibit A, Applicant shall submit Forms C-102 and C-103 to the OCD Engineering Bureau after the well has been removed from the commingling project currently authorized within Order PLC-767-C and prior to including it in the commingling project authorized within this Order. The Form C-103 shall reference this Order and identify the well, proposed method to determine the allocation of gas production to it, and the location(s) that commingling of its production will occur.
- 13. Applicant shall not commence commingling oil or gas production from state, federal, or tribal leases until approved by the BLM or NMSLO, as applicable.
- 14. If OCD determines that Applicant has failed to comply with any provision of this Order, OCD may take any action authorized by the Oil and Gas Act or the New Mexico Administrative Code (NMAC).
- 15. OCD retains jurisdiction of this matter and reserves the right to modify or revoke this Order as it deems necessary.

Order No. PLC-835-A Page **5** of **6** 

STATE OF NEW MEXICO OIL CONSERVATION DIVISION

DYLAN M. FUGE

**DIRECTOR (ACTING)** 

Order No. PLC-835-A Page 6 of 6

**DATE:** 1/28/2023

#### State of New Mexico Energy, Minerals and Natural Resources Department

## Exhibit A

Order: PLC-835-A

Operator: Oxy USA, Inc. (16696)

**Central Tank Battery: Taco Cat Battery** 

Central Tank Battery Location: UL E, Section 27, Township 22 South, Range 32 East

Central Tank Battery: Avogato 30 31 State Battery

Central Tank Battery Location: UL A, Section 30, Township 22 South, Range 33 East

Central Tank Battery: Red Tank 27 28 Oil Gathering Station

Central Tank Battery Location: UL E, Section 27, Township 22 South, Range 32 East Gas Title Transfer Meter Location: UL A, Section 30, Township 22 South, Range 33 East

#### **Pools**

Pool Name	Pool Code
<b>RED TANK; BONE SPRING</b>	51683
<b>RED TANK; BONE SPRING, EAST</b>	51687
WC-025 G-09 S223332A; UPR WOLFCAMP	98177
WC-025 G-08 S223227D; UPPER WOLFCAMP	98286

## Leases as defined in 19.15.12.7(C) NMAC

Lease	UL or Q/Q	S-T-R
CA Wolfcamp NMNM 144210	All	27-22S-32E
CA Woncamp NWINW 144210	All	34-22S-32E
CA Bone Spring NMNM 144209	All	27-22S-32E
CA bone Spring NWINWI 144209	All	34-22S-32E
CA Bone Spring NMSLO PUN 1366786	E/2 E/2	30-22S-33E
CA Done Spring Wisho 1 01 1300/80	E/2 E/2	31-22S-33E
CA Bone Spring NMSLO PUN 1378315	<b>E/2</b>	30-22S-33E
CA Done Spring Wisho 1 0W 1370313	E/2	31-22S-33E
CA Wolfcamp NMSLO PUN 1378881	<b>E/2</b>	30-22S-33E
CA Wolfcamp WilsEO 1 01V 1370001	E/2	31-22S-33E
CA Bone Spring NMSLO PUN 1378301	W/2	30-22S-33E
CA Done Spring Wisho 1 01 1370301	W/2	31-22S-33E
CA Bone Spring NMSLO PUN 1380825	W/2	30-22S-33E
CA Done Spring Wide Town 1300023	W/2	31-22S-33E
CA Bone Spring NMSLO PUN 1395874	W/2	7-22S-33E
	W/2	18-22S-33E
CA Bone Spring NMSLO PUN 1395889	BCFGJKNO	7-22S-33E
CA Done Spring Wilder 1 01 1373007	BCFGJKNO	18-22S-33E
CA Bone Spring NMSLO PUN 1395891	<b>E/2</b>	7-22S-33E
CA Done Spring Wisho 1 ON 1373071	E/2	18-22S-33E
	W/2 W/2	36-21S-32E
CA Bone Spring NMNM105794788	W/2 W/2	1-22S-32E
	W/2 W/2	12-22S-32E
V0 3527 0002	N/2 N/2	31-22S-33E
V0 4617 0002	All	7-22S-33E
L0 4780 0004	All	18-22S-33E

	Wells			
Well API	Well Name	UL or Q/Q	S-T-R	Pool
30-025-44933	Taco Cat 27 34 Federal Com #11H	All	27-22S-32E	51683
30-023-44/33	1 aco Cat 27 34 rederat Com #1111	All	34-22S-32E	31003
30-025-44934	Taco Cat 27 34 Federal Com #21H	All	27-22S-32E	51683
	Tues out 27 011 euclin com #211	All	34-22S-32E	21000
30-025-46949	Taco Cat 27 34 Federal Com #24H	All	27-22S-32E	51683
		All	34-22S-32E	
30-025-46934	Taco Cat 27 34 Federal Com #25H	All	27-22S-32E	51683
		All	34-22S-32E	
30-025-46935	Taco Cat 27 34 Federal Com #26H	All	27-22S-32E	51683
		All	34-22S-32E	
30-025-46925	Taco Cat 27 34 Federal Com #32H	All	27-22S-32E	51683
		All All	34-22S-32E 27-22S-32E	
30-025-46936	Taco Cat 27 34 Federal Com #34H	All	34-22S-32E	51683
		All	27-22S-32E	
30-025-44935	Taco Cat 27 34 Federal Com #31H	All	34-22S-32E	98286
		All	27-22S-32E	
30-025-46926	Taco Cat 27 34 Federal Com #33H	All	34-22S-32E	98286
		All	27-22S-32E	
30-025-46937	Taco Cat 27 34 Federal Com #35H	All	34-22S-32E	98286
		W/2	30-22S-33E	-1.60-
30-025-45927	Avogato 30 31 State Com #32H	W/2	31-22S-33E	51687
20.025.45056	1 20 24 Ct	W/2	30-22S-33E	#4.60 <b>#</b>
30-025-45956	Avogato 30 31 State Com #11H	W/2	31-22S-33E	51687
20 025 45057	Aviagata 20 21 State Com #12H	W/2	30-22S-33E	51(07
30-025-45957	Avogato 30 31 State Com #12H	W/2	31-22S-33E	51687
30-025-45958	Avogato 30 31 State Com #13H	W/2	30-22S-33E	51687
30-023-43730	Avogato 30 31 State Com #1311	W/2	31-22S-33E	31007
30-025-45959	Avogato 30 31 State Com #14H	<b>E/2</b>	30-22S-33E	51687
	Trogato of of State Com #1111	E/2	31-22S-33E	21007
30-025-45924	Avogato 30 31 State Com #21H	$\mathbf{W}/2$	30-22S-33E	51687
		W/2	31-22S-33E	
30-025-45925	Avogato 30 31 State Com #22H	W/2	30-22S-33E	51687
		W/2	31-22S-33E	
30-025-45926	Avogato 30 31 State Com #23H	W/2	30-22S-33E	51687
		W/2	31-22S-33E	
30-025-45960	Avogato 30 31 State Com #24H	E/2	30-22S-33E	51687
		E/2	31-22S-33E	
30-025-45961	Avogato 30 31 State Com #25H	E/2 E/2	30-22S-33E 31-22S-33E	51687
		W/2	31-22S-33E 30-22S-33E	
30-025-45929	Avogato 30 31 State Com #31H	W/2 W/2	31-22S-33E	51687
		W/2	30-22S-33E	
30-025-45928	Avogato 30 31 State Com #33H	W/2 W/2	31-22S-33E	51687
20.057.1577		E/2	30-22S-33E	
30-025-45930	Avogato 30 31 State Com #34H	E/2	31-22S-33E	51687
		3.4) Mil	01 110 00H	

30-025-45923	Avogato 30 31 State Com #4H	E/2 E/2	30-22S-33E 31-22S-33E	51687
		E/2	30-22S-33E	
30-025-45964	Avogato 30 31 State Com #74H	E/2	31-22S-33E	51687
		E/2	30-22S-33E	
30-025-45931	Avogato 30 31 State Com #35H	E/2	31-22S-33E	98177
		E/2 E/2	30-22S-33E	
30-025-44193	Red Tank 30 31 State Com #14H	E/2 E/2 E/2 E/2	31-22S-33E	51687
		E/2 E/2 E/2 E/2	30-22S-33E	
30-025-44161	Red Tank 30 31 State Com #24Y	E/2 E/2 E/2 E/2	31-22S-33E	51687
		E/2 E/2 E/2 E/2	30-22S-33E	
30-025-44063	Red Tank 30 31 State Com #34H	E/2 E/2 E/2 E/2	31-22S-33E	51687
		W/2	7-22S-33E	
30-025-48745	Senile Felines 18 7 State Com #21H			51687
		W/2	18-22S-33E	
30-025-48746	Senile Felines 18 7 State Com #22H	W/2	7-22S-33E	51687
		W/2	18-22S-33E	
30-025-48747	Senile Felines 18 7 State Com #23H	W/2	7-22S-33E	51687
		W/2	18-22S-33E	
30-025-48756	Senile Felines 18 7 State Com #311H	W/2	7-22S-33E	98177
		W/2	18-22S-33E	
30-025-48751	Senile Felines 18 7 State Com #31H	W/2	7-22S-33E	98177
00 020 10701	Senie I cines 10 / State Com notif	W/2	18-22S-33E	70177
30-025-48752	Senile Felines 18 7 State Com #32H	W/2	7-22S-33E	98177
00 020 10702	Selfic I clines 10 / State Com #0211	W/2	18-22S-33E	70177
30-025-48748	Senile Felines 18 7 State Com #24H	BCFGJKNO	7-22S-33E	51687
30-023-40740	Schile Fellies 10 / State Colli #2411	BCFGJKNO	18-22S-33E	31007
30-025-48758	Senile Felines 18 7 State Com #312H	BCFGJKNO	7-22S-33E	98177
30-023-40730	Seniie Feniies 10 / State Com #31211	BCFGJKNO	18-22S-33E	70177
30-025-48749	Senile Felines 18 7 State Com #25H	<b>E/2</b>	7-22S-33E	51687
30-025-46/49	Senile Feniles 18 / State Com #25H	<b>E/2</b>	18-22S-33E	31007
20 025 40750	Senile Felines 18 7 State Com #26H	E/2	7-22S-33E	£1.05
30-025-48750	Senile Felines 18 / State Com #20H	<b>E/2</b>	18-22S-33E	51687
20 025 40754	C	E/2	7-22S-33E	00177
30-025-48754	Senile Felines 18 7 State Com #34H	E/2	18-22S-33E	98177
20.025.40555	C 1 F 1 10 F C	E/2	7-22S-33E	00155
30-025-48755	Senile Felines 18 7 State Com #35H	E/2	18-22S-33E	98177
20.025.40555		E/2	7-22S-33E	004
30-025-48757	Senile Felines 18 7 State Com #313H	E/2	18-22S-33E	98177
		W/2 W/2	36-21S-32E	
30-025-50766	Paw Swap 12 36 Federal Com #21H	W/2 W/2	1-22S-32E	51683
		W/2 W/2	12-22S-32E	
		W/2 W/2	36-21S-32E	
30-025-50765	Paw Swap 12 36 Federal Com #11H	W/2 W/2 W/2 W/2	1-22S-32E	51683
00 0 <u>2</u> 0-30703	1 am Smap 12 00 redetat Com #1111	W/2 W/2 W/2 W/2	12-22S-32E	31003
		VV/Z VV/Z	14-445-34E	

### State of New Mexico Energy, Minerals and Natural Resources Department

## Exhibit B

Order: PLC-835-A

Operator: Oxy USA, Inc. (16696)

	Pooled Areas				
Pooled Area	UL or Q/Q	S-T-R	Acres	Pooled Area ID	
CA Wolfcamp NMSLO	W/2	7-22S-33E	611.84	В	
CA Woncamp NWISLO	W/2	18-22S-33E	011.04	В	
CA Wolfcamp NMSLO	BCFGJKNO	7-22S-33E	640	D	
CA Woncamp NWISLO	BCFGJKNO	18-22S-33E	040	D	
CA Walfaaran NMSI O	E/2	7-22S-33E	(40		
CA Wolfcamp NMSLO	E/2	10 22C 22E	640	ľ	

## **Leases Comprising Pooled Areas**

E/2

18-22S-33E

Lease	UL or Q/Q	S-T-R	Acres	Pooled Area ID
VO 46170002	W/2	7-22S-33E	305.64	В
LO 47800004	W/2	18-22S-33E	306.2	В
VO 46170002	BCFGJKNO	7-22S-33E	320	D
LO 47800004	BCFGJKNO	18-22S-33E	320	D
VO 46170002	E/2	7-22S-33E	320	$\mathbf{F}$
LO 47800004	E/2	18-22S-33E	320	F

#### **State of New Mexico**

## **Energy, Minerals and Natural Resources Department**

# **Exhibit C**

Order: PLC-835-A

Operator: Oxy USA, Inc. (16696)

## Wells

Well API	Well Name	UL or Q/Q	S-T-R
30-025-41885	Red Tank 31 State #5H	N/2 N/2	31-22S-33E

## State of New Mexico Energy, Minerals and Natural Resources Department

# **Exhibit D**

Order: PLC-835-A Operator: Oxy USA, Inc. (16696)

	Wells			
Well API	Well Name	UL or Q/Q	S-T-R	Train
20 025 44022	25-44933 Taco Cat 27 34 Federal Com #11H	All	27-22S-32E	A1
30-025-44933		All	34-22S-32E	AI
30-025-44934	Taco Cat 27 34 Federal Com #21H	All	27-22S-32E	A1
30-023-44/34		All	34-22S-32E	
30-025-46949	Taco Cat 27 34 Federal Com #24H	All	27-22S-32E	<b>A1</b>
30-023-40747	1 aco Cat 27 34 Federal Com #2411	All	34-22S-32E	AI
30-025-46934	Taco Cat 27 34 Federal Com #25H	All	27-22S-32E	<b>A1</b>
30-023-40734	Taco Cat 27 54 Federal Com #2511	All	34-22S-32E	AI
30-025-46935	Taco Cat 27 34 Federal Com #26H	All	27-22S-32E	<b>A1</b>
30-023-40733	Taco Cat 27 54 Federal Com #2011	All	34-22S-32E	AI
30-025-46925	Taco Cat 27 34 Federal Com #32H	All	27-22S-32E	<b>A1</b>
30-023-40923	Taco Cat 27 54 Federal Colli #52H	All	34-22S-32E	AI
30-025-46936	Taco Cat 27 34 Federal Com #34H	All	27-22S-32E	A1
30-025-40930	Taco Cat 27 54 Federal Com #54H	All	34-22S-32E	AI
20.025.44025	T C-+ 27 24 E-1   C #21H	All	27-22S-32E	4.1
30-025-44935	Taco Cat 27 34 Federal Com #31H	All	34-22S-32E	<b>A1</b>
20.025.46026	T C (27.24 E 1 1 C #22H	All	27-22S-32E	4.1
30-025-46926	Taco Cat 27 34 Federal Com #33H	All	34-22S-32E	<b>A1</b>
20.025.46025	T. C. (25.24 E. L. C. (1251)	All	27-22S-32E	A1
30-025-46937	Taco Cat 27 34 Federal Com #35H	All	34-22S-32E	
20.025.45025	A 20.21 Ct + C #22H	W/2	30-22S-33E	D4
30-025-45927	Avogato 30 31 State Com #32H	W/2	31-22S-33E	<b>B</b> 1
20.025.45056	A 2021 Ct 4 C	W/2	30-22S-33E	D1
30-025-45956	Avogato 30 31 State Com #11H	W/2	31-22S-33E	<b>B</b> 1
20.025.45055		W/2	30-22S-33E	D1
30-025-45957	Avogato 30 31 State Com #12H	W/2	31-22S-33E	<b>B</b> 1
20.025.45050	A4- 20 21 St-4- C #12H	W/2	30-22S-33E	D1
30-025-45958	Avogato 30 31 State Com #13H	W/2	31-22S-33E	<b>B</b> 1
20 025 45050	Avecate 20 21 State Com #14H	E/2	30-22S-33E	D1
30-025-45959	Avogato 30 31 State Com #14H	<b>E/2</b>	31-22S-33E	<b>B</b> 1
20.025.45024	A4- 20 21 St-4- C #21H	W/2	30-22S-33E	D1
30-025-45924	Avogato 30 31 State Com #21H	W/2	31-22S-33E	<b>B</b> 1
20 025 45025	Aviagata 20 21 State Com #22H	W/2	30-22S-33E	D1
30-025-45925	Avogato 30 31 State Com #22H	W/2	31-22S-33E	<b>B</b> 1
20.025.45027	Avogato 30 31 State Com #23H	W/2	30-22S-33E	B1
30-025-45926		W/2	31-22S-33E	
30-025-45960	Avogato 30 31 State Com #24H	E/2	30-22S-33E	B1
		<b>E/2</b>	31-22S-33E	
20.025.4507	30-025-45961 Avogato 30 31 State Com #25H	E/2	30-22S-33E	B1
30-025-45961		<b>E/2</b>	31-22S-33E	

30-025-45929	Avogato 30 31 State Com #31H	W/2	30-22S-33E	B1
	9	W/2	31-22S-33E	
30-025-45928	Avogato 30 31 State Com #33H	W/2	30-22S-33E	<b>B</b> 1
		W/2	31-22S-33E	
30-025-45930	Avogato 30 31 State Com #34H	<b>E/2</b>	30-22S-33E	B1
		E/2	31-22S-33E	
30-025-45923	Avogato 30 31 State Com #4H	E/2	30-22S-33E	<b>B</b> 1
	Trogato 50 51 State Com #411	E/2	31-22S-33E	<b>D</b> 1
30-025-45964	Avogato 30 31 State Com #74H	E/2	<b>30-22S-33E</b>	<b>B</b> 1
30-023-43704	Avogato 30 31 State Com #7411	E/2	31-22S-33E	DI
30-025-45931	A-va mata 20 21 State Com #2511	<b>E/2</b>	30-22S-33E	B1
30-023-43731	Avogato 30 31 State Com #35H	<b>E/2</b>	31-22S-33E	DI
30-025-44193	Red Tank 30 31 State Com #14H	E/2 E/2	30-22S-33E	
30-025-44193	Red Tank 50 51 State Com #14H	E/2 E/2	31-22S-33E	<b>B</b> 1
20.025.44161	D. J. TI. 20 21 C4-4- C #24V	E/2 E/2	30-22S-33E	D1
30-025-44161	Red Tank 30 31 State Com #24Y	E/2 E/2	31-22S-33E	<b>B</b> 1
20.025.44062	D 1T 1 20 21 Ct 4 C	E/2 E/2	30-22S-33E	D1
30-025-44063	Red Tank 30 31 State Com #34H	E/2 E/2	31-22S-33E	<b>B</b> 1
20.025.405.45		W/2	7-22S-33E	
30-025-48745	Senile Felines 18 7 State Com #21H	W/2	18-22S-33E	<b>B</b> 1
20.025.405.46	G N T N 40 T G 110 T G	W/2	7-22S-33E	B1
30-025-48746	Senile Felines 18 7 State Com #22H	W/2	18-22S-33E	
20.025.405.45		W/2	7-22S-33E	B1
30-025-48747	Senile Felines 18 7 State Com #23H	W/2	18-22S-33E	
		W/2	7-22S-33E	
30-025-48756	Senile Felines 18 7 State Com #311H	W/2	18-22S-33E	<b>B</b> 1
		W/2	7-22S-33E	
30-025-48751	Senile Felines 18 7 State Com #31H	W/2	18-22S-33E	<b>B</b> 1
		W/2	7-22S-33E	
30-025-48752	Senile Felines 18 7 State Com #32H	W/2	18-22S-33E	<b>B</b> 1
		BCFGJKNO	7-22S-33E	
30-025-48748	Senile Felines 18 7 State Com #24H	BCFGJKNO	18-22S-33E	<b>B</b> 1
		BCFGJKNO	7-22S-33E	
30-025-48758	Senile Felines 18 7 State Com #312H	BCFGJKNO	18-22S-33E	<b>B</b> 1
		E/2	7-22S-33E	
30-025-48749	Senile Felines 18 7 State Com #25H	E/2	18-22S-33E	<b>B</b> 1
		E/2	7-22S-33E	
30-025-48750	Senile Felines 18 7 State Com #26H	E/2	18-22S-33E	<b>B</b> 1
		E/2	7-22S-33E	
30-025-48754	Senile Felines 18 7 State Com #34H	E/2 E/2	18-22S-33E	<b>B</b> 1
			7-22S-33E	
30-025-48755	Senile Felines 18 7 State Com #35H	E/2 E/2		<b>B</b> 1
	Senile Felines 18 7 State Com #313H		18-22S-33E	
30-025-48757		E/2	7-22S-33E	<b>B1</b>
		<b>E/2</b>	18-22S-33E	

		W/2 W/2	36-21S-32E	
30-025-50766	Paw Swap 12 36 Federal Com #21H	W/2 W/2	1-22S-32E	<b>C</b> 1
	_	W/2 W/2	12-22S-32E	
		W/2 W/2	36-21S-32E	
30-025-50765	Paw Swap 12 36 Federal Com #11H	W/2 W/2	1-22S-32E	<b>C1</b>
		W/2 W/2	12-22S-32E	

District I
1625 N. French Dr., Hobbs, NM 88240
Phone: (575) 393-6161 Fax: (575) 393-0720

District II 811 S. First St., Artesia, NM 88210 Phone: (575) 748-1283 Fax: (575) 748-9720

District III 1000 Rio Brazos Rd., Aztec, NM 87410 Phone:(505) 334-6178 Fax:(505) 334-6170

1220 S. St Francis Dr., Santa Fe, NM 87505 Phone:(505) 476-3470 Fax:(505) 476-3462

**State of New Mexico Energy, Minerals and Natural Resources Oil Conservation Division** 1220 S. St Francis Dr. **Santa Fe, NM 87505** 

CONDITIONS

Action 154489

#### **CONDITIONS**

Operator:	OGRID:	
OXY USA INC	16696	
P.O. Box 4294	Action Number:	
Houston, TX 772104294	154489	
	Action Type:	
	[C-107] Surface Commingle or Off-Lease (C-107B)	

#### CONDITIONS

Created By	Condition	Condition Date
dmcclure	Please review the content of the order to ensure you are familiar with the authorities granted and any conditions of approval. If you have any questions regarding this matter, please contact me.	1/30/2023