Received by OCD: 3/24/2022 11:23:54 AM

<u>District I</u> 1625 N. French Drive, Hobbs, NM 88240 District II

811 S. First St., Artesia, NM 88210

District III

1000 Rio Brazos Road, Aztec, NM 87410

District IV

1220 S. St Francis Dr., Santa Fe, NM

87505

State of New Mexico Energy, Minerals and Natural Resources Department

Form C-107-B Revised August 1, 2011

Released to Imaging: 1/30/2023 8:12:36 AM

# **OIL CONSERVATION DIVISION**

1220 S. St Francis Drive Santa Fe, New Mexico 87505

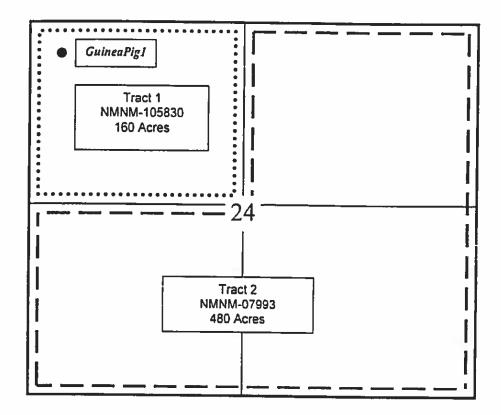
Submit the original application to the Santa Fe office with one copy to the appropriate District Office.

APPLICATION	FOR SURFACE	COMMINGLING	G (DIVERSE	OWNERSHIP)	
OPERATOR NAME: Merrion	Oil & Gas Corporation	1			
	ly Ave Farmington, N	M 87401		<del></del>	
APPLICATION TYPE:	_				
	ng Pool and Lease Co	mmingling 🖾 Off-Lease	Storage and Measur	rement (Only if not Surfac	e Commingled)
	State 🗵 Fede	eral			
Is this an Amendment to existing Order Have the Bureau of Land Management	r? □Yes ⊠No If (BLM) and State Land	"Yes", please include	the appropriate C	of the proposed comm	ingling
⊠Yes □No				——————————————————————————————————————	mgmg
	(A) POC Please attach sheet	OL COMMINGLIN s with the following in	G nformation		
(1) Pool Names and Codes	Gravities / BTU of Non-Commingled Production	Calculated Gravities / BTU of Commingled Production		Calculated Value of Commingled Production	Volumes
		_			
		[			
(2) Are any wells producing at top allowal	Land DV. Dv.		<u> </u>		
(3) Has all interest owners been notified by	y certified mail of the pro		Yes No.	ng should be approved	
		SE COMMINGLIN s with the following in			171
<ol> <li>Pool Name and Code.</li> <li>Is all production from same source of s</li> <li>Has all interest owners been notified by</li> </ol>	upply?	)	<u> </u>		
(4) Measurement type:	Other (Specify)	osed comminging:	□Yes □No	)	
		LEASE COMMIN			
(1) Complete Sections A and E.	Please attach sneets	with the following in	formation		
The state of the state of					
(D		ORAGE and MEAS		· · · · · · · · · · · · · · · · · · ·	
(1) Is all and death of the Community Community		ts with the following i	nformation		
<ul><li>(1) Is all production from same source of st</li><li>(2) Include proof of notice to all interest ov</li></ul>		1			
(E) AD		RMATION (for all with the following in		pes)	
(1) A schematic diagram of facility, includi		with the following in	iot mation	<u> </u>	
<ul><li>(2) A plat with lease boundaries showing al</li><li>(3) Lease Names, Lease and Well Numbers</li></ul>	II well and facility locations, and API Numbers.	ns. Include lease number	s if Federal or State	e lands are involved.	
I hereby certify that the information above is	true and complete to the	est of my knowledge and	belief.		
SIGNATURE: ////////////////////////////////////	1/1/2018WVI	LE:HSE & Regulatory		DATE:_3/23/2022	_
TYPE OR PRINT NAMEPhilana Thon	ıpson TE	LEPHONE NO.:_505-48	6-1171		
E-MAIL ADDRESS: nthompson@n	nerrion by				

Merrion Oil & Gas proposes to install a pipeline from the Guinea Pig #1 to tie into the midstream line, which is off lease from the location. This is to comply with the NMOCD Waste Rule. The Guinea Pig #1 will be the only well utilizing the line.

# **EXHIBIT "A"**

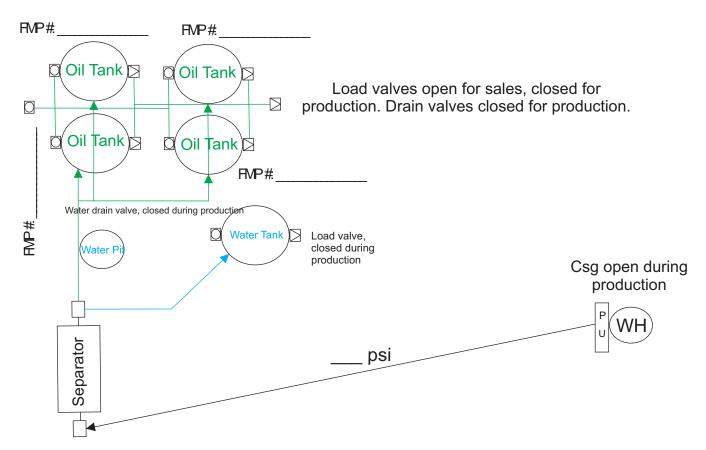
Plat of communitized area covering:
All of Section 24
Township 26 North, Range 2 West, NMPM
Rio Arriba County, New Mexico
Guinea Pig 1
Gavilan Mancos Formation

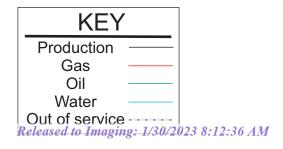


### Merrion Oil and Gas **Location Diagram** API: 30-039-27247 **Guinea Pig 1** Lease: NMNM-105830 812 FNL 818 FWL Lat: 36.4754486 Long: -107.0078201 Sec. 24 T26N R02W **NW NW** GL 7482 State: NM County: Rio Arriba Updated: 2021-3-3 Philana By: Landon Lovesee Date: 2017/07/31

Date: \_\_\_\_\_ By: \_\_\_\_ Results:







Maria S. My

# RIGHT OF WAY AND EASEMENT FOR PIPELINE

STATE OF NEW MEXICO

COUNTY OF RIO ARRIBA

KNOW ALL MEN BY THESE PRESENTS, that the undersigned STEVE L. STEVENSON AND EUNICE STEVENSON, husband and wife, hereinafter referred to as Grantor, for and in consideration of the sum of TEN DOLLARS (\$10.00) AND OTHER CONSIDERATIONS, to the Grantor in hand paid by MERRION OIL & GAS CORPORATION, a New Mexico corporation, hereinafter referred to as Grantee, the receipt of which is hereby acknowledged, does hereby grant, sell and convey unto said Grantee, a right of way and easement to locate, survey a route, construct, entrench, maintain and operate a pipeline with appurtenances thereto limited to valves and metering equipment, and in connection therewith, a road (said pipeline, appurtenances, valves, metering equipment, and road being hereinafter sometimes collectively called the "facilities") over, under and through the land hereinafter described in the attached Exhibit "A", approximately along the line designated by the survey made by Grantee, through and over the said land on a right of way thirty (30) feet in width during construction and then fifteen (15) feet in width when completed. Grantee will specifically not have the right to install a compressor or a cathodic protection anode bed or any other ancillary facility on the right of way. The road shall run parallel to the pipeline from the property line to the El Paso gathering pipeline, and no other road will be used by Grantee for any other purpose. Any equipment used to construct the pipeline will be steam cleaned for noxious weed seed before arriving on property. Grantor will have the option to reseed the right of way, or to have the Grantee reseed the right of way with certified noxious weed free seed at Grantees expense. Grantee agrees to allow Grantor at his sole cost and risk to install a phone line in entire ditch out to the highway. A map of the right of way survey is attached as Exhibit "B".

TO HAVE AND TO HOLD the above described rights and easements, together with all rights necessary to operate and maintain the facilities over the right of way hereby granted unto the said Grantee, and the Grantee may assign the rights and easements herein granted, either in whole or in part, subject to the terms of this grant, and such rights and easements shall be a lease running with the land and be binding upon Grantor, his heirs, legal representatives and successors in title.

This right of way and easement shall carry with it the right of ingress and egress to and from, and access on and along said right of way, with the right to use the existing road for the purpose of constructing, inspecting, repairing and maintaining the facilities and the removal or replacement of same at will, either in whole or in part, and the replacement of said pipeline with either like or different size pipe.

The term of this right of way and easement for pipeline shall be ten years, and shall be renewable in ten year increments upon payment at that time by the Grantee of \$1 per foot of pipeline (1,838.71 linear feet referenced in attached Exhibit B). This value shall be inflated to "then current dollars" at the rate of inflation (COPAS inflator). However, if production ceases and the producing well or wells are plugged this agreement shall be terminated.

Grantor reserves the right to the use and enjoyment of said property except for the purpose herein granted, but such use shall not hinder, conflict or interfere with Grantee's surface or subsurface right hereunder or disturb its facilities and no reservoir, excavation, obstruction or structure shall be constructed, created or maintained on, over, or within said right of way without Grantee's prior written consent.

Grantee shall, during initial construction, bury said pipeline at 40" depth.

Grantor represents and warrants that he is the owner in fee simple of the land hereinafter described in the attached Exhibit "A", subject only to outstanding mortgages if any, now of record in said county, and in the event of default by Grantor, Grantee shall have the right to discharge or redeem for Grantor, in whole or in part, any mortgage, tax, or other lien on said land and thereupon be subrogated to such lien and rights incident thereto.

It is hereby understood that the parties securing this grant in behalf of the Grantee are without authority to make any covenant or agreement not herein expressed.

B: 538 P: 5580 Doc Id: 2015-05580 Christopher 11/23/2015 11:52 AM Receipt #: 27729 Page 1 of 6 Hoises A. Morales, Jr. County Clerk & Recorder Rio Arriba, New Mexico

Grantee, for itself, its successors, assigns, agents and contractors and employees, releases Grantor, his partners, managers, agents and employees from all claims of every kind and character arising out of or in anywise incident to the construction of the pipeline, with appurtenances thereto, over and through the hereinafter described property. Grantor agrees to promptly give Grantee or its successors notice of any claim or demand which, in its opinion, is subject to the terms of this agreement.

This agreement shall be governed by the laws of the State of New Mexico.

This agreement shall be binding on all successors and assigns.

EXECUTED AND EFFECTIVE THIS 23 DAY OF July

2003.

Merrion Oil & Gas Corporation 610 Reilly Avenue Farmington, NM 87401

Steve L. and Eunice Stevenson HCR 74 Box 80 Lindrith, NM 87029

President

ACKNOWLEDGEMENTS

TE OF NEW MEXICO )

The foregoing instrument was acknowledged before me this 23 The foregoing instrument was acknowledged before me this day of day of capacity as President of Merrion Oil & Gas Corporation, on behalf of said corporation

May commission expires: 8/30/03

Before me, the undersigned, a Notary Public in and for said County and State, on this day personally appeared Steve L. Stevenson and Eunice Stevenson, husband and wife, known to me to be the persons whose names are subscribed to the foregoing instrument, and acknowledged to me that they executed the same for the purposes and consideration therein expressed and in the capacity therein stated.

GIVEN UNDER MY HAND AND SEAL OF OFFICE this

My commission expires: 8/30/03

5580 Doc Id: 2015-05580 1:52 AM 7729 Page 2 of 6

Page 2'01 Z

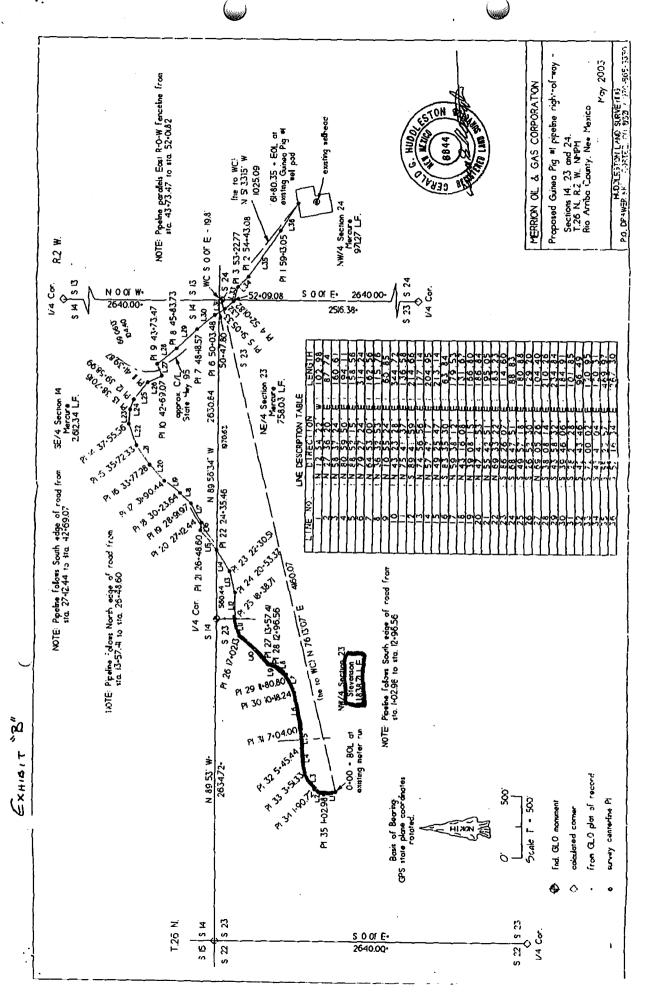
SALVER TO THE PROPERTY OF THE

BUNGO WAR

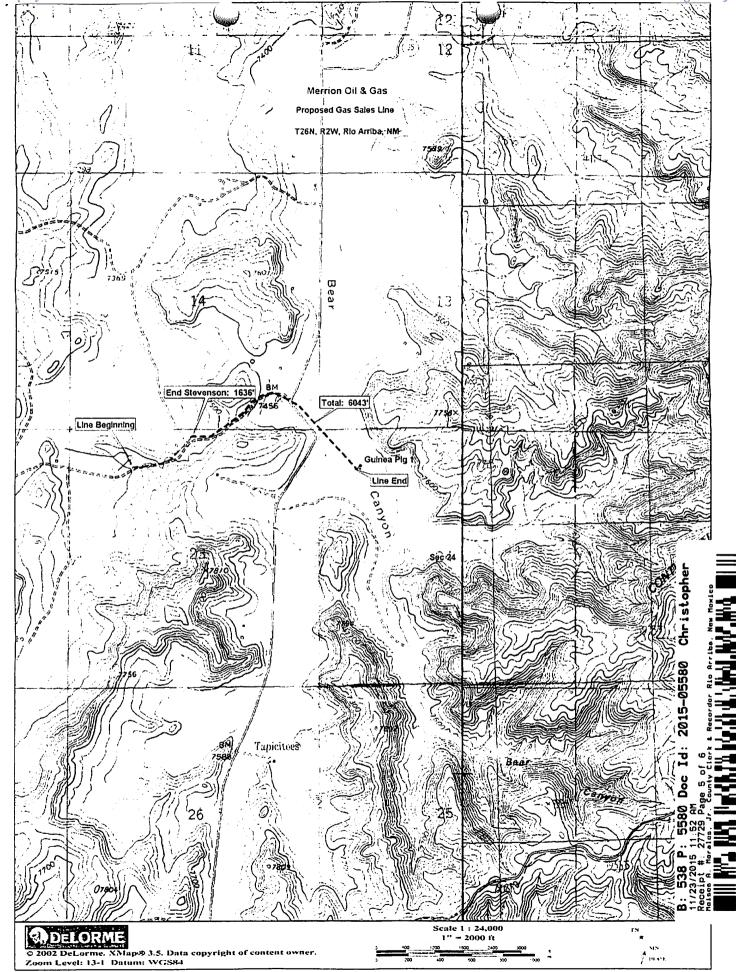
# Exhibit "A"

T26N-R2W, Sec 23: NW Rio Arriba County, New Mexico

B: 538 P: 5580 Doc Id: 2015-05580 Christopher 11/23/2015 11:52 AM Receipt #: 27729 Page 3 of 6 Hoises A. Horsles, Jr. County Clark & Recorder Rio Arriba, New Mexico



B: 538 P: 5580 Doc Id: 2015-05580 Christopher 1/23/2015 11:52 AM Receipt #: 27729 Page 4 of 6 Holsea A Horstea A Horstea





538 P: 5580 Doc Id: 2015-05580 Christigg 11 of 45

June 27, 2013

Steve L. & Eunice Stevenson HCR 74, Box 80 Lindrith, NM 87029

Re:

Right of Way & Easement for Pipeline – Guinea Pig Com #1

Dated 7-23-2003

10 year term - Renewable in 10 year increments subject to payment \$1/ft. COPAS inflated

Grantor has payment option – via check or equivalent value in pipe

T26N-R2W, Sec 24: NW

Rio Arriba County, New Mexico

Dear Mr. & Mrs. Stevenson:

As you know, the above referenced right of way is coming up for 10 year renewal.

The right of way terms provided for a 10 year renewal upon remittance of payment on 1878.71 feet at \$1/foot, inflated using COPAS inflator (2003-2013), being \$2,906.30 or the equivalent value in pipe, at grantor's option.

It is our understanding that you have opted to take payment in the form of 3,230 feet of 2 7/8 UE red band tubing (valued at \$0.90/foot).

Please sign below indicating your acceptance of the pipe delivery as described above, for payment in accordance with the terms of said right of way, which shall be renewed for additional 10 years, through 7-23-2023.

We value this ongoing right of way relationship, and thank you for your assistance in this regard.

Sincerely,

MERRION OIL & GAS CORPORATION

Heidi Hill

Land Department

Agreed and Accepted, this 7 day of June, 2013

Steve L. Stevenson

STATE OF NEW MEXICO COUNTY OF SAN JUAN

The foregoing instrument was acknowledged before me this \_9th day of June, 2013, by Steve L. Steveson.

My commission expires: 10-20-2016 Weide A. Hill

610 Reilly Avenue • Farmington, New Mexico 87401 • 505-324-5300 / 505-324-5350 (Fax)



COUNTY CLERK
RECEIVED
MISNOV 23 AM II: 05

Return Recorded docto:
MEFITION OIL & GAS CORP
610 REILLY AVENUE
FARMINGTON, NM 87401
ATTN: HEIDI HILL - LAND 87536 AM
Released to Imaging: 1/30/2023 8:12:36 AM



# Private Surface Owners Contacts:

Steve L. and Eunice Stevenson

HCR 74 Box 80

Lindrith, NM 87029

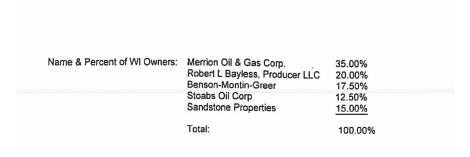
575-774-6694

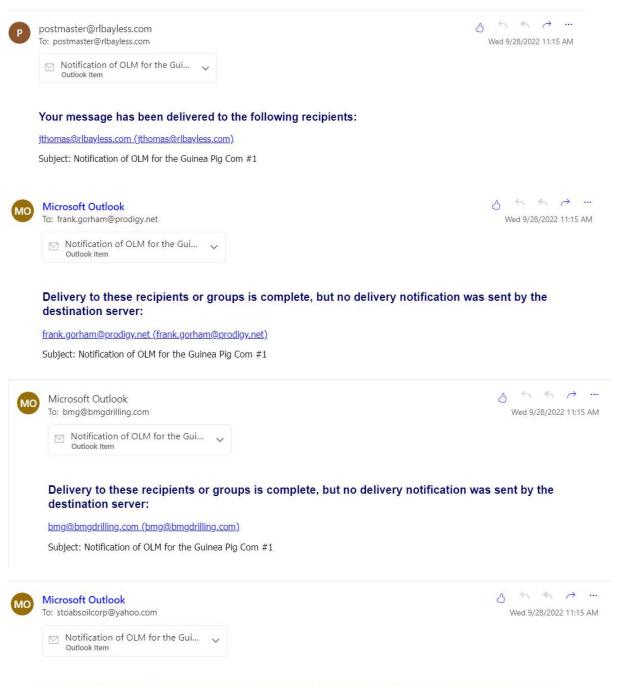
Thedora Mercure

1001 Burga Loop

Chula Vista, CA 91910

619-213-8514





Delivery to these recipients or groups is complete, but no delivery notification was sent by the destination server:

stoabsoilcorp@yahoo.com (stoabsoilcorp@yahoo.com)

Subject: Notification of OLM for the Guinea Pig Com #1



Philana Thompson opthompson@merrion.bz>

# Well Name: GUINEA PIG COM, Well Number: 1, Notification of Sundry Received 1 message

**AFMSS** <br/>
<br/>
To: PTHOMPSON@merrion.bz

Thu, Mar 24, 2022 at 10:35 AM

# The Bureau of Land Management

# **Notice Of Intent Receipt**

Operator Name: MERRION OIL & GAS CORPORATION

• Well Name: GUINEA PIG COM

Well Number: 1

US Well Number: 3003927247


Sundry ID: 2663519

The BLM received your Notice Of Intent, Off-lease Measurement/Storage sundry on 03/24/2022. This is to notify you that we are processing your sundry.

You may contact the field office if you have any questions.

If we need more information we will contact you. Thank you.

This notification is automatically generated. Please do not reply to this message as this account is not monitored.



# State of New Mexico Energy. Minerals & Mining Resources Department OL CONSERVATION DIVISION 2010 South Replaces

Form C - 102

		2040 So Santa Fe	NM 875			AMENDED REPORT
(5)		OCATION AND A	CREAGE [	DEDICATION		
APA Na				Gav	Pool Name vilan Manc	ne
30-039- Property Code	ald TII all	Property No.			Tidit Maile	Wal Nather
030805		GUINEA PI				
OGRID No.	1 7 1 1 1 1 1 1 1 1 1 1 1 1 1 1 1 1 1 1	Operator No			10000	Bevertion
014634		MERRICH OIL &				7482
02-100-7			Location			
UL or Lat Sec.	Tep. Rge. Li	of life. Feet frame	tority South	Feet from>	Earl/West	County
D 24	26 N.   2 W.   Nu	INW 812"	NORTH	818*	WEST	RIO ARRIBA
		Betton Hale Location				
UL or Lat Sec.	Teps Rges Lo	ot lds. Feet from	Varily South	Feet from>	Etal/West	County
				<u> </u>		
	int? Consolidation	İ		Ordi	ır Na,	q.
	lo P					
•	IO ALLOWABLE WILL ASSIGNE OR A NON-ST	ed to this completion Candard unit has be				SOLDATED
AC						
918. D	*				l hereby	ATOR CERTIFICATION of certify that the information of herein is true and complete seet of my knowledge and
MMS - 12.5%	M 105830	24			Title Dric Date SURV I hereby on this notes or unde	ptember 11, 2002  PYOR CERTIFICATION  Y certify that the vel location plot was plotted from field if actual purveys made by me  my supervision, and that the true and correct to the best polief.  I Surveys  TO BUILDING
	MMS - 12.5% R	as et al - 100% WI byalty 7993			1	6844) 7 FARED LAND SURFE





# United States Department of the Interior

## **BUREAU OF LAND MANAGEMENT**

Albuquerque Field Office 435 Montaño Rd. NE Albuquerque, New Mexico 87107-4935 www.nm.blm.gov

IN REPLY REFER TO NMNM 109005 3183 (010-amj)

MAR 1 4 2003

CERTIFIED--RETURN RECEIPT REQUESTED

Merrion Oil and Gas 610 Reilly Avenue Farmington, NM 87401

Gentlemen:

Enclosed is an approved copy of Communitization Agreement NMNM 109005 involving 160.00 acres of land in Federal lease NMNM 105830 and 480.00 acres of land in Federal lease NMNM 7993, Rio Arriba County, New Mexico, comprising a 640.00 acre well spacing unit.

The agreement communitizes all rights as to natural gas and associated liquid hydrocarbons from the Gavilan Mancos formation in all of section 24, T. 26 N., R. 2 W., NMPM, Rio Arriba County, New Mexico, and is effective March 1, 2003. You are requested to furnish all interested principals with appropriate evidence of this approval.

Approval of this agreement does not warrant or certify that the operator, thereof, and other working interest owners hold legal or equitable title to the leases which are committed hereto.

If you have questions please contact me at (505) 761-8910.

Sincerely,

Angie Medina-Jones

Legal Instruments Examiner

Division of Multi-Resources

ingre Medena-Jones

Enclosure

cc:

NMOCD

NM (010) Cuba Field Station

NMSO - Fluids Adj.

NMSO Micrographics

MMS (MS-3133/Reference Data Branch)-w/Exhibit A&B

MAR 18

### **DETERMINATION - APPROVAL - CERTIFICATION**

Pursuant to the authority vested in the Secretary of the Interior, under Section 17(j) of the Mineral Leasing Act of 1920, as amended (74 Stat. 784; 30 U.S.C. 226(j), and delegated to the authorized officer, of the Bureau of Land Management, I do hereby:

- A. Determine that the Federal lease or leases as to the lands committed to the attached agreement cannot be independently developed and operated in conformity with the well-spacing program established for the field or area in which said lands are located, and that consummation and approval of the agreement will be in the public interest. Approval of this agreement does not warrant or certify that the operator thereof and other holders of operating rights hold legal or equitable title to those rights in the subject leases which are committed hereto.
- Approve the attached Communitization agreement covering all of section 24, T. 26 N., R. 2 W., Rio Arriba County, New Mexico, as to natural gas and associated liquid hydrocarbons producible from the Gavilan Mancos formation. This approval will become invalid should the public interest requirements under section 3105.2-3(e) are not met.
- C. Certify and determine that the drilling, producing, rental, minimum royalty and royalty requirements of the Federal lease or leases committed to said agreement are hereby established, altered, changed, or revoked to conform with the terms and conditions of the agreement.
- D. Approval of this agreement does not warrant or certify that the applicant and other working interest owners thereof hold legal or equitable title to the leases which are committed hereto.

Approved: \_\_\_\_\_MAR 1 4 2003

Steven W. Anderson
Assistant Field Manager
Division of Multi-Resources

Effective: March 1, 2003

Contract No.: Com. Agrmt. NMNM 109005

APPROVAL CERTIFICATION

# Received by OCD: 3/24/2022 11:23:54 AM

# **COMMUNITIZATION AGREEMENT**

# Contract No. 11 10 9005



Released to Imaging: 1/30/2023 8:12:36 AM

THIS AGREEMENT, entered into as of the date shown in Section 10 hereof by and between the parties subscribing, ratifying, or consenting hereto, such parties being hereinafter referred to as "parties hereto."

## WITNESSETH

WHEREAS, the Act of February 25, 1920, (41 Stat. 437), as amended and supplemented, authorizes communitization or drilling agreements communitizing or pooling a federal oil and gas lease, or any portion thereof, with other lands, whether or not owned by the United States, when separate tracts under such Federal lease cannot be independently developed and operated in conformity with an established wellspacing program for the field or area, and such communitization or pooling is determined to be in the public interest; and

WHEREAS, the parties hereto own working, royalty, or other leasehold interests, or operating rights under the oil and gas leases and lands subject to this agreement which cannot be independently developed and operated in conformity with the wellspacing program established for the field or area in which said lands are located; and,

WHEREAS, the parties hereto desire to communitize and pool their respective mineral interests in lands subject to this agreement for the purpose of developing and producing communitized substances in accordance with the terms and conditions of this agreement;

NOW, THEREFORE, in consideration of the premises and the mutual advantages to the parties hereto, it is mutually covenanted and agreed by and between the parties hereto as follows:

The lands covered by this agreement (hereinafter referred to as 1. "communitized area") are described as follows:

# Township 26 North, Range 2 West, NMPM

Section 24: All

Rio Arriba County, New Mexico

containing 640.00 acres, more or less, and this agreement shall include only the Gavilan Mancos formation underlying said lands and the natural gas and associated liquid hydrocarbons, hereinafter referred to as "communitized substances", producible from such formation(s).

2. Attached hereto, and made a part of this agreement for all purposes, is Exhibit B, designating the operator of the communitized area and showing

the acreage, percentage, and ownership of oil and gas interests in all lands within the communitized area, and the authorization, if any, for communitizing or pooling any patented or fee lands within the communitized area.

- 3. All matters of operation shall be governed by the operator under and pursuant to the terms and provisions of this agreement. A successor operator may be designated by the owners of the working interest in the communitized area and two executed copies of a designation of successor operator shall be filed with the Authorized Officer.
- 4. Operator shall furnish the Secretary of the Interior, or his authorized representative, with a log and history of any well drilled on the communitized area, monthly reports of operations, statements of oil and gas sales and royalties, and such other reports as are deemed necessary to compute monthly the royalty due the United States, as specified in the applicable oil and gas regulations.
- 5. The communitized area shall be developed and operated as an entirety with the understanding and agreement between the parties hereto that all communitized substances produced therefrom shall be allocated among the leaseholds comprising said area in the proportion that the acreage interest of each leasehold bears to the entire acreage interest committed to this agreement.

All proceeds, 8/8ths, attributed to unleased Federal, State or fee land included within the CA area are to be placed in an interest earning escrow or trust account by the designated operator until the land is leased or ownership is established.

6. The royalties payable on communitized substances allocated to the individual leases comprising the communitized area and the rentals provided for in said leases shall be determined and paid on the basis prescribed in each of the individual leases. Payments of rentals under the terms of leases subject to this agreement shall not be affected by this agreement except as provided for under the terms and provisions of said leases or as may herein be otherwise provided. Except as herein modified and changed, the oil and gas leases subject to this agreement shall remain in full force and effect as originally made and issued. It is agreed that for any Federal lease bearing a sliding- or step-scale rate of royalty, such rate shall be determined separately as to production from each communitization agreement to which such lease may be committed, and separately as to any non-communitized lease production, provided, however, as to leases where the rate of royalty for gas is based on total lease production per day such rate shall be determined by the sum of all communitized production allocated to such a lease plus any non-

Received by OCD: 3/24/2022 11:23:54 AM

communitized lease production.

- 7. There shall be no obligation on the lessees to offset any well or wells completed in the same formation as covered by this agreement on separate component tracts into which the communitized area is now or may hereafter be divided, nor shall any lessee be required to measure separately communitized substances by reason of the diverse ownership thereof, but the lessees hereto shall not be released from their obligation to protect said communitized area from drainage of communitized substances by a well or wells which may be drilled offsetting said area.
- 8. The commencement, completion, continued operation or production of a well or wells for communitized substances on the communitized area shall be construed and considered as the commencement, completion, continued operation or production on each and all of the lands within and comprising said communitized area, and operations or production pursuant to this agreement shall be deemed to be operations or production as to each lease committed hereto.
- 9. Production of communitized substances and disposal thereof shall be in conformity with allocation, allotments, and quotas made or fixed by any duly authorized person or regulatory body under applicable Federal or State statutes. This agreement shall be subject to all applicable Federal and State laws or executive orders, rules and regulations, and no party hereto shall suffer a forfeiture or be liable in damages for failure to comply with any of the provisions of this agreement if such compliance is prevented by, or if such failure results from, compliance with any such laws, orders, rules or regulations.
- The date of this agreement is March | . 20 03 (Year) 10. and it shall become effective as of this date or from the onset of production of communitized substances, whichever is earlier upon execution of the necessary parties, notwithstanding the date of execution, and upon approval by the Secretary of Interior, or his duly authorized representative, and shall remain in force and effect for a period of 2 years and so long thereafter as communitized substances are produced, or can be, produced from the communitized area in paying quantities: Provided that prior to production in paying quantities from the communitized area and upon fulfillment of all requirements of the Secretary of the Interior, or his duly authorized representative, with respect to any dry hole or abandoned well, this agreement may be terminated at any time by mutual agreement of the parties hereto. This agreement shall not terminate upon cessation of production if, within 60 days thereafter, reworking or drilling operations on the communitized area are commenced and are thereafter conducted with reasonable diligence during the period of nonproduction. The 2-year term of this agreement will not in itself serve to extend the term of any Federal lease which would otherwise expire during said period.

- 11. The covenants herein shall be construed to be covenants running with the land with respect to the communitized interests of the parties hereto and their successors in interest until this agreement terminates, and any grant, transfer, or conveyance of any such land or interest subject hereto, whether voluntary or not, shall be and hereby is conditioned upon the assumption of all obligations hereunder by the grantee, transferee, or other successor in interest, and as to Federal land shall be subject to approval by the Secretary of the Interior, or his duly authorized representative.
- 12. It is agreed by the parties hereto that the Secretary of the Interior, or his duly authorized representative, shall have the right of supervision over all fee and State mineral operations within the communitized area to the extent necessary to monitor production and measurement, and assure that no avoidable loss of hydrocarbons occurs in which the United States has an interest pursuant to applicable oil and gas regulations of the Department of the Interior relating to such production and measurement.
- 13. The agreement shall be binding upon the parties hereto and shall extend to and be binding upon their respective heirs, executors, administrators, successors and assigns.
- 14. This agreement may be executed in any number of counterparts, no one of which needs to be executed by all parties, or may be ratified or consented to by separate instrument, in writing, specifically referring hereto and shall be binding upon all parties who have executed such a counterpart, ratification or consent hereto with the same force and effect an if all parties had signed the same document.
- 15. Nondiscrimination: In connection with the performance of work under this agreement, the Operator agrees to comply with all of the provisions of Section 202 (1) to (7) inclusive, of Executive Order 11246 (30 F. R. 12319), as amended, which are hereby incorporated by reference in this agreement.

IN WITNESS WHEREOF, the parties hereto have executed this agreement as of the day and year first written and have set opposite their respective names the date of execution.

MERRION OIL & GAS CORPORATION, Operator

Date:	-	21	-0	3	

By: The Merrion, President

# Received by OCD: 3/24/2022 11:23:54 AM

# **ACKNOWLEDGMENT**

STATE	OF	NEW	MEXICO
-------	----	-----	--------

STATE OF NEW MEXICO )	
COUNTY OF SAN JUAN )	
The foregoing instrumer	nt was acknowledged before me this <u>alas</u> day of 003 by T. Greg Merrion, President of Merrion Oil & half of said corporation.
My Commission Expires	Notary Public
	LESSEES OF RECORD
1/21/03 Date	NM-105830 MERRION OIL AND GAS CORPORATION  Pgregwewww T. Greg Merrion, President
12/09/02 Date	NM-007993  APACHE CORPORATION  Name Rob Johnston  Title Vide-President, Exploration  Central Region
wo	RKING INTEREST OWNERS
	ROBERT L BAYLESS, PRODUCER LLC
Date	Kevin McCord, Operational Manager
	BENSON-MONTIN-GREER DRILLING CORP
Date	Name Title

# **ACKNOWLEDGMENT**

STATE OF NEW MEXICO)	
COUNTY OF SAN JUAN )	
The foregoing instrument wa , 20 Gas Corporation for and on behalf	as acknowledged before me this day of by T. Greg Merrion, President of Merrion Oil & of said corporation.
My Commission Expires	Notary Public
LES	SSEES OF RECORD
	NM-105830 MERRION OIL AND GAS CORPORATION
Date	T. Greg Merrion, President
ra e	NM-007993 APACHE CORPORATION
Date	Name Title
WORKI	NG INTEREST OWNERS
12-19-02 Date	ROBERT L BAYVESS, PRODUCER LLC  M. M. Kevin McCord, Operational Manager  BENSON-MONTIN-GREER DRILLING CORP
Date	Name Title

# **ACKNOWLEDGMENT**

STATE OF NEW MEXICO )	
COUNTY OF SAN JUAN )	
The foregoing instrument was a, 20 by Gas Corporation for and on behalf of s	cknowledged before me this day of / T. Greg Merrion, President of Merrion Oil & aid corporation.
My Commission Expires	Notary Public
LESSE	EES OF RECORD
	NM-105830 MERRION OIL AND GAS CORPORATION
Date	T. Greg Merrion, President
	NM-007993 APACHE CORPORATION
Date	Name Title
WORKING	INTEREST OWNERS
	ROBERT L BAYLESS, PRODUCER LLC
Date	Kevin McCord, Operational Manager
	BENSON-MONTIN-GREER DRILLING CORP  Name Title Albert R. Greer, President

	STOABS OIL CORPORATION
	Name
	Title PLESIDENT
	SANDSTONE PROPERTIES, LLC
Date	Name Title
ACI	KNOWLEDGMENTS
STATE OF NEW MEXICO)	
COUNTY OF SAN JUAN )	
The foregoing instrument was 2003. Gas Curporation for and on behalf of the Commission Expires	acknowledged before me this and day of by T. Greg Merrion, President of Merrion Oil & of said corporation.  Notary Public
14-	Notary Public 5
STATE OF)	
COUNTY OF)	
The foregoing instrument was 20 by Apache Corporation for and on be	acknowledged before me this day of of half of said corporation.
	•
My Commission Expires	Notary Public

My Commission Expires

1	~	۹
,		×
		ч
٦		×
	N	
		ч
ı.		
١	e	۹
	*	_
•	٠,	
	۰	٠
×		c
۹		ч
		•
-7	-	ч
	•	۰
ď	5	
۰	•	v
٩	•	2
d	_	٤
٩		ч
×	-	ď
١	S	3
ı	c	t
ч		d
8		٩
	È	`
к		×
	9	~
1	٠,	
1		
ì	_	`
,	-	1
		•
,		
,		
	.00	
	. DUL	
	. DUL	
	. DULL	
	.DUIDI	
	. Duiton	
	.DUIDD	
	. DULLOU	
	. DULLOU	
	.DULLDUM	1111151115
	. DULLOU	1111151115
	Imagina.	THREETER
	Imagina.	THRUESTEE
	.Duiding	o Thingsing
	.Duiding	o Thingsing
	Imagina.	o Thingsing
	to important.	of three lies.
	d to Imagaine.	of three lies.
	d to Imagaine.	of three lies.
	od to Imagaing.	מינו זו דווומבנונבי
	od to Imagaina.	ca to think the
	cod to imaging.	oca to that the
	.cod to Imagaing.	esce to three me.
	ucod to imaging.	esce to three me.
	.outonmi of position	oca to that the
	outout of position	case to think his.
	outout of position	case to think his.
	logical to Importing.	case to think his.
	ologeod to Imagaing.	case to think his.
	ologeod to Imaging.	CHEROLD IN THREETERS
	ologeod to Imaging.	

# STOABS OIL CORPORATION Date Name Title SANDSTONE PROPERTIES, LLC 12/18/02 Date Name Title **ACKNOWLEDGMENTS** STATE OF NEW MEXICO) COUNTY OF SAN JUAN ) The foregoing instrument was acknowledged before me this \_\_\_\_ day of \_\_\_\_\_\_, 20\_\_\_\_ by T. Greg Merrion, President of Merrion Oil & Gas Corporation for and on behalf of said corporation. My Commission Expires **Notary Public** STATE OF \_\_\_\_\_) COUNTY OF The foregoing instrument was acknowledged before me this \_\_\_\_ day of \_20\_\_\_\_ by Apache Corporation for and on behalf of said corporation.

Notary Public

STATE OF OKLAHOMA )		
COUNTY OF TULSA		
The foregoing instrument was acknowled December 20 02 by Rob Johns Apache Corporation for and on behalf of sa	edged before me this 9th ton Vice Pre	day of
9-15-04 My Commission Expires	Rojaune Steen with Notary Public	4.4
STATE OF)  COUNTY OF)	VT	
The foregoing instrument was acknowled 20 by Kevin McC Bayless, Producer LLC for and on behalf of	OfG. Operational Manager of	day of FRobert L
My Commission Expires	Notary Public	
STATE OF)		
COUNTY OF		
The foregoing instrument was acknowle	edged before me this	day of
20 by Benson-Montin-Greer Drilling Corporation	for and on behalf of said corpo	of ration.
My Commission Expires	Notary Public	<del></del>
STATE OF)		
COUNTY OF		
The foregoing instrument was acknowled	dged before me this	day of of
20by Stoabs Oil Corporation for and on behalf of	said corporation.	
My Commission Expires	Notary Public	

<b>~</b>
1
_
₹
$\sim$
$\sim$
V
C
1
0
-
-
-
9
-
C
0
-
0
90
_
-
~
ξŦ
-
b
- 60
2
2
2.
2.
oin
loin
noin
noin
naoin
naoin
magin
naoin
magin
Imagin
Imagin
o Imagin
Imagin
to Imagin
to Imagin
d to Imagin
d to Imagin
od to Imagin
od to Imagin
sod to Imagin
reed to Imagin
sod to Imagin
asod to Imagin
pased to Imagin
loased to Imagin
loased to Imagin
oloused to Imagin
oloused to Imagin
loased to Imagin

STATE OF)						
COUNTY OF)						
The foregoing instrument was ac	cknowledged	before m	ne this		day	of of
Apache Corporation for and on beha	alf of said corpo	oration.	_'			_0,
My Commission Expires		Notary I	Public		-	
STATE OF Now Mexico )						
COUNTY OF SAW NAN						
The foregoing instrument was ac Docomber 2002 by Kevin Bayless, Producer LLC for and on be	ı McCord, Or	perational	Manag	19th er of Ro	day obert	of L
	ls.	Notary F	Prun Public	ille	•	
STATE OF)	(h	OFFICIAL DIANE G. NOTARY E	SEAL IARAMILLO PUBLIC - STAT IND FILED WITH	TE OF NEW MEXI	CO LIE	
COUNTY OF)						
The foregoing instrument was ac	knowledged t	oefore m	e this		day	of
20by Benson-Montin-Greer Drilling Corpo	oration for and	on behalf	of said	corporation	n.	_01
My Commission Expires		Notary F	ublic 'ublic	<del></del> -		
STATE OF)						
COUNTY OF						
The foregoing instrument was ack	knowledged b	efore me	e this		day	of of
20 by	half of said cor	poration.	-'			.UI
My Commission Expires		Notary P	ublic			

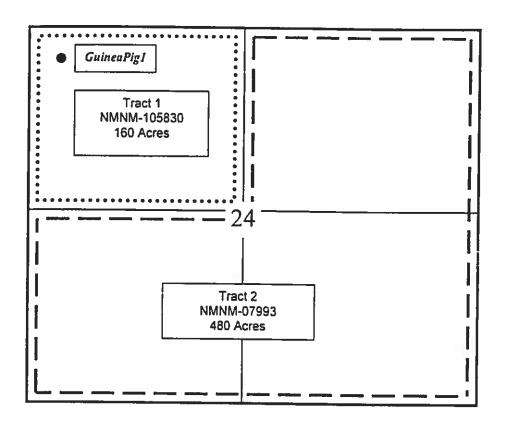
STATE OF)	
COUNTY OF)	
The foregoing instrument was acknowled 20 by Kevin McC Bayless, Producer LLC for and on behalf or	ord, Operational Manager of Robert L
My Commission Expires	Notary Public
STATE OF)	
COUNTY OF)	
The foregoing instrument was acknowled LANUARY 2003 by ALBERT Benson-Montin-Greer Drilling Corporation	R. GREER, PRESIDENT of a for and on behalf of said corporation.
7-24-04 My Commission Expires	Larel L. Tricliams Notary Public
::	readily i dollo
STATE OF)	
COUNTY OF)	
The foregoing instrument was acknowled	edged before me this day of
Stoabs Oil Corporation for and on behalf of	said corporation.
My Commission Expires	Notary Public
STATE OF)	
COUNTY OF	
The foregoing instrument was acknowle 20 by	dged before me this day of
20 by	of said corporation.
My Commission Expires	Notary Public

STATE OF)	
COUNTY OF)	
The foregoing instrument was 20 by K Bayless, Producer LLC for and control of the second	acknowledged before me this day of evin McCord, Operational Manager of Robert Lon behalf of said corporation.
My Commission Expires	Notary Public
STATE OF)	
COUNTY OF)	
The foregoing instrument was 20 by Benson-Montin-Greer Drilling Co	acknowledged before me this day of of orporation for and on behalf of said corporation.
My Commission Expires	Notary Public
STATE OF NEW MEXICO)	
COUNTY OF SAN JUAN	
The foregoing instrument was DECEMBER 2002 by CR Stoabs Oil Corporation for and or	acknowledged before me this 18th day of AIG A. STOABS PRESIDENT of n behalf of said corporation.
6/1/03 My Commission Expires	Anne W Sandorel Notary Public
STATE OF)	
COUNTY OF)	
The foregoing instrument was	acknowledged before me this day of of
Sandstone Properties, LLC for an	nd on behalf of said corporation.
My Commission Expires	Notary Public

STATE OF)	
COUNTY OF	
The foregoing instrument was acknowledged by Kevin McCor Bayless, Producer LLC for and on behalf of s	d, Operational Manager of Robert L
My Commission Expires	Notary Public
STATE OF)	
COUNTY OF	
The foregoing instrument was acknowledge	ged before me this day of
20by Benson-Montin-Greer Drilling Corporation for	or and on behalf of said corporation.
My Commission Expires	Notary Public
STATE OF)	
COUNTY OF)	
The foregoing instrument was acknowledge	ed before me this day of
20 by Stoabs Oil Corporation for and on behalf of sa	aid corporation.
My Commission Expires	Notary Public
STATE OF New Mexico)	OFFICIAL SEAL Betty J. Longon
COUNTY OF BERNALILLO	NOTARY PUBLIC STATE OF NEW MEXICO hission Folims: 8/2/2004
The foregoing instrument was acknowledg December 2002 by FRANK D. (Sandstone Properties, LLC for and on behalf of the control	ORHAM III PRESIDENT TOWNER OF
8/21/2004 My Commission Expires	Setty Longon Notary Public

# **EXHIBIT "A"**

Plat of communitized area covering:
All of Section 24
Township 26 North, Range 2 West, NMPM
Rio Arriba County, New Mexico
Guinea Pig 1
Gavilan Mancos Formation



# Received by OCD: 3/24/2022 11:23:54 AM

# EXHIBIT "B"

Communitization Agreement T26N, R2W, Section 24: All Rio Arriba County, New Mexico

Operator of the Communitized Area: Merrion Oil & Gas Corporation

# Description of Leases Committed

# Tract 1

Lease Serial No.

NM-105830 March 1, 2001

Lease Date: Lease Term:

10 years

Lessor:

United States of America Merrion Oil and Gas Corp

Original Lessee: Present Lessee:

Merrion Oil & Gas Corp

Description of land committed:

Township 26 North, Range 2 West, NMPM

Section 24:NW

Number of Acres: Royalty Rate:

160.00 12.5%

Total ORRI:

None

Name & Percent of Wi Owners:

Merrion Oil & Gas Corp. 35.00% Robert L Bayless, Producer LLC 20.00% Benson-Montin-Greer 17.50% Stoabs Oil Corp 12.50% Sandstone Properties 15.00% Total: 100.00%

# Tract 2

Lease Serial No.

NM-7993

Lease Date:

November 1, 1968

Lease Term:

10 years

Lessor:

United States of America

Original Lessee:

G. J. Fellis

Present Lessee:

Apache Corporation

Legal Description:

Township 26 North, Range 2 West, NMPM

Section 24: NE, S2

Number of Acres: Royalty Rate:

480.00

12.5%

Name & Percent ORRI Owners:

T H McElvain Oil & Gas Lindrith Capital LLC

.5% .5%

Billie Robinson

7.5%

8.5%

Name & Percent of WI Owners:	Merrion Oil & Gas Corp. Robert L Bayless, Producer LLC Benson-Montin-Greer Stoabs Oil Corp Sandstone Properties	35.00% 20.00% 17.50% 12.50% 15.00%
	Total:	100.00%

# Recapitulation

Tract Nos.		No. of Acres Committed	% of Interest in Communitized Area	
	1	160.00	25%	
	2	480.00	75%	
		320.00	100%	

ved by OCD: 3/24/20	22 11:23:54 AM			Page 3 Revised March 23, 2017
RECEIVED:	REVIEWER:	TYPE:	APP NO:	
	- Geologic 1220 South St. Fra	ABOVE THIS TABLE FOR OCC DIME O OIL CONSERVA eal & Engineering ancis Drive, Santa	<b>TION DIVISION</b> Bureau – Fe, NM 87505	
THIS C	HECKLIST IS MANDATORY FOR ALI	ATIVE APPLICATIO  ADMINISTRATIVE APPLICATI DUIRE PROCESSING AT THE D	ONS FOR EXCEPTIONS	
ell Name:			API:_	RID Number:
				THE TYPE OF APPLICATION
B. Check or [1] Comr [I] Injec	- Spacing Unit - Simulta ISL NSP(PRO  The only for [1] or [1] Thingling - Storage - Mo  Thingling - CTB PL  Thingling - Disposal - Pressul  Thingling - SV	easurement  C PC OL  re Increase - Enhar	(PRORATION UNIT)	ery FOR OCD ONLY
A. Offset B. Royalt C. Applic D. Notific E. Surfac G. For all	REQUIRED TO: Check to operators or lease hold y, overriding royalty oweration requires published ation and/or concurred ation and/or concurred of the above, proof of tice required	ders vners, revenue own ed notice nt approval by SLC nt approval by BLM	) 1	Notice Complete  Application Content Complete
administrative understand that notifications are	I: I hereby certify that tapproval is accurate and at no action will be taken at the Diving te: Statement must be completed.	and <b>complete</b> to the en on this applicat sion.	e best of my kr ion until the rec	nowledge. I also quired information and

Date

Phone Number

e-mail Address

Released to Imaging: 1/30/2023 8:12:36 AM

Print or Type Name

Signature

From: McClure, Dean, EMNRD on behalf of Engineer, OCD, EMNRD

To: <u>Philana Thompson</u>

Cc: McClure, Dean, EMNRD; Wrinkle, Justin, EMNRD; Powell, Brandon, EMNRD; lisa@rwbyram.com; Paradis, Kyle O

Subject: Approved Administrative Order OLM-263

Date: Monday, January 30, 2023 7:59:30 AM

Attachments: OLM263 Order.pdf

NMOCD has issued Administrative Order OLM-263 which authorizes Merrion Oil & Gas Corporation (14634) to surface commingle or off-lease measure, as applicable, the following wells:

Well API	Well Name	UL or Q/Q	S-T-R	Pool
30-039-27247	Guinea Pig Com #1	All	24-26N-2W	27194

The administrative order is attached to this email and can also be found online at OCD Imaging.

Please review the content of the order to ensure you are familiar with the authorities granted and any conditions of approval. If you have any questions regarding this matter, please contact me.

Dean McClure
Petroleum Engineer, Oil Conservation Division
New Mexico Energy, Minerals and Natural Resources Department
(505) 469-8211

From: Philana Thompson
To: McClure, Dean, EMNRD

**Subject:** Re: [EXTERNAL] Re: off-lease measurement application OLM-263

**Date:** Tuesday, October 25, 2022 4:39:12 PM

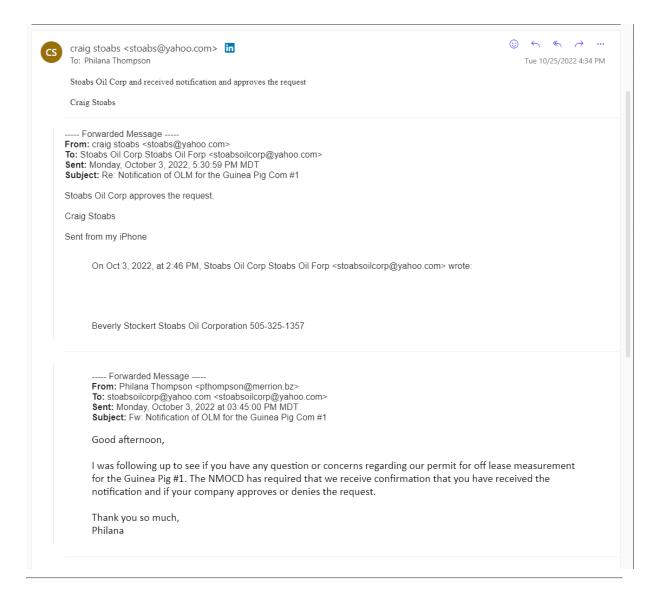
Attachments: image.png image.png

### Dean,

I have received Stoab's acknowledgement and approval for OLM. Please let me know if you need anything further from me.

Thank you so much,

### Philana



**From:** Philana Thompson <pthompson@merrion.bz>

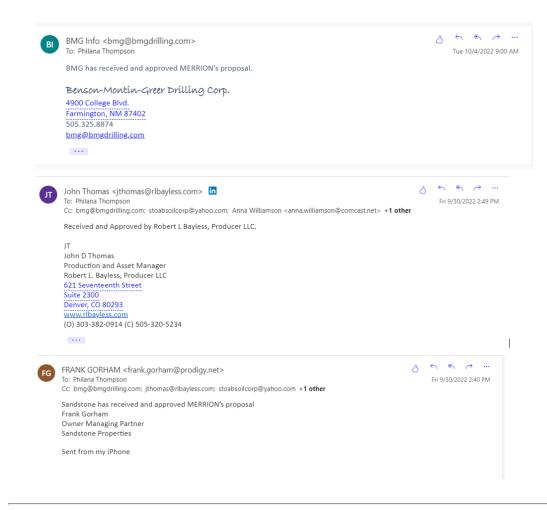
Sent: Tuesday, October 4, 2022 1:25 PM

To: McClure, Dean, EMNRD < Dean. McClure@emnrd.nm.gov>

Subject: Re: [EXTERNAL] Re: off-lease measurement application OLM-263

Here is Benson Montin Greer, RL Bayless and Sandstone Properties. I have reached out to Stoabs Oil to make sure I have the correct contact information.

### Philana



From: McClure, Dean, EMNRD < Dean. McClure@emnrd.nm.gov>

Sent: Friday, September 30, 2022 2:05 PM

**To:** Philana Thompson <pthompson@merrion.bz>

Subject: RE: [EXTERNAL] Re: off-lease measurement application OLM-263

Ms. Thompson,

Please provide written confirmation from the WI owners that they received notification of this application which may take the form of an email reply. Additionally please note that upon confirmation, a 20 day notice period will begin unless the WI owners also provide confirmation that they do not protest this application.

Dean McClure

Petroleum Engineer, Oil Conservation Division New Mexico Energy, Minerals and Natural Resources Department (505) 469-8211

From: Philana Thompson <pthompson@merrion.bz>
Sent: Wednesday, September 28, 2022 12:22 PM

**To:** McClure, Dean, EMNRD < Dean. McClure@emnrd.nm.gov>

**Subject:** [EXTERNAL] Re: off-lease measurement application OLM-263

CAUTION: This email originated outside of our organization. Exercise caution prior to clicking on links or opening attachments.

Good Morning,

Sorry for the late response, I was out of town last week and have been playing catch-up. Please let me know if I address all of your questions and required information.

Thank you so much, Philana

Attached is the following:

- 1. AAC3-28-17 Administrative Checklist
- 2. Map of the location of the EPFS custody transfer point
- 3. List of WI owners and proof of notification via email (9/22/2022)

Answers to your questions:

- 1. This OLM is for Gas only
- 2. Location of gas sales meter custody transfer point: 36.474959, -107.024290 UL D, S23, T26N, R2W
- 3. Thank you for removing the information on Teddi Mecure, I missed that it had a SS#

4.

From: McClure, Dean, EMNRD < Dean.McClure@emnrd.nm.gov >

**Sent:** Wednesday, September 21, 2022 11:32 AM **To:** Philana Thompson <a href="mailto:pthompson@merrion.bz">pthompson@merrion.bz</a> **Subject:** off-lease measurement application OLM-263

Ms. Thompson,

I am reviewing off-lease measurement application OLM-263 which involves the off-lease measurement of the Guinea Pig Com #1 and is operated by Merrion Oil & Gas Corp (14634).

Please fill out the attached admin checklist and send back to me.

Presumably, this request is for gas only, but please confirm that.

What is the location of the gas sales meter in PLSS? (quarter-quarter, Section, Township, Range)

Included in your application packet is what appears to be a social security number. I will remove the document titled "ROW Surface Use - Teddi Mercure.pdf" from your application packet as it includes the SSN and surface agreements and surface damage payments is not applicable to this application.

OLM applications require that notice of the application be provided to the working interest owners of the production. Diversly if Merrion owns 100% of the working interest, then please provide a statement to this affect from a qualified person.

Dean McClure
Petroleum Engineer, Oil Conservation Division
New Mexico Energy, Minerals and Natural Resources Department
(505) 469-8211

# STATE OF NEW MEXICO ENERGY, MINERALS AND NATURAL RESOURCES DEPARTMENT OIL CONSERVATION DIVISION

# APPLICATION FOR OFF-LEASE MEASUREMENT SUBMITTED BY MERRION OIL & GAS CORPORATION

**ORDER NO. OLM-263** 

### **ORDER**

The Director of the New Mexico Oil Conservation Division ("OCD"), having considered the application and the recommendation of the Engineering Bureau, issues the following Order.

# FINDINGS OF FACT

- 1. Merrion Oil & Gas Corporation ("Applicant") submitted a complete application to off-lease measure the gas production ("Application") from the wells, pool, and lease identified in Exhibit A.
- 2. Applicant provided notice of the Application to all persons owning a working interest in the gas production to be off-lease measured in accordance with 19.15.23.9(A)(5) NMAC, and those persons either submitted a written waiver or did not file an objection to the Application.
- 3. Applicant provided notice of the Application to the Bureau of Land Management or New Mexico State Land Office, as applicable.

## **CONCLUSIONS OF LAW**

- 4. OCD has jurisdiction to issue this Order pursuant to the Oil and Gas Act, NMSA 1978, §§ 70-2-6, 70-2-11, 70-2-12, and 19.15.23 NMAC.
- 5. Applicant satisfied the notice requirements for the Application in accordance with 19.15.23.9(A)(5) NMAC.
- 6. By granting the Application with the conditions specified below, this Order prevents waste and protects correlative rights, public health, and the environment.

## **ORDER**

- 1. Applicant is authorized to store and measure gas production off-lease from the pools, leases, and wells identified in Exhibit A at a central tank battery described in Exhibit A.
- 2. The gas production from the wells identified in Exhibit A shall be physically separated from the gas production from other wells and no commingling of production from different leases shall occur in accordance with 19.15.23.9(A)(3) NMAC and 19.15.23.9(A)(4) NMAC, except as otherwise provided in order(s) issued by OCD.
- 3. Applicant shall measure and market the commingled gas at a central delivery point, central tank battery, or gas title transfer meter described in Exhibit A in accordance with this Order and 19.15.19.9 NMAC, provided however that if the gas is vented or flared, and regardless

Order No. OLM-263 Page 1 of 2

- of the reason or authorization pursuant to 19.15.28.8(B) NMAC for such venting or flaring, Applicant shall measure or estimate the gas in accordance with 19.15.28.8(E) NMAC.
- 4. Applicant shall calibrate the meters used to measure or allocate gas production in accordance with 19.15.12.10(C)(2) NMAC.
- 5. OCD retains jurisdiction of this matter and reserves the right to modify or revoke this Order as it deems necessary.

**DATE:** 1/28/2023

STATE OF NEW MEXICO OIL CONSERVATION DIVISION

DYLAN M. FUGE

**DIRECTOR (ACTING)** 

Order No. OLM-263

# State of New Mexico Energy, Minerals and Natural Resources Department

# Exhibit A

Order: OLM-263

Operator: Merrion Oil & Gas Corp (14634)

Central Tank Battery: Guinea Pig 1 Battery

Central Tank Battery Location: UL D, Section 24, Township 26 North, Range 2 West Gas Title Transfer Meter Location: UL D, Section 23, Township 26 North, Range 2 West

**Pools** 

Pool Name Pool Code GAVILAN MANCOS 27194

Leases as defined in 19.15.12.7(C) NMAC

Lease UL or Q/Q S-T-R

CA Mancos NMNM 109005 All 24-26N-2W

Wells

 Well API
 Well Name
 UL or Q/Q
 S-T-R
 Pool

 30-039-27247
 Guinea Pig Com #1
 All 24-26N-2W
 27194

District I
1625 N. French Dr., Hobbs, NM 88240
Phone: (575) 393-6161 Fax: (575) 393-0720

District II 811 S. First St., Artesia, NM 88210 Phone: (575) 748-1283 Fax: (575) 748-9720

District III 1000 Rio Brazos Rd., Aztec, NM 87410 Phone:(505) 334-6178 Fax:(505) 334-6170

1220 S. St Francis Dr., Santa Fe, NM 87505 Phone:(505) 476-3470 Fax:(505) 476-3462

**State of New Mexico Energy, Minerals and Natural Resources Oil Conservation Division** 1220 S. St Francis Dr. **Santa Fe, NM 87505** 

CONDITIONS

Action 92408

## **CONDITIONS**

Operator:	OGRID:
MERRION OIL & GAS CORP	14634
610 Reilly Avenue	Action Number:
Farmington, NM 87401	92408
	Action Type:
	[C-107] Surface Commingle or Off-Lease (C-107B)

### CONDITIONS

Ī	Created By	Condition	Condition Date
	dmcclure	Please review the content of the order to ensure you are familiar with the authorities granted and any conditions of approval. If you have any questions regarding this matter, please contact me.	1/30/2023