ID NO. 188944		1151 - 2150	
RECEIVED:	REVIEWER:	TYPE:	APP NO: pLEL2305333155
		ABOVE THIS TABLE FOR OCD DIVISIO	n use only

NEW MEXICO OIL CONSERVATION DIVISION

- Geological & Engineering Bureau –

1220 South St. Francis Drive, Santa Fe, NM 87505



	CRAATION
ADMINISTRATIVE APPLICATIO	ON CHECKLIST
THIS CHECKLIST IS MANDATORY FOR ALL ADMINISTRATIVE APPLICAT REGULATIONS WHICH REQUIRE PROCESSING AT THE D	
Applicant: COG Operating LLC	OGRID Number: 229137
Well Name: Potato Baby 901H, 902H	API: <u>30-015-49967 / 30-015-49968</u>
Pool: Purple Sage, Wolfcamp (Gas) Pool	Pool Code: <u>98220</u>
SUBMIT ACCURATE AND COMPLETE INFORMATION REQUIR INDICATED BELOV	
1) TYPE OF APPLICATION: Check those which apply for [A] A. Location – Spacing Unit – Simultaneous Dedication NSL NSP (PROJECT AREA)	
 B. Check one only for [1] or [1] [1] Commingling – Storage – Measurement DHC CTB PLC PC OL [11] Injection – Disposal – Pressure Increase – Enhan WFX PMX SWD IPI EC 2) NOTIFICATION REQUIRED TO: Check those which apply. A. Offset operators or lease holders B. Royalty, overriding royalty owners, revenue own C. Application requires published notice D. Notification and/or concurrent approval by SLC E. Notification and/or concurrent approval by BLN F. Surface owner G. For all of the above, proof of notification or published H. No notice required 	Application Application Content Complete
3) CERTIFICATION: I hereby certify that the information sub administrative approval is accurate and complete to the understand that no action will be taken on this applicat notifications are submitted to the Division.	e best of my knowledge. I also
Note: Statement must be completed by an individual with n	nanagerial and/or supervisory capacity.
	Echanom 21, 2022

Ocean Munds-Dry

Print or Type Name

February 21, 2023 Date

505-780-8000

Phone Number

Ocean Munds-Dry

Signature

Ocean.Munds-Dry@conocophillips.com e-mail Address



Ocean Munds-Dry Managing Counsel, Lower 48 Regulatory 1048 Paseo de Peralta Santa Fe, New Mexico 87505 (505) 780-8000 ocean.munds-dry@conocophillips.com

February 21, 2023

VIA ONLINE FILING

Dylan Fuge, Interim Director Oil Conservation Division New Mexico Department of Energy, Minerals and Natural Resources 1220 South Saint Francis Drive Santa Fe, New M 87505

Re: Application of COG Operating LLC for Administrative Approval of a 527.72-acre non-standard horizontal spacing unit in the Purple Sage, Wolfcamp (Gas) Pool (98220) comprised of the NE/4 of Section 34, the E/2 of Section 27, and the S/2 SE/4 of Section 22, Township 26 South, Range 28 East, NMP1M, Eddy County, New Mexico.

Dear Mr. Fuge:

Pursuant to 19.15.16.15(B)(5) NMAC, COG Operating LLC ("COG") (OGRID 229137) seeks administrative approval of a 527.72-acre non-standard horizontal spacing unit comprised of the NE/4 of Section 34, the E/2 of Section 27, and the S/2 SE/4 of Section 22, Township 26 South, Range 28 East, NMPM, Eddy County, New Mexico. The proposed non-standard spacing unit will be dedicated to the Potato Baby State Com 901H, API No. 30-015-49967 and Potato Baby State Com 902H, API No. 30-015-49968 that will develop the Wolfcamp formation (Purple Sage, Wolfcamp (Gas) Pool 98220).

Division Rules authorize administrative approval of non-standard spacing units to prevent waste and protect correlative rights in conformance with 19.15.15.11(B) NMAC. COG seeks approval of this non-standard spacing unit to allow for one surface production facility, reduce surface disturbance and eliminate the need for commingling (i.e. one communitized area). Approval also will allow for a well density design that leads to the most effective and efficient development of this area.

Exhibit A is a copy of the Well Location and Acreage Dedication Plat (C-102) for each of the wells drilled within the proposed non-standard spacing units.

Exhibit B is a map showing the wells and the proposed non-standard spacing unit in Sections 22, 27 and 34. The map also shows the tracts affected by this request.

Exhibit C is a list of the affected parties that were provided a copy of this application with all attachments, by certified mail, and advising them that if they have an objection it must be filed in writing with the Division within 20 days from the date the Division receives the application. The Bureau of Land Management was also provided a copy of the application. Proof of mailing and a copy of the notice letter is attached as **Exhibit D**.

Your attention to this matter is appreciated.

Sincerely,

LAV

Ocean Munds Dry U Managing Counsel, Lower 48 Regulatory

District 1 1625 N. French Dr., Hobbs, NM 88240 Phone: (575) 393-6161 Fax: (575) 393-0720 District 11 811 S. First SL, Artesia, NM 88210 Phone: (575) 748-1283 Fax: (575) 748-9720 District 111 1000 Rio Brazos Road, Azlee, NM 87410 Phone: (505) 334-6178 Fax: (505) 334-6170 District 1V 1220 S. St. Francis Dr., Santa Fe, NM 87505 Phone: (505) 476-3460 Fax: (505) 476-3462 State of New Mexico Energy, Minerals & Natural Resources Department OIL CONSERVATION DIVISION 1220 South St. Francis Dr. Santa Fe, NM 87505 Form C-102 Revised August 1, 2011 Submit one copy to appropriate District Office

AMENDED REPORT

			WELL	LOCA	TION A	ND AC	REAGE DEDI	CATION PL	AT		
1 API Number 2 Pool 30-015-49967 98220)i Code O		3 Pool Name Purple Sage; Wolfcamp (Gas)					
4 Property (32934						5 Property Name POTATO BABY STATE COM				6 Well Number 901H	
7 OGRID 229137		8 Operator Name 9 Elevation COG OPERATING LLC 3065.36'									
	¹⁰ Surface Location										
UL or lot no.	Section	Townsh	ip Ran	e Lot	dn Fee	t from the	North/South line	Feet from the	East/West line		County
4	34	26-8	28-	3		300'	SOUTH	765'	EAST		EDDY
	" Bottom Hole Location If Different From Surface										
UL or lot no.	Section	Townsh	ip Ran	ge Lot	dn Fea	t from the	North/South line	Feet from the	East/West line		County
Р	22	26-8	28-	3		710'	SOUTH	330'	EAST		EDDY
12 Dedicated Acre	s 13 Joint a	or Infill	14 Consolid	ation Code	15 Order N	0.					•
527.72	Infi		С	om							

No allowable will be assigned to this completion until all interests have been consolidated or a non-standard unit has been approved by the division.




EXHIBIT A

District 1 1625 N. French Dr., Hobbs, NM 88240 Phone: (575) 393-6161 Fax: (575) 393-6720 District II 811 S. First St., Artesia, NM 88210 Phone: (575) 748-1283 Fax: (575) 748-9720 District III 1000 Rio Brazos Road, Aztee, NM 87410 Phone: (505) 334-6178 Fax: (505) 334-6170 District IV 1220 S. St. Francis Dr., Santa Fe, NM 87505 Phone: (505) 476-3460 Fax: (505) 476-3462

State of New Mexico Energy, Minerals & Natural Resources Department OIL CONSERVATION DIVISION 1220 South St. Francis Dr. Santa Fe, NM 87505 Form C-102 Revised August 1, 2011 Submit one copy to appropriate District Office

X AMENDED REPORT

WELL LOCATION AND ACREAGE DEDICATION PLAT 3 Pool Name 1 API Number 2 Pool Code 98220 Purple Sage; Wolfcamp (Gas) 30-015-49968 5 Property Name 6 Well Number 4 Property Code 329348 POTATO BABY STATE COM 902H 7 ogrid №. 229137 8 Operator Name 9 Elevation COG OPERATING LLC 3065.92 ¹⁰ Surface Location North/South line Feet from the East/West line Feet from the County UL or lot no. Section Township Range Lot Idn SOUTH 795 EAST EDDY 300' 34 26-S 28-E 4 "Bottom Hole Location If Different From Surface Feet from the North/South line Feet from the East/West line County UL or lot no. Section Township Range Lot Idn SOUTH 970' EAST EDDY 710 22 26-S28-E **12 Dedicated Acres** 13 Joint or Infill 14 Consolidation Code 15 Order No. Infill Com 527.72

No allowable will be assigned to this completion until all interests have been consolidated or a non-standard unit has been approved by the division.

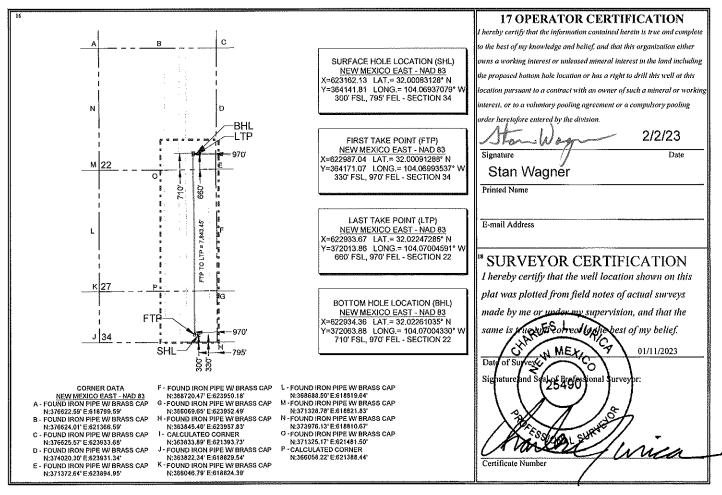
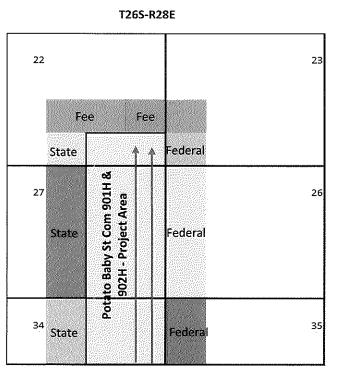


EXHIBIT A

Rece

ived by OCD: 2/21/2023 3:52:17 PM		Pag
Submit 1 Copy To Appropriate District Office	State of New Mexico	Form C-103
District I – (575) 393-6161 Ene 1625 N. French Dr., Hobbs, NM 88240	rgy, Minerals and Natural Resources	Revised July 18, 2013 WELL API NO.
011 5. 1166 56, 116664, 1461 60210	L CONSERVATION DIVISION	30-015-49968 5. Indicate Type of Lease
District III – (505) 334-6178 1000 Rio Brazos Rd., Aztec, NM 87410	1220 South St. Francis Dr.	STATE FEE
<u>District IV</u> - (505) 476-3460 1220 S. St. Francis Dr., Santa Fe, NM 87505	Santa Fe, NM 87505	5. State Oil & Gas Lease No.
SUNDRY NOTICES AND		7. Lease Name or Unit Agreement Name
(DO NOT USE THIS FORM FOR PROPOSALS TO D DIFFERENT RESERVOIR. USE "APPLICATION FO PROPOSALS.)	R PERMIT" (FORM C-101) FOR SUCH	Potato Baby State Com
1. Type of Well: Oil Well 🔲 Gas Well		3. Well Number 902H
2. Name of Operator COG Operating LLC		0. OGRID Number 229137
3. Address of Operator 600 West Illinois Ave. Midlan		0. Pool name or Wildcat Purple Sage; Wolfcamp (Gas)
4. Well Location Unit Letter 4 :300	feet from the South line and 795	feet from the East line
Section 34		NMPM County Eddy
	vation (Show whether DR, RKB, RT, GR, etc.) 3065' GR	
12 Chook Annyonyi	ata Day ta Indiaata Natura af Natiaa. D	provet on Other Date
	ate Box to Indicate Nature of Notice, Re	*
	ON TO: SUBSE	
	BE PLANS I COMMENCE DRILL	
	PLE COMPL	ов 🔲
CLOSED-LOOP SYSTEM	BHL X OTHER:	
	ations. (Clearly state all pertinent details, and g RULE 19.15.7.14 NMAC. For Multiple Comp	
	amendment to our approved APD for this w	vall to reflect a change in PUI
		ven to renect a change in DHL.
Change BHL FROM: 710 FSL & 8 Change BHL TO: 710 FSL &	820 FEL P-22-26S-28E 970 FEL P-22-26S- 28E	
Change BHE TO: 710 FSE &	970 FEL P-22-205- 28E	
Spud Date:	Rig Release Date:	
I hareby certify that the information above is t	rue and complete to the best of my knowledge a	nd baliaf
	are and complete to the best of my knowledge a	na bener.
SIGNATURE Stan Wagner	TITLE Regulatory Advisor	DATE02/02/2023
Type or print name Stan Wagner 🧹	E-mail address:	PHONE: 432-253-9685
For State Use Only		
APPROVED BY:	TITLE	DATE
Conditions of Approval (if any):		· · · · · · · · · · · · · · · · · · ·
	EXHIBIT A	

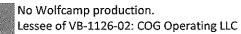
POTATO BABY ST COM 901H AND 902H NON-STANDARD SPACING UNIT MAP



TEXAS

No Wolfcamp production. Lessee of Fee tracts: COG Operating LLC

No Wolfcamp production. Lessee of VB-7967-02: OXY USA Inc.



No Wolfcamp production.

No Wolfcamp production. Lessee of VB-1127-02: COG Operating LLC

Diamondback 22 St Com 3H - Wolfcamp production Operator: COG Production LLC



No Wolfcamp production. Lessee of NM-012559: OXY USA Inc.

No Wolfcamp production. Lessee of NM-117119: Chevron U.S.A. Inc.



No Wolfcamp production. Lessee of NM-106909: EOG Resources Inc., OXY Y-1 Company, Sharbro Energy LLC



EXHIBIT C

New Mexico State Land Office Post Office Box 1148 Santa Fe, New Mexico 87504

Bureau of Land Management 301 Dinosaur Trail Santa Fe, New Mexico 87508

Bureau of Land Management 620 East Green Street Carlsbad, New Mexico 88220

Sharbro Energy LLC Post Office Box 840 Artesia, New Mexico 88221

OXY USA Inc. Oxy Y-1 Company 5 Greenway Plaza, Suite 110 Houston, Texas 77046

Chevron U.S.A. Inc. 6301 Deauville Midland, Texas 79706

EOG Resources Inc. 5509 Champions Blvd. Midland, Texas 79706

EXHIBIT D

Application of COG Operating LLC for Administrative Approval of a 527.72-acre non-standard horizontal spacing unit in the Purple Sage, Wolfcamp (Gas) Pool (98220) comprised of the NE/4 of Section 34, the E/2 of Section 27, and the S/2 SE/4 of Section 22, Township 26 South, Range 28 East, NMP1M, Eddy County, New Mexico.

Affected Parties:	Address:	USPS Tracking Number:	Date Served	
New Mexico State Land Office	Post Office Box 1148 Santa Fe, New Mexico 87504	<u>7020 0090 0000 0867 0430</u>	<u>02/21/2023</u>	
Bureau of Land Management	301 Dinosaur Trail Santa Fe, New Mexico 87508	<u>7020 0090 0000 0867 0447</u>	<u>02/21/2023</u>	
Bureau of Land Management	620 East Green Street Carlsbad, New Mexico 88220	<u>7020 0090 0000 0867 0454</u>	<u>02/21/2023</u>	
Sharbro Energy LLC	Post Office Box 840 Artesia, New Mexico 88211	<u>7020 0090 0000 0867 0461</u>	<u>02/21/2023</u>	
OXY USA Inc. Oxy Y-1 Company	5 Greenway Plaza, Suite 110 Houston, Texas 77046	<u>7020 0090 0000 0867 0478</u>	<u>02/21/2023</u>	
Chevron U.S.A. Inc.	6301 Deauville Midland, Texas 79706	<u>7020 0090 0000 0867 0485</u>	<u>02/21/2023</u>	
EOG Resources Inc.	5509 Champions Blvd. Midland, Texas 79706	<u>7020 0090 0000 0867 0492</u>	<u>02/21/2023</u>	

Received by OCD: 2/21/2023 3:52:17 PM



February 21, 2023

<u>VIA CERTIFIED MAIL RETURN RECEIPT REQUESTED</u>

TO: AFFECTED PARTIES

Re: Application of COG Operating LLC for Administrative Approval of a 527.72acre non-standard horizontal spacing unit in the Purple Sage, Wolfcamp (Gas) Pool (98220) comprised of the NE/4 of Section 34, the E/2 of Section 27, and the S/2 SE/4 of Section 22, Township 26 South, Range 28 East, NMP1M, Eddy County, New Mexico.

To Whom It May Concern:

Enclosed is a copy of the above-referenced application which was filed with the New Mexico Oil Conservation Division on this date. Any objection in the application must be filed in writing within twenty days from this date with the applicant and the New Mexico Oil Conservation Division, 1220 South St. Francis Drive, Santa Fe, New Mexico, 87505. If no objection is received within this twenty-day period, this application may be approved administratively by the Division.

If you have any questions about this application, please contact Shelly Klinger at shelley.c.klingler@conocophillips.com.

Sincerely,

/s/ Ocean Munds-Dry

Ocean Munds Dry Managing Counsel, Lower 48 Regulatory

REASON FOR THE FORMATION:

Length of wells are limited by currently producing wells to the North.

District I 1625 N. French Dr., Hobbs, NM 88240 Phone:(575) 393-6161 Fax:(575) 393-0720 District II

811 S. First St., Artesia, NM 88210 Phone:(575) 748-1283 Fax:(575) 748-9720

District III

1000 Rio Brazos Rd., Aztec, NM 87410 Phone:(505) 334-6178 Fax:(505) 334-6170

District IV 1220 S. St Francis Dr., Santa Fe, NM 87505 Phone: (505) 476-3470 Fax: (505) 476-3462

State of New Mexico Energy, Minerals and Natural Resources Oil Conservation Division 1220 S. St Francis Dr. Santa Fe, NM 87505

CONDITIONS

Operator:	OGRID:
COG OPERATING LLC	229137
600 W Illinois Ave	Action Number:
Midland, TX 79701	188944
	Action Type:
	[UF-NSP] Non-Standard Proration (NSP)
	·

CONDITIONS

Created By		Condition Date
llowe	None	2/22/2023

Page 12 of 12

.

Action 188944