| ID NO. 234035 | NSL - 8614 |
|---------------|-------------------|
|---------------|-------------------|

| | - 10- | | |
|-----------|-----------|-------|----------------|
| RECEIVED: | REVIEWER: | TYPE: | PLEL2318034652 |

ABOVE THIS TABLE FOR OCD DIVISION USE ONLY

NEW MEXICO OIL CONSERVATION DIVISION



| - Geological & Eng 1220 South St. Francis Driv | |
|---|--|
| ADMINISTRATIVE AP | PLICATION CHECKLIST |
| THIS CHECKLIST IS MANDATORY FOR ALL ADMINISTRAT | TIVE APPLICATIONS FOR EXCEPTIONS TO DIVISION RULES AND SING AT THE DIVISION LEVEL IN SANTA FE |
| Applicant Chevron IISA Inc | OCDID Number, 4323 |
| Applicant: Chevron U.S.A. Inc. Well Name: MR 35 26 Federal Com #501H | OGRID Number: 4323 API: 30-025-PENDING |
| Pool: Triste Draw; Bone Spring | Pool Code: 96603 |
| | N REQUIRED TO PROCESS THE TYPE OF APPLICATION TED BELOW |
| 1) TYPE OF APPLICATION: Check those which app A. Location – Spacing Unit – Simultaneous De NSL NSP(PROJECT AREA) | |
| B. Check one only for [1] or [1] [1] Commingling – Storage – Measureme DHC DCTB PLC PC [11] Injection – Disposal – Pressure Increase WFX PMX SWD IP | C OLS OLM se – Enhanced Oil Recovery |
| 2) NOTIFICATION REQUIRED TO: Check those which A. Offset operators or lease holders B. Royalty, overriding royalty owners, reversed. Application requires published notice D. Notification and/or concurrent approximation. Notification and/or concurrent approximation. Surface owner G. For all of the above, proof of notification. No notice required | In apply. In apply. |
| 3) CERTIFICATION : I hereby certify that the inform administrative approval is accurate and comp understand that no action will be taken on this notifications are submitted to the Division. | llete to the best of my knowledge. I also |
| Note: Statement must be completed by an ind | ividual with managerial and/or supervisory capacity. |
| Paula M. Vance | June 28, 2023 Date |
| Print or Type Name | |
| | 505-954-7286 Phone Number |
| Takh h | THORE NAMED |
| Ciana de una | pmvance@hollandhart.com |
| Signature | e-mail Address |



Paula M. Vance Associate Phone (505) 954-7286 PMVance@hollandhart.com

June 28, 2023

VIA ONLINE FILING

Dylan Fuge, Division Director Oil Conservation Division Energy, Minerals and Natural Resources Department 1220 South Saint Francis Drive Santa Fe, New Mexico 87505

Re: Chevron U.S.A. Inc.

Request for Administrative Approval of Unorthodox Well Location

MR 35 26 Federal Com #501H well E/2 of 26 and 35, Township 23 South, Range 32 East, Lea County, New Mexico TRISTE DRAW; BONE SPRING (96603) API No. 30-025-PENDING

Dear Mr. Fuge:

Chevron U.S.A. Inc. ("Chevron") (OGRID No. 4323), pursuant to Division Rules 19.15.16.15(C)(6) and 19.15.15.13 NMAC and applicable rules governing acreage and well location requirements for the TRISTE DRAW; BONE SPRING (96603), seeks administrative approval of an unorthodox well location for its **MR 35 26 Federal Com #501H** well (API No. 30-025-PENDING), in a 640-acre, more or less, horizontal well spacing unit comprised of the E/2 of 26 and 35, Township 23 South, Range 32 East, NMPM, Lea County, New Mexico.

The MR 35 26 Federal Com #501H oil well is an infill well. The MR 35 26 Federal Com #502H oil well is the defining well, creating the enlarged spacing unit.

The proposed location for the MR 35 26 Federal Com #501H is as follows:

- Surface hole location: 489' FNL and 1,543' FEL (Unit B) of Section 2, T24S-R32E
- First take point: 25' FSL and 2,310' FEL (Unit O) of Section 35, T23S-R32E
- Last take point: 100' FNL and 2,310' FEL (Unit B) of Section 26, T23S-R32E
- Bottom hole location: 25' FNL and 2,310' FEL (Unit B) of Section 26, T23S-R32E

Since this acreage is governed by the Division's statewide oil rules, the completed first take point for this well will be unorthodox because it is closer than the standard offset to the southern boundary of the spacing unit—thus, encroaching on the E/2 of Section 2, T24S-R32E.

Chevron U.S.A. Inc. respectfully requests administrative approval of a non-standard location for the MR 35 26 Federal Com #501H and provides the following reason for the request: Approval of the unorthodox, completed interval is necessary to allow Chevron to use its preferred well spacing plan for horizontal wells in this area, which will maximize recovery and prevent waste.

Exhibit A is a Form C-102 showing the proposed MR 35 26 Federal Com #501H well encroaches on the spacing unit/tracts to the south in the E/2 of Section 2, T24S-R32E. Also, included is the Form C-102 for the MR 35 26 Federal Com #502H, the defining well for the spacing unit.

Exhibit B is a plat for the subject area, that shows the proposed MR 35 26 Federal Com #501H well in relation to the adjoining spacing unit/tracts to the south. The affected spacing unit is owned/operated by Chevron; there are no other working interest owners. In addition, the exhibit identifies that this includes a State Land Office ("SLO") lease. Accordingly, the "affected persons" ¹ are Chevron and the SLO.

Exhibit C is a spreadsheet listing all affected persons requiring notice and includes tracking information demonstrating that each of the affected persons requiring notice was sent a copy of this application with all attachments by certified mail advising that any objections must be filed in writing with the Division within 20 days from the date the Division receives the application. The following are the affected persons:

| Type | Affected Party | Location |
|----------|-------------------|----------------|
| State | State Land Office | E/2 of Section |
| Mineral | | 2, T24S-R32E |
| Interest | | |

Your attention to this matter is appreciated.

Sincerely,

Paula M. Vance

ATTORNEY FOR CHEVRON U.S.A. INC.

¹ See NMAC §§ 19.15.2.7.A(8) [defining "affected persons" as, "in the absence of an operator, or with respect to an application wherein the operator of the spacing unit or identified tract is the applicant, each working interest owner"] and 19.15.4.12.A(2)(a).

<u>District I</u>
1625 N. French Dr., Hobbs, NM 88240
Phone: (575) 393-6161 Fax: (575) 393-0720
<u>District II</u>
811 S. First St., Artesia, NM 88210

Phone: (575) 748-1283 Fax: (575) 748-9720 <u>District IIII</u> 1000 Rio Brazos Road, Aztec, NM 87410 Phone: (505) 334-6178 Fax: (505) 334-6170

1220 S. St. Francis Dr., Santa Fe, NM 87505 Phone: (505) 476-3460 Fax: (505) 476-3462

District IV

State of New Mexico

Energy, Minerals & Natural Resources Department OIL CONSERVATION DIVISION 1220 South St. Francis Dr. Santa Fe, NM 87505 Form C-102 Revised August 1, 2011 Submit one copy to appropriate District Office

☐ AMENDED REPORT

WELL LOCATION AND ACREAGE DEDICATION PLAT

| ¹ API Number | | ² Pool Code | ³ Pool Name | |
|----------------------------|---------------------|-----------------------------|------------------------|------------------------|
| | | 96603 | TRISTE DRAW;BONE SPR | ING |
| ⁴ Property Code | | ⁵ Pr | operty Name | 6 Well Number |
| | | MR 35 26 FEDERAL COM | | |
| ⁷ OGRID No. | | ⁸ O _I | perator Name | ⁹ Elevation |
| 4323 | CHEVRON U.S.A. INC. | | | 3628' |
| | | C | С т /' | |

¹⁰ Surface Location

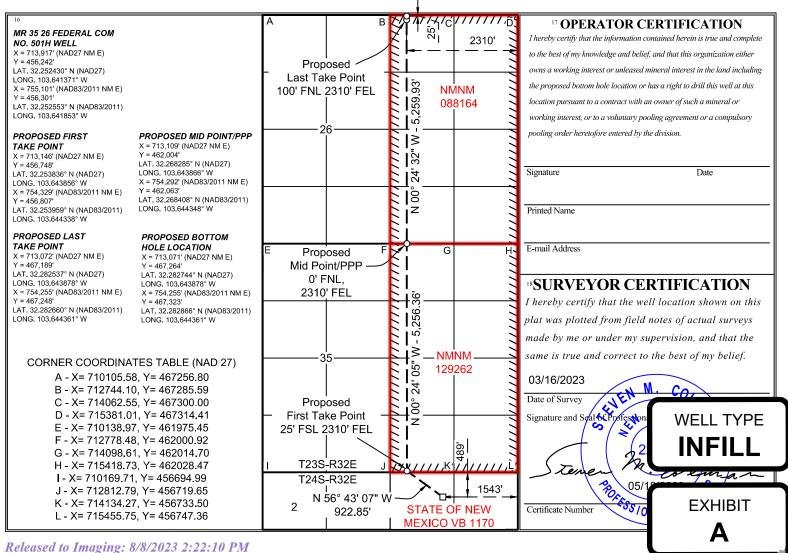
| UL or lot no. | Section | Township | Range | Lot Idn | Feet from the | North/South line | Feet from the | East/West line | County |
|--|---------|----------|-------------------|---------|---------------|------------------|---------------|----------------|--------|
| В | 2 | 24 SOUTH | 32 EAST, N.M.P.M. | | 489' | NORTH | 1543' | EAST | LEA |
| Bottom Hole Location If Different From Surface | | | | | | | | | |
| III or lot no | Section | Township | Range | Lot Idn | Feet from the | North/South line | Feet from the | Fact/West line | County |

B 26 23 SOUTH 32 EAST, N.M.P.M. 25' NORTH 2310' EAST LEA

12 Dedicated Acres 13 Joint or Infill 14 Consolidation Code 15 Order No.

640 INFILL DEFINING WELL IS MR 35 26 FEDERAL COM 502H

No allowable will be assigned to this completion until all interests have been consolidated or a non-standard unit has been approved by the division.



<u>District I</u>
1625 N. French Dr., Hobbs, NM 88240
Phone: (575) 393-6161 Fax: (575) 393-0720
<u>District II</u>
811 S. First St., Artesia, NM 88210

Phone: (575) 748-1283 Fax: (575) 748-9720 <u>District IIII</u> 1000 Rio Brazos Road, Aztec, NM 87410 Phone: (505) 334-6178 Fax: (505) 334-6170

1220 S. St. Francis Dr., Santa Fe, NM 87505 Phone: (505) 476-3460 Fax: (505) 476-3462

District IV

State of New Mexico

Energy, Minerals & Natural Resources Department
OIL CONSERVATION DIVISION
1220 South St. Francis Dr.
Santa Fe, NM 87505

Form C-102 Revised August 1, 2011 Submit one copy to appropriate District Office

☐ AMENDED REPORT

WELL LOCATION AND ACREAGE DEDICATION PLAT

| ¹ API Number | | ² Pool Code ³ Pool Nam | | |
|----------------------------|---------------------|--|-------------|---------------|
| | | 96603 | NG | |
| ⁴ Property Code | | ⁵ Pr | operty Name | 6 Well Number |
| | | MR 35 26 FEDERAL COM | | |
| ⁷ OGRID No. | | ⁸ Operator Name | | |
| 4323 | CHEVRON U.S.A. INC. | | | 3629' |
| | | | | |

| UL or lot no. | Section | Township | Range | Lot Idn | Feet from the | North/South line | Feet from the | East/West line | County |
|----------------|--|--------------|----------------------------------|-------------------------|---------------|------------------|---------------|----------------|--------|
| В | 2 | 24 SOUTH | 32 EAST, N.M.P.M. | | 490' | NORTH | 1463' | EAST | LEA |
| | ¹¹ Bottom Hole Location If Different From Surface | | | | | | | | |
| UL or lot no. | Section | Township | Range | Lot Idn | Feet from the | North/South line | Feet from the | East/West line | County |
| A | 26 | 23 SOUTH | 32 EAST, N.M.P.M. | | 25' | NORTH | 1050' | EAST | LEA |
| 12 Dedicated A | cres 13 Joi | nt or Infill | ¹⁴ Consolidation Code | ¹⁵ Order No. | | | | | |
| 640 | D | EFINING | | | | | | | |

No allowable will be assigned to this completion until all interests have been consolidated or a non-standard unit has been approved by the division.

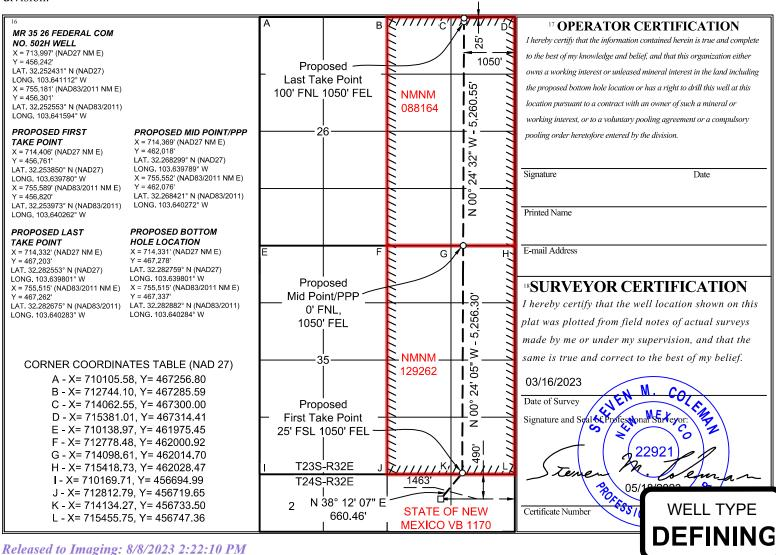
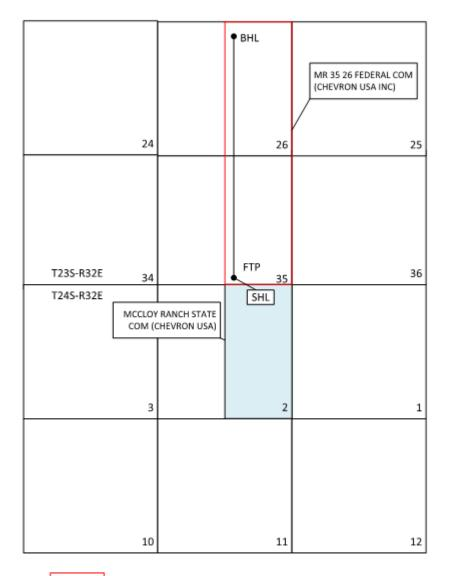


EXHIBIT B

MR 35 26 FEDERAL COM 501H



Horizontal Spacing Unit

Affected Tract

EXHIBIT **B**

| ADDR1 | ADDR2 | ADDR3 | ADDR4 | ADDR5 |
|------------------------------|------------------------|----------|-------|-------|
| New Mexico State Land Office | P.O. Box 1148 | Santa Fe | NM | 87504 |
| New Mexico State Land Office | 310 Old Santa Fe Trail | Santa Fe | NM | 87501 |



Paula M. Vance Associate Phone (505) 954-7286 PMVance@hollandhart.com

June 27, 2023

VIA CERTIFIED MAIL RETURN RECEIPT REQUESTED

TO: ALL AFFECTED PERSONS

Re: Chevron U.S.A. Inc.

Request for Administrative Approval of Unorthodox Well Location

MR 35 26 Federal Com #501H well E/2 of 26 and 35, Township 23 South, Range 32 East, Lea County, New Mexico TRISTE DRAW; BONE SPRING (96603) API No. 30-025-PENDING

Ladies and Gentlemen:

Enclosed is a copy of the above-referenced application which was filed with the New Mexico Oil Conservation Division on this date. Any objection to this application must be filed in writing within twenty days from the date this application is received by the New Mexico Oil Conservation Division, 1220 South St. Francis Drive, Santa Fe, New Mexico, 87505. If no objection is received within this twenty-day period, this application may be approved administratively by the Division.

If you have any questions about this application, please contact the following:

Nicholas Angelle, Land Representative Chevron U.S.A. Inc.

Office: (713) 372-3026

Nicholas Angelle @Chevron.com

Sincerely,

Paula M. Vance

Patrick

ATTORNEY FOR CHEVRON U.S.A. INC.

Received by OCD: 6/28/2023 3:19:32 PM

Chevron- MR 35 26 Fed State Com 501H NSL Postal Delivery Reports

| Tracking Number | Recipient | Status |
|------------------------|---|-----------|
| 9214890194038320530586 | New Mexico State Land Office PO BOX 1148 Santa Fe NM 87504 | Submitted |
| 9214890194038320530593 | New Mexico State Land Office 310 Old Santa Fe Trail Santa Fe NM 87501 | Submitted |

District I
1625 N. French Dr., Hobbs, NM 88240
Phone: (575) 393-6161 Fax: (575) 393-0720

District II 811 S. First St., Artesia, NM 88210 Phone:(575) 748-1283 Fax:(575) 748-9720

District III 1000 Rio Brazos Rd., Aztec, NM 87410 Phone:(505) 334-6178 Fax:(505) 334-6170

1220 S. St Francis Dr., Santa Fe, NM 87505 Phone:(505) 476-3470 Fax:(505) 476-3462

Oil Conservation Division 1220 S. St Francis Dr. **Santa Fe, NM 87505**

CONDITIONS

Action 234035

CONDITIONS

State of New Mexico Energy, Minerals and Natural Resources

| Operator: | OGRID: |
|---------------------|--------------------------------------|
| CHEVRON U S A INC | 4323 |
| 6301 Deauville Blvd | Action Number: |
| Midland, TX 79706 | 234035 |
| | Action Type: |
| | [UF-NSL] Non-Standard Location (NSL) |

CONDITIONS

| Creat By | d Condition | Condition Date |
|-------------|-------------|-------------------|
| llow | e None | 6/29/2023 |