ID NO. 252133		NSP - 217	Revised March 23, 2017
RECEIVED:	REVIEWER:	TYPE:	APP NO: pLEL2322752208
	- Geologi	CO OIL CONSERVAT Cal & Engineering E ancis Drive, Santa	TION DIVISION Bureau –
	ADMINIST	ATIVE APPLICATIO	N CHECKLIST
THIS CI		LL ADMINISTRATIVE APPLICATION QUIRE PROCESSING AT THE DI	ONS FOR EXCEPTIONS TO DIVISION RULES AND IVISION LEVEL IN SANTA FE
pplicant: Mewbourn			OGRID Number: 14744
	enver 15/14 Fed Com #521H	I, #523H , #526H , & #528 H	
ool: Sand Tank; Bone	Spring (Oil)		Pool Code: <u>96832</u>
SUBMIT ACCURA	TE AND COMPLETE INI	ORMATION REQUIRE	ED TO PROCESS THE TYPE OF APPLICATION
A. Location -		taneous Dedication	
[I] Comn [] [II] Inject	ie only for [1] or [1] ningling – Storage – M DHC DCTB P ion – Disposal – Pressu WFX PMX S	LC	nced Oil Recovery
A. Offset of B. Royalty C. Applic D. Notifico E. Notifico F. Surface	REQUIRED TO: Check operators or lease hole y, overriding royalty over ation requires published ation and/or concurre ation and/or concurre of the above, proof o	ders wners, revenue own ed notice ent approval by SLO ent approval by BLM	Notice Complete
) CERTIFICATION administrative of understand the	approval is accurate	and complete to the ken on this application	mitted with this application for e best of my knowledge. I also ion until the required information and
Not	e: Statement must be comple	ted by an individual with m	nanagerial and/or supervisory capacity.
			8/10/2023
Brad Dunn			Date

Bral D

Signature

432-682-3715

Phone Number

bdunn@mewbourne.com

e-mail Address

MEWBOURNE OIL COMPANY

500 WEST TEXAS AVENUE, SUITE 1020 MIDLAND, TEXAS 79701-4279

TELEPHONE (432) 682-3715

August 10, 2023

Via Certified Mail

New Mexico Oil Conservation Division 1220 S. St. Francis Drive Santa Fe, New Mexico 87505 Attn: Mr. Leonard Lowe Engineering Bureau

Re: Application for Non-Standard Proration Unit JOHN DENVER 15/14 FED COM #521H Surface Location: 1950' FNL & 205' FWL (Sec. 15) Proposed First Perf: 660' FNL & 100' FEL (Unit A) (Sec. 14) Bottomhole Location: 660' FNL & 100' FEL (Sec. 14) Proposed Last Perf: 660' FNL & 100' FWL (Unit D) (Sec. 15) JOHN DENVER 15/14 FED COM #523H Surface Location: 1970' FNL & 205' FWL (Sec. 15) Proposed First Perf: 1980' FNL & 100' FEL (Unit E) (Sec. 14) Bottomhole Location: 1980' FNL & 100' FEL (Sec. 14) Proposed Last Perf: 1980' FNL & 100' FWL (Unit H) (Sec. 15) JOHN DENVER 15/14 FED COM #526H Surface Location: 1200' FSL & 330' FWL (Sec. 15) Proposed First Perf: 1980' FSL & 100' FEL (Unit I) (Sec. 14) Bottomhole Location: 1980' FSL & 100' FEL (Sec. 14) Proposed Last Perf: 1980' FSL & 100' FWL (Unit L) (Sec. 15) JOHN DENVER 15/14 FED COM #528H Surface Location: 1000' FSL & 330' FWL (Sec. 15) Proposed First Perf: 660' FSL & 100' FEL (Unit M) (Sec. 14) Bottomhole Location: 660' FSL & 100' FEL (Sec. 14) Proposed Last Perf: 660' FSL & 100' FWL (Unit P) (Sec. 15) Township 18 South, Range 29 East, Eddy County, New Mexico

Dear Mr. Lowe:

Pursuant to Division Rule 19.15.16.15(B)(5), Mewbourne Oil Company ("Mewbourne") respectfully requests administrative approval of a non-standard proration unit for its proposed JOHN DENVER 15/14 FED COM #521H, JOHN DENVER 15/14 FED COM #523H, JOHN DENVER 15/14 FED COM #526H . and JOHN DENVER 15/14 FED COM #528H wells listed above. These wells will be drilled as horizontal oil wells in the Sand Tank; Bone Spring (Oil) pool (96832).

The JOHN DENVER 15/14 FED COM #521H, JOHN DENVER 15/14 FED COM #523H, JOHN DENVER 15/14 FED COM #526H and JOHN DENVER 15/14 FED COM #528H wells will be dedicated to a 1280.00-acre proration unit comprising all of Section 14 and all of Section 15, T-18-S, R-29-E, Eddy County, New Mexico. There are currently no other existing Bone Spring Oil wells producing from within the proposed spacing unit.

The affected offset acreage comprises all of Sections 9, 10, 11, 12, 13, 14, 15, 16, 21, 22, 23, and 24 all located in T18S-R29E (See attached map). Consequently, notice of this application is being provided to all parties listed on the attached list of affected parties.

Mewbourne is seeking approval of this NSP to eliminate the need for separate production facilities and additional administrative approvals in addition to giving us flexibility in locating our laterals and drilling infills in other horizons. These reasons will provide for reducing waste and our surface imprint while protecting correlative rights within the referenced horizontal spacing unit. This NSP will also possibly reduce emissions by consolidating the tank battery.

Mewbourne applied for federal permits to drill these wells back in August of 2022. The permits are still pending approval by the New Mexico Bureau of Land Management, and we expect them to be approved soon. We still respectfully request the NMOCD to still approve this NSP even though we don't yet have API numbers issued to us since the APDs are still pending approval from the BLM.

Notice by certified mail, return receipt requested, has been given to the affected parties listed in the notification list attached.

Thank you for your consideration of this application. Should you have any questions regarding the above, please email me at <u>bdunn@mewbourne.com</u> or call me at (432) 682-3715.

Sincerely,

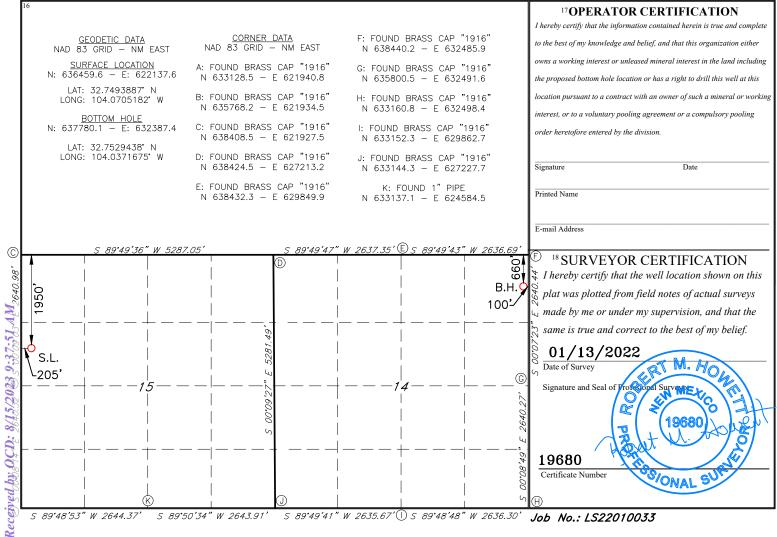
MEWBOURNE OIL COMPANY

Brad Dunn Landman

UL or lot no. A	Section 14	Township 18S	Range 29E	Lot Idn	Feet from the 660	North/South line NORTH	Feet from the 100	East/We		County EDDY	
E	15	18S	29E	Bottom H	1950	NORTH If Different Free	205 om Surface	WES	51	EDDY	
UL or lot no.	Section	Township	Range	Lot Idn	Feet from the	North/South line	Feet From the	East/We		County FDDV	
XXX 1	<i>a</i> .:			X . X 1	¹⁰ Surface						
7OGRID	NO.			MEWE	⁸ Operator N BOURNE OI	L COMPANY				Elevation 3496'	
4Property Co	de		JOI	IN DEN	⁵ Property N VER 15/14	ame B2DA FED	СОМ		6	Well Number 1H	
				21 001 Code							
	API Number		VELL LO	2 Pool Code		REAGE DEDIC	ATION PLA ³ Pool Nam				
(575) 748-1283 Fa III o Brazos Road, Az (505) 334-6178 Fa IV St. Francis Dr., Sa (505) 476-3460 Fa	etec, NM 87410 x: (505) 334-6 nta Fe, NM 87	0 170 505			1220 South Santa Fe, N	St. Francis Dr. NM 87505			🗌 AN	District (
<u>I</u> French Dr., Hobb (575) 393-6161 F. <u>II</u> First St., Artesia, N (575) 748 1282 Fe	ax: (575) 393-0 M 88210		State of New Mexico Energy, Minerals & Natural Resources Department OIL CONSERVATION DIVISION						Form Revised August Submit one copy to appr District		

Page 4 of 12

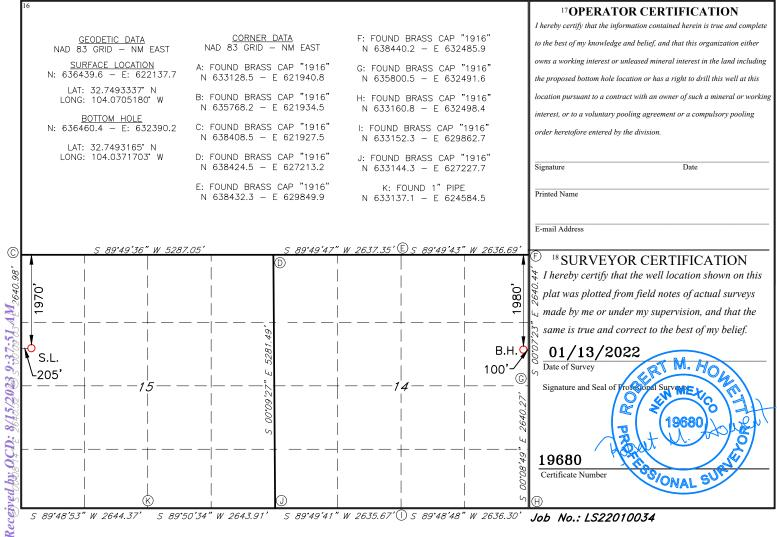
No allowable will be assigned to this completion until all interest have been consolidated or a non-standard unit has been approved by the division.



Released to Imaging: 9/12/2023 9:52:10 AM

<u>District I</u> 625 N. French Dr., Hobb Phone: (575) 393-6161 F <u>District II</u> 11 S. First St., Artesia, N Phone: (575) 748-1283 Fa <u>District III</u> 000 Rio Brazos Road, A: Phone: (505) 334-6178 Fa <u>District IV</u> 220 S. St. Francis Dr., Sa Phone: (505) 476-3460 Fa	ax: (575) 393- M 88210 IX: (575) 748-9 ztec, NM 8741 IX: (505) 334-6 Inta Fe, NM 87	720 0 170 7505	Energ		erals & Natura 2 CONSERVA	ew Mexico Il Resources De ATION DIVISIO St. Francis Dr. NM 87505	L	Su	ıbmit one	Form C-1 vised August 1, 2(e copy to appropri District Off MENDED REPO
		V	VELL L	OCATI	ON AND ACI	REAGE DEDIC	CATION PLA	Т		
	API Numbe	r		² Pool Co	de		³ Pool Na	me		
4Property Co	de		JOF	IN DE	⁵ Property N NVER 15/14	Name B2EH FED	СОМ			⁵ Well Number 1H
⁷ OGRID	NO.			MEV	⁸ Operator N BOURNE OI	L COMPANY			9	Elevation 3497'
					¹⁰ Surface	Location			•	
UL or lot no.	Section	Township	Range	Lot Idn	Feet from the	North/South line	Feet From the	East/W	est line	County
E	15	18S	29E		1970	NORTH	205	WE	ST	EDDY
			11]	Bottom	Hole Location	n If Different Fr	om Surface			
UL or lot no.	Section	Township	Range	Lot Idn	Feet from the	North/South line	Feet from the	East/W	/West line County	
Н	14	18S	29E		1980	NORTH	100	EA	ST	EDDY
12 Dedicated Acre	s 13 Joint	or Infill 14	Consolidation	Code 1	5 Order No.					

No allowable will be assigned to this completion until all interest have been consolidated or a non-standard unit has been approved by the division.



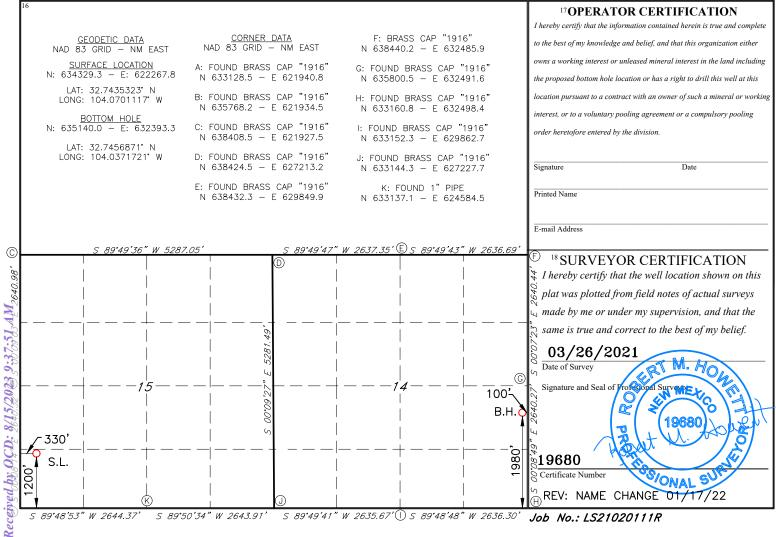
Job No.: LS22010034

Page 5 of 12

Istrict I 25 N. French Dr., Hobbs, NM 88240 tome: (575) 393-6161 Fax: (575) 393-0720 istrict II 1 S. First St., Artesia, NM 88210 tone: (575) 748-1283 Fax: (575) 748-9720 istrict III 00 Rio Brazos Road, Aztec, NM 87410 tone: (505) 334-6178 Fax: (505) 334-6170 istrict IV 20 S. St. Francis Dr., Santa Fe, NM 87505 tone: (505) 476-3460 Fax: (505) 476-3462				•	State of New Mexico Minerals & Natural Resources Department OIL CONSERVATION DIVISION 1220 South St. Francis Dr. Santa Fe, NM 87505					Form C Revised August 1, 2 Submit one copy to approp District Of AMENDED REPO		
		V	VELL L	OCATIO	ON AND ACH	REAGE DEDIC	CATION PLA	Т				
	API Numbe	r		² Pool Cod	e		³ Pool Na	me				
4Property Co	de		JOHN	I DENV	^{5 Property N} ER 15/14	B2LI FED CC)M #1H		6	Well Number		
⁷ OGRID	NO.			MEW	⁸ Operator N BOURNE OI	^{Jame} L COMPANY			9]	Elevation 3494 '		
					¹⁰ Surface	Location		•				
UL or lot no.	Section	Township	Range	Lot Idn	Feet from the	North/South line	Feet From the	East/We	est line	County		
M	15	18S	29E		1200	SOUTH	330	WES	ST	EDDY		
			11]	Bottom I	Hole Location	If Different Fr	om Surface					
UL or lot no.	Section	Township	Range	Lot Idn	Feet from the	North/South line	Feet from the	East/We	est line County			
I	14	18S	29E		1980	SOUTH	100	EAS	ST	EDDY		
12 Dedicated Acre	s 13 Joint	or Infill 14	Consolidation	Code 15	Order No.							

Page 6 of 12

No allowable will be assigned to this completion until all interest have been consolidated or a non-standard unit has been approved by the division.

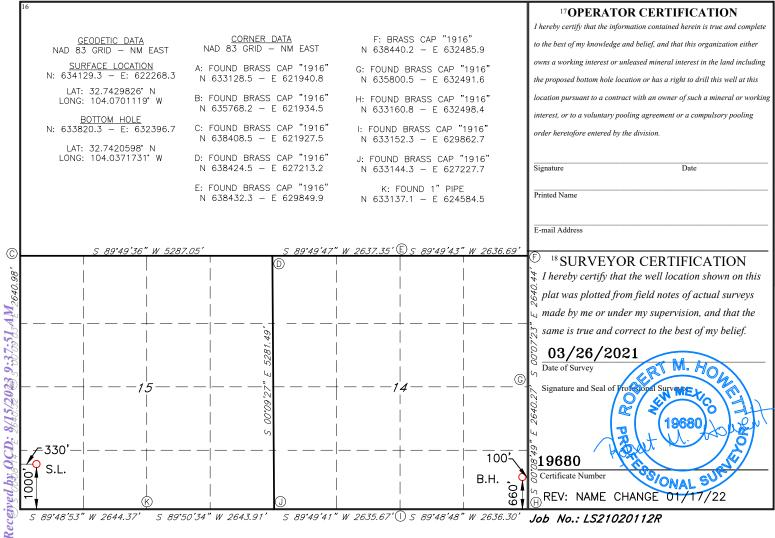


Released to Imaging: 9/12/2023 9:52:10 AM

4Property Code				5 Property N	ame		⁶ Well Number 1H ⁹ Elevation 3491'			
¹ API N	Jumber	WELL LO	2 Pool Code		REAGE DEDIC	CATION PLA ³ Pool Nar				
(575) 393-6161 Fax: (575 till First St., Artesia, NM 8821 (575) 748-1283 Fax: (575) till io Brazos Road, Aztec, NM (505) 334-6178 Fax: (505) till . St. Francis Dr., Santa Fe, (505) 476-3460 Fax: (505)	10) 748-9720 A 87410) 334-6170 NM 87505		OIL (CONSERVA 1220 South Santa Fe, N	l Resources De TION DIVISIO St. Francis Dr. MM 87505	DN	omit one	Form C ised August 1, copy to approj District C 1ENDED REF		

Page 7 of 12

No allowable will be assigned to this completion until all interest have been consolidated or a non-standard unit has been approved by the division.



Job No.: LS21020112R

.



MEWBOURNE OIL COMPANY 500 West Texas Avenue, Suite 1020

00 WEST TEXAS AVENUE, SUITE 102 MIDLAND, TEXAS 79701-4279

TELEPHONE (432) 682-3715

August 10, 2023

Via Certified Mail

Affected Parties (See Attached List)

Re: **Application for Non-Standard Proration Unit** JOHN DENVER 15/14 FED COM #521H Surface Location: 1950' FNL & 205' FWL (Sec. 15) Proposed First Perf: 660' FNL & 100' FEL (Unit A) (Sec. 14) Bottomhole Location: 660' FNL & 100' FEL (Sec. 14) Proposed Last Perf: 660' FNL & 100' FWL (Unit D) (Sec. 15) JOHN DENVER 15/14 FED COM #523H Surface Location: 1970' FNL & 205' FWL (Sec. 15) Proposed First Perf: 1980' FNL & 100' FEL (Unit E) (Sec. 14) Bottomhole Location: 1980' FNL & 100' FEL (Sec. 14) Proposed Last Perf: 1980' FNL & 100' FWL (Unit H) (Sec. 15) JOHN DENVER 15/14 FED COM #526H Surface Location: 1200' FSL & 330' FWL (Sec. 15) Proposed First Perf: 1980' FSL & 100' FEL (Unit I) (Sec. 14) Bottomhole Location: 1980' FSL & 100' FEL (Sec. 14) Proposed Last Perf: 1980' FSL & 100' FWL (Unit L) (Sec. 15) JOHN DENVER 15/14 FED COM #528H Surface Location: 1000' FSL & 330' FWL (Sec. 15) Proposed First Perf: 660' FSL & 100' FEL (Unit M) (Sec. 14) Bottomhole Location: 660' FSL & 100' FEL (Sec. 14) Proposed Last Perf: 660' FSL & 100' FWL (Unit P) (Sec. 15) Township 18 South, Range 29 East, Eddy County, New Mexico

To Whom It May Concern:

Enclosed is a copy of Mewbourne Oil Company's (MOC) Application for Non-Standard Proration Unit for the JOHN DENVER 15/14 FED COM #521H, JOHN DENVER 15/14 FED COM #523H, JOHN DENVER 15/14 FED COM #526H and JOHN DENVER 15/14 FED COM #528H wells covering Sections 14 & 15, T-18-S, R-29-E, Eddy County, New Mexico. You are being sent a copy of this Application per OCD's requirements to notify the interest owners in the affected offset acreage. If you have any objection to this Application, notification should be given within 20 days of the date of this letter. The Application has been filed with the OCD as of this date.

Mewbourne is seeking approval of this NSP to eliminate the need for separate production facilities and additional administrative approvals in addition to giving us flexibility in locating our laterals and drilling infills in other horizons. These reasons will provide for reducing waste and our surface imprint while protecting correlative rights within the referenced horizontal spacing unit. This NSP will also possibly reduce emissions by consolidating the tank battery.

If you have any questions regarding this application, please contact me via telephone at 432-682-3715 or via email at <u>bdunn@mewbourne.com</u>.

Sincerely,

MEWBOURNE OIL COMPANY

Gral D_

Brad Dunn Landman

-

OWNER NAME	ADDRESS LINE 1	ADDRESS LINE 2	CITY	STATE	ZIP	CERTIFIED NUMBER
Bureau of Land Management	New Mexico State Office	P.O. Box 1148	Santa Fe	New Mexico	87504-1148	9414 8361 0544 0202 0745 38
EOG Resources, Inc.	5509 Champions Dr.		Midland	Texas	79706	9414 8361 0544 0202 0847 80
OXY Y-1 Company	5 Greenway Plaza, STE 110		Houston	Texas	77046	9414 8361 0544 0202 0925 32
WPX Energy Permian, LLC	333 W. Sheridan Ave.		Oklahoma City	Oklahoma	73102	9414 8361 0544 0202 1004 73
Alpha Energy Partners, LLC	P.O. Box 10701		Midland	Texas	79701	9414 8361 0544 0202 1068 64
J. Cleo Thompson & James Cleo Thompson, Jr., LP	325 North Saint Paul Street	STE 4300	Dallas	Texas	75201-4516	9414 8361 0544 0202 1157 50
Jalapeno Corporation	P.O. Box 1608		Albuquerque	New Mexico	87103-1608	9414 8361 0544 0202 1228 02
Joel R. Miller Energy, LP	P.O. Box 3003		Midland	Texas	79702	9414 8361 0544 0202 1298 25
MRC Delaware Resources, LLC	One Lincoln Centre	5400 LBJ Freeway, SUITE 1500	Dallas	Texas	75240	9414 8361 0544 0202 1412 78
Northern Oil & Gas, Inc.	4350 Baker Road	STE 400	Minnetonka	Minnesota	55343	9414 8361 0544 0202 1503 79
Sharbro Energy, LLC	P.O. Box 840		Artesia	New Mexico	88211	9414 8361 0544 0202 1626 79
Vladin, LLC	P.O. Box 100		Artesia	New Mexico	88211-0111	9414 8361 0544 0202 1691 97
BXP Operating, LLC	11757 Katy Freeway	STE 475	Houston	Texas	77079	9414 8361 0544 0202 1759 07
Rover Operating, LLC	2024 W. 15th Street	STE 508	Plano	Texas	75075	9414 8361 0544 0202 1843 36
Chi Operating Inc.	P.O. Box 1799		Midland	Texas	79702	9414 8361 0544 0202 2024 43
Remnant Oil Operating, LLC	P.O. Box 5375		Midland	Texas	79704	9414 8361 0544 0202 2090 15
Freedom Energy LLC	R649 N. 13th Street		Lake Arthur	NM	88253	9414 8361 0544 0202 2165 70
Sabre OP Inc.	P.O. Box 4848		Wichita Falls	Texas	76308	9414 8361 0544 0202 2224 65
Fap Rock Operating, LLC	523 Park Point Drive	STE 200	Golden	СО	80401	9414 8361 0544 0202 2285 28

District I 1625 N. French Dr., Hobbs, NM 88240 Phone:(575) 393-6161 Fax:(575) 393-0720 District II

811 S. First St., Artesia, NM 88210 Phone:(575) 748-1283 Fax:(575) 748-9720

District III

1000 Rio Brazos Rd., Aztec, NM 87410 Phone:(505) 334-6178 Fax:(505) 334-6170

District IV 1220 S. St Francis Dr., Santa Fe, NM 87505 Phone: (505) 476-3470 Fax: (505) 476-3462

State of New Mexico Energy, Minerals and Natural Resources Oil Conservation Division 1220 S. St Francis Dr. Santa Fe, NM 87505

CONDITIONS

Operator:	OGRID:
MEWBOURNE OIL CO	14744
P.O. Box 5270	Action Number:
Hobbs, NM 88241	252133
	Action Type:
	[UF-NSP] Non-Standard Proration (NSP)
	·

CONDITIONS

Created By		Condition Date
llowe	None	8/15/2023

CONDITIONS

Page 12 of 12

Action 252133